ALAFAYA UTILITIES, INC. SERVICE AREA MAP BOOKLET

DOCUMENT NUMBER-DATE

O | 46 | FEB-7 %

FPSC-RECORDS/REPORTING

HARTMAN & ASSOCIATES, INC.

engineers, hydrogeologists, surveyors & management consultants



ALAFAYA UTILITIES, INC. SERVICE AREA MAP BOOKLET

PREPARED FOR:

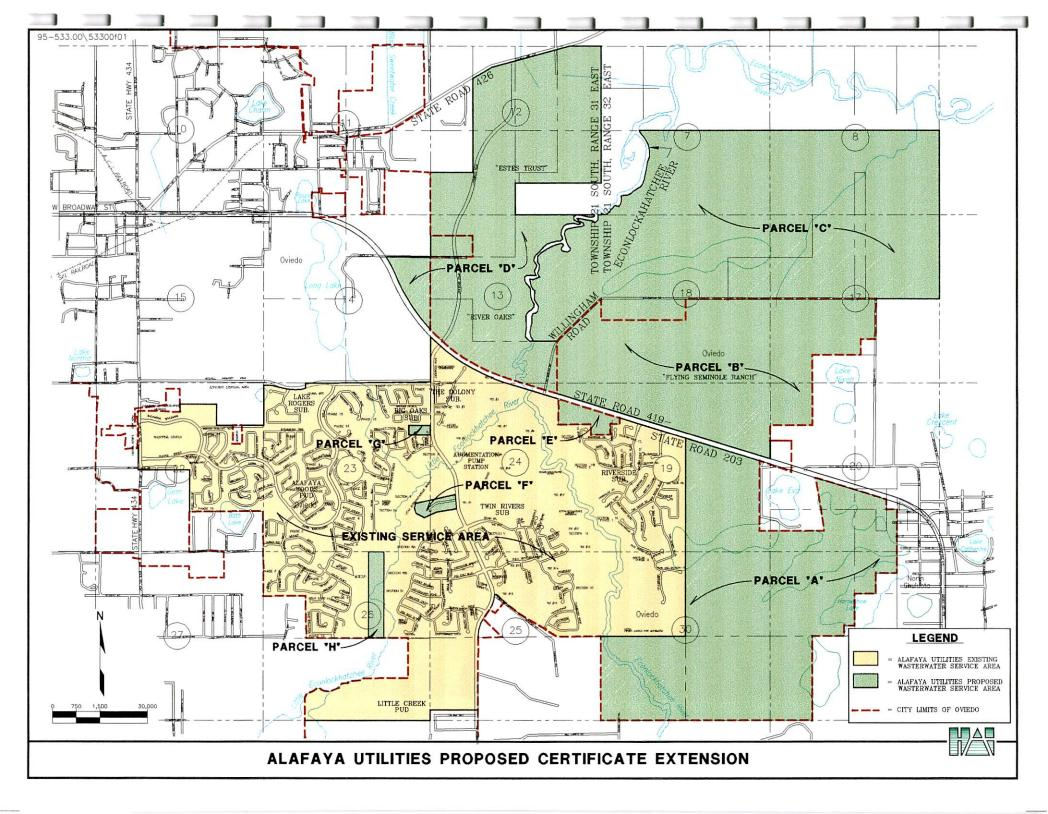
UTILITIES, INC. 2335 SANDERS ROAD NORTHBROOK, ILLINOIS 60062


PREPARED BY:

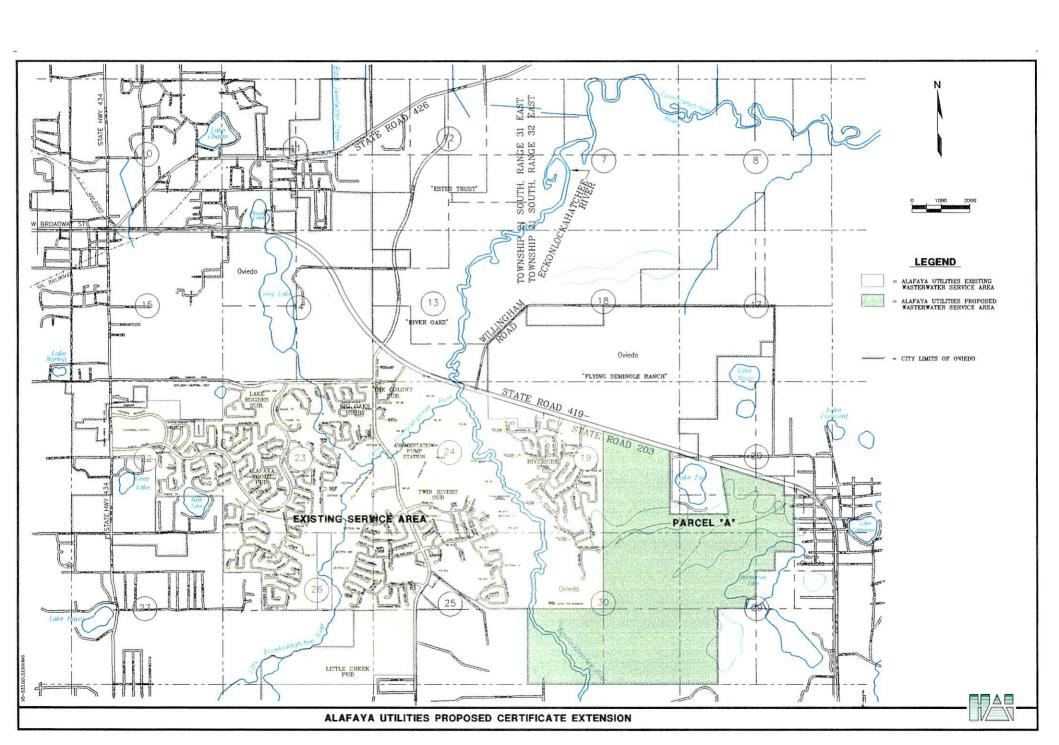
HARTMAN & ASSOCIATES, INC. 201 EAST PINE STREET, SUITE 1000 ORLANDO, FLORIDA 32801

JANUARY, 1996

HAI #95-533.00







Alafaya Utilities Proposed Certificate Extension (PARCEL "A")

County: Seminole

Township 21 South, Range 32 East,

Section 19,

That part of the West 7/8 of the East 1/2 lying Southerly of State Road 419.

Together with:

The East 1/2 of the Southeast 1/4 of the Southeast 1/4 of the Southeast 1/4.

Section 20,

That part of the West 3/4 lying Southerly of State Road 419 (LESS: Begin at the intersection of State Road 419 and the West line of said Section 20; thence South for a distance of 2093 feet (more or less) to the Northwest corner of the South 1/4 of the Southwest 1/4; thence East along the North line of the South 1/4 of the Southwest 1/4 of said Section 20 for a distance of 1680 feet (more or less); thence North 9° West for a distance of 1680 feet (more or less) to State Road 419; thence North 73° West along State Road 419 for a distance of 1482 feet (more or less) to the Point of Beginning. Also, LESS: East 1/2 of the Southeast 1/4 of the Northwest 1/4 of the Southeast 1/4, lying Southerly of State Road 419).

Section 29,

The Northwest 1/4 (LESS: The Southeast 1/4 of the Southeast 1/4 of the Southeast 1/4 of the Northwest 1/4).

Together with:

The Northwest 1/4 of the Northeast 1/4 (LESS: The Southeast 1/4 of the Northwest 1/4 of the Northeast 1/4).

Together with:


The West 1/2 of the Southwest 1/4.

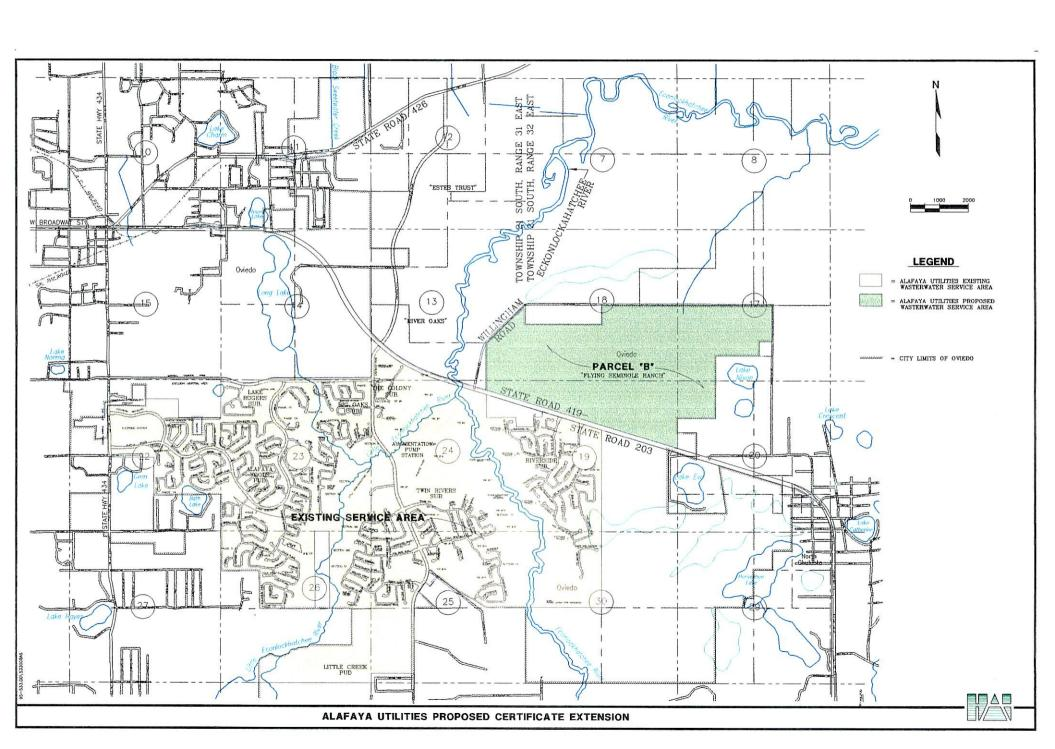
Section 30,

The man 1/2.

Together with:

The Southwest 1/4.





Alafaya Utilities Proposed Certificate Extension (PARCEL "B")

County: Seminole

Township 21 South, Range 31 East

Section 13.

Begin at the Southeast Corner; thence North along the East Line for a distance of 2640 feet (more or less) to Willingham Road; thence South 45° West along said Willingham Road 1867 feet (more or less) to the West Line of the East 1/4; thence South along the West Line of the East 1/4 for a distance of 1320 feet (more or less) to the South Line of said Section 13; thence East along said South line for 1320 feet (more or less) to the Point of Beginning.

Section 24,

That part of the Northeast 1/4 of the Northeast 1/4 lying Northerly of State Road 419.

Township 21 South, Range 32 East

Section 17,

The West 1/2 of the Southwest 1/4.

Together with:

The North 1760 feet of the West 1/2 of the South 1/2 of the East 3/4 (LESS: The South 500 feet of the East 470.6 feet of the North 1760 feet of the West 1/2 of the South 1/2 of the East 3/4).

Section 18,

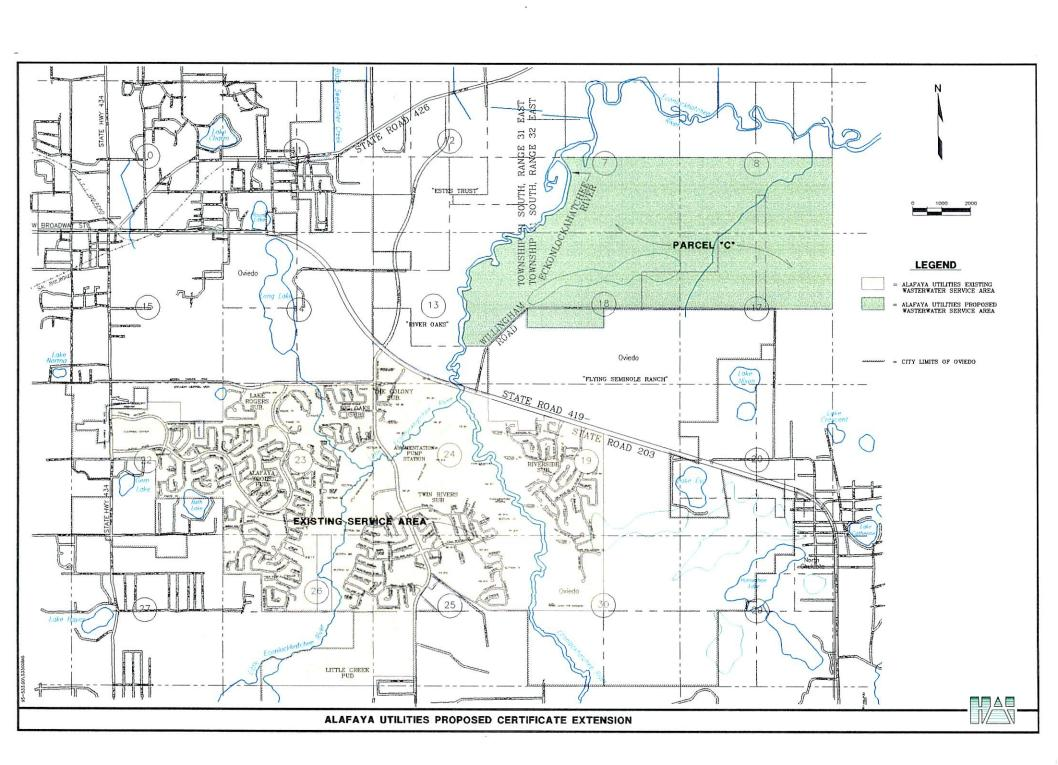
The South 1/2 (LESS:The North 1/4 of the Southwest 1/4).

Section 19,

That part lying Northerly of State Road 419.

Section 20,

The North, Lat 1/3 of the Hort west 1/4.



Alafaya Utilities Proposed Certificate Extension (PARCEL "C")

County: Seminole

Township 21 South, Range 31 East,

Section 13,

That part of the North 3/4 lying Southerly and Easterly of the Econlockhatchee River (LESS: Begin at the Southeast Corner of the North 3/4; thence North along the East Line of said Section 13 for a distance of 1320 feet (more or less) to Wilmingham Road; thence South 45° West along said Wilmingham Road for a distance of 1867 feet (more or less) to the South Line of the North 3/4 of said Section 13; thence East along said South Line of the North 3/4 for a distance of 1320 feet (more or less) to the Point of Beginning.)

Township 21 South, Range 32 East,

Section 7,

That part of the South 1/2 lying Easterly of the Econlockhatchee River.

Section 8,

The South 1/2.

Section 17,

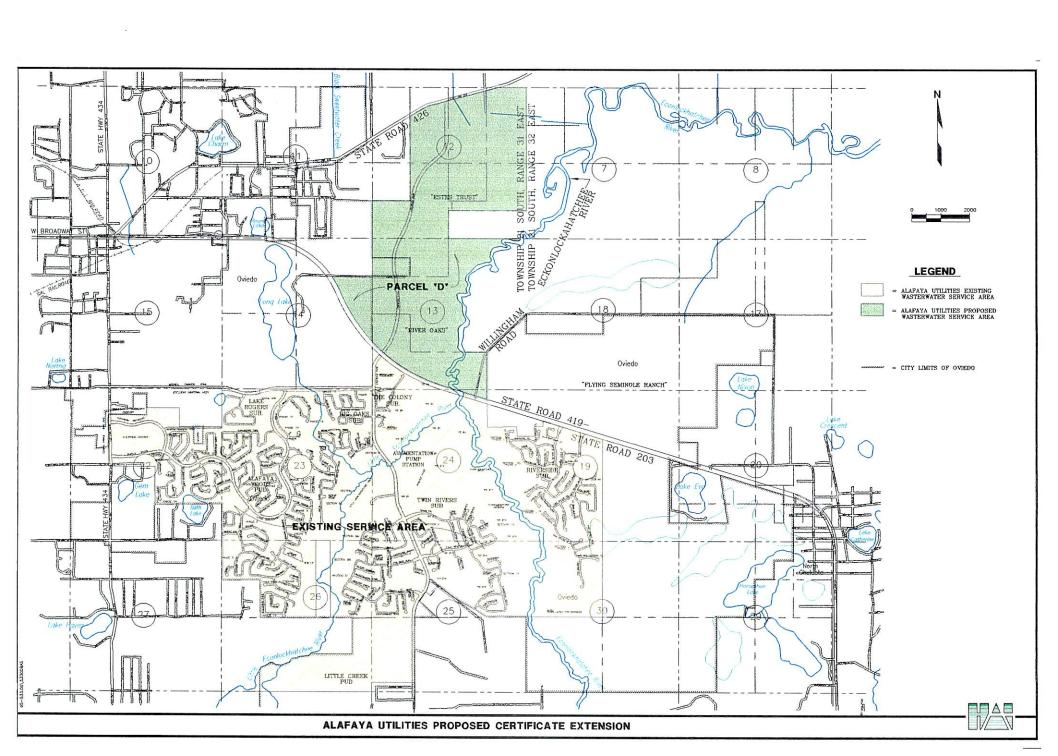
The North 1/2.

Section 18.

The North 1/2.

Together with:

The North 1/4 of the Southwest 1/4.



Alafaya Utilities Proposed Certificate Extension (PARCEL "D")

County: Seminole

Township 21 South, Range 31 East,

Section 12,

That part of the East 1/2 of the West 1/2 lying South of State Road 426.

Together with:

The Southwest 1/4 of the Southwest 1/4.

Together with:

That part of the Northeast 1/4 lying South of State Road 426.

Together with:

The Southeast 1/4 (LESS: The North 330.5 feet of the Southeast 1/4).

Section 13,

That part of the North 3/4 lying Westerly of the Econlockhatchee River and lying Northerly of State Road 419.

Together with:

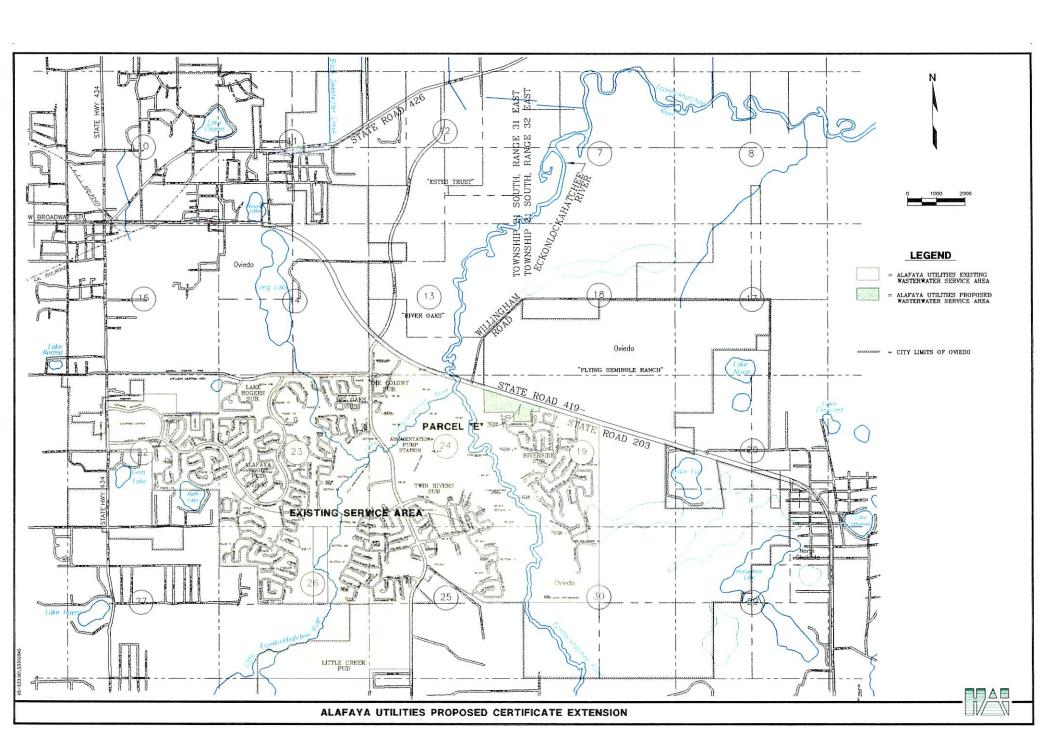
The West 3/4 of the South 1/4.

Section 14,

That part of the South 3/4 of the East 1/2, lying North and Easterly of State Road 419.

Section 24.

The Northwest 1/4 of the Northeast 1/4 lying North and Easterly of State Road 419.



Alafaya Utilities Proposed Certificate Extension (PARCEL "E")

County: Seminole

Township 21 South, Range 31 East,

Section 24,

That part of the Northeast 1/4 of the Northeast 1/4 lying Southerly of State Road 419.

Together with:

The North 330 feet of the East 301.74 feet of the Southeast 1/4 of the Northeast 1/4.

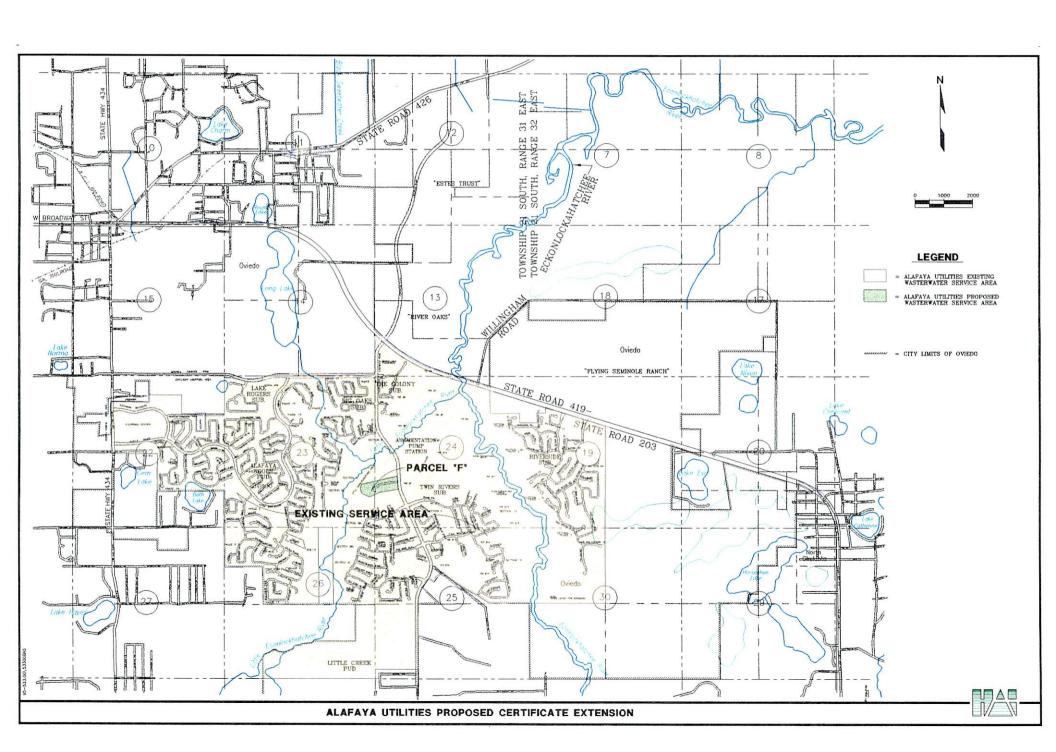
Township 21 South, Range 32East,

Section 19,

That part of the Southwest 1/4 of Government Lot 1 lying Southerly of State Road 419.

Together with:

The Northwest 1/4 of the Northwest 1/4 of Government Lot 2.



Alafaya Utilities Proposed Certificate Extension (PARCEL "F")

County: Seminole

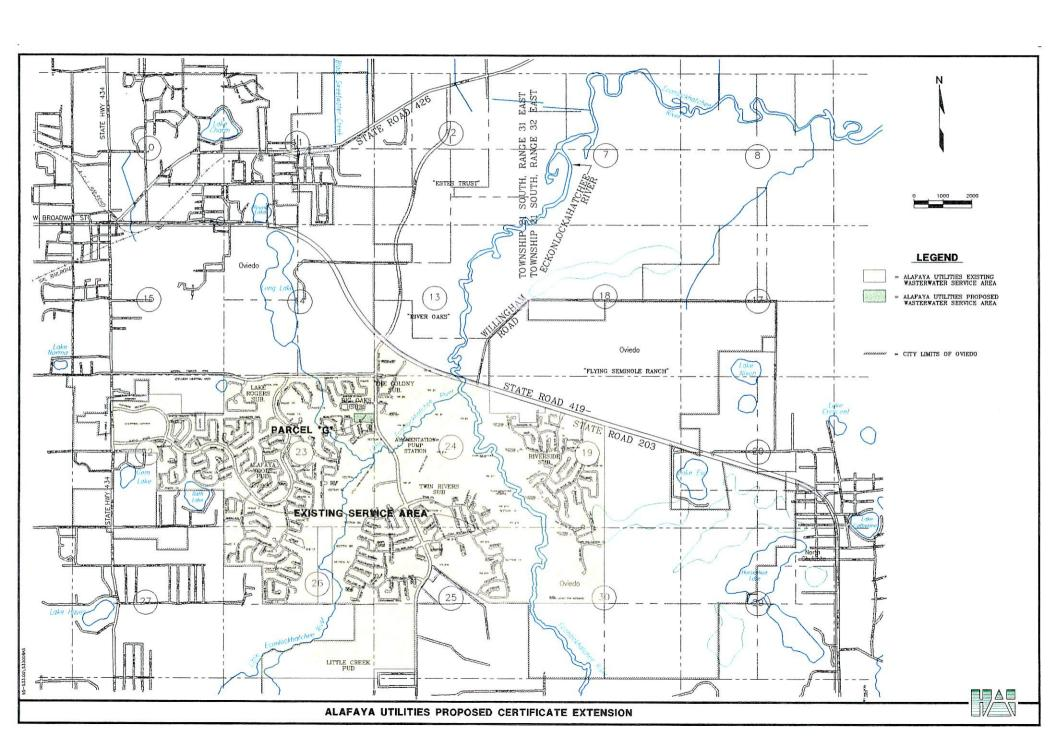
Township 21 South, Range 31 East,

Section 23,

Begin 1192.97 feet North 02°25'58" West of the Southeast Corner; run South 56°14'08" West, 66.06 feet; North 80°10'45" West, 316.41 feet; North 16°03'38" West, 188.67 feet; North 19°45'34" East, 141.29 feet; North 77°12'32" East, 379.06 feet; South 00°25'58" East, 414.36 feet to the Point of Beginning.

Section 24,

Begin 1607.33 feet North 02°25'58" West of the Southwest Corner; run North 77°12'32" East, 800.92 feet to the Westerly Line of Lockwood Road; thence Southerly along said Westerly Line of Lockwood Road along a curve concave Easterly having a radius of 1003.48 feet; thence Southerly along said curve and Westerly Line, 292.05 feet, through a central angle of 16°40'32"; thence South 76°55'43" West 631.73 feet; thence South 56°14'08" West 315.67 feet; thence North 02°25'58" West, 414.36 feet to the Point of Beginning.




Alafaya Utilities Proposed Certificate Extension (PARCEL "G")

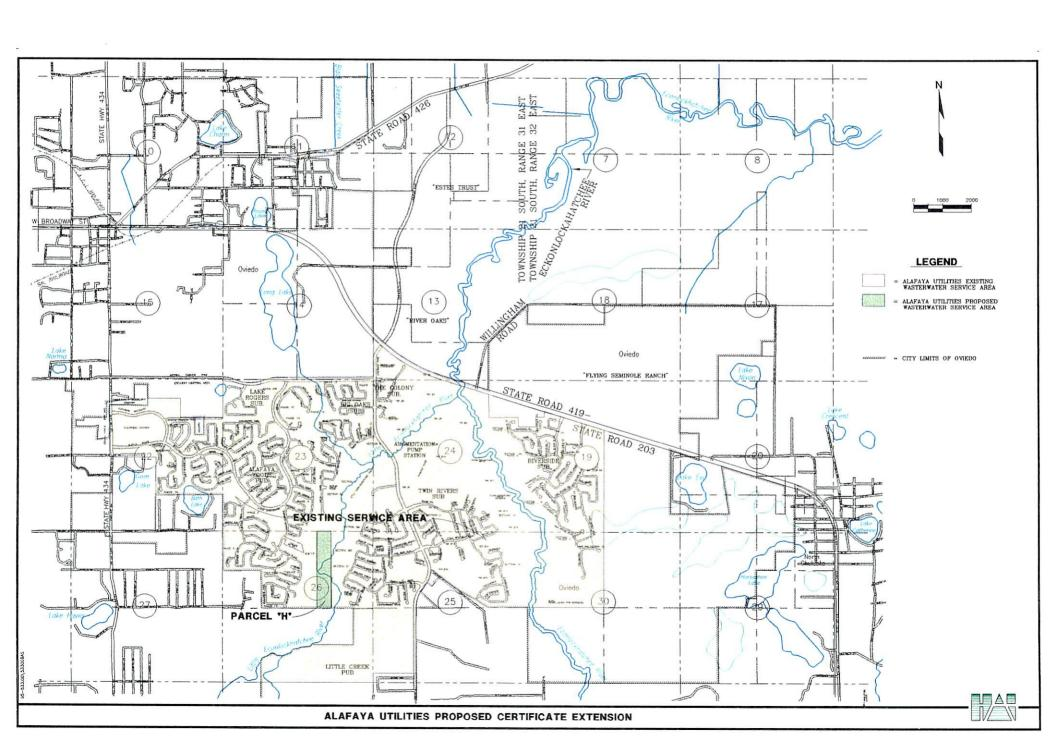
County: Seminole

Township 21 South, Range 31 East,

Section 23,

The North 231 feet of the East 660 feet of the Southeast 1/4 of the Northeast 1/4.





Alafaya Utilities Proposed Certificate Extension (PARCEL "H")

County: Seminole

Township 21 South, Range 31 East,

Section 26,

The West 1/4 of the Northeast 1/4.

	and the confidence of the conf			기막은 회사들이 되어 되었다. 영향
	선생님의 경우 선생님들이 되는 것이 되었다. 역사들의 보통 경영 전기 등의 보통 기계를 받는 것이다.			න විදේශ වන දැකින නැති වැන්න නම් විද්යාන විද්යාන් වෙන මේ. අතර අතු දැකින දැකින් මෙනු වෙනු මෙන සම්බන්ධ වෙන වැන්න වෙනු මේ.
		경영숙소에 가장 가지 아들다는 사람		
	E. 的复数数是 4.1.175 分类 4.7%			
	を持ちまる。 Tea Tea Tea Tea Tea Tea Tea Tea Tea Tea			
	이번 경찰 경찰 경찰 경험 이 시작하다.			그 사람은 중점을 하는데 살아보니 그리면
	2000년 1일			아이들의 경험물과 제계하다면 하는데
	일본, 로르갤러리 하는데 보는 마리 등록			의 일본 얼룩 그램이 말하는 것 같아. 그렇게
	승규를 잃었는 것 않는데 그 맛요.			
	구성 경험하는 경우 하고 모든 것이었다.		in francis Ellin (1905) en 1900 en engeleg (1905) German (1905) en engeleg (1906) en en en en en en en en en en En en	
	<u> </u>			
		기의 기가 살아 가는 하는데 있다.		
		4개개개 [설명 : 하원] 요		시 보고를 밝힌다 보다고 다. 보이트
		育實物學學 经包含的多形层		
		그리즘 크고 지원이 불워 본문했다		
	동안 발생하다는 그는 이 원모들이다.			
対人なっては、中				
				물리 항상 등이 사람들이 모르겠다.
				ကြော်သေး သင်းသည် သို့သော သည် သည် သည် သည် သို့သည်။ သည် သည် သည်းသည် ကြောက်သည် သည် သည် သည် သည် သည် သည် သည် သည် သည်
		기술 경험하였다. 그리 왜 이 나는		
	## # ### ### ### ####################	한빛원회한 개최 사고 사고 사물으로		이용회회 - 의료, 이라엘 그리는 학생인
and the state of t	જાણ જો હતી. તુનાને કાર્યો કે તે એ મુંદર કરો હતા કરતા હતી. તે તે તે કોઇ કરતા કરતા હતી. તે તે તે તે તે તે તે તે તુને કર્યું જ તુને જાજનું જ કરતા છે. જેવા હતા કરતા હતા કરતા કરતા કરતા છે. તે			
	가게 바이트 50개를 되었다. 그는 사람이 가장 하게 되는 것을 모든 것으로 함께 되었다. 이 보이는 것은 이번에 되었다. 보이는 것은 것은 것을 하는 것을 보니 것을 보는 것을 보니 것			
				그 가게 들은 사람이 되었다. 얼마 되는 것
		경험적 기업하면 보험 보고 있다.		
				2012 [설탕 요.] 2 2 2 2 2 1 2 2 2
				그 사람들 하는 사람들으로 받으셨
				왕도 등 생활을 받았다면 하는데 되었다.
		공원, 1986년 1일 시간 1986년 1986		
	- 선생님의 교육 영수를 보고 있는데 되었다. 그 사람이 되었다. - 현대 교육 및 전기 전기 기계			보통 병역 개설을 즐겁지 않는 사람들의
	સાર્વે કે પ્રીકૃતિ કે ફિ.સ.ફે. કું			
				이 살이 생각이 되어왔다. 이 이상
				요즘은 하고만 하지않는 바다라이
	and the second section of the second section is a second section of the second section of the second section of the section of			
$[h_{2}]_{i}^{*} = \lambda_{i}^{*} = \lambda_{i}^{*} + h_{i}^{*} + h_{i}^{*}$				