JAMES S. ALVES BRIAN H. BIBEAU RICHARD S. BRIGHTMAN KEVIN B. COVINGTON PETER C. CUNNINGHAM RALPH A. DEMEO RANDOLPH M. GIDDINGS WILLIAM H. GREEN WADE L. HOPPING GARY K. HUNTER, JR. JONATHAN T. JOHNSON ROBERT A. MANNING FRANK E. MATTHEWS RICHARD D. MELSON ANGELA R. MORRISON GABRIEL E. NIETO ERIC T. OLSEN

1

HOPPING GREEN SAMS & SMITH

PROFESSIONAL ASSOCIATION ATTORNEYS AND COUNSELORS 123 SOUTH CALHOUN STREET POST OFFICE BOX 6526 TALLAHASSEE, FLORIDA 32314 (850) 222-7500 FAX (850) 224-8551 FAX (850) 425-3415

> Writer's Direct Dial No. (850) 425-2313

November 1, 1999



GARY V. PERKO MICHAEL P. PETROVICH DAVID L. POWELL WILLIAM D. PRESTON CAROLYN S. RAEPPLE DOUGLAS S. ROBERTS GARY P. SAMS TIMOTHY G. SCHOENWALDER ROBERT P. SMITH DAN R. STENGLE CHERYL G. STUART W. STEVE SYKES T. KENT WETHERELL, II

OF COUNSEL ELIZABETH C. BOWMAN

m

BY HAND DELIVERY

Blanca L. Bayó Director, Records and Reporting Florida Public Service Commission 2540 Shumard Oak Boulevard Tallahassee, FL 32399

> Re: Certificate Application of Dana Utility Corporation Docket No. 991632-WS

Dear Ms. Bayó:


Enclosed for filing on behalf of Dana Utility Corporation are the original and fifteen copies of Late-Filed Exhibits M and N to its application. These are affidavits regarding the mailed and published notices required by the Commission's rules.

If you have any questions regarding this filing, please call.

Very truly yours,

ie

Richard D. Melson



Late-Filed Exhibit M

AFFIDAVIT

I, Cheryl B. Griswold, do solemnly swear or affirm that 1) a Notice of Application for an Initial Certificate of Authorization for a Water and Wastewater Certificate was given through certified mail, return receipt requested in accordance with Section 367.045(1)(a), Florida Statutes, and Rule 25-30.030, Florida Administrative Code, to the parties on the list received from the Public Service Commission identified as Late Filed Exhibit M-1 and 2) a true and correct copy of said Notice is identified as Late-Filed Exhibit M-2.

BY:

CHERYL B. GRISWOLD

Name (Typed)


Secretary to Les W. Burke, Burke & Blue, P.A. Title

Subscribed and sworn to before me this 28^{12} day of October, 1999 by Chery B. Giriswold who is personally known to me or produced identification

Type of Identification Produced

Notary Public's Signature

ASHLEY L. PIETRO Print, Type or Stamp Commissioned Name of Notary Public



Late-Filed Exhibit M - 1

NOTIFICATION LIST

Bayside Utilities, Inc. ATTN: Leonard Jeter 6325 Big Daddy Drive Panama City Beach, FL 32407

Sandy Creek Utilities, Inc. ATTN: Nancy L. Adams 1732 Highway 2297 Panama City, FL 32404

DEP Northwest District 160 Government Center Pensacola, FL 32501-5794

Mayor, City of Lynn Haven 825 Ohio Avenue Lynn Haven, FL 32444

Mayor, City of Parker P.O. Box 10619 Parker City, FL 32404-1619

Mayor, City of Panama City Beach 110 South Arnold Road Panama City Beach, FL 32413-2199

Mayor, Town of Mexico Beach P.O. Box 13425 Mexico Beach, FL 32410-3425

West Florida Regional Planning Council P.O. Box 486 Pensacola, FL 32593

Division of Records & Reporting Florida Public Service Commission 2540 Shumard Oak Boulevard Tallahassee, FL 32399-0850 Forest Shores Utilities, Inc. ATTN: James H. Crews 6138 East Highway 98 Panama City, FL 32404

Clerk, Board of County Commissioners, Bay County P.O. Box 2269 Panama City, FL 32402-2269

Mayor, City of Callaway 6601 East Highway 22 Callaway, FL 32404-9542

Mayor, City of Panama City P.O. Box 1880 Panama City, FL 32402-1880

Mayor, City of Springfield P.O. Drawer 3717 Springfield, FL 32401-0717

Mayor, Town of Cedar Grove 2728 East 14th Street Panama City, FL 32401-5022

N.W. Florida Water Management District Route 1, Box 3100 Havana, FL 32333

State of Florida Public Counsel C/O House of Representatives The Capitol Tallahassee, FL 32399-1300

APPLICATION OF DANA UTILITY CORPORATION FOR ORIGINAL CERTIFICATE IN BAY COUNTY, FLORIDA

Late-Filed Exhibit M-2

NOTICE OF APPLICATION FOR AN INITIAL CERTIFICATE OF AUTHORIZATION FOR WATER AND WASTEWATER CERTIFICATE

Notice is hereby given on October 1, 1999, pursuant to Section 367.045, Florida Statutes, of the application of Dana Utility Corporation to operate a water and wastewater utility to provide service to the following described territory in Bay County, Florida.

<u>PARCEL I:</u> Commence at the Northwest Corner of Section 15, Township 1 South, Range 14 West, Bay County, Florida. Thence S01°12'22"W along the west line of said Section 15 for 409.73 feet to the centerline of construction of a Gulf Power Company Easement (100 foot wide), described in Deed Book 116, 105, in the Public Records of Bay County, Florida, for the Point of Beginning. Thence S51°03'38"E along the centerline of construction of said Gulf Power Company Easement for 930.87 feet; thence S01°12'45"W for 2478.33 feet to the centerline of a dirt road; thence N73°10'07"W along said centerline of 243.01 feet; thence N74°46'38"W along said centerline for 517.31 feet to said west line of Section 15; thence N01°12'22"E along said west line for 2857.26 feet to the Point of Beginning.

PARCEL II: Section 16, Township 1 South, Range 14 West, Bay County, Florida.

LESS AND EXCEPT: Commence at the Northeast corner of Section 16, Township 1 South, Range 14 West, Bay County, Florida. Thence N88°14'33"W along the North line of said Section 16 for 536.30 feet to the centerline of construction of a Gulf Power Company Easement (100 foot wide) as described in Deed Book 116, Page 105, of the Public Records of Bay County, Florida. Thence continue N88°14'33"W along said north line of Section 16 for 708.58 feet to the Point of Beginning. Thence S03°49'15"E for 1341.86 feet; thence N88°57'07"W for 4147.18 feet to the west line of said Section 16; thence N01°03'36"E along said west line for 1386.96 feet to the Northwest corner of said Section 16; thence S88°14'32"E along the North line of said Section 16 for 4033.49 feet to the Point of Beginning.

ALSO LESS AND EXCEPT: Begin at the Northeast Corner of Section 16, Township 1 South, Range 14 West, Bay County, Florida. Thence N88°14'33"W along the north line of said Section 16 for 536.30 feet to the centerline of construction of a Gulf Power Company Easement, described in Deed Book 116, Page 105, in the Public Records of Bay County, Florida. Thence S51°03'38"E along said centerline of construction for 678.09 feet to the east line of said Section 16; thence N01°12'22"E along said east line for 409.73 feet to the Point of Beginning.

<u>PARCEL III</u>: The West Half of the Northeast Quarter of the Northwest Quarter; the South Half of the Northwest Quarter; the Southwest Quarter; the Northwest Quarter of the Southeast Quarter; the East Half of the Southeast Quarter; the South Half of the Northeast Quarter; Section 17, Township 1 South, Range 14 West.

APPLICATION OF DANA UTILITY CORPORATION FOR ORIGINAL CERTIFICATE IN BAY COUNTY, FLORIDA

LESS AND EXCEPT: Commence at the Northeast Corner of Section 16, Township 1 South, Range 14 West, Bay County, Florida. Thence N88°14'33"W along the North line of said Section 16 for 1244.88 feet; thence S03°49'15"E for 1341.86 feet; thence N88°57'07"W for 4147.18 feet to the East line of Section 17, Township 1 South, Range 14 West, for the Point of Beginning. Thence continue N88°57'07"W for 1979.26 feet to the West line of the East Half of the Southwest Quarter of the Northeast Quarter of said Section 17; thence N00°55'34"E along said West line for 42.04 feet to the North line of the South Half of the Northeast Quarter of said Section 17; thence S89°50'45"E along said North line for 1979.60 feet to the East line of said Section 17; thence S01°03'36"W along said East line for 72.92 feet to the Point of Beginning.

PARCEL IV: That portion of Section 19, Township 1 South, Range 14 West, Bay County, Florida, East of State Road No. 77.

PARCELS V. VI & VII: Begin at the Southwest corner of Section 20, Township 1 South, Range 14 West, in Bay County, Florida; thence North 89° 33' 17" East along the South line of Section 20 for 1275.18 feet; thence South 01° 20' 42" West for 1318.19 feet; thence North 89° 47' 31" East for 1584.08 feet to the Westerly right of way line of Prosper Drive; thence Northeasterly along said right of way line; the following courses and distances: North 19° 30' 31" East for 986.23, North 19° 50' 23" East for 424.25 feet, North 18° 52' 36" East for 617.29 feet; thence 20° 16' 54" East for 446.84 feet, North 23° 48' 30" East for 392.90 feet; North 28° 50' 30" East for 582.69 feet, North 32° 39' 03" East for 506.28 feet, North 33° 26' 17" East for 1587.99 feet, North 33° 26' 17" East for 917.70 feet, North 32° 07' 37" East for 487.21 feet, North 36° 44' 20' East for 540.58 feet to the North line of Section 21, Township 1 South, Range 14 West in Bay County, Florida; thence departing said Westerly right of way line, bear North 87° 47' 21" West along the North line of said Section 21 for 1023.11 feet to the Northwest corner of said Section 21; thence South 89° 54' 31' West for 1313.66 feet; thence South 89° 54' 26" West for 1313.76 feet; thence South 89° 54' 46" West for 2,627.49 feet to the Northwest corner of Section 20, Township 1 South, Range 14 West in Bay County, Florida; thence South 00° 35' 42" West for 5254.18 feet to the Southwest corner of said Section and the point of beginning. Containing 615.73 acres more or less.

Any objection to the said application must be made in writing <u>and filed</u> with the Director, Division of Records and Reporting, Florida Public Service Commission, 2540 Shumard Oak Boulevard, Tallahassee, Florida 32399-0850, within thirty (30) days from the date of this notice. At the same time, a copy of said objection should be mailed to the applicant whose address is set forth below. The objection must state the grounds for the objection with particularity.

> Dana Utility Corporation 13100 S. R. 77 Southport, FL 32409

Late-Filed Exhibit N

AFFIDAVIT

I, Cheryl B. Griswold, do solemnly swear or affirm that a Notice of Application for an Initial Certificate of Authorization For Water and Wastewater Certificate was given through publication in the News Herald on October 14, 1999, in accordance with Section 367.045(1)(a), Florida Statutes, and Rule 25-30.030, Florida Administrative Code. The proof of publication is attached as Late-Filed Exhibit N-1.

BY: Signature

CHERYL B. GRISWOLD

Name (Typed)

Secretary to Les W. Burke, Burke & Blue, P.A. Title


Subscribed and sworn to before me this 28^{4} day of October, 1999 by Chery B. Griswold who is personally known to me or produced identification

Type of Identification Produced

Notary Public's Signature

ASHLEY L. PIETRO

Print, Type or Stamp Commissioned Name of Notary Public



APPLICATION OF DANA UTILITY CORPORATION FOR ORIGINAL CERTIFICATE IN BAY COUNTY, FLORIDA

LATE FILED EXHIBIT N-1

Florida Freedom Newspapers, Inc.

PUBLISHERS OF THE NEWS HERALD Panama City, Bay County, Florida Published Daily

State of Florida **County of Bay**

Be	fore the undersigned authority appeared	
	Ken Carpenter	, who on oath says that (s)he
is	Advertising Director	of the News Herald, a daily
news	spaper published at Panama City, in Bay Co	unty, Florida; that the attached copy
of ac	ivertisement, being a <u>Legal Adve</u>	ertisement

Notice of Application in the matter of _ Dana Utility Corp. in the

Court, was published in said newspaper in the issues of _ October 14, 1999

Affiant further says that the News Herald is a direct successor of the Panama City News and that this publication, together with its direct predecessor, has been continuously published in said Bay County, Florida, each day (except that the predecessor, Panama City News, was not published on Sundays), and that this publication together with its said predecessor, has been entered as a second class mail matter at the post office in Panama City in said Bay County, Florida, for a period of one year next preceding the first publication of the attached copy of the advertisement, all in accordance with the provisions of section 49.03, Florida Statutes; and affiant further says that (s)he has neither paid nor promised any person, firm or corporation any discount, rebate, commission or retund for the purpose of securing this advertisement for publication in the said newspaper.

day of October 14t

State of Florida **County of Bay** Sworn to and subscribed before me this

A. D., 1999 by Ken Carpenter , Advertising Director of The

News Herald, who is personally known to me or has produced

as identification.



CABLA J. LYNN MY COMMISSION # CC 702006 EXPIRES: December 14, 2001 Bonded Thru Notary Public Underwriters

Notary Public, State of Florid Large

5449 NOTICE OF APPLICATION FOR AN INITIAL CERTIFICATE AUTHORIZATION FOR OF WATER AND WASTEWATER CERTIFICATE

Notice is hereby given on Oc. tober 14, 1999, pursuant to Section 367.045, Florida State utes, of the applical on of Dana Utility Corporation to operate a water and wastewater utility to provide service to the following described territory in Bay County, Florida.

PARCEL 1: Commence at the Northwest Corner of Section 15, Township 1 South, Range 14 West, Bay County, Florida, Thence S01 degrees 12'22"W along the west line of said Section 15 for 409.73 feet to the centerline of construction of a Gulf Power Company Easement (100 foot wide), de scribed in Deed Book 116, 105, in the Public Records of Bay County, Florida, for the Point of Beginning. Thence Point of Beginning. Thence S51 degrees 03'38"E along the centerline of construction of said Gulf Power Company Easement for 930.87 feet; thence S01 degrees 12'45"W for 2478.33 feet to the centerline of a dirt road; thence N73 degrees 10'07"W along said centerline of 243.01 feet; thence N74 degrees 46'38"W along said centerline for 517.31 feet to said west line of Section 15; thence N01 degrees 12'22"E along said west line for 2857.26 feet to the Point of Beginning.

PARCEL II: Section 16, Town-ship 1 South, Range 14 West Bay County, Florida

LESS AND EXCEPT: Com mence at the Northeast corner of Section 16, Township 1 South, Range 14 West, Bay County, Florida. Thence N88 degrees 14'33"W along the North line of said Section 16

for 536.30 feet to the centerline of construction of a Gulf Power Company Easement (100 foot wide) as described in Deed Book 116, Page 105, of the Public Records of Bay County, Florida. Thence con tinue N88 degrees 14'33"W along said north line of Section 16 for 708.58 feet to the Point of Beginning. Thence Point of Beginning. Thence S03 degrees 49'15"E for 1341.86 feet; thence N88 de grees 57'07"W for 4147.18 feet to the west line of said Section 16; thence N01 degrees 03'36"E along said west line for 1386.96 feet to the Northwest corner of said Section 16; thence S88 degrees 14'32"E along the North line of said Section 16 for 4033.4 feet to the Point of Beginning.

ALSO LESS AND EXCER Begin at the Northeast Corne of Section 16, Township South, Range 14 West, Ba County, Florida. Thence Na degrees 14'33"W along th north line of said Section 16 for 536.30 feet to the centerline of construction of a Guilt Power Company Easeme described in Deed Book 116 Page 105, in the Public Records of Bay County, Floriday Thence S51 degrees 03'38' along said centerline of con struction for 678.09 feet to the

of Bay County, Florida. Thence S51 degrees 03'38"E along said centerline of construction for 678.09 feet to the stast line of said Section 16; thence N01 degrees 12'22"E along said east line for 409.73 feet to the Point of Beginning.

PARCEL III: The West Haif of the Northeast Quarter of the Northwest Quarter; the South Haif of the Northwest Quarter; the Southwest Quarter of the Southeast Quarter of the Southeast Quarter; the East Haif of the Southeast Quarter; the South Haif of the Northeast Quarter; Section 17, Township 1 South, Range 14 West.

LESS AND EXCEPT: Commence at the Northeast Corner of Section 16, Township 1 South, Range 14 West, Bay County, Florida. Thence N88 degrees 14'33"W along the North line of said Section 16 for 1244.88 feet; thence S03 degrees 49'15"E for 1341.86 feet; thence N88 degrees 57'07"W for 4147.18 feet to the East line of Section 17, Township 1 South, Range 14 West, for the Point of Beginning. Thence continue N88 degrees 57'07"W for 1979.26 feet to the West line of the East Half of the Southwest Quarter of the Northeast Quarter of said Section 17; thence N00 degrees 55'34"E along said West line for 42.04 feet to the North line of the South Half of the Northeast Quarter of said Section 17; thence S89 degrees 50'45"E along said North line for 1979.60 feet to the East line of said Section 17; thence S01 degrees 03'36"W along said East line for 72.92 feet to the Point of Beginning.

RARCEL IV: That portion of Section 19, Township 1 South, Range 14 West, Bay County, Florida, East of State Road No. 77.

PARCELS V, VI & VII: Begin at the Southwest corner of Section 20, Township 1 South, Range 14 West, in Bay County, Florida: thence North 89 Regrees 33'17" East along the Bouth line of Section 20 for 275.18 feet; thence South 01 Degrees 20'42" West for 1318.19 feet; thence North 89 Velgerees 47'31" East for 1584.08 feet to the Westerly right of way line of Prosper Drive; thence Northeasterly along sald right of way line; the following courses and distances: North 19 degrees 30'31" East for 986.23, North 19 degrees 50'23" East for 424.25 feet, North 18 degrees 52'36" East for 617.29 feet; thence 20 degrees 16'54" East for 446.84 feet, North 23 degrees 48'30" East for 332.90 feet; North 28 degrees 50'30" East for 552.69 feet, North 32 degrees 26'17" East for 570.28 feet, North 32 degrees 07'37" East for 1587.99 feet, North 33 degrees 26'17" East for 540.58 feet to the North line of Section 21, Township 1 South, Range 14 West in Bay County, Florida; thence departing said Westerly right of way line, bear North 87 degrees 47'21" West along the North line of said Section 21 for 1023.11 feet to

along, the North line of seld Section 21 to 1023.11 Peer to the Narthwest beinge of said Section 21, thereas South as decrease Seld. North for the Section 20, forth and contense Seld. North for the Section 20, for the South as contense Section 20, for the Northwest contense Section 20, for the South 1 South, Range 14 West in Bay County, Florida, thence South 00 degrees 34 27 West for 5254 15 feet to the South west, section 573 acrast more or tess.

for 5254.16 teet to the Southwell source sit said security and the point of beginsing. Containing 615.73 acrast more or less biostion must be made in writbiostion must be made in writbiostion must be made in writbiostion of Records and Rebiostion of Records and Reboulage, Florida Bublic Service Commission of Records and Reboulage, Florida Bublic Service Commission, 2540 Shumard Oak Boulevard, Tallahassee, Podda 32399 Deso, within thirty (30) days from the date of this notice. At the same time, a copy of said objection should be mailed to the applform and the source for the objection with paint terrory broughting Concoration Istant S' 777 Sources, FL Sevice Officier ray 1999

Sarriport, FL 324094

and a state of the second state of the state of the second state o

eeree oo regaal oo geberferatuus