RIGINAL

LAW OFFICES

Rose, Sundstrom & Bentley, LLP

2548 BLAIRSTONE PINES DRIVE TALLAHASSEE, FLORIDA 32301

FREDERICK L. ASCHAUER, JR. CHRIS H. BENTLEY, P.A. ROBERT C. BRANNAN DAVID F. CHESTER F. MARSHALL DETERDING JOHN R. JENKINS, P.A. STEVEN T. MINDLIN, P.A. CHASITY H. O'STEEN DAREN L. SHIPPY WILLIAM E. SUNDSTROM, P.A. DIANE D. TREMOR, P.A.

(850) 877-6555 Fax (850) 656-4029 www.rsbattorneys.com

REPLY TO CENTRAL FLORIDA OFFICE

CENTRAL FLORIDA OFFICE Sanlando Center 2180 W. STATE ROAD 434, SUTTE 2118 LONGWOOD, FLORIDA 32779 (407) 830-6331 FAX (407) 830-8522

JOHN L. WHARTON

November 21, 2005

MARTIN S. FRIEDMAN, P.A. VALERIE L. LORD BRIAN J. STREET

ROBERT M. C. ROSE, OF COUNSEL WAYNE L. Schiefelbein, OF COUNSEL

BY HAND DELIVERY

Ms. Blanca Bayo Commission Clerk and Administrative Services Director Florida Public Service Commission 2540 Shumard Oak Boulevard

Tallahassee, FL 32399

Re:

Docket No. 040384-WS; Ap plication of Sanlando Utilities Corporation for an Amendment of Water and Wastewater Certificates in Seminole County, Florida Our File No.: 30057.61

Dear Ms. Bayo:

Enclosed for filing in the above-referenced docket is the original and fiftee	en (15)
copies of the Direct Testimony of Patrick C. Flynn.	

Should you have any questions regarding this filing, please do not he sitate to give me

a call.

ØPC

SCR

Enclosures

VALERIE L. LORD For the Firm

Jennifer Brubaker, Esquire (by hand delivery, w/o enclosures)

Richard S. Taylor, Esq. (by U.S. Mail, w/enclosures) Mr. Steven M. Lubertozzi (by U.S. Mail, w/enclosures)

Mr. Patrick C. Flynn (by U.S. Mail, w/enclosures)

M:\1 ALTAMONTE\UTILITIES INC\SANLANDO\(.61) SANLANDO (2003 Terr Ext)\CONSOLIDATION\PSC Clerk 15 (Direct Testimony of Patrick Flynn).IBGBUMENT NUMBER = CATE

BEFORE THE FLORIDA PUBLIC SERVICE COMMISSION

IN RE: Application of SANLANDO UTILITIES CORPORATION for amendment of water and wastewater certificates in Seminole County, Florida

Docket No. 040384-WS

NOTICE OF FILING

Applicant, SANLANDO UTILITIES CORPORATION, hereby gives notice of filing in the above-referenced docket the Direct Testimony of Patrick C. Flynn, on behalf of Sanlando Utilities Corporation.

Respectfully submitted on this 21st day of November, 2005, by:

ROSE, SUNDSTROM & BENTLEY, LLP Sanlando Center 2180 W. State Road 434, Suite 2118 Longwood, Florida 32779 (407) 830-6331 (407) 830-8522 Fax

by: //// // /

 $\label{thm:lines} M:\label{thm:lines} $$M:\label{thm:lines} Inc\sanlando\(.61) Sanlando\(.60) Terr Ext)\consolidation\nof - AOM Customer Notices.wpd$

DOCUMENT NUMBER - DATE

BEFORE THE FLORIDA PUBLIC SERVICE COMMISSION

DOCKET NO. 40384-WS

SANLANDO UTILITIES CORPORATION

TESTIMONY OF

PATRICK C. FLYNN

REGARDING THE APPLICATION FOR

AMENDMENT TO CERTIFICATES 247-W AND 189-S

IN SEMINOLE COUNTY, FLORIDA

1		TESTIMONY OF PATRICK C. FLYNN
2	Q.	Please state your name and business address.
3	Α.	My name is Patrick C. Flynn and my business address is 200
4		Weathersfield Avenue, Altamonte Springs, Florida.
5	Q.	By whom are you employed and in what capacity?
6	A.	I am employed by Utilities, Inc., the company which owns 100% of
7		the stock of Sanlando Utilities Corporation (Sanlando). Presently,
8		I serve as Regional Director of Operations and am responsible for
9		the administration and operation of all water and sewer systems in
10		Florida owned by subsidiaries of Utilities, Inc.
11	Q.	Please summarize your background and experience in the
12		industry of providing water and sewer service to the public.
13	A.	I am a graduate of the University of Virginia with a B. A. degree in
14		Environmental Science. I first became involved in the industry with
15		my employment with the Washington Suburban Sanitary
16		Commission in 1979. In 1982, I was hired by an investor-owned
17		water and wastewater utility on Hilton Head Island, South
18		Carolina, serving as the Vice President and General Manager from
19		1984 to 1995.
20		In 1995, I was hired by Utilities, Inc. to serve as Project Manager
21		in the Louisiana regional office. In 1999, I became a Regional
22		Operations Manager in Florida where I was initially responsible for

2 affiliates in central Florida. In 2000, I began supervising the 3 operations and capital projects of all Utilities, Inc. affiliates located

the day to day utility operations of some of the Utilities. Inc.

- 4 in north, west, and south Florida. Effective June 2003 I became
- 5 the Regional Director in Florida with responsibility over all of the
- 6 affiliates located in Florida.

1

- 7 I previously held a Class D wastewater operator license in Maryland
- 8 and Class A certificates in both water and wastewater in South
- 9 Carolina and Louisiana. In addition, I hold a Class B water
- 10 certificate in Florida. I have attended numerous seminars,
- workshops, conferences, classes and schools covering a wide
- spectrum of water and wastewater related topics.
- 13 Q. What is the purpose of your testimony in this proceeding?
- 14 A. To sponsor the Application for Amendment to Certificates of
- 15 Authorization, as amended in its entirety. True and correct copies
- of the Amended and Restated Application for Amendment to
- 17 Certificates of Authorization (*PCF-1*) and the Second Amendment
- to Application for Amendment to Certificates of Authorization,
- including all Exhibits thereto (PCF-2), are attached to my
- testimony.
- Q. Does this conclude your direct testimony?
- 22 A. Yes it does.

TESTIMONY OF PATRICK C. FLYNN REGARDING THE APPLICATION FOR AMENDMENT TO CERTIFICATES 247-W AND 189-S IN SEMINOLE COUNTY, FLORIDA

LIST OF EXHIBITS

PCF-1 Amended and Restated Application for Amendment to Certificates of Authorization Pages 1-75

PCF-2 Second Amendment to Application for Amendment to Certificates of Authorization

Pages 76-132

BEFORE THE FLORIDA PUBLIC SERVICE COMMISSION

IN RE: Application of SANLANDO UTILITIES CORPORATION for amendment of water and wastewater certificates in Seminole County, Florida

Docket No. 040384-WS

AMENDED AND RESTATED APPLICATION FOR AMENDMENT TO CERTIFICATES OF AUTHORIZATION

SANLANDO UTILITIES CORPORATION, ("Applicant"), by and through its undersigned attorneys, and pursuant to Section 367.045(2), Florida Statutes, and Rule 25-30.036, Florida Administrative Code, files this Amended and Restated Application for Amendment of Water Certificate No. 247-W and Wastewater Certificate No. 189-S to correct inconsistencies and consolidate the legal descriptions of its certificated water and wastewater service areas as described in this Amended and Restated Application ("Consolidated Service Areas"), in Seminole County, and in support thereof states:

1. The exact name of the Applicant and the address of its principal business offices are:

Sanlando Utilities Corporation 200 Weathersfield Avenue Altamonte Springs, Florida 32714

and

Sanlando Utilities Corporation C/o Utilities, Inc. 2335 Sanders Road Northbrook, IL 60062 2. The name and address of the person authorized to receive notices and communications in respect to this application is:

Martin S. Friedman, Esquire Rose, Sundstrom & Bentley, LLP 600 S. North Lake Boulevard, Suite 160 Altamonte Springs, FL 32701 (407)830-6331 (407)830-8522 fax mfriedman@rsbattorneys.com

- 3. The Applicant has been in operation since the 1970's. Since that time, its certificated service areas have been amended a number of times.
- 4. In Docket No. 030485-SU, the Commission approved the extension of the Applicant's wastewater service area to include a new single-family development in Seminole County, Florida. In Docket No. 030667-WS, the Commission amended the Applicant's water and wastewater certificates to add and delete areas of its certificated water and wastewater service areas that overlapped with the certificated water and wastewater service areas of Florida Water Services Corporation.
- 5. In the process of reviewing and examining its certificated service areas, the Applicant discovered that it has been providing service to areas that were inadvertently not included in the existing legal description of its water and wastewater service areas. In addition, the Applicant wishes to add certain areas to its water and wastewater service areas. These areas are more fully described in Exhibit "A".
- 6. The purposes of this Application are consolidate and correct certain inconsistencies in the legal descriptions of the Applicant's certificated water and wastewater service areas, to include those areas to which the Applicant has been providing service which

are not within the current legal description, to add certain areas which are located within the Applicant's service area and to provide the Commission and the Applicant's customers with a single, consolidated, uniform legal description of the boundaries of each of its certificated water service and wastewater service areas.

- 7. As required by Rule 25-30.036, the Applicant provides the following information:
 - (a) The Applicant's complete name and address are as set out above.
- (b) The Applicant is an established utility and has both the financial and technical ability to render reasonably sufficient, adequate and efficient service. The Applicant's most recent financial statements from the Applicant's 2003 Annual Report are attached as Exhibit "B". With respect to the Applicant's technical ability, attached as Exhibit "C" is a schedule listing the operators and their license numbers. There are no outstanding Consent Orders or Notices of Violation from DEP.
- (c) To the best of the Applicant's knowledge, the provision by the Applicant of water and wastewater service to the Consolidated Service Areas is consistent with the water and wastewater sections of the Seminole County Comprehensive Plan at the time this Application is filed, as approved by the Department of Community Affairs.
- (d) Documentary evidence of the Applicant's ownership of the land on which its plants are constructed is attached as Exhibit "D".
- (e) A description of the territory proposed to be served, using township, range and section references, is attached as Exhibit "E".
 - (f) One copy of each of the detailed water and wastewater system maps

showing the lines, treatment facilities and the territory proposed to be served is attached hereto as Exhibit "F".

- (g) The Applicant is not planning to build a new wastewater treatment plant. The Applicant has completed an upgrade its Wekiva wastewater treatment plant for the purpose of providing a public access reuse system.
- (h) The Applicant has constructed a public access reuse system at its Wekiva wastewater treatment plant.
- (i) Maps of the Consolidated Service Areas showing township, range and section, are attached as Exhibits "G" (Water) and "H" (Wastewater). Full-sized maps will be provided to Commission Staff under separate cover.
- (j) The capacity of the existing lines and treatment facilities and the design capacity of the reuse system are as follows:

	Water System	Wastewater System
Capacity of Existing Lines	21,240 ERCs	12,143 ERCs
Permitted Capacity of Treatment Facilities:		
Des Pinar Knollwood Wekiva Hunt Club	5.364 mgd .576 mgd 8.928 mgd	.500 mgd N/A 2.9 mgd
Permitted Design Capacity of Reuse System	N/A	2.603 mgd

The number of wastewater ERCs for the combined systems as of the end of December 2003 is 9,268. The average daily flow for the Wekiva plant over the previous 12 months is 2.2 MGD. As of the date of this Application, the Applicant has sufficient capacity to serve

additional demand of up to 2,500 ERC's, assuming current usage patterns. The Applicant does not propose to extend its existing facilities at this time. The existing lines and treatment facilities currently serving the Consolidated Service Areas have sufficient capacity to serve the Consolidated Service Areas.

(k) The numbers and dates of permits issued by the Department of Environmental Protection are:

Water System

DEP ID No. 3591121 No expiration date

WMD CUP No. 2-117-0006AUR2 Expires Nov. 2004 Wastewater System

DEP ID No. FL0036251 (Wekiva) Expired May 26, 2004*

DEP ID No. FLA 011080 (Des Pinar) Expired May 25, 2004*

* These permits are in the process of renewal.

- (l) No new construction is anticipated; therefore the Applicant will not require financing. There will not be any impact on the Applicant's capital structure.
- (m) The Applicant serves primarily residential customers. This Application is not intended to, nor will it, affect the type or quality of service already provided by the Applicant. The amendment of the Applicant's water and wastewater certificates for the purposes described in this Application will not interrupt, curtail or otherwise affect the provision of water and wastewater service to the Applicant's existing customers.
- (n) The amendment of the Applicant's certificated water and wastewater service areas for the purposes described in this Application will not have any impact on the Applicant's rates or service availability charges.
 - (o) Attached as Exhibit "I" to this Application are the original and two copies of

the revised water and wastewater tariff sheets reflecting the Consolidated Services Areas.

Copies of the revised tariff sheets are attached to each copy of the Application.

- (p) Copies of the original water and wastewater certificates are attached as Exhibit "J". The Applicant has not been able to locate the original certificate and requests replacement certificates which incorporate the amendments requested in this Application.
- (q) Rates for the Applicant were last changed by the Commission in Order No. PSC-00-2097-AS-WS.
- (r) In response to Section 367.045(2)(c), Florida Statutes, attached hereto as Exhibit "K" is an Affidavit that the Applicant has on file with the Commission a tariff and current annual report.
- 8. The approval of this Application is in the public interest because there is a need to correct the inconsistencies in the legal descriptions of the Applicant's certificated water and wastewater service areas, to add areas which have requested service and to provide Commission Staff and the Applicant's customers with a single, consolidated, uniform description of the boundaries of the Applicant's certificated water and wastewater service areas. The amendment of the Applicant's water and wastewater certificates for these purposes will also provide certainty and greater ease of reference to both Commission Staff and the public . It is in the public interest for the Applicant's water and wastewater certificates to be amended for these purposes.
- 9. The Applicant has previously filed an Affidavit that notice of the Application was given in accordance with Section 367.045(1)(a), Florida Statutes, and Rule 25-30.030, Florida Administrative Code, by regular mail to the following:

- (1) the governing body of the municipality, county or counties in which the system or territory proposed to be served is located;
- the privately owned water utility that holds a certificate granted by the Public Service Commission and that is located within the county in which the utility or the territory proposed to be served is located;
- (3) if any portion of the proposed territory is within one mile of a county boundary, the utility shall notice the privately owned utilities located in the bordering counties and holding a certificate granted by the Commission;
- (4) the regional planning council;
- (5) the Office of Public Counsel;
- (6) the Public Service Commission's Director of Records and Reporting;
- (7) the appropriate regional office of the Department of Environmental Protection; and
- (8) the appropriate water management district;
 Copies of the Notice and a list of entities noticed shall accompany the affidavit.
- 10. The Applicant has previously filed an Affidavit that notice of the Application was given in accordance with Rule 25-30.030, Florida Administrative Code, by regular mail or personal delivery to each property owner in the Consolidated Service Areas.
- 11. The Applicant has previously filed an Affidavit that notice of the Application was published once a week in a newspaper of general circulation in the territory in

12. The Applicant has previously paid the applicable filing fee.

Respectfully submitted on this _____day of June, 2004, by:

ROSE, SUNDSTROM & BENTLEY, LLP 600 S. North Lake Boulevard Suite 160
Altamonte Springs, Florida 32701

Telephone: (407) 830-6331
Facsimile: (407) 830-8522
Email: vlord@rsbattorneys.com

Rv.

VALERIE L. LORD

M:\I ALTAMONTE\UTILITIES INC\SANLANDO\(.61) SANLANDO (2003 Terr Ext)\CONSOLIDATION\Amended App Amend Certificate - Consolidation.wpd

EXHIBIT "A"

ADDITIONS AND DELETIONS TO WATER AND WASTEWATER SERVICE AREAS

Water Service Area

That portion of Section 2, Township 21 South, Range 29 East, Seminole County, Florida being more particularly described as follows:

Begin at the Northwest corner of said Section 2, thence South for a distance of 3700 feet; thence North 55° East for a distance of 2500 feet; thence North for a distance of 850 feet; thence North 27° East for a distance of 1650 feet; thence West 2800 feet to the POINT OF BEGINNING:

AND

That portion of Section 4, Township 21 South, Range 29 East, Seminole County, Florida, being more particularly described as follows:

Begin at the Northeast corner of said Section 4; thence West for a distance of 1350 feet; thence South 40° East for a distance of 1900 feet; thence North for a distance of 1500 feet to the POINT OF BEGINNING;

AND

That portion of Section 4, Township 21 South, Range 29 East and Section 33, Township 20 South, Range 29 East, Seminole County, Florida, being more particularly described as follows:

Commence at the Northwest corner of said Section 4; thence East 2950 feet to the POINT OF BEGINNING; thence North 1100 feet; thence South 45° East along South Right-of-Way of Wekiva Springs Road 250 feet; thence South 2200 feet; thence West 500 feet; thence North 500 feet; thence North 30° East 600 feet; thence North 250 feet to the POINT OF BEGINNING;

AND

That portion of Section 7, Township 21 South, Range 29 East, Seminole County, Florida, being described as follows:

Commence at the Northeast corner of said Section 7; thence South 1320 feet to the POINT OF BEGINNING; thence South 1320 feet; thence West 1320 feet; thence North 1320 feet; thence East 1320 feet to the POINT OF BEGINNING;

AND

That portion of Section 7, Township 21 South, Range 29 East, Seminole County, Florida, being described as follows:

Commence at the Northeast corner of said Section 7; thence South 4320 feet to the POINT OF BEGINNING; thence continue South 400 feet; thence West 250 feet; thence North 400 feet; thence East 250 feet to the POINT OF BEGINNING;

AND

That portion of Section 7, Township 21 South, Range 29 East, Seminole County, Florida, being described as follows:

Commence at the Southeast corner of said Section 7; thence North 150 feet to the POINT OF BEGINNING; thence West 150 feet; thence North 200 feet; thence West 100 feet; thence North 150 feet; thence East 250 feet; thence South 350 feet to the POINT OF BEGINNING;

AND

That portion of Section 29 & 30, Township 20 South, Range 29 East, Seminole County, Florida, being described as follows:

Begin at the Southwest corner of said Section 30; thence North 550 feet; thence East 2750 feet; thence North 57° East 650 feet; thence East 400 feet; thence South 38° East 780 feet; thence North 67° East 2050 feet; thence South 36° East 600 feet; thence East 685 feet; thence North 68° East 425 feet; thence East 300 feet; thence South 360 feet; thence East 300 feet; thence North 72° East 610 feet; thence South 77° East, 630 feet; thence South 65° East 570 feet; thence South 240 feet; thence West 9800 feet to the POINT OF BEGINNING;

AND

That part of Section 14, Township 20 South, Range 29 East, Seminole County, Florida, being more particularly described as follows:

Commence at the Southwest corner of said Section 14; thence East 1320 feet to the POINT OF BEGINNING; thence North 330 feet; thence East 1320 feet; thence South 330 feet; thence West 1320 feet to the POINT OF BEGINNING;

AND

That portion of Section 22 & 27, Township 20 South, Range 29 East, Seminole County, Florida, being more particularly described as follows:

Begin at the Southeast corner of said Section 27; thence West 1960 feet; thence North 3560 feet; thence North 05° East 880 feet; thence North 45° East 620 feet; thence North 11° East 400 feet; thence East 410 feet; thence North 1200 feet; thence North 19° East 1975 feet;

thence East 310 feet; thence South 8330 feet to the POINT OF BEGINNING;

AND

That portion of Section 25, Township 20 South, Range 29 East, Seminole County Florida, being more particularly described as follows:

Begin at the Northeast corner of said Section 25; thence South 2300 feet; thence West 1900 feet; thence South 950 feet; thence West 600 feet; thence North 700 feet; thence East 250 feet; thence North 1320 feet; thence West 850 feet; thence South 850 feet; thence West 900 feet; thence South 17° West 750 feet along Southeasterly Right-of-Way of Interstate-4; thence South 36° East 700 feet; thence South 500 feet; thence West 600 feet; thence North 1600 feet; thence North 17° East 1685 feet along the Northwesterly Right-of-Way of Interstate-4; thence North 73° West 300 feet; thence North 17° East 500 feet; thence South 73° East 300 feet; thence North 17° East 300 feet; thence East 3700 feet to the POINT OF BEGINNING;

AND

That portion of Section 25, Township 20 South, Range 29 East, Seminole County, Florida being more particularly described as follows:

Commence at the Southwest corner of said Section 25; thence East 990 feet to the POINT OF BEGINNING; thence North 1320 feet; thence East 330 feet; thence South 1320 feet; thence West 330 feet to the POINT OF BEGINNING;

AND

That part of Section 25, Township 20 South, Range 29 East, Seminole County, Florida being more particularly described as follows:

Commence at the Southwest corner of Section 25; thence East 1650 feet to the POINT OF BEGINNING; thence North 660 feet; thence East 330 feet; thence South 660 feet; thence West 330 feet to the POINT OF BEGINNING;

AND

That part of Section 25, Township 20 South, Range 29 East, Seminole County, Florida being more particularly described as follows:

Commence at the Southeast corner of said Section 25; thence West 1900 feet to the POINT OF BEGINNING; thence West 150 feet; thence North 660 feet; thence East 150 feet; thence South 660 feet to the POINT OF BEGINNING.

AND

That part of Section 36, Township 20 South, Range 29 East, Seminole County, Florida being more particularly described as follows:

Commence at the Southwest corner of Section 36; thence East 600 feet to the POINT OF BEGINNING; thence North 2900 feet; thence East 2000 feet; thence North 2600 feet; thence East 200 feet; thence South 560 feet; thence East 330 feet; thence South 550 feet; thence East 400 feet; thence South 500 feet; thence East 900 feet; thence South 2300 feet; thence West 1500 feet; thence South 1400 feet; thence West 2300 feet to the POINT OF BEGINNING.

EXHIBIT "A"

ADDITIONS AND DELETIONS TO WATER AND WASTEWATER SERVICE AREAS (CONTINUED)

Wastewater Service Area

That portion of Section 1, Township 21 South, Range 29 East, Seminole County, Florida being more particularly described as follows:

Commence at the Northwest corner of said Section 1, thence East 1320 feet to the POINT OF BEGINNING; thence East 1320 feet; thence South 2640 feet; thence West 1320 feet; thence North 2640 feet to the POINT OF BEGINNING;

AND

That portion of Section 3, Township 21 South, Range 29 East, Seminole County, Florida, being more particularly described as follows:

Commence at the Southeast corner of said Section 3, Township 21 South, Range 29 East; thence 1320 feet West; thence 1320 feet North to the North Right-of-Way of State Road 434; thence 2500 feet along said Right-of-Way to the POINT OF BEGINNING; thence South 400 feet; thence West 100 feet; thence South 50 feet; thence West 100 feet; thence North 10° East 500 feet; thence East along the North Right-of-Way of State Road 434 150 feet to the POINT OF BEGINNING.

AND

That portion of Section 4, Township 21 South, Range 29 East, Seminole County, Florida, being more particularly described as follows:

Begin at the Northeast corner of said Section 4; thence West for a distance of 1350 feet; thence South 40° East for a distance of 1900 feet; thence North for a distance of 1500 feet to the POINT OF BEGINNING;

AND

That portion of Section 4, Township 21 South, Range 29 East and Section 33, Township 20 South, Range 29 East, Seminole County, Florida, being more particularly described as follows:

Commence at the Southwest corner of said Section 33; thence East 1950 feet to the POINT OF BEGINNING; thence North 1750 feet; thence South 38° East 1050 feet; thence South 2100 feet; thence West 500 feet; thence North 1250 feet; thence West 150 feet to the POINT

OF BEGINNING:

AND

That portion of Section 7, Township 21 South, Range 29 East, Seminole County, Florida, being described as follows:

Commence at the Northeast corner of said Section 7; thence South 1320 feet to the POINT OF BEGINNING; thence South 1320 feet; thence West 1320 feet; thence North 1320 feet; thence East 1320 feet to the POINT OF BEGINNING;

AND

That portion of Section 7, Township 21 South, Range 29 East, Seminole County, Florida, being described as follows:

Commence at the Northeast corner of said Section 7; thence South 4320 feet to the POINT OF BEGINNING; thence continue South 400 feet; thence West 250 feet; thence North 400 feet; thence East 250 feet to the POINT OF BEGINNING;

AND

That portion of Section 7, Township 21 South, Range 29 East, Seminole County, Florida, being described as follows:

Commence at the Southeast corner of said Section 7; thence North 150 feet to the POINT OF BEGINNING; thence West 150 feet; thence North 200 feet; thence West 100 feet; thence North 150 feet; thence East 250 feet; thence South 350 feet to the POINT OF BEGINNING;

AND

That portion of Section 29 & 30, Township 20 South, Range 29 East, Seminole County, Florida, being described as follows:

Begin at the Southwest corner of said Section 30; thence North 550 feet; thence East 2750 feet; thence North 57° East 650 feet; thence East 400 feet; thence South 38° East 780 feet; thence North 67° East 2050 feet; thence South 36° East 600 feet; thence East 685 feet; thence North 68° East 425 feet; thence East 300 feet; thence South 360 feet; thence East 300 feet; thence North 72° East 610 feet; thence South 77° East, 630 feet; thence South 65° East 570 feet; thence South 240 feet; thence West 9800 feet to the POINT OF BEGINNING;

AND

That part of Section 14, Township 20 South, Range 29 East, Seminole County, Florida, being more particularly described as follows:

Commence at the Southwest corner of said Section 14; thence East 1320 feet to the POINT OF BEGINNING; thence North 330 feet; thence East 1320 feet; thence South 330 feet; thence West 1320 feet to the POINT OF BEGINNING;

AND

That portion of Section 22 & 27, Township 20 South, Range 29 East, Seminole County, Florida, being more particularly described as follows:

Begin at the Southeast corner of said Section 27; thence West 1960 feet; thence North 3560 feet; thence North 05° East 880 feet; thence North 45° East 620 feet; thence North 11° East 400 feet; thence East 410 feet; thence North 1200 feet; thence North 19° East 1975 feet; thence East 310 feet; thence South 8330 feet to the POINT OF BEGINNING;

AND

That portion of Section 25, Township 20 South, Range 29 East, Seminole County Florida, being more particularly described as follows:

Begin at the Northeast corner of said Section 25; thence South 2300 feet; thence West 900 feet; thence South 400 feet; thence West 1000 feet; thence South 550 feet; thence West 600 feet; thence North 700 feet; thence East 250 feet; thence North 1320 feet; thence West 850 feet; thence South 800 feet; thence West 900 feet; thence South 17° West 750 feet along Southeasterly Right-of-Way of Interstate-4; thence South 36° East 700 feet; thence South 500 feet; thence West 600 feet; thence North 1600 feet; thence North 17° East 1685 feet along the Northwesterly Right-of-Way of Interstate-4; thence North 73° West 300 feet; thence North 17° East 500 feet; thence South 73° East 300 feet; thence North 17° East 300 feet; thence East 3700 feet to the POINT OF BEGINNING;

AND

That portion of Section 25, Township 20 South, Range 29 East, Seminole County, Florida being more particularly described as follows:

Commence at the Southwest corner of said Section 25; thence East 990 feet to the POINT OF BEGINNING; thence North 1320 feet; thence East 330 feet; thence South 1320 feet; thence West 330 feet to the POINT OF BEGINNING;

AND

That part of Section 25, Township 20 South, Range 29 East, Seminole County, Florida being more particularly described as follows:

Commence at the Southwest corner of said Section 25; thence East 1650 feet to the POINT OF BEGINNING; thence North 660 feet; thence East 330 feet; thence South 660 feet; thence

West 330 feet to the POINT OF BEGINNING;

AND

That part of Section 25, Township 20 South, Range 29 East, Seminole County, Florida being more particularly described as follows:

Commence at the Southeast corner of said Section 25; thence West 1900 feet to the POINT OF BEGINNING; thence West 150 feet; thence North 660 feet; thence East 150 feet; thence South 660 feet to the POINT OF BEGINNING.

AND

That part of Section 36, Township 20 South, Range 29 East, Seminole County, Florida being more particularly described as follows:

Commence at the Southwest corner of Section 36; thence East 600 feet to the POINT OF BEGINNING; thence North 2900 feet; thence East 2000 feet; thence North 2600 feet; thence East 500 feet; thence South 1280 feet; thence East 400 feet; thence South 425 feet; thence East 920 feet; thence South 2300 feet; thence West 1520 feet; thence South 1450 feet; thence West 900 feet; thence South 2400 feet; thence West 1300 feet, thence North 2425 feet, thence West 100 feet to the POINT OF BEGINNING.

EXHIBIT "B"

FINANCIAL STATEMENTS

COMPARATIVE BALANCE SHEET ASSETS AND OTHER DEBITS

ACCT.	ADDETS AND OTHER	REF.	Г	PREVIOUS	CURRENT
NO.	ACCOUNT NAME	PAGE		YEAR	YEAR
(a)	(b)	(c)		(d)	(e)
	UTILITY PLANT				<u> </u>
101-106	Utility Plant	F-7	\$	35,734,035	\$ 36,438,710
108-110	Less: Accumulated Depreciation and Amortization	F-8	1 -	16,514,673	17,483,626
	Net Plant		s_		\$ 18,955,084
114-115	Utility Plant Acquisition adjustment (Net)	F-7	├		
116*	Other Utility Plant Adjustments	1	1 -		
	Total Net Utility Plant		\$_	19,219,362	\$18,955,084
	OTHER PROPERTY AND INVESTMENTS	Γ	-		
121	Nonutility Property	F-9	s		s
122	Less: Accumulated Depreciation and Amortization				
	Net Nonutility Property		\$		s
123	Investment In Associated Companies	F-10			
124	Utility Investments	F-10	-		
125	Other Investments	F-10			
126-127	Special Funds	F-10			
	Total Other Property & Investments		\$_		S
131	CURRENT AND ACCRUED ASSETS Cash		\$		•
132	Special Deposits	F-9			
133	Other Special Deposits	F-9	-		
134	Working Funds	100			
135	Temporary Cash Investments				
141-144	Accounts and Notes Receivable, Less Accumulated Provision for Uncollectible Accounts	F-11	_	619,786	611,529
145	Accounts Receivable from Associated Companies	F-12	_		
146	Notes Receivable from Associated Companies	F-12			
151-153	Material and Supplies		-		
161	Stores Expense				
162	Prepayments			<u>-</u>	· · · · · · · · · · · · · · · · · · ·
171	Accrued Interest and Dividends Receivable		_		
172 *	Rents Receivable				
173 *	Accrued Utility Revenues		_		
174	Misc. Current and Accrued Assets	F-12	:	-	•
	Total Current and Accrued Assets		\$_	619,786	\$611,529

^{*} Not Applicable for Class B Utilities

YEAR OF REPORT 31-Dec-03

UTILITY NAME: SANLANDO UTILITIES CORPORATION

COMPARATIVE BALANCE SHEET ASSETS AND OTHER DEBITS

ACCT.		REF.	PREVIOUS	CURRENT
NO.	ACCOUNT NAME	PAGE	YEAR	YEAR
(a)	(b)	(c)	(d)	(e)
	DEFERRED DEBITS			
181	Unamortized Debt Discount & Expense	F-13	\$	\$
182	Extraordinary Property Losses	F-13		
183	Preliminary Survey & Investigation Charges			
184	Clearing Accounts			
185 *	Temporary Facilities			
186	Misc. Deferred Debits	F-14	73,757	55,016
187 *	Research & Development Expenditures			
190	Accumulated Deferred Income Taxes		103,379	106,697
	Total Deferred Debits		\$ 177,136	\$161,713
	TOTAL ASSETS AND OTHER DEBITS		\$20,016,284	\$ 19,728,326
* Not App	olicable for Class B Utilities			

NOTES TO THE BALANCE SHEET

The space below is provided for important notes regarding the balance sheet.

COMPARATIVE BALANCE SHEET EQUITY CAPITAL AND LIABILITIES

ACCT.		REF.		PREVIOUS	Т	CURRENT
NO.	ACCOUNT NAME	PAGE		YEAR	1	YEAR
(a)	(b)	(c)		(d)		(e)
	EQUITY CAPITAL				+-	
201	Common Stock Issued	F-15	S	3,575	s	3,575
204	Preferred Stock Issued	F-15	1 -		-	
202,205 *	Capital Stock Subscribed		1 ⁻		-	
203,206 *	Capital Stock Liability for Conversion		1 -		-	
207 *	Premium on Capital Stock	1	-	· · · · · · · · · · · · · · · · · · ·	-	····
209 *	Reduction in Par or Stated Value of Capital Stock		-	· · · · · · · · · · · · · · · · · · ·	-	
210 *	Gain on Resale or Cancellation of Reacquired		-		-	
	Capital Stock	1	1		1	
211	Other Paid - In Capital		1 -	7,852,000	-	8,003,414
212	Discount On Capital Stock	1	_		-	
213	Capital Stock Expense	1	-		-	
214-215	Retained Earnings	F-16	-	3,491,044	-	3,670,280
216	Reacquired Capital Stock	1	-		-	-,-,-,
218	Proprictary Capital	1	-		-	
	(Proprietorship and Partnership Only)		1			
					+	
	Total Equity Capital		\$	11,346,619	\$	11,677,269
					-	11,077,205
	LONG TERM DEBT	T			+-	
221	Bonds	F-15		and the second		
222 *	Reacquired Bonds	T				
223	Advances from Associated Companies	F-17		· · · · · · · · · · · · · · · · · · ·	-	
224	Other Long Term Debt	F-17			-	
	Total Long Term Debt		\$		S	•
	CURRENT AND ACCRUED LIABILITIES				1	
231	Accounts Payable			23,383	1	93,542
232	Notes Payable	F-18	_			
233	Accounts Payable to Associated Companies	F-18		(663,471)	-	(759,057)
234	Notes Payable to Associated Companies	F-18			_	
235	Customer Deposits			106,785	-	116,717
236	Accrued Taxes	W/S-3		221,778	_	218,367
237	Accrued Interest	F-19	_	(5,158)	_	(4,894)
238	Accrued Dividends		·			· · · · · · · · · · · · · · · · · · ·
239	Matured Long Term Debt		_		-	
240	Matured Interest		-		-	
241	Miscellaneous Current & Accrued Liabilities	F-20			[-	
			_		-	
					1	
	Total Current & Accrued Liabilities		\$	(316,683)	s	(335,325)
			-		1 -	, , , , , , , , , , , , , , , , , , ,
L					Ь	

^{*} Not Applicable for Class B Utilities

COMPARATIVE BALANCE SHEET EQUITY CAPITAL AND LIABILITIES

EQUITI CAPITAL AND LIABILITIES						
ACCT.		REF.	PREVIOUS	CURRENT		
NO.	ACCOUNT NAME	PAGE	YEAR	YEAR		
(a)	(b)	(c)	(d)	(e)		
	DEFERRED CREDITS					
251	Unamortized Premium On Debt	F-13	\$	s		
252	Advances For Construction	F-20				
253	Other Deferred Credits	F-21				
255	Accumulated Deferred Investment Tax Credits		-	-		
	Total Deferred Credits		s	s		
	OPERATING RESERVES					
261	Property Insurance Reserve	.]	\$	s		
262	Injuries & Damages Reserve					
263	Pensions and Benefits Reserve					
265	Miscellaneous Operating Reserves					
	Total Operating Reserves		\$	s		
	CONTRIBUTIONS IN ALD OF CONSTRUCTION					
271	Contributions in Aid of Construction	F-22	\$ 22,612,966	\$ 22,669,639		
272	Accumulated Amortization of Contributions					
	in Aid of Construction	F-22	13,718,651	14,344,733		
	Total Net C.I.A.C.		\$ 8,894,315	\$8,324,906		
100	ACCUMULATED DEFERRED INCOME TAXES		7			
281	Accumulated Deferred Income Taxes -			·		
	Accelerated Depreciation		\$ 68,265	\$ 43,701		
282	Accumulated Deferred Income Taxes -					
	Liberalized Depreciation					
283	Accumulated Deferred Income Taxes - Other		23,768	17,775		
	Total Accumulated Deferred Income Tax		\$92,033	\$ 61,476		
TOTAL E	QUITY CAPITAL AND LIABILITIES		\$20,016,284_	\$19,728,326_		

COMPARATIVE OPERATING STATEMENT

ACCT. NO. (a)	ACCOUNT NAME (b)	REF. PAGE (c)	PREVIOUS YEAR (d)	CURRENT YEAR * (e)
400	UTILITY OPERATING INCOME Operating Revenues	F-3(b)	\$ 4.814.576	
469, 530	Less: Guaranteed Revenue and AFPI	F-3(b)	\$ 4,814,576	\$4,801,410_
	Net Operating Revenues	123(0)	\$4,814,576	\$4,801,410
401	Operating Expenses	F-3(b)	\$ 3,304,191	\$ 3,251,541
403	Depreciation Expense: Less: Amortization of CIAC	F-3(b) F-22	\$ 1,060,203 (652,069)	\$ 1,084,410 (626,082)
	Net Depreciation Expense		\$408,134	\$458,328
406	Amortization of Utility Plant Acquisition Adjustment	F-3(b)	_	
407	Amortization Expense (Other than CIAC)	F-3(b)	7,232	7,232
408	Taxes Other Than Income	W/S-3	314,959	314,773
409	Current Income Taxes	W/S-3	179,503	63,200
410.10	Deferred Federal Income Taxes	W/S-3	(2,222)	44,871
410.11	Deferred State Income Taxes	W/S-3	(456)	(1,597)
411.10	Provision for Deferred Income Taxes - Credit	W/S-3	-	- (1,57)
412.10	Investment Tax Credits Deferred to Future Periods	W/S-3		
412.11	Investment Tax Credits Restored to Operating Income	W/S-3		
	Utility Operating Expenses		\$4,211,341	\$4,138,348_
w T	Net Utility Operating Income		\$ 603,235	\$663,062
469, 530	Add Back: Guaranteed Revenue and AFPI	F-3(b)		
413	Income From Utility Plant Leased to Others	'		
414	Gains (losses) From Disposition of Utility Property			
420	Allowance for Funds Used During Construction		-	3,810
Total Utility	y Operating Income [Enter here and on Page F-3(c)]		\$603,235	\$ 666,872

^{*} For each account, Column e should agree with Cloumns f, g and h on F-3(b)

COMPARATIVE OPERATING STATEMENT (Cont'd)

WATER SCHEDULE W-3 * (f)	WASTEWATER SCHEDULE S-3 * (g)	OTHER THAN REPORTING SYSTEMS (h)
\$1,776,724_	\$3,024,686	s
\$1,776,724_	\$ 3,024,686	\$
\$ 1,348,828	\$ 1,902,713	s -
483,674 (323,544)	600,737 (302,538)	<u> </u>
\$160,130	\$298,199	s
5,027 131,694 525 372 (13)	2,205 183,079 62,675 44,499 (1,584)	
\$1,646,563_	\$2,491,786	\$
\$130,162_	\$ 532,901	\$
2,151	1,659	
\$ 132,313	\$ 534,560	s

^{*} Total of Schedules W-3 / S-3 for all rate groups.

COMPARATIVE OPERATING STATEMENT (Cont'd)

ACCT. NO. (a)	ACCOUNT NAME (b)	REF. PAGE (c)]	PREVIOUS YEAR (d)	C	CURRENT YEAR (e)
Total Utili	ry Operating Income [from page F-3(a)]		s	603,235	s	666,872
415	OTHER INCOME AND DEDUCTIONS Revenues-Merchandising, Jobbing, and Contract Deductions		\$		s	
416	Costs & Expenses of Merchandising Jobbing, and Contract Work					
419	Interest and Dividend Income		_	(3,583)	-	(4,663)
421	Nonutility Income		_		_	
426	Miscellaneous Nonutility Expenses				-	
	Total Other Income and Deductions		\$	(3,583)	s	(4,663)
1,0	TAXES APPLICABLE TO OTHER INCOME					
408.20	Taxes Other Than Income		\$		S	
409.20	Income Taxes		_		-	
410.20	Provision for Deferred Income Taxes		_		_	
411.20	Provision for Deferred Income Taxes - Credit				-	
412.20	Investment Tax Credits - Net		_		-	
412.30	Investment Tax Credits Restored to Operating Income					
	Total Taxes Applicable To Other Income		\$	-	s	-
	INTEREST EXPENSE					
427	Interest Expense	F-19	S	320,258	\$	482,973
428	Amortization of Debt Discount & Expense	F-13	.:	-		
429	Amortization of Premium on Debt	F-13			-	
	Total Interest Expense		s_	320,258	s	482,973
	EXTRAORDINARY ITEMS					
433	Extraordinary Income		\$		s	
434	Extraordinary Deductions		· —		-	
409.30	Income Taxes, Extraordinary Items				-	
	Total Extraordinary Items		s		s_	
	NET INCOME		\$	279,394	s	179,236

Explain Extraordinary Income: NONE			
	•		

EXHIBIT "C"

LICENSED OPERATORS

Greg Lee	WW-7370B	W-6014B
Dave Christensen	WW-4550-B	W-5015B
Doug Goodwin	WW-3934C	W-2740C
Jim Swegheimer	WW-7873B	W-7183C
Jose DePedro	WW-7701B	W-7907C

EXHIBIT "D"

EVIDENCE OF LAND OWNERSHIP

EXHIBIL ...V...

:.

000 027 PCF

LXHIBIT

2 \subset マン・ショー ターバイン 445 \$2.742.50 Pt 145 4 5 4 56 Pt

BOTH LYON PATENT BULL

Signed, sealed and delivered

to be executed in its name, and its cosporate seal to be hereunte attlate, by its proper officers thereunto duly suchorized, the sattlated, by and year litter above velecen. IN WITHIES MILPEOT, the Crantor has caused there presents

.ecca off eacquist of startqo for flada andicolater posed of record, if any: this reference to said easements and aequent to December 11, 1972 and testenents and restrictions inseds bne tasvockonov enoting lie to talled fulluel of steniege mare -due printages taxes sqooks especialization lie to soil et brei bise hereby fully vertance the title to said land and vill defend the si seds ibnet bles vevnos bar fles os valisodade tulvel bar angia 500p sed 31 sells talquis sat in back bies to basist Vilulval zi al sent beancot bise Mily esnenavor years aconeso and GEA

or sky to the total, the same in the simple toreyor.

purtenances thereto belonging or in anywise appetraining. TOCETHER With all the tendengts, horeditaments and ap-

12553 65 9500A טקב-פעורניני הו ביכנוסת ג, הפיחותבף בל בסענה. The Motehyear One-Austrer of the Mortheast

the Crantee, all that certain land attuate in Sealnole County, bargain, sell, allen, remise, release, convey and confirm unto whateof is hereby acknowledged, by those presents does grant, Jen 2012sts (1910.00) and Other valuable considerations, receipe That the Grantor, for and in consideration of the sum of

: HII 3 3 3 7 7 1 7 7

(endirenogram of corporations) cives and assigns of individuals, and the sucinstitution and the heirs, legal representa-Star or satisfied all the parties to this bac "sornesd" werein the terms "Grantot" and

whose poscottice address is Post utilice Box 576, Casselberry, Florids 22707, hereinsteer called the "Grantee": e corporation extering under the lava of the State of Florida, the state of Plotide, trading and doing business as "The Wokive Bung Club." a joint venture, and having its principal place of business at sulte (1), First Federal Bullding, Orlando, Florida, business at sulte (1), First Federal Bullding, Orlando, Florida, hereinaiter called the Grancer, to SAMILADO UTILITIES COSP., SERVICE COMORATICA, a corporation extating under the lava of Tobrusey, A.S. 1973 by THE WEXIMA HUNT CLUB, INC., a corporation extiting under the law of the State of Thorids, and MACHOLIA THIS WARRENTY DEED Made and executed the /3th day to

WARRANTY CIES

~ P

> トコモ وانان

Lever Duting

Attest: L'CC

ricoctia semité com

Socretary W

STATE OF TESHICA COUNTY OF DELNCE

I HEREBY CERTIFY that on this day, before me, an officer duly authorized in the State and County aforesaid to take acknowledgments, personally appeared LESTER N. MANDELL and JOHN F. LOWNDES, well known to me to be the President and Assistant Secretary respectively of TRE WEXIWA MUNT CLUB, INC., and that they severally acknowledged executing the same in the presence of two subscribing witnesses freely and voluntarily under authority duly vested in said corporation and that the seal affixed thereto is the true corporate seal of said corporation.

WITHESS my hand and official seal in the County and State last aforesaid this 13 1 day of February, A.D. 1973; Fig.

Notary Public William Office St.

STATE OF FLORIDA . COUNTY OF ORANGE

I MIREBY CERTIFY that on this day, before me, an officer duly authorized in the State and County aforesaid to take acknowledgements, personally appeared MALD 2. One and viscists to will know to be to be the President and Secretary respectively of MACHOLIA SERVICE CORPORATION, and that they severally acknowledged executing the same in the presence of two subscribing vitnesses freely and voluntarily under authority duly vested in said corporation and that the seal affixed thereto is the true corporate seal of said corporation.

WITNESS my hand and official seal in the County and State last aforesaid this 1450 day of February, A.D. 1973.

Notary Public

My Comission Explant

Wy Comission of Notary Public

My Commission of Notary Pu

CORDA SURIAL SUR

II mi + OLI COU + I

122101 This Warrally First Main and amount to the for the courses OVERSTREET INVESTMENT COMPANY, a florida comporación,

· representation and union the base of 710-161 Louisia 205 Taxa Pine Street, Orlando, Plorida Louisia Gelfalda ponto. 12 the state beginned the state of the state of

ENTLY DO UTILITIES CORP., a Florida emporation

-hore promites enders in Post Office Box 27, Casselbarry, Florida

harmalla with the granters

Wilnesselli: That the granier for and in consideration of the sun of \$ 10.00 valuable considerations, exercise whereal is hereby acknowledged, by these presents does great, bargain, and Il Caunty, Florida, miss

allen, males, releve, convey and mafter unto the greater, all that cretain land situate in Seminola 1. Lots 1, 2, 1 and 20, Block H, of Tract 17, of SANLANCO SPRINGS,

according to the plan thereof as recorded in Plan Book 1, Page 55, Public Records of Sestinola County, Florida; and
That person of Lot 5, Slock A, of Michiganon THIRD Applification PLAT as recorded in Plat Book 16, Pages 61 and 62, Public Records; of Caminole County, Florida, beginning at the Southeast corner of Bode Avenue and Povell Straet, thence run Woat 64,706 feet, thence man Southerly 31.27 feet, them, and Southeasterly along the South line of said Lot 9, 50 feet, thence tation to Point of Beginning: and

All that part of the Southeast 1/4 of the Southeast 1/4 of Saction 3, Tounghip 21 South, Range 20 East, Seminole County, Florida, lying Scutherly of the Seaboard Coast Line Rallroad and Northerly ه د ۱۳۵۰ کا د دوده ا

logether with ill the territories, hardstements and uppertenences therein belonging or in eno operlaining.

To Have and to Hold, the some in fee much forces.

Find the pronter hereby represents with soid pronter that it is buildly sound of feel band on for umple: that it has good right and bull outlied out the that it has it kinds full com more the pite to seld band and will defined the some occurred the bull claims of all amore whomas and the boil in live of all moinbroners except three accounting audiequent 4-THOE 31, 197:

In Biliness Buterest it could be comed the second to he can wond in its name, and its commons and to be how with either it by the some affice thereinto duly without the day and your foil above wallow

OVERETREET INVESTMENT COMPANY

ORANGE

R. T. Overstreet and Mildred Overstreet

000 029 PCF

Know LOOD P WELL 3

Saider Maria

tal B. Zaggen

mantig Deed

0.6.2.2.0

This War anty Deed Material 34 in il November A. D. 19 671, WILLIAM 7. CILLIES and CLADYS X. CILLIES, his wife Lowering too walked the mounter, to SANLUIDO UTILITIES COAP. where medaline ulders is Drawer 607, Fern Park, Florida Lorente parties the printers Witnessells: That the number be and to constituently of the sum of 1 20.00 reductive considerations, excelpt whereof to bearing acknowledged, beerly grants, beginners, sells, oliver, in and releases engrees and conflicts outs the granter oil that certain hand situate in Seminolo County, Florida, 1814 Lot 19, DES PINAR ACRES, according to the plat thereof as recorded in Plat Book 12, Page 52, Public Records of Seminolo County, Florida, less the right-of-way for Interstate Road it: said proparty is located in Section 35, Township 20 South, Range 29 East. Together with all the tenements heredisements and unpurtenences there belonging or in my To Have and to Hold, the was in fee made joiners. find the granter hereby covenante with said pronter that the granter to buildly soited of said and in fer simple: that the provider has good right and Luriel survey to sell and convey said land; that he prenty hereby fully corrents the title to sold land and will defend the some occinis the lowful chin of all present who more rest and that said and to free of all encomprances, except lairs according subsecure 10 Drember :1. 19 69. In Wilness Whereof, the and greater has signed and realed there presents the day and par FLORIDA COUNTY OF 534:05 I HERRIN' CHRISTIY that me this day befine me, an affice date arrived and in the County Survey to take emille apprised William F. Sillies and Cladys K. Cillias, his wife

record different and they are entired before as that they

State line therein this

n = =. :... ; ···.

000 031 PCF

DES AUAR PLAM I

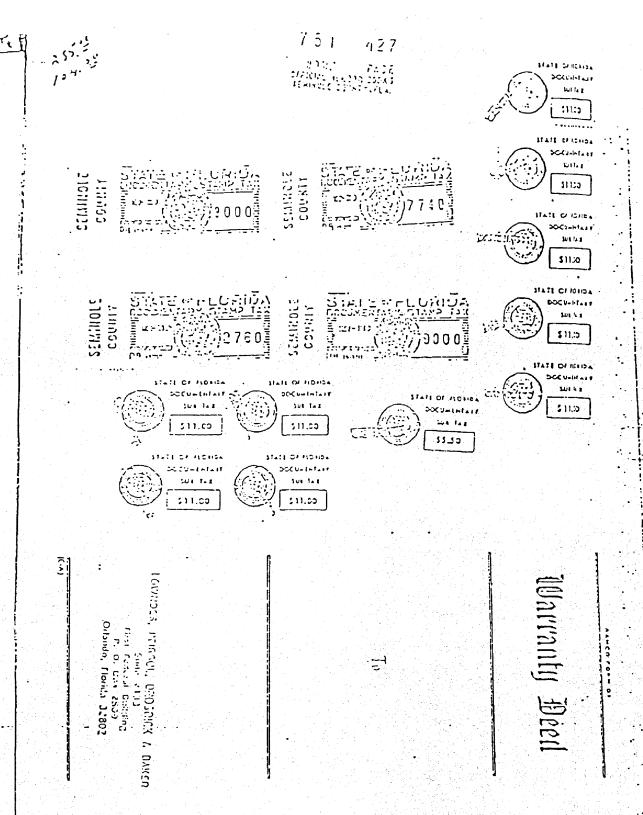


EXHIBIT "E"

CONSOLIDATED SERVICE AREAS

REVISED WATER SERVICE AREA

A tract of land lying in Township 20 South, Range 29 East and Township 21 South, Range 29 East, Seminole County, Florida, being more particularly described as follows:

Begin at the Southwest corner of Section 30 Township 20 South, Range 29 East; thence North 550 feet; thence East 2750 feet; thence North 57° East 650 feet; thence East 400 feet; thence South 38° East 780 feet; thence North 67° East 2050 feet; thence South 36° East 600 feet; thence East 685 feet; thence North 68° East 425 feet; thence East 300 feet; thence South 360 feet; thence East 300 feet; thence North 72° East 610 feet; thence South 77° East 630 feet; thence South 65° East 570 feet; thence South 240 feet; thence East along the South line of Section 29, Township 20 South, Range 29 East for 1300 feet to the Northwest corner of Section 33, Township 20 South, Range 29 East; thence East 5280 feet to the Northwest corner of Section 34, Township 20 South, Range 29 East; thence East 3320 feet; thence North 3560 feet; thence North 05° East 880 feet; thence North 45° East 620 feet; thence North 11° East 400 feet; thence East 410 feet; thence North 1200 feet; thence North 19° East 1975 feet; thence East 310 feet; to the West line of Section 23, Township 20 South, Range 29 East; thence North 2300 feet to the Northwest corner of said Section 23; thence East 1320 feet; thence North 330 feet; thence East 1320 feet; thence South 330 feet: thence East 2640 feet; to the Northeast corner of said Section 23; thence continue East along the North line of Section 24, Township 20 South, Range 29 East for 2400 feet to the West Rightof-Way of Interstate No. 4, thence South 17° West along said Right-of-Way for 5500 feet to the North line of Section 25, Township 20 South, Range 29 East; thence East 3700 feet to the Northeast corner of said Section 25; thence South 2300 feet; thence West 950 feet; thence South 330 feet; thence West 950 feet; thence South 2640 feet to the North line of Section 36, Township 20 South, Range 29 East; thence East 200 feet; thence South 750 feet; thence East 300 feet; thence South 600 feet; thence East 400 feet; thence South 500 feet: thence East 900 feet to the East line of said Section 36; thence South 2300 feet; thence West 1500 feet; thence South 1500 feet to the North line of Section 1, Township 21 South, Range 29 East; thence West 850 feet; thence South 2640 feet; thence West 1320 feet; thence South 330 feet; thence West 660 feet; thence North 330 feet; thence West 660 to the West line of Section 1: thence South 660 feet along the East line of Section 2, Township 21 South, Range 29 East: thence West 660 feet; thence North 660 feet; thence West 660 feet; thence South 300 feet; thence South 50° West for 700 feet; thence West 1500 feet; thence North 850 feet; thence South 55° West for 2500 feet to the East line of Section 3, Township 21 South, Range 29 East; thence South along said East line of Section 3 for 1320 feet to the Northeast corner of Section 10, Township 21 South, Range 29 East; thence South 2800 feet; thence West for 1320 feet; thence South 1320 feet; thence East for 660 feet; thence North for 660 feet: thence East for 660 feet; thence South 1980 feet to the Southeast corner of Section 10. Township 21 South, Range 29 East; thence West along the South line of said Section 10 for

2640 feet: thence North for 5280 feet to the Northwest corner of the Northeasterly 1/4 of said Section 10; thence East for 1320 feet; thence North for 1320 feet to the North Right-of-Way of State Road 434; thence West along said Right-of-Way 2500 feet to Wekiva Springs Road; thence North 45° West along Wekiva Springs Road for 3500 feet; thence South 1000 feet; thence West 1320 feet; thence North 52° West for 850 feet; thence North 1450 feet to the Northeast corner of the Northwest ¼ of Section 4, Township 21 South, Range 29 East; thence West 1320 feet; thence South for 3800 feet; thence West for 1320 feet; thence South 1320 feet to the Southwest corner of said Section 4; thence continue South along the East line of Section 8, Township 21 South, Range 29 East for 1320 feet; thence West 3000 feet; thence South for 660 feet; thence East for 360 feet; thence South for 1980 feet; thence East for 1320 feet; thence South for 1320 feet to the Southwest corner of the Southeast 1/4 of the Southeast 1/4 of said Section 8; thence continue South for 800 feet; thence West for 260 feet; thence South for 200 feet; thence West for 400 feet; thence North for 200 feet; thence West for 660 feet; thence South for 1980 feet; thence West for 1320 feet; thence North for 2500 feet: thence West for 1320 feet; thence North 140 feet to the Southeast corner of Section 7. Township 21 South, Range 29 East; thence North 150 feet; thence West 150 feet; thence North 50 feet; thence West 550 feet; thence South 50 feet; thence West 320 feet; thence North 1200 feet; thence East 1020 feet to the East line of said Section 7; thence North 1320 feet: thence West 1320 feet; thence North 1320 feet; thence West 3960 feet to the West line of said Section 7; thence North 1320 feet to the Southwest corner of Section 6, Township 21 South, Range 29 East; thence North 5280 feet to the Northwest corner of said Section 6 and the Southwest corner of Section 31, Township 20 South, Range 29 East; thence North 5280 feet to the POINT OF BEGINNING.

LESS: Commence at the Northwest corner of Section 5, Township 21 South, Range 29 East; thence 1320 feet West; thence South 1008 feet to the POINT OF BEGINNING; thence West 190 feet; thence South 500 feet; thence East 190 feet; thence South 1132 feet; thence East 1320 feet; thence North 1320 feet; thence West 1320 feet; thence North 312 feet to the POINT OF BEGINNING.

EXHIBIT "E" (CONTINUED)

CONSOLIDATED SERVICE AREAS

REVISED WASTEWATER SERVICE AREA

A tract of land lying in Township 20 South, Range 29 East and Township 21 South, Range 29 East, Seminole County, Florida, being more particularly described as follows:

Begin at the Southwest corner of Section 30 Township 20 South, Range 29 East; thence North 550 feet; thence East 2750 feet; thence North 57° East 650 feet; thence East 400 feet: thence South 38° East 780 feet; thence North 67° East 2050 feet; thence South 36° East 600 feet; thence East 685 feet; thence North 68° East 425 feet; thence East 300 feet; thence South 360 feet; thence East 300 feet; thence North 72° East 610 feet; thence South 77° East 630 feet; thence South 65° East 570 feet; thence South 240 feet; thence East along the South line of Section 29, Township 20 South, Range 29 East for 1300 feet to the Northwest corner of Section 33, Township 20 South, Range 29 East; thence East 5280 feet to the Northwest corner of Section 34, Township 20 South, Range 29 East; thence East 3320 feet; thence North 3560 feet; thence North 05° East 880 feet; thence North 45° East 620 feet; thence North 11° East 400 feet; thence East 410 feet; thence North 1200 feet; thence North 19° East 1975 feet; thence East 310 feet; to the West line of Section 23, Township 20 South, Range 29 East; thence North 2300 feet to the Northwest corner of said Section 23; thence East 1320 feet; thence North 330 feet; thence East 1320 feet; thence South 330 feet; thence East 2640 feet; to the Northeast corner of said Section 23; thence continue East along the North line of Section 24, Township 20 South, Range 29 East for 2400 feet to the West Rightof-Way of Interstate No. 4, thence South 17° West along said Right-of-Way for 5500 feet to the North line of Section 25, Township 20 South, Range 29 East; thence East 3700 feet to the Northeast corner of said Section 25; thence South 2300 feet; thence West 950 feet; thence South 330 feet; thence West 950 feet; thence South 2640 feet to the North line of Section 36, Township 20 South, Range 29 East; thence East 200 feet; thence South 750 feet; thence East 300 feet; thence South 600 feet; thence East 400 feet; thence South 500 feet; thence East 900 feet to the East line of said Section 36; thence South 2300 feet; thence West 1500 feet; thence South 1500 feet to the North line of Section 1, Township 21 South, Range 29 East; thence West 850 feet; thence South 2640 feet; thence West 1320 feet; thence South 660 feet; thence West 4600 feet; thence North 850 feet to the North Right-of-Way of State Road 434; thence South 60° West 500 feet; thence South along the West Right-of-Way of Interstate No. 4 for 2700 feet; thence West 1700 feet to the Northwest corner of Section 11, Township 21 South, Range 29 East and the Northeast corner of Section 10, Township 21 South, Range 29 East; thence South 2800 feet; thence West for 1320 feet; thence South 1320 feet; thence East for 660 feet; thence North for 660 feet; thence East for 660 feet; thence South 1980 feet to the Southeast corner of Section 10, Township 21 South, Range 29 East; thence West along the South line of said Section 10 for 2640 feet; thence North for 5280 feet to the Northwest corner of the Northeasterly 1/4 of said Section 10; thence East for

22 000 035 PCF

1320 feet to the North Right-of-Way of State Road 434; thence West 2625 feet; thence South 400 feet; thence West 100 feet; thence South 50 feet; thence West 100 feet; thence North 10° East for 500 feet; thence West along the North Right-of-Way of State Road 434 for 800 feet; thence North 800 feet; thence North 45° West 500 feet; thence West 1200 feet; thence North 52° West 700 feet; thence North 30° East 300 feet; thence West 600 feet; thence North 52° West for 850 feet; thence North 1450 feet to the Northeast corner of the Northwest 1/4 of Section 4, Township 21 South, Range 29 East; thence West 1320 feet; thence South for 3800 feet; thence West for 1320 feet; thence South 1320 feet to the Southwest corner of said Section 4; thence continue South along the East line of Section 8, Township 21 South, Range 29 East for 1320 feet; thence West 3000 feet; thence South for 660 feet; thence East for 360 feet; thence South for 1980 feet; thence East for 1320 feet; thence South for 1320 feet to the Southwest corner of the Southeast 1/4 of the Southeast 1/4 of said Section 8; thence continue South for 800 feet; thence West for 260 feet; thence South for 200 feet; thence West for 400 feet; thence North for 200 feet; thence West for 660 feet; thence South for 1980 feet; thence West for 1320 feet; thence North for 2500 feet; thence West for 1320 feet; thence North 140 feet to the Southeast corner of Section 7, Township 21 South, Range 29 East; thence North 150 feet; thence West 150 feet; thence North 50 feet; thence West 550 feet; thence South 50 feet; thence West 320 feet; thence North 1200 feet; thence East 1020 feet to the East line of said Section 7; thence North 1320 feet; thence West 1320 feet; thence North 1320 feet; thence West 3960 feet to the West line of said Section 7; thence North 1320 feet to the Southwest corner of Section 6, Township 21 South, Range 29 East; thence North 5280 feet to the Northwest corner of said Section 6 and the Southwest corner of Section 31, Township 20 South, Range 29 East; thence North 5280 feet to the POINT OF BEGINNING.

LESS: Commence at the Northwest corner of Section 5, Township 21 South, Range 29 East; thence 1320 feet West; thence South 1008 feet to the POINT OF BEGINNING; thence West 190 feet; thence South 500 feet; thence East 190 feet; thence South 1132 feet; thence East 1320 feet; thence North 1320 feet; thence West 1320 feet; thence North 312 feet to the POINT OF BEGINNING.

23 000 036 PCF

EXHIBIT "F"

DETAILED SYSTEM MAPS

(To be provided directly to Staff)

EXHIBIT "G"

CONSOLIDATED WATER SERVICE AREA MAP

(To be provided directly to Staff)

EXHIBIT "H"

CONSOLIDATED WASTEWATER SERVICE AREA MAP

(To be provided directly to Staff)

EXHIBIT "I"

REVISED TARIFF PAGES

SANLANDO UTILITIES CORPORATION WATER TARIFF

SECOND REVISED SHEET NO. 3.0 CANCELS FIRST REVISED SHEET NO. 3.0

TERRITORY SERVED

CERTIFICATE NUMBER - 247-W

COUNTY -

SEMINOLE

COMMISSION ORDER(s) APPROVING TERRITORY SERVED -

Order Number	Date Issued	Docket Number	Filing Type
7128	02/26/76	75037-WS	
8354	06/12/78	780097-W	
9846	03/03/81	800643-WS	
9843	03/03/81	780727-W	
		780813-WS	
		780952-W	
10084	06/19/81	810179-WS	
10326	10/07/81	810362-WS	
12567	09/30/83	830237-WS	
14180	03/14/85	840436-WS	
15331	11/04/85	850551-WS	
15750	02/26/86	860066-WS	
16748	10/20/86	861178-WS	
PSC-99-0152-FOF-WS	01/25/99	980957-WS	
PSC-04-0532-AS-WS	05/25/04	030667-WS	

LAWRENCE SCHUMACHER ISSUING OFFICER

SANLANDO UTILITIES CORPORATION WATER TARIFF

DESCRIPTION OF TERRITORY

A tract of land lying in Township 20 South, Range 29 East and Township 21 South, Range 29 East, Seminole County, Florida, being more particularly described as follows:

Begin at the Southwest corner of Section 30 Township 20 South, Range 29 East; thence North 550 feet; thence East 2750 feet; thence North 57° East 650 feet; thence East 400 feet; thence South 38° East 780 feet; thence North 67° East 2050 feet; thence South 36° East 600 feet; thence East 685 feet; thence North 68° East 425 feet; thence East 300 feet; thence South 360 feet; thence East 300 feet; thence North 72' East 610 feet; thence South 77° East 630 feet; thence South 65° East 570 feet; thence South 240 feet; thence East along the South line of Section 29, Township 20 South, Range 29 East for 1300 feet to the Northwest corner of Section 33, Township 20 South, Range 29 East; thence East 5280 feet to the Northwest corner of Section 34, Township 20 South, Range 29 East; thence East 3320 feet; thence North 3560 feet; thence North 05° East 880 feet; thence North 45° East 620 feet; thence North 11° East 400 feet; thence East 410 feet; thence North 1200 feet; thence North 19° East 1975 feet; thence East 310 feet; to the West line of Section 23, Township 20 South, Range 29 East; thence North 2300 feet to the Northwest corner of said Section 23; thence East 1320 feet; thence North 330 feet; thence East 1320 feet; thence South 330 feet; thence East 2640 feet; to the Northeast corner of said Section 23; thence continue East along the North line of Section 24, Township 20 South, Range 29 East for 2400 feet to the West Right-of-Way of Interstate No. 4. thence South 17° West along said Right-of-Way for 5500 feet to the North line of Section 25, Township 20 South, Range 29 East; thence East 3700 feet to the Northeast corner of said Section 25; thence South 2300 feet; thence West 950 feet; thence South 330 feet; thence West 950 feet; thence South 2640 feet to the North line of Section 36, Township 20 South, Range 29 East; thence East 200 feet; thence South 750 feet; thence East 300 feet; thence South 600 feet; thence East 400 feet; thence South 500 feet; thence East 900 feet to the East line of said Section 36; thence South 2300 feet; thence West 1500 feet; thence South 1500 feet to the North line of Section 1, Township 21 South, Range 29 East; thence West 850 feet; thence South 2640 feet; thence West 1320 feet;

(Continued on Sheet No. 3.2)

LAWRENCE SCHUMACHER ISSUING OFFICER

FIRST REVISED SHEET NO. 3.2 REPLACES ORIGINAL SHEET NO. 3.2

SANLANDO UTILITIES CORPORATION WATER TARIFF

(Continued from Sheet No. 3.1)

thence South 330 feet; thence West 660 feet; thence North 330 feet; thence West 660 to the West line of Section 1; thence South 660 feet along the East line of Section 2, Township 21 South, Range 29 East; thence West 660 feet; thence North 660 feet; thence West 660 feet; thence South 300 feet; thence South 50° West for 700 feet; thence West 1500 feet; thence North 850 feet; thence South 55° West for 2500 feet to the East line of Section 3, Township 21 South, Range 29 East; thence South along said East line of Section 3 for 1320 feet to the Northeast corner of Section 10, Township 21 South, Range 29 East; thence South 2800 feet; thence West for 1320 feet; thence South 1320 feet; thence East for 660 feet; thence North for 660 feet; thence East for 660 feet; thence South 1980 feet to the Southeast corner of Section 10, Township 21 South, Range 29 East; thence West along the South line of said Section 10 for 2640 feet; thence North for 5280 feet to the Northwest corner of the Northeasterly ¼ of said Section 10; thence East for 1320 feet; thence North for 1320 feet to the North Right-of-Way of State Road 434; thence West along said Right-of-Way 2500 feet to Wekiva Springs Road; thence North 45° West along Wekiva Springs Road for 3500 feet; thence South 1000 feet; thence West 1320 feet; thence North 52° West for 850 feet; thence North 1450 feet to the Northeast corner of the Northwest 1/4 of Section 4, Township 21 South, Range 29 East; thence West 1320 feet; thence South for 3800 feet; thence West for 1320 feet; thence South 1320 feet to the Southwest corner of said Section 4; thence continue South along the East line of Section 8, Township 21 South, Range 29 East for 1320 feet; thence West 3000 feet; thence South for 660 feet; thence East for 360 feet; thence South for 1980 feet; thence East for 1320 feet; thence South for 1320 feet to the Southwest corner of the Southeast 1/4 of the Southeast 1/4 of said Section 8; thence continue South for 800 feet; thence West for 260 feet; thence South for 200 feet; thence West for 400 feet; thence North for 200 feet; thence West for 660 feet; thence South for 1980 feet; thence West for 1320 feet; thence North for 2500 feet; thence West for 1320 feet; thence North 140 feet to the Southeast corner of Section 7, Township 21 South, Range 29 East; thence North 150 feet; thence West 150 feet; thence North 50 feet; thence West 550 feet; thence South 50 feet; thence West 320

(Continued on Sheet No. 3.3)

LAWRENCE SCHUMACHER
ISSUING OFFICER

FIRST REVISED SHEET NO. 3.3 REPLACES ORIGINAL SHEET NO. 3.3

SANLANDO UTILITIES CORPORATION WATER TARIFF

(Continued from Sheet No. 3.2)

feet; thence North 1200 feet; thence East 1020 feet to the East line of said Section 7; thence North 1320 feet; thence West 1320 feet; thence West 3960 feet to the West line of said Section 7; thence North 1320 feet to the Southwest corner of Section 6, Township 21 South, Range 29 East; thence North 5280 feet to the Northwest corner of said Section 6 and the Southwest corner of Section 31, Township 20 South, Range 29 East; thence North 5280 feet to the POINT OF BEGINNING.

LESS: Commence at the Northwest corner of Section 5, Township 21 South, Range 29 East; thence 1320 feet West; thence South 1008 feet to the POINT OF BEGINNING; thence West 190 feet; thence South 500 feet; thence East 190 feet; thence South 1132 feet; thence East 1320 feet; thence North 1320 feet; thence West 1320 feet; thence North 312 feet to the POINT OF BEGINNING.

LAWRENCE SCHUMACHER ISSUING OFFICER

<u>PRESIDENT</u> TITLE

FIRST REVISED SHEET NOS. 3.4-3.9 SANLANDO UTILITIES CORPORATION REPLACES ORIGINAL SHEET NOS. 3.4-3.9 WATER TARIFF

DELETED

LAWRENCE SCHUMACHER ISSUING OFFICER

TERRITORY SERVED

CERTIFICATE NUMBER - 247-W

COUNTY -

SEMINOLE

COMMISSION ORDER(s) APPROVING TERRITORY SERVED -

Order Number	Date Issued	Docket Number	Filing Type
7128	02/26/76	75037-WS	
8354	06/12/78	780097-W	
9846	03/03/81	800643-WS	
9843	03/03/81	780727-W	
		780813-WS	•
		780952-W	
10084	06/19/81	810179-WS	
10326	10/07/81	810362-WS	
12567	09/30/83	830237-WS	
14180	03/14/85	840436-WS	
15331	11/04/85	850551-WS	
15750	02/26/86	860066-WS	
16748	10/20/86	861178-WS	
PSC-99-0152-F0F-WS	01/25/99	980957-WS	
PSC-04-0532-AS-WS	05/25/04	030667-WS	

LAWRENCE SCHUMACHER ISSUING OFFICER

DESCRIPTION OF TERRITORY

A tract of land lying in Township 20 South, Range 29 East and Township 21 South, Range 29 East, Seminole County, Florida, being more particularly described as follows:

Begin at the Southwest corner of Section 30 Township 20 South, Range 29 East; thence North 550 feet; thence East 2750 feet; thence North 57° East 650 feet; thence East 400 feet; thence South 38° East 780 feet; thence North 67° East 2050 feet; thence South 36° East 600 feet; thence East 685 feet; thence North 68° East 425 feet; thence East 300 feet; thence South 360 feet; thence East 300 feet; thence North 72° East 610 feet; thence South 77° East 630 feet; thence South 65° East 570 feet; thence South 240 feet; thence East along the South line of Section 29, Township 20 South, Range 29 East for 1300 feet to the Northwest corner of Section 33, Township 20 South, Range 29 East; thence East 5280 feet to the Northwest corner of Section 34, Township 20 South, Range 29 East; thence East 3320 feet; thence North 3560 feet; thence North 05° East 880 feet; thence North 45° East 620 feet; thence North 11° East 400 feet; thence East 410 feet; thence North 1200 feet; thence North 19° East 1975 feet; thence East 310 feet; to the West line of Section 23, Township 20 South, Range 29 East; thence North 2300 feet to the Northwest corner of said Section 23; thence East 1320 feet; thence North 330 feet; thence East 1320 feet; thence South 330 feet; thence East 2640 feet; to the Northeast corner of said Section 23; thence continue East along the North line of Section 24, Township 20 South, Range 29 East for 2400 feet to the West Right-of-Way of Interstate No. 4, thence South 17° West along said Right-of-Way for 5500 feet to the North line of Section 25, Township 20 South, Range 29 East; thence East 3700 feet to the Northeast corner of said Section 25; thence South 2300 feet; thence West 950 feet; thence South 330 feet; thence West 950 feet; thence South 2640 feet to the North line of Section 36, Township 20 South, Range 29 East: thence East 200 feet; thence South 750 feet; thence East 300 feet; thence South 600 feet; thence East 400 feet; thence South 500 feet; thence East 900 feet to the East line of said Section 36; thence South 2300 feet; thence West 1500 feet; thence South 1500 feet to the North line of Section 1, Township 21 South, Range 29 East; thence West 850 feet; thence South 2640 feet; thence West 1320 feet;

(Continued on Sheet No. 3.2)

LAWRENCE SCHUMACHER ISSUING OFFICER

FIRST REVISED SHEET NO. 3.2 REPLACES ORIGINAL SHEET NO. 3.2

SANLANDO UTILITIES CORPORATION WATER TARIFF

(Continued from Sheet No. 3.1)

thence South 330 feet; thence West 660 feet; thence North 330 feet; thence West 660 to the West line of Section 1; thence South 660 feet along the East line of Section 2, Township 21 South, Range 29 East; thence West 660 feet; thence North 660 feet; thence West 660 feet; thence South 300 feet; thence South 50° West for 700 feet; thence West 1500 feet; thence North 850 feet; thence South 55° West for 2500 feet to the East line of Section 3, Township 21 South, Range 29 East; thence South along said East line of Section 3 for 1320 feet to the Northeast corner of Section 10, Township 21 South, Range 29 East; thence South 2800 feet; thence West for 1320 feet; thence South 1320 feet; thence East for 660 feet; thence North for 660 feet; thence East for 660 feet; thence South 1980 feet to the Southeast corner of Section 10, Township 21 South, Range 29 East; thence West along the South line of said Section 10 for 2640 feet; thence North for 5280 feet to the Northwest corner of the Northeasterly ¼ of said Section 10; thence East for 1320 feet; thence North for 1320 feet to the North Right-of-Way of State Road 434; thence West along said Right-of-Way 2500 feet to Wekiva Springs Road; thence North 45° West along Wekiva Springs Road for 3500 feet; thence South 1000 feet; thence West 1320 feet; thence North 52° West for 850 feet; thence North 1450 feet to the Northeast corner of the Northwest 1/4 of Section 4, Township 21 South, Range 29 East; thence West 1320 feet; thence South for 3800 feet; thence West for 1320 feet; thence South 1320 feet to the Southwest corner of said Section 4; thence continue South along the East line of Section 8, Township 21 South, Range 29 East for 1320 feet; thence West 3000 feet; thence South for 660 feet; thence East for 360 feet; thence South for 1980 feet; thence East for 1320 feet; thence South for 1320 feet to the Southwest corner of the Southeast 1/4 of the Southeast 1/4 of said Section 8; thence continue South for 800 feet; thence West for 260 feet; thence South for 200 feet; thence West for 400 feet; thence North for 200 feet; thence West for 660 feet; thence South for 1980 feet; thence West for 1320 feet; thence North for 2500 feet; thence West for 1320 feet; thence North 140 feet to the Southeast corner of Section 7, Township 21 South, Range 29 East; thence North 150 feet; thence West 150 feet; thence North 50 feet; thence West 550 feet; thence South 50 feet; thence West 320

(Continued on Sheet No. 3.3)

LAWRENCE SCHUMACHER ISSUING OFFICER

FIRST REVISED SHEET NO. 3.3 REPLACES ORIGINAL SHEET NO. 3.3

SANLANDO UTILITIES CORPORATION WATER TARIFF

(Continued from Sheet No. 3.2)

feet; thence North 1200 feet; thence East 1020 feet to the East line of said Section 7; thence North 1320 feet; thence West 1320 feet; thence West 3960 feet to the West line of said Section 7; thence North 1320 feet to the Southwest corner of Section 6, Township 21 South, Range 29 East; thence North 5280 feet to the Northwest corner of said Section 6 and the Southwest corner of Section 31, Township 20 South, Range 29 East; thence North 5280 feet to the POINT OF BEGINNING.

LESS: Commence at the Northwest corner of Section 5, Township 21 South, Range 29 East; thence 1320 feet West; thence South 1008 feet to the POINT OF BEGINNING; thence West 190 feet; thence South 500 feet; thence East 190 feet; thence South 1132 feet; thence East 1320 feet; thence North 1320 feet; thence West 1320 feet; thence North 312 feet to the POINT OF BEGINNING.

LAWRENCE SCHUMACHER ISSUING OFFICER

<u>PRESIDENT</u> TITLE

FIRST REVISED SHEET NOS. 3.4-3.9 SANLANDO UTILITIES CORPORATION REPLACES ORIGINAL SHEET NOS. 3.4-3.9 WATER TARIFF

DELETED

LAWRENCE SCHUMACHER ISSUING OFFICER

TERRITORY SERVED

CERTIFICATE NUMBER - 247-W

COUNTY -

SEMINOLE

COMMISSION ORDER(s) APPROVING TERRITORY SERVED -

Order Number	Date Issued	Docket Number	Filing Type
7128	02/26/76	75037-WS	
8354	06/12/78	780097-W	
9846	03/03/81	800643-WS	
9843	03/03/81	780727-W	
		780813-WS	
		780952-W	
10084	06/19/81	810179-WS	
10326	10/07/81	810362-WS	
12567	09/30/83	830237-WS	
14180	03/14/85	840436-WS	
15331	11/04/85	850551-WS	
15750	02/26/86	860066-WS	
16748	10/20/86	861178-WS	
PSC-99-0152-FOF-WS	01/25/99	980957-WS	
PSC-04-0532-AS-WS	05/25/04	030667-WS	
 Construction of the property of t			

LAWRENCE SCHUMACHER ISSUING OFFICER

DESCRIPTION OF TERRITORY

A tract of land lying in Township 20 South, Range 29 East and Township 21 South, Range 29 East, Seminole County, Florida, being more particularly described as follows:

Begin at the Southwest corner of Section 30 Township 20 South, Range 29 East; thence North 550 feet; thence East 2750 feet; thence North 57° East 650 feet; thence East 400 feet; thence South 38° East 780 feet; thence North 67° East 2050 feet; thence South 36° East 600 feet; thence East 685 feet; thence North 68° East 425 feet; thence East 300 feet; thence South 360 feet; thence East 300 feet; thence North 72° East 610 feet; thence South 77° East 630 feet; thence South 65° East 570 feet; thence South 240 feet; thence East along the South line of Section 29, Township 20 South, Range 29 East for 1300 feet to the Northwest corner of Section 33, Township 20 South, Range 29 East; thence East 5280 feet to the Northwest corner of Section 34, Township 20 South, Range 29 East; thence East 3320 feet; thence North 3560 feet; thence North 05° East 880 feet; thence North 45° East 620 feet; thence North 11° East 400 feet; thence East 410 feet; thence North 1200 feet; thence North 19° East 1975 feet; thence East 310 feet; to the West line of Section 23, Township 20 South, Range 29 East; thence North 2300 feet to the Northwest corner of said Section 23; thence East 1320 feet; thence North 330 feet; thence East 1320 feet; thence South 330 feet; thence East 2640 feet; to the Northeast corner of said Section 23; thence continue East along the North line of Section 24. Township 20 South, Range 29 East for 2400 feet to the West Right-of-Way of Interstate No. 4, thence South 17° West along said Right-of-Way for 5500 feet to the North line of Section 25, Township 20 South, Range 29 East; thence East 3700 feet to the Northeast corner of said Section 25; thence South 2300 feet; thence West 950 feet; thence South 330 feet; thence West 950 feet; thence South 2640 feet to the North line of Section 36, Township 20 South, Range 29 East; thence East 200 feet; thence South 750 feet; thence East 300 feet; thence South 600 feet; thence East 400 feet; thence South 500 feet; thence East 900 feet to the East line of said Section 36; thence South 2300 feet; thence West 1500 feet; thence South 1500 feet to the North line of Section 1, Township 21 South, Range 29 East; thence West 850 feet; thence South 2640 feet; thence West 1320 feet;

(Continued on Sheet No. 3.2)

LAWRENCE SCHUMACHER ISSUING OFFICER

FIRST REVISED SHEET NO. 3.2 REPLACES ORIGINAL SHEET NO. 3.2

SANLANDO UTILITIES CORPORATION WATER TARIFF

(Continued from Sheet No. 3.1)

thence South 330 feet; thence West 660 feet; thence North 330 feet; thence West 660 to the West line of Section 1; thence South 660 feet along the East line of Section 2, Township 21 South, Range 29 East; thence West 660 feet; thence North 660 feet; thence West 660 feet; thence South 300 feet; thence South 50° West for 700 feet; thence West 1500 feet; thence North 850 feet; thence South 55° West for 2500 feet to the East line of Section 3, Township 21 South, Range 29 East; thence South along said East line of Section 3 for 1320 feet to the Northeast corner of Section 10, Township 21 South, Range 29 East; thence South 2800 feet; thence West for 1320 feet; thence South 1320 feet: thence East for 660 feet; thence North for 660 feet; thence East for 660 feet; thence South 1980 feet to the Southeast corner of Section 10, Township 21 South, Range 29 East; thence West along the South line of said Section 10 for 2640 feet; thence North for 5280 feet to the Northwest corner of the Northeasterly ¼ of said Section 10; thence East for 1320 feet; thence North for 1320 feet to the North Right-of-Way of State Road 434; thence West along said Right-of-Way 2500 feet to Wekiya Springs Road; thence North 45° West along Wekiva Springs Road for 3500 feet; thence South 1000 feet; thence West 1320 feet; thence North 52° West for 850 feet; thence North 1450 feet to the Northeast corner of the Northwest ¼ of Section 4, Township 21 South, Range 29 East; thence West 1320 feet; thence South for 3800 feet; thence West for 1320 feet; thence South 1320 feet to the Southwest corner of said Section 4; thence continue South along the East line of Section 8, Township 21 South, Range 29 East for 1320 feet; thence West 3000 feet; thence South for 660 feet; thence East for 360 feet; thence South for 1980 feet; thence East for 1320 feet; thence South for 1320 feet to the Southwest corner of the Southeast ¼ of the Southeast ¼ of said Section 8; thence continue South for 800 feet; thence West for 260 feet; thence South for 200 feet; thence West for 400 feet; thence North for 200 feet; thence West for 660 feet; thence South for 1980 feet; thence West for 1320 feet; thence North for 2500 feet; thence West for 1320 feet; thence North 140 feet to the Southeast corner of Section 7, Township 21 South, Range 29 East; thence North 150 feet; thence West 150 feet; thence North 50 feet; thence West 550 feet; thence South 50 feet; thence West 320

(Continued on Sheet No. 3.3)

LAWRENCE SCHUMACHER ISSUING OFFICER

FIRST REVISED SHEET NO. 3.3 REPLACES ORIGINAL SHEET NO. 3.3

SANLANDO UTILITIES CORPORATION WATER TARIFF

(Continued from Sheet No. 3.2)

feet; thence North 1200 feet; thence East 1020 feet to the East line of said Section 7; thence North 1320 feet; thence West 1320 feet; thence West 3960 feet to the West line of said Section 7; thence North 1320 feet to the Southwest corner of Section 6, Township 21 South, Range 29 East; thence North 5280 feet to the Northwest corner of said Section 6 and the Southwest corner of Section 31, Township 20 South, Range 29 East; thence North 5280 feet to the POINT OF BEGINNING.

LESS: Commence at the Northwest corner of Section 5, Township 21 South, Range 29 East; thence 1320 feet West; thence South 1008 feet to the POINT OF BEGINNING; thence West 190 feet; thence South 500 feet; thence East 190 feet; thence South 1132 feet; thence East 1320 feet; thence North 1320 feet; thence West 1320 feet; thence North 312 feet to the POINT OF BEGINNING.

LAWRENCE SCHUMACHER ISSUING OFFICER

FIRST REVISED SHEET NOS. 3.4-3.9 SANLANDO UTILITIES CORPORATION REPLACES ORIGINAL SHEET NOS. 3.4-3.9 WATER TARIFF

DELETED

LAWRENCE SCHUMACHER ISSUING OFFICER

TERRITORY SERVED

CERTIFICATE NUMBER - 189-S

COUNTY -

SEMINOLE

COMMISSION ORDER(s) APPROVING TERRITORY SERVED -

Order Number	Date Issued	Docket Number	Filing Type
7128	02/26/76	75037-WS	
9846	03/03/81	800643-WS	
9843	03/03/81	78 07 27-W	
		780813-WS	
		780952-W	
10084	06/19/81	810179-WS	
10326	10/07/81	810362-WS	
12567	09/30/83	830237-WS	
14180	03/14/85	840436-WS	
15331	11/04/85	850551-WS	
15750	02/26/86	860066-WS	
16748	10/20/86	861178-WS	
PSC-99-0152-FOF-WS	01/25/99	980957-WS	
PSC-03-1103-FOF-SU	10/06/03	030485-SU	
PSC-04-0532-AS-WS	05/25/04	030667-WS	

(Continued to Sheet No. 3.1)

LAWRENCE SCHUMACHER ISSUING OFFICER

DESCRIPTION OF TERRITORY SERVED

CERTIFICATE NUMBER - 189-S

COUNTY -

SEMINOLE

A tract of land lying in Township 20 South, Range 29 East and Township 21 South, Range 29 East, Seminole County, Florida, being more particularly described as follows:

Begin at the Southwest corner of Section 30 Township 20 South, Range 29 East; thence North 550 feet; thence East 2750 feet; thence North 57° East 650 feet; thence East 400 feet; thence South 38° East 780 feet; thence North 67° East 2050 feet; thence South 36° East 600 feet; thence East 685 feet; thence North 68° East 425 feet; thence East 300 feet; thence South 360 feet; thence East 300 feet; thence North 72° East 610 feet; thence South 77° East 630 feet; thence South 65° East 570 feet; thence South 240 feet; thence East along the South line of Section 29, Township 20 South, Range 29 East for 1300 feet to the Northwest corner of Section 33, Township 20 South, Range 29 East; thence East 5280 feet to the Northwest corner of Section 34, Township 20 South, Range 29 East; thence East 3320 feet; thence North 3560 feet; thence North 05° East 880 feet; thence North 45° East 620 feet; thence North 11° East 400 feet; thence East 410 feet; thence North 1200 feet; thence North 19° East 1975 feet; thence East 310 feet; to the West line of Section 23, Township 20 South, Range 29 East; thence North 2300 feet to the Northwest corner of said Section 23; thence East 1320 feet; thence North 330 feet; thence East 1320 feet; thence South 330 feet; thence East 2640 feet; to the Northeast corner of said Section 23; thence continue East along the North line of Section 24, Township 20 South, Range 29 East for 2400 feet to the West Right-of-Way of Interstate No. 4, thence South 17° West along said Right-of-Way for 5500 feet to the North line of Section 25, Township 20 South, Range 29 East; thence East 3700 feet to the Northeast corner of said Section 25; thence South 2300 feet; thence West 950 feet;

LESS: Commence at the Northwest corner of Section 5, Township 21 South, Range 29 East; thence 1320 feet West; thence South 1008 feet to the POINT OF BEGINNING; thence West 190 feet; thence South 500 feet; thence East 190 feet; thence South 1132 feet; thence East 1320 feet; thence North 1320 feet; thence West 1320 feet; thence North 312 feet to the POINT OF BEGINNING.

(Continued on Sheet No. 3.2)

LAWRENCE SCHUMACHER
ISSUING OFFICER

PRESIDENT

SANLANDO UTILITIES CORPORATION WASTEWATER TARIFF

SECOND REVISED SHEET NO. 3.2 CANCELS FIRST REVISED SHEET NO. 3.2

(Continued from Sheet No. 3.1)

thence South 330 feet; thence West 950 feet; thence South 2640 feet to the North line of Section 36, Township 20 South, Range 29 East; thence East 200 feet; thence South 750 feet; thence East 300 feet; thence South 600 feet; thence East 400 feet; thence South 500 feet; thence East 900 feet to the East line of said Section 36; thence South 2300 feet; thence West 1500 feet; thence South 1500 feet to the North line of Section 1, Township 21 South, Range 29 East; thence West 850 feet; thence South 2640 feet; thence West 1320 feet; thence South 660 feet; thence West 4600 feet; thence North 850 feet to the North Right-of-Way of State Road 434; thence South 60° West 500 feet; thence South along the West Right-of-Way of Interstate No. 4 for 2700 feet; thence West 1700 feet to the Northwest corner of Section 11, Township 21 South, Range 29 East and the Northeast corner of Section 10, Township 21 South, Range 29 East; thence South 2800 feet; thence West for 1320 feet; thence South 1320 feet; thence East for 660 feet; thence North for 660 feet; thence East for 660 feet; thence South 1980 feet to the Southeast corner of Section 10, Township 21 South, Range 29 East; thence West along the South line of said Section 10 for 2640 feet; thence North for 5280 feet to the Northwest corner of the Northeasterly ¼ of said Section 10; thence East for 1320 feet to the North Right-of-Way of State Road 434; thence West 2625 feet; thence South 400 feet; thence West 100 feet; thence South 50 feet; thence West 100 feet; thence North 10° East for 500 feet; thence West along the North Right-of-Way of State Road 434 for 800 feet; thence North 800 feet; thence North 45° West 500 feet; thence West 1200 feet; thence North 52° West 700 feet; thence North 30° East 300 feet: thence West 600 feet; thence North 52° West for 850 feet; thence North 1450 feet to the Northeast corner of the Northwest 1/4 of Section 4, Township 21 South, Range 29 East; thence West 1320 feet; thence South for 3800 feet; thence West for 1320 feet; thence South 1320 feet to the Southwest corner of said Section 4; thence continue South along the East line of Section 8, Township 21 South, Range 29 East for 1320 feet; thence West 3000 feet; thence South for 660 feet; thence East for 360 feet; thence South for 1980 feet; thence East for 1320 feet; thence South for 1320 feet to the Southwest corner of the Southeast 1/4 of the Southeast 1/4 of said Section 8; thence continue South for 800 feet; thence West for 260 feet; thence South for 200 feet; thence West for 400 feet; thence North for 200 feet; thence West for 660 feet; thence South for 1980 feet; thence West for 1320 feet; thence North for 2500 feet;

(Continued onto Sheet No. 3.3)

LAWRENCE SCHUMACHER ISSUING OFFICER

SANLANDO UTILITIES CORPORATION WASTEWATER TARIFF

SECOND REVISED SHEET NO. 3.3 REPLACES FIRST REVISED SHEET NO. 3.3

(Continued from Sheet No. 3.2)

thence West for 1320 feet; thence North 140 feet to the Southeast corner of Section 7, Township 21 South, Range 29 East; thence North 150 feet; thence West 150 feet; thence North 50 feet; thence West 550 feet; thence South 50 feet; thence West 320 feet; thence North 1200 feet; thence East 1020 feet to the East line of said Section 7; thence North 1320 feet; thence West 1320 feet; thence North 1320 feet; thence West 3960 feet to the West line of said Section 7; thence North 1320 feet to the Southwest corner of Section 6, Township 21 South, Range 29 East; thence North 5280 feet to the Northwest corner of said Section 6 and the Southwest corner of Section 31, Township 20 South, Range 29 East; thence North 5280 feet to the POINT OF BEGINNING.

LAWRENCE SCHUMACHER
ISSUING OFFICER

SANLANDO UTILITIES CORPORATION SECOND REVISED SHEET NOS. 3.4 - 3.10 WASTEWATER TARIFF CANCELS FIRST REVISED SHEET NOS. 3.4 - 3.10

(DELETED)

LAWRENCE SCHUMACHER ISSUING OFFICER

SANLANDO UTILITIES CORPORATION WASTEWATER TARIFF

SECOND REVISED SHEET NO. 3.0 CANCELS FIRST REVISED SHEET NO. 3.0

TERRITORY SERVED

CERTIFICATE NUMBER - 189-S

COUNTY -

SEMINOLE

COMMISSION ORDER(s) APPROVING TERRITORY SERVED -

Order Number	Date Issued	Docket Number	Filing Type
7128	02/26/76	75037-WS	
9846	03/03/81	800643-WS	
9843	03/03/81	780727-W	
		780813-WS	
		780952-W	
10084	06/19/81	810179-WS	
10326	10/07/81	810362-WS	
12567	09/30/83	830237-WS	
14180	03/14/85	840436-WS	
15331	11/04/85	850551-WS	
15750	02/26/86	860066-WS	
16748	10/20/86	861178-WS	
PSC-99-0152-FOF-WS	01/25/99	980957-WS	
PSC-03-1103-FOF-SU	10/06/03	030485-SU	
PSC-04-0532-AS-WS	05/25/04	030667-WS	

(Continued to Sheet No. 3.1)

LAWRENCE SCHUMACHER ISSUING OFFICER

DESCRIPTION OF TERRITORY SERVED

CERTIFICATE NUMBER - 189-S

COUNTY -

SEMINOLE

A tract of land lying in Township 20 South, Range 29 East and Township 21 South, Range 29 East, Seminole County, Florida, being more particularly described as follows:

Begin at the Southwest corner of Section 30 Township 20 South, Range 29 East; thence North 550 feet; thence East 2750 feet; thence North 57° East 650 feet; thence East 400 feet; thence South 38° East 780 feet; thence North 67° East 2050 feet; thence South 36° East 600 feet; thence East 685 feet: thence North 68° East 425 feet; thence East 300 feet; thence South 360 feet; thence East 300 feet; thence North 72° East 610 feet; thence South 77° East 630 feet; thence South 65° East 570 feet; thence South 240 feet; thence East along the South line of Section 29, Township 20 South, Range 29 East for 1300 feet to the Northwest corner of Section 33, Township 20 South, Range 29 East; thence East 5280 feet to the Northwest corner of Section 34, Township 20 South, Range 29 East: thence East 3320 feet; thence North 3560 feet; thence North 05° East 880 feet; thence North 45° East 620 feet; thence North 11° East 400 feet; thence East 410 feet; thence North 1200 feet; thence North 19° East 1975 feet; thence East 310 feet; to the West line of Section 23, Township 20 South, Range 29 East; thence North 2300 feet to the Northwest corner of said Section 23; thence East 1320 feet; thence North 330 feet; thence East 1320 feet; thence South 330 feet; thence East 2640 feet; to the Northeast corner of said Section 23; thence continue East along the North line of Section 24, Township 20 South, Range 29 East for 2400 feet to the West Right-of-Way of Interstate No. 4. thence South 17° West along said Right-of-Way for 5500 feet to the North line of Section 25, Township 20 South, Range 29 East; thence East 3700 feet to the Northeast corner of said Section 25; thence South 2300 feet; thence West 950 feet;

LESS: Commence at the Northwest corner of Section 5, Township 21 South, Range 29 East; thence 1320 feet West; thence South 1008 feet to the POINT OF BEGINNING; thence West 190 feet; thence South 500 feet; thence East 190 feet; thence South 1132 feet; thence East 1320 feet; thence North 1320 feet; thence West 1320 feet; thence North 312 feet to the POINT OF BEGINNING.

(Continued on Sheet No. 3.2)

LAWRENCE SCHUMACHER ISSUING OFFICER

SANLANDO UTILITIES CORPORATION WASTEWATER TARIFF

SECOND REVISED SHEET NO. 3.2 CANCELS FIRST REVISED SHEET NO. 3.2

(Continued from Sheet No. 3.1)

thence South 330 feet; thence West 950 feet; thence South 2640 feet to the North line of Section 36. Township 20 South, Range 29 East; thence East 200 feet; thence South 750 feet; thence East 300 feet; thence South 600 feet; thence East 400 feet; thence South 500 feet; thence East 900 feet to the East line of said Section 36; thence South 2300 feet; thence West 1500 feet; thence South 1500 feet to the North line of Section 1, Township 21 South, Range 29 East; thence West 850 feet; thence South 2640 feet; thence West 1320 feet; thence South 660 feet; thence West 4600 feet; thence North 850 feet to the North Right-of-Way of State Road 434; thence South 60° West 500 feet; thence South along the West Right-of-Way of Interstate No. 4 for 2700 feet; thence West 1700 feet to the Northwest corner of Section 11, Township 21 South, Range 29 East and the Northeast corner of Section 10, Township 21 South, Range 29 East; thence South 2800 feet; thence West for 1320 feet; thence South 1320 feet; thence East for 660 feet; thence North for 660 feet; thence East for 660 feet; thence South 1980 feet to the Southeast corner of Section 10, Township 21 South, Range 29 East: thence West along the South line of said Section 10 for 2640 feet; thence North for 5280 feet to the Northwest corner of the Northeasterly ¼ of said Section 10; thence East for 1320 feet to the North Right-of-Way of State Road 434; thence West 2625 feet; thence South 400 feet; thence West 100 feet; thence South 50 feet; thence West 100 feet; thence North 10° East for 500 feet; thence West along the North Right-of-Way of State Road 434 for 800 feet; thence North 800 feet; thence North 45° West 500 feet; thence West 1200 feet; thence North 52° West 700 feet; thence North 30° East 300 feet; thence West 600 feet; thence North 52° West for 850 feet; thence North 1450 feet to the Northeast corner of the Northwest ¼ of Section 4, Township 21 South, Range 29 East; thence West 1320 feet; thence South for 3800 feet; thence West for 1320 feet; thence South 1320 feet to the Southwest corner of said Section 4; thence continue South along the East line of Section 8. Township 21 South, Range 29 East for 1320 feet; thence West 3000 feet; thence South for 660 feet: thence East for 360 feet; thence South for 1980 feet; thence East for 1320 feet; thence South for 1320 feet to the Southwest corner of the Southeast 1/4 of the Southeast 1/4 of said Section 8; thence continue South for 800 feet; thence West for 260 feet; thence South for 200 feet; thence West for 400 feet; thence North for 200 feet; thence West for 660 feet; thence South for 1980 feet; thence West for 1320 feet; thence North for 2500 feet;

(Continued onto Sheet No. 3.3)

LAWRENCE SCHUMACHER ISSUING OFFICER

SANLANDO UTILITIES CORPORATION WASTEWATER TARIFF

SECOND REVISED SHEET NO. 3.3 REPLACES FIRST REVISED SHEET NO. 3.3

(Continued from Sheet No. 3.2)

thence West for 1320 feet; thence North 140 feet to the Southeast corner of Section 7, Township 21 South, Range 29 East; thence North 150 feet; thence West 150 feet; thence North 50 feet; thence West 550 feet; thence South 50 feet; thence West 320 feet; thence North 1200 feet; thence East 1020 feet to the East line of said Section 7; thence North 1320 feet; thence West 1320 feet; thence North 1320 feet; thence West 3960 feet to the West line of said Section 7; thence North 1320 feet to the Southwest corner of Section 6, Township 21 South, Range 29 East; thence North 5280 feet to the Northwest corner of said Section 6 and the Southwest corner of Section 31, Township 20 South, Range 29 East; thence North 5280 feet to the POINT OF BEGINNING.

LAWRENCE SCHUMACHER ISSUING OFFICER

SANLANDO UTILITIES CORPORATION SECOND REVISED SHEET NOS. 3.4 - 3.10 WASTEWATER TARIFF CANCELS FIRST REVISED SHEET NOS. 3.4 - 3.10

(DELETED)

LAWRENCE SCHUMACHER ISSUING OFFICER

TERRITORY SERVED

CERTIFICATE NUMBER - 189-S

COUNTY -

SEMINOLE

COMMISSION ORDER(s) APPROVING TERRITORY SERVED -

Order Number	Date Issued	Docket Number Filing Type
7128	02/26/76	75037-WS
9846	03/03/81	800643-WS
9843	03/03/81	780727-W
		780813-WS
		780952-W
10084	06/19/81	810179-WS
10326	10/07/81	810362-WS
12567	09/30/83	830237-WS
14180	03/14/85	840436-WS
15331	11/04/85	850551-WS
15750	02/26/86	860066-WS
16748	10/20/86	861178-WS
PSC-99-0152-FOF-WS	01/25/99	980957-WS
PSC-03-1103-FOF-SU	10/06/03	030485-SU
PSC-04-0532-AS-WS	05/25/04	030667-WS

(Continued to Sheet No. 3.1)

LAWRENCE SCHUMACHER ISSUING OFFICER

DESCRIPTION OF TERRITORY SERVED

CERTIFICATE NUMBER - 189-S

COUNTY -

SEMINOLE

A tract of land lying in Township 20 South, Range 29 East and Township 21 South, Range 29 East, Seminole County, Florida, being more particularly described as follows:

Begin at the Southwest corner of Section 30 Township 20 South, Range 29 East; thence North 550 feet; thence East 2750 feet; thence North 57° East 650 feet; thence East 400 feet; thence South 38° East 780 feet; thence North 67° East 2050 feet; thence South 36° East 600 feet; thence East 685 feet; thence North 68° East 425 feet; thence East 300 feet; thence South 360 feet; thence East 300 feet; thence North 72° East 610 feet; thence South 77° East 630 feet; thence South 65° East 570 feet; thence South 240 feet; thence East along the South line of Section 29, Township 20 South, Range 29 East for 1300 feet to the Northwest corner of Section 33, Township 20 South, Range 29 East; thence East 5280 feet to the Northwest corner of Section 34, Township 20 South, Range 29 East; thence East 3320 feet; thence North 3560 feet; thence North 05° East 880 feet; thence North 45° East 620 feet; thence North 11° East 400 feet; thence East 410 feet; thence North 1200 feet; thence North 19° East 1975 feet; thence East 310 feet; to the West line of Section 23, Township 20 South, Range 29 East; thence North 2300 feet to the Northwest corner of said Section 23; thence East 1320 feet; thence North 330 feet; thence East 1320 feet; thence South 330 feet; thence East 2640 feet; to the Northeast corner of said Section 23; thence continue East along the North line of Section 24, Township 20 South, Range 29 East for 2400 feet to the West Right-of-Way of Interstate No. 4, thence South 17° West along said Right-of-Way for 5500 feet to the North line of Section 25, Township 20 South, Range 29 East; thence East 3700 feet to the Northeast corner of said Section 25: thence South 2300 feet; thence West 950 feet;

LESS: Commence at the Northwest corner of Section 5, Township 21 South, Range 29 East; thence 1320 feet West; thence South 1008 feet to the POINT OF BEGINNING; thence West 190 feet; thence South 500 feet; thence East 190 feet; thence South 1132 feet; thence East 1320 feet; thence North 1320 feet; thence West 1320 feet; thence North 312 feet to the POINT OF BEGINNING.

(Continued on Sheet No. 3.2)

LAWRENCE SCHUMACHER ISSUING OFFICER

SANLANDO UTILITIES CORPORATION WASTEWATER TARIFF

SECOND REVISED SHEET NO. 3.2 CANCELS FIRST REVISED SHEET NO. 3.2

(Continued from Sheet No. 3.1)

thence South 330 feet; thence West 950 feet; thence South 2640 feet to the North line of Section 36, Township 20 South, Range 29 East; thence East 200 feet; thence South 750 feet; thence East 300 feet; thence South 600 feet; thence East 400 feet; thence South 500 feet; thence East 900 feet to the East line of said Section 36; thence South 2300 feet; thence West 1500 feet; thence South 1500 feet to the North line of Section 1, Township 21 South, Range 29 East; thence West 850 feet; thence South 2640 feet; thence West 1320 feet; thence South 660 feet; thence West 4600 feet; thence North 850 feet to the North Right-of-Way of State Road 434; thence South 60° West 500 feet; thence South along the West Right-of-Way of Interstate No. 4 for 2700 feet; thence West 1700 feet to the Northwest corner of Section 11, Township 21 South, Range 29 East and the Northeast corner of Section 10, Township 21 South, Range 29 East; thence South 2800 feet; thence West for 1320 feet; thence South 1320 feet; thence East for 660 feet; thence North for 660 feet; thence East for 660 feet; thence South 1980 feet to the Southeast corner of Section 10, Township 21 South, Range 29 East; thence West along the South line of said Section 10 for 2640 feet; thence North for 5280 feet to the Northwest corner of the Northeasterly 1/4 of said Section 10; thence East for 1320 feet to the North Right-of-Way of State Road 434; thence West 2625 feet; thence South 400 feet; thence West 100 feet; thence South 50 feet; thence West 100 feet; thence North 10° East for 500 feet; thence West along the North Right-of-Way of State Road 434 for 800 feet; thence North 800 feet; thence North 45° West 500 feet; thence West 1200 feet; thence North 52° West 700 feet; thence North 30° East 300 feet; thence West 600 feet; thence North 52° West for 850 feet; thence North 1450 feet to the Northeast corner of the Northwest ¼ of Section 4, Township 21 South, Range 29 East; thence West 1320 feet; thence South for 3800 feet; thence West for 1320 feet; thence South 1320 feet to the Southwest corner of said Section 4; thence continue South along the East line of Section 8, Township 21 South, Range 29 East for 1320 feet; thence West 3000 feet; thence South for 660 feet; thence East for 360 feet; thence South for 1980 feet; thence East for 1320 feet; thence South for 1320 feet to the Southwest corner of the Southeast 1/4 of the Southeast 1/4 of said Section 8; thence continue South for 800 feet; thence West for 260 feet; thence South for 200 feet; thence West for 400 feet; thence North for 200 feet; thence West for 660 feet; thence South for 1980 feet; thence West for 1320 feet; thence North for 2500 feet;

(Continued onto Sheet No. 3.3)

LAWRENCE SCHUMACHER ISSUING OFFICER

SANLANDO UTILITIES CORPORATION WASTEWATER TARIFF

SECOND REVISED SHEET NO. 3.3 REPLACES FIRST REVISED SHEET NO. 3.3

(Continued from Sheet No. 3.2)

thence West for 1320 feet; thence North 140 feet to the Southeast corner of Section 7, Township 21 South, Range 29 East; thence North 150 feet; thence West 150 feet; thence North 50 feet; thence West 550 feet; thence South 50 feet; thence West 320 feet; thence North 1200 feet; thence East 1020 feet to the East line of said Section 7; thence North 1320 feet; thence West 1320 feet; thence North 1320 feet; thence West 3960 feet to the West line of said Section 7; thence North 1320 feet to the Southwest corner of Section 6, Township 21 South, Range 29 East; thence North 5280 feet to the Northwest corner of said Section 6 and the Southwest corner of Section 31, Township 20 South, Range 29 East; thence North 5280 feet to the POINT OF BEGINNING.

LAWRENCE SCHUMACHER ISSUING OFFICER

SANLANDO UTILITIES CORPORATION SECOND REVISED SHEET NOS. 3.4 - 3.10 WASTEWATER TARIFF CANCELS FIRST REVISED SHEET NOS. 3.4 - 3.10

(DELETED)

<u>LAWRENCE SCHUMACHER</u> ISSUING OFFICER

COPIES OF WATER AND WASTEWATER CERTIFICATES





FLORIDA

PUBLIC SERVICE COMMISSION

CERTIFICATE NUMBER

<u>247-W</u>

Upon consideration of the record it is hereby ORDERED that authority be and is hereby granted to

called the same of the control to
SANLANDO UTILITIES CORPORATION
Whose principal address is
P. O. BOX 3884
LONGMOOD . FLORIDA 32750 (SEMINOLE COUNTY
to provide WATER service in accordance with the
provisions of Chapter 367, Florida Statutes, the Rules, Regulations and Orders of this Commission in the territory described by the Orders of this Commission.
This Certificate shall remain in force and effect until

This Certificate shall remain in force and effect until suspended, cancelled or revoked by Orders of this Commission.

ORDER7128	DATED 2-26-76	DOCKET 750737-WS
ORDER8354	DATED_6-12-78	_ DOCKET <u> 780097-</u> w
ORDER 9846	DATED <u>03/03/81</u>	_DOCKET_RM643-WS
ORDER 9843	DATED 03/03/81	780727-W DOCKET 780813-V:S & 780952-V

BY ORDER OF THE FLORIDA PUBLIC SERVICE COMMISSION

- William J. Mayo.



FLORIDA PUBLIC SERVICE COMMISSION

CERTIFICATE

<u> 189-S</u>

Upon consideration of the record it is hereby ORDERED that authority be and is hereby granted to

authority be and is hereby granted to
SANLANDO UTILITIES CORPORATION
Whose principal address is
P. O. BOX 3884?
LONGHOOD . FLORIDA 32750 (SEMINOLE COUNTY)
to provide service in accordance with the
provisions of Chapter 367, Florida Statutes, the Rules, Regulations and Orders of this Commission in the territory described by the Orders of this Commission.
This Certificate shall remain in force and effect until suspended, concelled or revoked by Orders of this Commission.
ORDER 7128 DATED 2-26-76 DOCKET 750737-US
ORDER 9846 DATED 03/03/81 DOCKET 800613-WS
780727-W ORDER 9843 DATED 03/03/81 DOCKET 780813-WS & 780952
ORDER 10084 DATED 06/19/81 DOCKET 810179-WS.
BY ORDER OF THE FLORIDA PUBLIC SERVICE COMMISSION
William & Co) willy
Administrative Secretary
1/1/1 ~ 7 Whom

AFFIDAVIT OF CURRENT ANNUAL REPORT AND TARIFFS

AFFIDAVIT

STATE OF FLORIDA

COUNTY OF SEMINOLE

Before me, the undersigned authority, authorized to administer oaths and take acknowledgments, personally appeared VALERIE L. LORD, ESQUIRE, who, after being duly sworn on oath, did depose on oath and say that she is the attorney for Sanlando Utilities Corporation, that Sanlando Utilities Corporation has a Tariff on file with the Public Service Commission; and that on June 23, 2004, she verified on the Public Service Commission's website that Sanlando Utilities Corporation has a current Annual Report on file.

FURTHER AFFIANT SAYETH NAUGHT.

VALERIE L. LORD

Sworn to and subscribed before me this 2

LORD, who is personally known to me.

day of June, 2004, by VALERIE L.

D. Michele Parks
MY COMMISSION # DD152693 EXPIRES
September 24, 2006
BONDED THRU TROY FAIN INSURANCE INC

PRINTED NAME: _____NOTARY PUBLIC

My Commission Expires:

EXHIBIT "K"

BEFORE THE FLORIDA PUBLIC SERVICE COMMISSION

IN RE: Application of SANLANDO UTILITIES CORPORATION for amendment of water and wastewater certificates in Seminole County, Florida

Docket No. 040384-WS

SECOND AMENDMENT TO APPLICATION FOR AMENDMENT TO CERTIFICATES OF AUTHORIZATION

SANLANDO UTILITIES CORPORATION, ("Applicant"), by and through its undersigned attorneys, and pursuant to Section 367.045(2), Florida Statutes, and Rule 25-30.036, Florida Administrative Code, files this Second Amendment to Application for Amendment of Water Certificate No. 247-W and Wastewater Certificate No. 189-S to correct inconsistencies and consolidate the legal descriptions of its certificated water and wastewater service areas as described in this Amended and Restated Application ("Consolidated Service Areas"), in Seminole County, and in support thereof states:

- 1. In September, 2005, the Applicant and Seminole County entered into a Settlement Agreement, pursuant to which, among other matters, the parties resolved certain outstanding disputes relating to the Applicant's proposed service areas. This Second Amended Application reflects the terms of the Settlement Agreement.
- 2. As required by Rule 25-30.036, the Applicant provides the following amended information:
- (e) A revised description of the territory proposed to be served, using township, range and section references, is attached as Exhibit "E".
 - (f) One copy of each of the revised detailed water and wastewater system maps

showing the lines, treatment facilities and the territory proposed to be served is attached hereto as Exhibit "F".

- (i) Maps of the revised Consolidated Service Areas showing township, range and section, are attached as Exhibits "G" (Water) and "H" (Wastewater).
- (o) Attached as Exhibit "I" to this Application are the original and two copies of the revised water and wastewater tariff sheets reflecting the Consolidated Services Areas. Copies of the revised tariff sheets are attached to each copy of the Application.

Respectfully submitted on this 1^{st} day of November, 2005, by:

ROSE, SUNDSTROM & BENTLEY, LLP 600 S. North Lake Boulevard Suite 160
Altamonte Springs, Florida 32701
Telephone: (407) 830-6331
Facsimile: (407) 830-8522

Email: vlord@rsbattorneys.com

Bv:

VALERIE L. LORD

M:\1 ALTAMONTE\UTILITIES INC\SANLANDO\(.61) SANLANDO (2003 Terr Ext)\CONSOLIDATION\Amended -2 App Amend Certificate - Consolidation.wpd

CERTIFICATE OF SERVICE DOCKET NO. 040384-WS

I HEREBY CERTIFY that a true and correct copy of the foregoing Second

Amendment to Application for Amendment to Certificates of Authorization has been furnished by U.S. Mail on the 1st day of November, 2005, to the following:

Jennifer Brubaker, Esq.
Office of General Counsel
Florida Public Service Commission
Capitol Circle Office Center
2540 Shumard Oak Blvd.
Tallahassee Florida 32399-0850

Richard S. Taylor. Esq. 531 Dog Track Road Longwood, Florida, 32752-1117

Susan E. Dietrich, Esq. Assistant County Attorney Seminole County Services Building 1101 East First Street Sanford, FL 32771-1468

VALERIE L. LORD

M:\1 ALTAMONTE\UTILITIES INC\SANLANDO\(.61) SANLANDO (2003 Terr Ext)\CONSOLIDATION\Certificate of Service and Notice of Service.wpd

ADDITIONS AND DELETIONS TO WATER AND WASTEWATER SERVICE AREAS

Water Service Area - Additions

That portion of Section 2, Township 21 South, Range 29 East, Seminole County, Florida being more particularly described as follows:

Begin at a point at the Northwest corner of said Section 2, and the POINT OF BEGINNING, thence South for a distance of 3700 feet; thence North 55° East for a distance of 2500 feet; thence North for a distance of 850 feet; thence North 27° East for a distance of 1650 feet; thence West 2800 feet to the POINT OF BEGINNING;

AND

That portion of Section 4, Township 21 South, Range 29 East, Seminole County, Florida, being more particularly described as follows:

Begin at a point at the Northeast corner of said Section 4 and the POINT OF BEGINNING; thence West for a distance of 1350 feet; thence South 40° East for a distance of 1900 feet; thence North for a distance of 1500 feet to the POINT OF BEGINNING;

AND

That portion of Section 4, Township 21 South, Range 29 East and Section 33, Township 20 South, Range 29 East, Seminole County, Florida, being more particularly described as follows:

Commence at the Northwest corner of said Section 4; thence East 2950 feet to the POINT OF BEGINNING; thence North 1100 feet; thence South 45° East along the South Right-of-Way of Wekiva Springs Road 250 feet; thence South 2200 feet; thence West 500 feet; thence North 500 feet; thence North 30° East 600 feet; thence North 250 feet to the POINT OF BEGINNING:

AND

That portion of Section 7, Township 21 South, Range 29 East, Seminole County, Florida, being more particularly described as follows:

Commence at the Northeast corner of said Section 7; thence South 1320 feet to the POINT OF BEGINNING; thence South 1320 feet; thence West 1320 feet; thence North 660 feet; thence East 660 feet, thence North 660 feet, thence East 660 feet to the POINT OF BEGINNING;

ADDITIONS AND DELETIONS TO WATER AND WASTEWATER SERVICE AREAS (CONTINUED)

AND

That portion of Section 7, Township 21 South, Range 29 East, Seminole County, Florida, being more particularly described as follows:

Commence at the Northeast corner of said Section 7; thence South 4320 feet to the POINT OF BEGINNING; thence continue South 400 feet; thence West 250 feet; thence North 400 feet; thence East 250 feet to the POINT OF BEGINNING;

AND

That portion of Section 7, Township 21 South, Range 29 East, Seminole County, Florida, being more particularly described as follows:

Commence at the Southeast corner of said Section 7; thence North 150 feet to the POINT OF BEGINNING; thence West 150 feet; thence North 200 feet; thence West 100 feet; thence North 150 feet; thence East 250 feet; thence South 350 feet to the POINT OF BEGINNING;

AND

That portion of Section 29 & 30, Township 20 South, Range 29 East, Seminole County, Florida, being more particularly described as follows:

Begin at the Southwest corner of said Section 30 and the POINT OF BEGINNING; thence North 550 feet; thence East 2750 feet; thence North 57° East 650 feet; thence East 400 feet; thence South 38° East 780 feet; thence North 67° East 2050 feet; thence South 36° East 600 feet; thence East 685 feet; thence North 68° East 425 feet; thence East 300 feet; thence South 360 feet; thence East 300 feet; thence North 72° East 610 feet; thence South 77° East 630 feet; thence South 65° East 570 feet; thence South 240 feet; thence West 9800 feet to the POINT OF BEGINNING;

AND

That portion of Section 14, Township 20 South, Range 29 East, Seminole County, Florida, being more particularly described as follows:

Commence at the Southwest corner of said Section 14; thence East 1320 feet to the POINT OF BEGINNING; thence North 330 feet; thence East 1320 feet; thence South 330 feet; thence West 1320 feet to the POINT OF BEGINNING;

4

000 080 PCF

ADDITIONS AND DELETIONS TO WATER AND WASTEWATER SERVICE AREAS (CONTINUED)

AND

That portion of Section 22 & 27, Township 20 South, Range 29 East, Seminole County, Florida, being more particularly described as follows:

Begin at the Southeast corner of said Section 27 and the POINT OF BEGINNING; thence West 1960 feet; thence North 3560 feet; thence North 05° East 880 feet; thence North 45° East 620 feet; thence North 11° East 400 feet; thence East 410 feet; thence North 1200 feet; thence North 19° East 1975 feet; thence East 310 feet; thence South 8330 feet to the POINT OF BEGINNING;

AND

That portion of Section 25, Township 20 South, Range 29 East, Seminole County, Florida, being more particularly described as follows:

Begin at the Northeast corner of said Section 25; thence South 2300 feet; thence West 1900 feet; thence South 950 feet; thence West 600 feet; thence North 700 feet; thence East 250 feet; thence North 1320 feet; thence West 850 feet; thence South 850 feet; thence West 900 feet; thence South 17° West 750 feet along the Southeasterly Right-of-Way of Interstate-4; thence South 36° East 700 feet; thence South 500 feet; thence West 600 feet; thence North 1600 feet; thence North 17° East 1685 feet along the Northwesterly Right-of-Way of Interstate-4; thence North 73° West 300 feet; thence North 17° East 500 feet; thence South 73° East 300 feet; thence North 17° East 300 feet; thence East 2550 feet, thence South 500 feet, thence South 45° West 600 feet, thence West 160 feet, thence South 150 feet, thence East 140 feet, thence South 110 feet, thence West 150 feet, thence South 75 feet, thence West 350 feet, thence South 755 feet, thence East 275 feet, thence South 160 feet, thence West 350 feet, thence South 150 feet to the POINT OF BEGINNING.

AND

That portion of Section 25, Township 20 South, Range 29 East, Seminole County, Florida, being more particularly described as follows:

Commence at the Southwest corner of said Section 25; thence East 990 feet to the POINT OF BEGINNING; thence North 1320 feet; thence East 330 feet; thence South 1320 feet; thence West 330 feet to the POINT OF BEGINNING;

AND

ADDITIONS AND DELETIONS TO WATER AND WASTEWATER SERVICE AREAS (CONTINUED)

That portion of Section 25, Township 20 South, Range 29 East, Seminole County, Florida, being more particularly described as follows:

Commence at the Southwest corner of said Section 25; thence East 1650 feet to the POINT OF BEGINNING; thence North 660 feet; thence East 330 feet; thence South 660 feet; thence West 330 feet to the POINT OF BEGINNING;

AND

That portion of Section 25, Township 20 South, Range 29 East, Seminole County, Florida, being more particularly described as follows:

Commence at the Southeast corner of said Section 25; thence West 1900 feet to the POINT OF BEGINNING; thence West 150 feet; thence North 660 feet; thence East 150 feet; thence South 660 feet to the POINT OF BEGINNING;

AND

That portion of Section 36, Township 20 South, Range 29 East, Seminole County, Florida, being more particularly described as follows:

Commence at the Southwest corner of said Section 36; thence East 600 feet to the POINT OF BEGINNING; thence North 2900 feet; thence East 2000 feet; thence North 2600 feet; thence East 200 feet; thence South 660 feet; thence East 330 feet; thence South 550 feet; thence East 400 feet; thence South 500 feet; thence East 900 feet; thence South 2300 feet; thence West 1500 feet; thence South 1400 feet; thence West 2300 feet to the POINT OF BEGINNING.

Water Service Area - Deletions

That portion of Section 23, Township 20S, Range 29E, Seminole County, Florida, being more particularly described as follows:

The Northwest 1/4 of the Northwest 1/4 of said Section 23.

AND

That portion of Section 5, Township 21S, Range 29E, Seminole County, Florida, being more particularly described as follows:

ADDITIONS AND DELETIONS TO WATER AND WASTEWATER SERVICE AREAS (CONTINUED)

Commence at the Northeast corner of said Section 5; thence West 1300 feet; thence South 1100 feet to the POINT OF BEGINNING; thence South 350 feet; thence East 100 feet; thence North 350 feet; thence West 100 feet to the POINT OF BEGINNING.

AND

That portion of Section 10, Township 21S, Range 29E, Seminole County, Florida, being more particularly described as follows:

Begin at the Northeast corner of said Section 10; thence South 2850 feet; thence West 1300 feet; thence Northerly 1530 feet along a 57 degree arc to a point of reverse curvature also located 1200 feet West of the East line of said Section 10; thence Northerly 1620 feet along an 80 degree arc; thence East 570 feet to the POINT OF BEGINNING.

ADDITIONS AND DELETIONS TO WATER AND WASTEWATER SERVICE AREAS (CONTINUED)

Wastewater Service Area- Additions

That portion of Section 1, Township 21 South, Range 29 East, Seminole County, Florida, being more particularly described as follows:

Commence at the Northwest corner of said Section 1; thence East 1320 feet to the POINT OF BEGINNING; thence East 1320 feet; thence South 2640 feet; thence West 1320 feet; thence North 2640 feet to the POINT OF BEGINNING;

AND

That portion of Section 3, Township 21 South, Range 29 East, Seminole County, Florida, being more particularly described as follows:

Commence at the Southeast corner of said Section 3; thence 1320 feet West; thence 1320 feet North to the North Right-of-Way of State Road 434; thence 2600 feet along said Right-of-Way to the POINT OF BEGINNING; thence South 400 feet; thence West 100 feet; thence South 50 feet; thence West 100 feet; thence North 10° East 500 feet; thence East along the North Right-of-Way of State Road 434 150 feet to the POINT OF BEGINNING;

AND

That portion of Section 4, Township 21 South, Range 29 East, Seminole County, Florida, being more particularly described as follows:

Begin at the Northeast corner of said Section 4 and the POINT OF BEGINNING; thence West for a distance of 1350 feet; thence South 40° East for a distance of 1900 feet; thence North for a distance of 1500 feet to the POINT OF BEGINNING;

AND

That portion of Section 4, Township 21 South, Range 29 East, and Section 33, Township 20 South, Range 29 East, Seminole County, Florida, being more particularly described as follows:

Commence at the Southwest corner of said Section 33; thence East 1950 feet to the POINT OF BEGINNING; thence North 1750 feet; thence South 38° East 1050 feet; thence South

ADDITIONS AND DELETIONS TO WATER AND WASTEWATER SERVICE AREAS (CONTINUED)

2100 feet; thence West 500 feet; thence North 1250 feet; thence West 150 feet to the POINT OF BEGINNING;

AND

That portion of Section 7, Township 21 South, Range 29 East, Seminole County, Florida, being more particularly described as follows:

Commence at the Northeast corner of said Section 7; thence South 1320 feet to the POINT OF BEGINNING; thence South 1320 feet; thence West 1320 feet; thence North 660 feet; thence East 660 feet to the POINT OF BEGINNING;

AND

That portion of Section 7, Township 21 South, Range 29 East, Seminole County, Florida, being more particularly described as follows:

Commence at the Northeast corner of said Section 7; thence South 4320 feet to the POINT OF BEGINNING; thence continue South 400 feet; thence West 250 feet; thence North 400 feet; thence East 250 feet to the POINT OF BEGINNING;

AND

That portion of Section 7, Township 21 South, Range 29 East, Seminole County, Florida, being more particularly described as follows:

Commence at the Southeast corner of said Section 7; thence North 150 feet to the POINT OF BEGINNING; thence West 150 feet; thence North 200 feet; thence West 100 feet; thence North 150 feet: thence East 250 feet; thence South 350 feet to the POINT OF BEGINNING;

AND

That portion of Section 29 & 30, Township 20 South, Range 29 East, Seminole County, Florida, being more particularly described as follows:

Begin at the Southwest corner of said Section 30 and the POINT OF BEGINNING; thence North 550 feet; thence East 2750 feet; thence North 57° East 650 feet; thence East 400

ADDITIONS AND DELETIONS TO WATER AND WASTEWATER SERVICE AREAS (CONTINUED)

feet; thence South 38° East 780 feet; thence North 67° East 2050 feet; thence South 36° East 600 feet; thence East 685 feet; thence North 68° East 425 feet; thence East 300 feet; thence South 360 feet; thence East 300 feet; thence North 72° East 610 feet; thence South 77° East 630 feet; thence South 65° East 570 feet; thence South 240 feet; thence West 9800 feet to the POINT OF BEGINNING;

AND

That portion of Section 14, Township 20 South, Range 29 East, Seminole County, Florida, being more particularly described as follows:

Commence at the Southwest corner of said Section 14; thence East 1320 feet to the POINT OF BEGINNING; thence North 330 feet; thence East 1320 feet; thence South 330 feet; thence West 1320 feet to the POINT OF BEGINNING;

AND

That portion of Section 22 & 27, Township 20 South, Range 29 East, Seminole County, Florida, being more particularly described as follows:

Begin at the Southeast corner of Section 27 and the POINT OF BEGINNING; thence West 1960 feet; thence North 3560 feet; thence North 05° East 880 feet; thence North 45° East 620 feet; thence North 11° East 400 feet; thence East 410 feet; thence North 1200 feet; thence North 19° East 1975 feet; thence East 310 feet; thence South 8330 feet to the POINT OF BEGINNING;

AND

That portion of Section 25, Township 20 South, Range 29 East, Seminole County, Florida, being more particularly described as follows:

Begin at the Northeast corner of said Section 25; thence South 2300 feet; thence West 900 feet to the POINT OF BEGINNING; thence South 400 feet; thence West 1000 feet; thence South 550 feet; thence West 600 feet; thence North 700 feet; thence East 250 feet; thence North 1320 feet; thence West 850 feet; thence South 800 feet; thence West 900 feet; thence South 17° West 750 feet along the Southeasterly Right-of-Way of Interstate-4; thence South 36° East 700 feet; thence South 500 feet; thence West 600 feet; thence North 1600 feet; thence North 17° East 1685 feet along the northwesterly Right-of-Way of Interstate-4; thence North 73° West 300 feet; thence North 17° East 500 feet; thence South

ADDITIONS AND DELETIONS TO WATER AND WASTEWATER SERVICE AREAS (CONTINUED)

73° East 300 feet; thence North 17° East 300 feet; thence East 2550 feet, thence South 500 feet, thence South 45° West 600 feet, thence West 160 feet, thence South 150 feet, thence East 140 feet, thence South 110 feet, thence West 150 feet, thence South 75 feet, thence West 123 feet, thence South 755 feet, thence East 275 feet, thence South 160 feet, thence West 350 feet, thence South 150 feet, East 1000 feet to the POINT OF BEGINNING.

AND

That portion of Section 25, Township 20 South, Range 29 East, Seminole County, Florida, being more particularly described as follows:

Commence at the Southwest corner of said Section 25; thence East 990 feet to the POINT OF BEGINNING; thence North 1320 feet; thence East 330 feet; thence South 1320 feet; thence West 330 feet to the POINT OF BEGINNING;

AND

That portion of Section 25, Township 20 South, Range 29 East, Seminole County, Florida, being more particularly described as follows:

Commence at the Southwest corner of said Section 25; thence East 1650 feet to the POINT OF BEGINNING; thence North 660 feet; thence East 330 feet; thence South 660 feet; thence West 330 to the POINT OF BEGINNING;

AND

That portion of Section 25, Township 20 South, Range 29 East, Seminole County, Florida, being more particularly described as follows:

Commence at the Southeast corner of said Section 25; thence West 1900 feet to the POINT OF BEGINNING; thence West 150 feet; thence North 660 feet; thence East 150 feet; thence South 660 feet to the POINT OF BEGINNING;

AND

That portion of Section 36, Township 20 South, Range 29 East, Seminole County, Florida, being more particularly described as follows:

ADDITIONS AND DELETIONS TO WATER AND WASTEWATER SERVICE AREAS (CONTINUED)

Commence at the Southwest corner of Section 36; thence East 600 feet to the POINT OF BEGINNING; thence North 2900 feet; thence East 2000 feet; thence North 2600 feet; thence East 500 feet; thence South 1280 feet; thence East 400 feet; thence South 425 feet; thence East 920 feet; thence South 2300 feet; thence West 1520 feet; thence South 1450 feet; thence West 2300 feet to the POINT OF BEGINNING.

Wastewater Service Area - Deletions

That portion of Section 23, Township 20S, Range 29E, Seminole County, Florida, being more particularly described as follows:

The Northwest ¼ of the Northwest ¼ of said Section 23.

AND

That portion of Section 10, Township 21S, Range 29E, Seminole County, Florida, being more particularly described as follows:

Begin at the Northeast corner of said Section 10; thence South 2850 feet; thence West 1300 feet; thence Northerly 1530 feet along a 57 degree arc to a point of reverse curvature also located 1200 feet West of the East line of said Section 10; thence Northerly 1620 feet along an 80 degree arc; thence East 570 feet to the POINT OF BEGINNING.

CONSOLIDATED SERVICE AREAS

REVISED PROPOSED WATER SERVICE AREA (Per Settlement Agreement)

A tract of land lying in Township 20 South, Range 29 East and Township 21 South, Range 29 East, Seminole County, Florida, being more particularly described as follows:

Begin at the Southwest corner of Section 30 Township 20 South, Range 29 East; thence North 550 feet; thence East 2750 feet; thence North 57° East 650 feet; thence East 400 feet; thence South 38° East 780 feet; thence North 67° East 2050 feet; thence South 36° East 600 feet; thence East 685 feet; thence North 68° East 425 feet; thence East 300 feet; thence South 360 feet; thence East 300 feet; thence North 72° East 610 feet; thence South 77° East 630 feet; thence South 65° East 570 feet; thence South 240 feet; thence East along the South line of Section 29, Township 20 South, Range 29 East for 1300 feet to the Northwest corner of Section 33, Township 20 South, Range 29 East; thence East 5280 feet to the Northwest corner of Section 34, Township 20 South, Range 29 East; thence East 3320 feet: thence North 3560 feet; thence North 05° East 880 feet; thence North 45° East 620 feet; thence North 11° East 400 feet; thence East 410 feet; thence North 1200 feet; thence North 19° East 1975 feet; thence East 310 feet; to the West line of Section 23, Township 20 South, Range 29 East; thence North 1000 feet, thence East 1310 feet, thence North 1610 feet; thence East 1320 feet; thence South 330 feet; thence East 2640 feet; to the Northeast corner of said Section 23; thence continue East along the North line of Section 24, Township 20 South, Range 29 East for 2400 feet to the West Right-of-Way of Interstate No. 4, thence South 17° West along said Right-of-Way for 5500 feet to the North line of Section 25, Township 20 South, Range 29 East; thence East 2550 feet, thence South 500 feet, thence South 45° West 600 feet, thence West 160 feet, thence South 150 feet, thence East 140 feet, thence South 110 feet, thence West 150 feet, thence South 75 feet, thence West 125 feet, thence South 755 feet, thence East 275 feet, thence South 160 feet, thence West 350 feet, thence South 150 feet, thence East 1000 feet, thence South 400 feet; thence West 1000 feet; thence South 2640 feet to the North line of Section 36. Township 20 South, Range 29 East; thence East 200 feet; thence South 750 feet; thence East 300 feet; thence South 600 feet; thence East 400 feet; thence South 500 feet; thence East 900 feet to the East line of said Section 36; thence South 2300 feet; thence West 1500 feet; thence South 1500 feet to the North line of Section 1, Township 21 South, Range 29 East; thence West 850 feet; thence South 2640 feet; thence West 1320 feet; thence South 330 feet; thence West 660 feet; thence North 330 feet; thence West 660 to the West line of Section 1; thence South 660 feet along the East line of Section 2, Township 21 South, Range 29 East: thence West 660 feet: thence North 660 feet: thence West 660 feet: thence South 300 feet; thence South 50° West for 700 feet; thence West 1500 feet; thence North 850 feet; thence South 55° West for 2500 feet to the East line of Section 3, Township 21 South, Range 29 East; thence South along said East line of Section 3 for 1320 feet to the Northeast corner of Section 10, Township 21 South, Range 29 East; thence West 570 feet;

thence Southerly 1620 feet along an 80 degree arc to a point of reverse curvature also located 1200 feet West of the East line of said Section 10; thence Southerly 1530 feet along a 57 degree arc to a point also located 1300 feet West of the East line of said Section 10: thence South 1320 feet; thence East for 660 feet; thence North for 660 feet; thence East for 660 feet; thence South 1980 feet to the Southeast corner of Section 10. Township 21 South, Range 29 East; thence West along the South line of said Section 10 for 2640 feet; thence North for 5280 feet to the Northwest corner of the Northeasterly 1/4 of said Section 10: thence East for 1320 feet; thence North for 1320 feet to the North Right-of-Way of State Road 434; thence West along said Right-of-Way 2500 feet to Wekiva Springs Road; thence North 45° West along Wekiva Springs Road for 3500 feet; thence South 1000 feet; thence West 1320 feet; thence North 52° West for 850 feet; thence North 1450 feet to the Northeast corner of the Northwest ¼ of Section 4, Township 21 South, Range 29 East; thence West 1320 feet; thence South for 3800 feet; thence West for 1320 feet; thence South 1320 feet to the Southwest corner of said Section 4; thence continue South along the East line of Section 8, Township 21 South, Range 29 East for 1320 feet; thence West 3000 feet; thence South for 660 feet; thence East for 360 feet; thence South for 1980 feet; thence East for 1320 feet; thence South for 1320 feet to the Southwest corner of the Southeast 1/4 of the Southeast 1/4 of said Section 8; thence continue South for 800 feet; thence West for 260 feet; thence South for 200 feet; thence West for 400 feet; thence North for 200 feet; thence West for 660 feet; thence South for 1980 feet; thence West for 1320 feet; thence North for 2500 feet; thence West for 1320 feet; thence North 140 feet to the Southeast corner of Section 7, Township 21 South, Range 29 East; thence North 150 feet; thence West 150 feet; thence North 50 feet; thence West 550 feet; thence South 50 feet; thence West 320 feet; thence North 1200 feet; thence East 1020 feet to the East line of said Section 7; thence North 1320 feet; thence West 1320 feet; thence North 660 feet, thence East 660 feet, thence North 660 feet, thence West 4380 feet to the West line of Section 7, thence North 1300 feet to the Southwest corner of Section 6, Township 21 South, Range 29 East; thence North 5280 feet to the Northwest corner of said Section 6 and the Southwest corner of Section 31, Township 20 South, Range 29 East; thence North 5280 feet to the POINT OF BEGINNING.

LESS: The Southwest ¼ of the Northeast ¼ of Section 5, Township 21 South, Range 29 East.

That portion of Section 5, Township 21S, Range 29E, Seminole County, Florida, being more particularly described as follows:

Commence at the Northeast corner of said Section 5; thence West 1300 feet; thence South 1100 feet to the POINT OF BEGINNING; thence South 350 feet; thence East 100 feet; thence North 350 feet; thence West 100 feet to the POINT OF BEGINNING.

REVISED PROPOSED WASTEWATER SERVICE AREA (Per Settlement Agreement)

A tract of land lying in Township 20 South, Range 29 East and Township 21 South, Range 29 East, Seminole County, Florida, being more particularly described as follows:

Begin at the Southwest corner of Section 30 Township 20 South, Range 29 East; thence North 550 feet; thence East 2750 feet; thence North 57° East 650 feet; thence East 400 feet; thence South 38° East 780 feet; thence North 67° East 2050 feet; thence South 36° East 600 feet; thence East 685 feet; thence North 68° East 425 feet; thence East 300 feet; thence South 360 feet; thence East 300 feet; thence North 72° East 610 feet; thence South 77° East 630 feet; thence South 65° East 570 feet; thence South 240 feet; thence East along the South line of Section 29, Township 20 South, Range 29 East for 1300 feet to the Northwest corner of Section 33, Township 20 South, Range 29 East; thence East 5280 feet to the Northwest corner of Section 34, Township 20 South, Range 29 East; thence East 3320 feet; thence North 3560 feet; thence North 05° East 880 feet; thence North 45° East 620 feet; thence North 11° East 400 feet; thence East 410 feet; thence North 1200 feet; thence North 19° East 1975 feet; thence East 310 feet; to the West line of Section 23, Township 20 South, Range 29 East; thence North 1000 feet, thence East 1310 feet, thence North 1610 feet; thence East 1320 feet; thence South 330 feet; thence East 2640 feet; to the Northeast corner of said Section 23; thence continue East along the North line of Section 24, Township 20 South, Range 29 East for 2400 feet to the West Right-of-Way of Interstate No. 4, thence South 17° West along said Right-of-Way for 5500 feet to the North line of Section 25, Township 20 South, Range 29 East; thence East 2550 feet, thence South 500 feet, thence South 45° West 600 feet, thence West 160 feet, thence South 150 feet, thence East 140 feet, thence South 110 feet, thence West 150 feet, thence South 75 feet, thence West 125 feet, thence South 755 feet, thence East 275 feet, thence South 160 feet, thence West 350 feet, thence South 150 feet, thence East 1000 feet, thence South 400 feet; thence West 1,000 feet; thence South 2640 feet to the North line of Section 36, Township 20 South, Range 29 East; thence East 560 feet; thence South 1300 feet; thence East 420 feet; thence South 420 feet; thence East 930 feet to the East line of said Section 36; thence South 2300 feet; thence West 1500 feet; thence South 1500 feet to the North line of Section 1, Township 21 South, Range 29 East; thence West 850 feet; thence South 2640 feet: thence West 1320 feet; thence South 660 feet; thence West 4600 feet; thence North 850 feet to the North Right-of-Way of State Road 434; thence South 60° West 500 feet; thence South along the West Right-of-Way of Interstate No. 4 for 2700 feet; thence West 1700 feet to the Northwest corner of Section 11, Township 21 South, Range 29 East and the Northeast corner of Section 10, Township 21 South, Range 29 East; thence West 570 feet; thence Southerly 1620 feet along an 80 degree arc to a point of reverse curvature also located 1200 feet West of the East line of said Section 10; thence Southerly 1530 feet along a 57 degree arc to a point also located 1300 feet West of the East line of said Section 10; thence South 1320 feet; thence East for 660 feet; thence North for 660 feet; thence East for 660 feet; thence South 1980 feet to the Southeast corner of Section 10, Township 21

South, Range 29 East; thence West along the South line of said Section 10 for 2640 feet; thence North for 5280 feet to the Northwest corner of the Northeasterly 1/4 of said Section 10: thence East for 1320 feet, thence North 1320 feet to the North Right-of-Way of State Road 434; thence West 2625 feet; thence South 400 feet; thence West 100 feet: thence South 50 feet; thence West 100 feet; thence North 10° East for 500 feet; thence West along the North Right-of-Way of State Road 434 for 800 feet; thence North 800 feet; thence North 45° West 500 feet; thence West 1200 feet; thence North 52° West 700 feet; thence North 30° East 300 feet; thence West 600 feet; thence North 52° West for 850 feet; thence North 1450 feet to the Northeast corner of the Northwest 1/4 of Section 4, Township 21 South, Range 29 East; thence West 1320 feet; thence South for 3800 feet; thence West for 1320 feet; thence South 1320 feet to the Southwest corner of said Section 4; thence continue South along the East line of Section 8, Township 21 South, Range 29 East for 1320 feet; thence West 3000 feet; thence South for 660 feet; thence East for 360 feet; thence South for 1980 feet; thence East for 1320 feet; thence South for 1320 feet to the Southwest corner of the Southeast 1/4 of the Southeast 1/4 of said Section 8; thence continue South for 800 feet; thence West for 260 feet; thence South for 200 feet; thence West for 400 feet; thence North for 200 feet; thence West for 660 feet; thence South for 1980 feet: thence West for 1320 feet; thence North for 2500 feet; thence West for 1320 feet; thence North 140 feet to the Southeast corner of Section 7, Township 21 South, Range 29 East; thence North 150 feet; thence West 150 feet; thence North 50 feet; thence West 550 feet; thence South 50 feet; thence West 320 feet; thence North 1200 feet; thence East 1020 feet to the East line of said Section 7; thence North 1320 feet; thence West 1320 feet; thence North 1320 feet; thence West 3960 feet to the West line of said Section 7; thence North 660 feet, thence East 660 feet, thence North 660 feet, thence 4380 feet to the West line of Section 7, thence North 1300 feet to the Southwest corner of Section 6, Township 21 South, Range 29 East; thence North 5280 feet to the Northwest corner of said Section 6 and the Southwest corner of Section 31, Township 20 South, Range 29 East; thence North 5280 feet to the POINT OF BEGINNING.

LESS: The Southwest ¼ of the Northeast ¼ of Section 5, Township 21 South, Range 29 East.

DETAILED SYSTEM MAPS

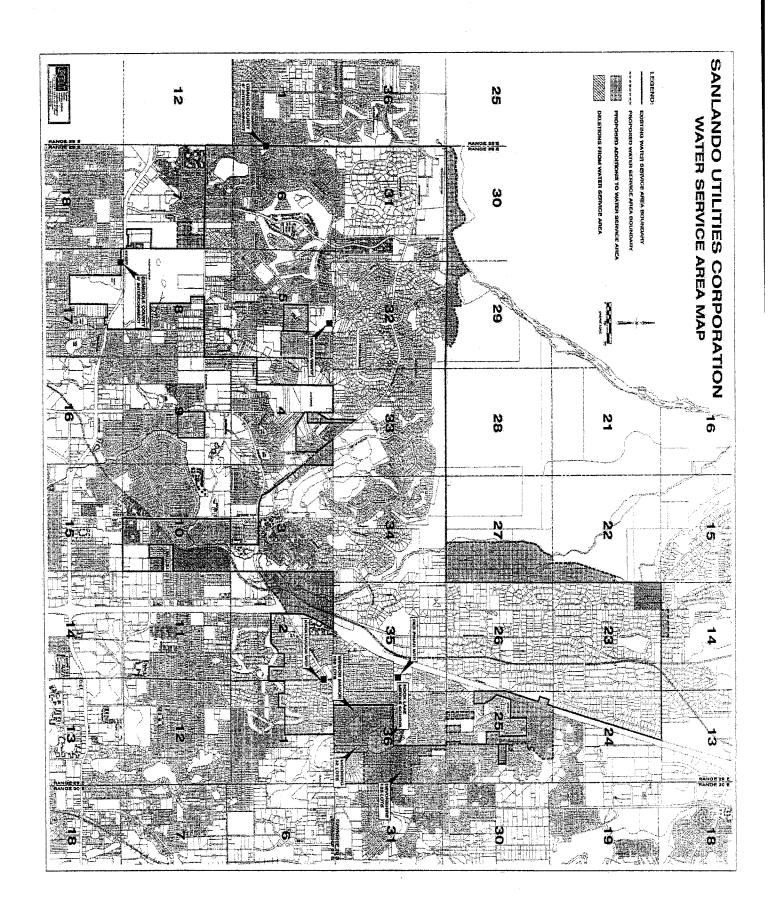
(To be provided directly to Staff)

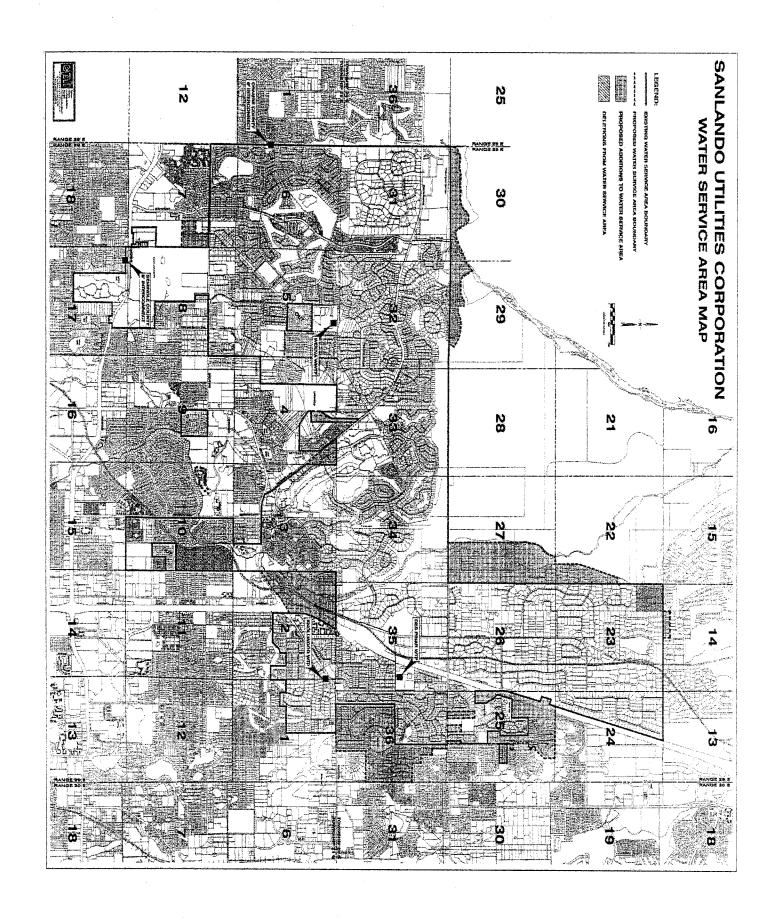
CONSOLIDATED WATER SERVICE AREA MAP

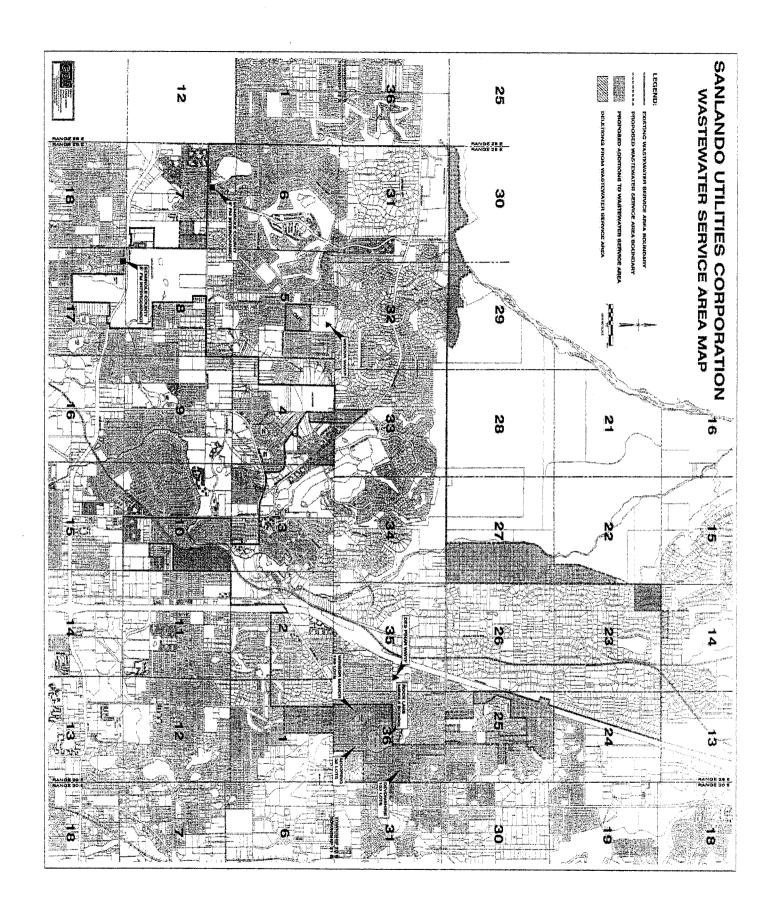
(To be provided directly to Staff)

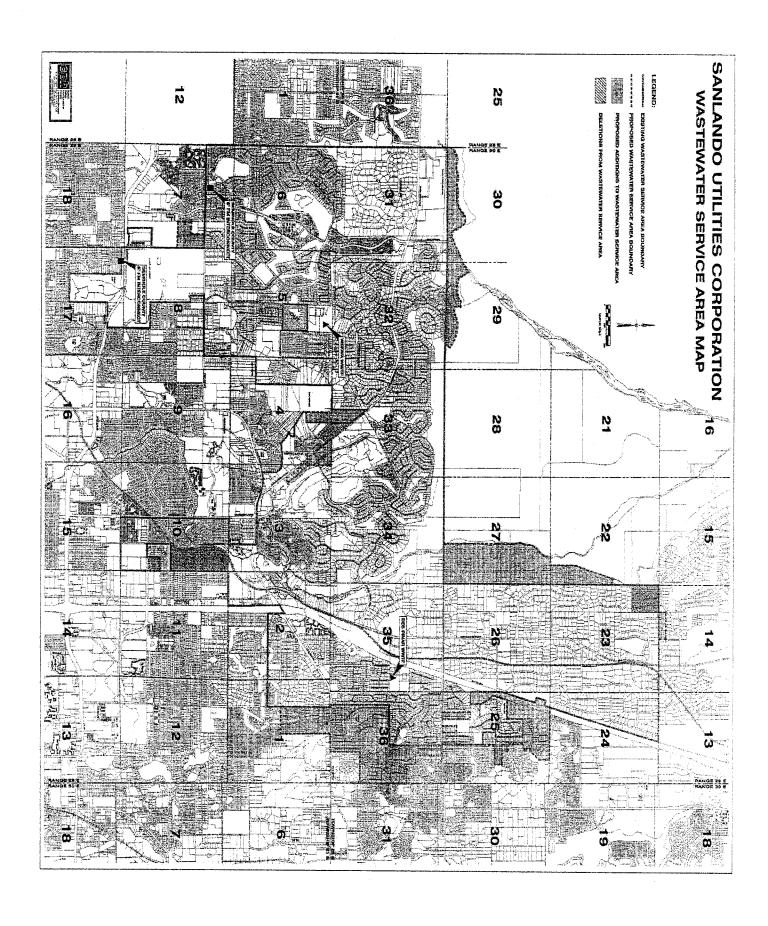
CONSOLIDATED WASTEWATER SERVICE AREA MAP


(To be provided directly to Staff)











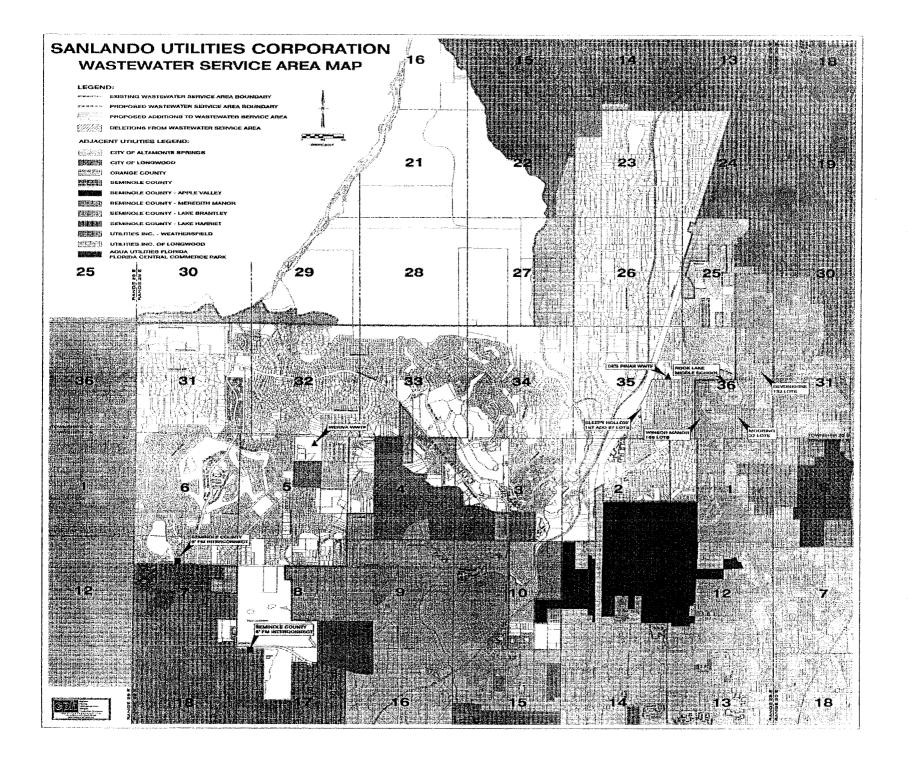


EXHIBIT "I"

REVISED TARIFF PAGES

TERRITORY SERVED

CERTIFICATE NUMBER - 247-W

COUNTY -

SEMINOLE

COMMISSION ORDER(s) APPROVING TERRITORY SERVED -

Order Number	Date Issued	Docket Number	Filing Type
7128	02/26/76	75037-WS	
8354	06/12/78	780097-W	
9846	03/03/81	800643-WS	
9843	03/03/81	780727-W	
		780813-WS	
		780952-W	
10084	06/19/81	810179-WS	•
10326	10/07/81	810362-WS	
12567	09/30/83	830237-WS	
14180	03/14/85	840436-WS	,
15331	11/04/85	850551-WS	
15750	02/26/86	860066-WS	
16748	10/20/86	861178-WS	
PSC-99-0152-F0F-WS	01/25/99	980957-WS	
PSC-04-0532-AS-WS	05/25/04	030667-WS	

LAWRENCE SCHUMACHER ISSUING OFFICER

SANLANDO UTILITIES CORPORATION WATER TARIFF

DESCRIPTION OF TERRITORY

A tract of land lying in Township 20 South, Range 29 East and Township 21 South, Range 29 East, Seminole County, Florida, being more particularly described as follows:

Begin at the Southwest corner of Section 30 Township 20 South, Range 29 East; thence North 550 feet; thence East 2750 feet; thence North 57° East 650 feet; thence East 400 feet; thence South 38° East 780 feet; thence North 67° East 2050 feet; thence South 36° East 600 feet; thence East 685 feet; thence North 68° East 425 feet; thence East 300 feet; thence South 360 feet; thence East 300 feet; thence North 72° East 610 feet; thence South 77° East 630 feet; thence South 65° East 570 feet; thence South 240 feet; thence East along the South line of Section 29, Township 20 South, Range 29 East for 1300 feet to the Northwest corner of Section 33, Township 20 South, Range 29 East; thence East 5280 feet to the Northwest corner of Section 34, Township 20 South, Range 29 East; thence East 3320 feet; thence North 3560 feet; thence North 05° East 880 feet; thence North 45° East 620 feet; thence North 11° East 400 feet; thence East 410 feet; thence North 1200 feet; thence North 19° East 1975 feet; thence East 310 feet; to the West line of Section 23, Township 20 South, Range 29 East; thence North 1000 feet, thence East 1310 feet, thence North 1610 feet; thence East 1320 feet; thence South 330 feet; thence East 2640 feet; to the Northeast corner of said Section 23; thence continue East along the North line of Section 24, Township 20 South, Range 29 East for 2400 feet to the West Right-of-Way of Interstate No. 4, thence South 17° West along said Right-of-Way for 5500 feet to the North line of Section 25, Township 20 South, Range 29 East; thence East 2550 feet. thence South 500 feet, thence South 45° West 600 feet, thence West 160 feet, thence South 150 feet, thence East 140 feet, thence South 110 feet, thence West 150 feet, thence South 75 feet, thence West 125 feet, thence South 755 feet, thence East 275 feet, thence South 160 feet, thence West 350 feet, thence South 150 feet, thence East 1000 feet, thence South 400 feet; thence West 1000 feet; thence South 2640 feet to the North line of Section 36, Township 20 South, Range 29 East; thence East 200 feet; thence South 750 feet; thence East 300 feet; thence South 600 feet; thence East 400 feet; thence South 500 feet; thence East 900 feet to the East line of said

(Continued on Sheet No. 3.2)

LAWRENCE SCHUMACHER ISSUING OFFICER

FIRST REVISED SHEET NO. 3.2 REPLACES ORIGINAL SHEET NO. 3.2

SANLANDO UTILITIES CORPORATION WATER TARIFF

(Continued from Sheet No. 3.1)

Section 36; thence South 2300 feet; thence West 1500 feet; thence South 1500 feet to the North line of Section 1, Township 21 South, Range 29 East; thence West 850 feet; thence South 2640 feet; thence West 1320 feet; thence South 330 feet; thence West 660 feet; thence North 330 feet; thence West 660 to the West line of Section 1; thence South 660 feet along the East line of Section 2, Township 21 South, Range 29 East; thence West 660 feet; thence North 660 feet; thence West 660 feet; thence South 300 feet; thence South 50° West for 700 feet; thence West 1500 feet; thence North 850 feet; thence South 55° West for 2500 feet to the East line of Section 3, Township 21 South, Range 29 East; thence South along said East line of Section 3 for 1320 feet to the Northeast corner of Section 10, Township 21 South, Range 29 East; thence West 570 feet; thence Southerly 1620 feet along an 80 degree arc to a point of reverse curvature also located 1200 feet West of the East line of said Section 10; thence Southerly 1530 feet along a 57 degree arc to a point also located 1300 feet West of the East line of said Section 10; thence South 1320 feet; thence East for 660 feet; thence North for 660 feet; thence East for 660 feet; thence South 1980 feet to the Southeast corner of Section 10, Township 21 South, Range 29 East; thence West along the South line of said Section 10 for 2640 feet; thence North for 5280 feet to the Northwest corner of the Northeasterly 4 of said Section 10; thence East for 1320 feet; thence North for 1320 feet to the North Right-of-Way of State Road 434; thence West along said Right-of-Way 2500 feet to Wekiva Springs Road; thence North 45° West along Wekiva Springs Road for 3500 feet; thence South 1000 feet; thence West 1320 feet; thence North 52° West for 850 feet; thence North 1450 feet to the Northeast corner of the Northwest 1/4 of Section 4, Township 21 South, Range 29 East; thence West 1320 feet; thence South for 3800 feet; thence West for 1320 feet; thence South 1320 feet to the Southwest corner of said Section 4; thence continue South along the East line of Section 8, Township 21 South, Range 29 East for 1320 feet; thence West 3000 feet; thence South for 660 feet; thence East for 360 feet; thence South for 1980 feet; thence East for 1320 feet; thence South for 1320 feet to the Southwest corner of the Southeast 1/4 of the Southeast 1/4 of said Section 8; thence continue South for 800 feet; thence West for 260 feet; thence South for 200 feet; thence West for 400 feet; thence North for 200 feet; thence West for 660 feet; thence South for 1980 feet; thence West for 1320 feet; thence North for 2500 feet; thence West for 1320 feet; thence North 140 feet to the Southeast corner of Section 7, Township 21 South, Range 29 East; thence North 150 feet; thence West 150 feet; thence North 50 feet; thence West 550 feet; thence South 50 feet; thence West 320 feet; thence North 1200 feet; thence East 1020

(Continued on Sheet No. 3.3)

LAWRENCE SCHUMACHER ISSUING OFFICER

FIRST REVISED SHEETNO. 3.3 REPLACES ORIGINAL SHEETNO. 3.3

SANLANDO UTILITIES CORPORATION WATER TARIFF

(Continued from Sheet No. 3.2)

feet to the East line of said Section 7; thence North 1320 feet; thence West 1320 feet; thence North 660 feet, thence East 660 feet, thence North 660 feet, thence West 4380 feet to the West line of Section 7, thence North 1300 feet to the Southwest corner of Section 6, Township 21 South, Range 29 East; thence North 5280 feet to the Northwest corner of said Section 6 and the Southwest corner of Section 31, Township 20 South, Range 29 East; thence North 5280 feet to the POINT OF BEGINNING.

LESS: The Southwest 1/4 of the Northeast 1/4 of Section 5, Township 21 South, Range 29 East.

That portion of Section 5, Township 21S, Range 29E, Seminole County, Florida, being more particularly described as follows:

Commence at the Northeast corner of said Section 5; thence West 1300 feet; thence South 1100 feet to the POINT OF BEGINNING; thence South 350 feet; thence East 100 feet; thence North 350 feet; thence West 100 feet to the POINT OF BEGINNING.

LAWRENCE SCHUMACHER ISSUING OFFICER

FIRST REVISED SHEET NOS. 3.4-3.9 SANLANDO UTILITIES CORPORATION REPLACES ORIGINAL SHEET NOS. 3.4-3.9 WATER TARIFF

DELETED

LAWRENCE SCHUMACHER ISSUING OFFICER

TERRITORY SERVED

CERTIFICATE NUMBER - 247-W

COUNTY -

SEMINOLE

COMMISSION ORDER(s) APPROVING TERRITORY SERVED -

Order Number	Date Issued	Docket Number	Filing Type
7128	02/26/76	75037-WS	
8354	06/12/78	780097-W	
9846	03/03/81	800643-WS	
9843	03/03/81	780727-W	
		780813-WS	
		780952-W	•
10084	06/19/81	810179-WS	
10326	10/07/81	810362-WS	
12567	09/30/83	830237-WS	
14180	03/14/85	840436-WS	
15331	11/04/85	850551-WS	
15750	02/26/86	860066-WS	
16748	10/20/86	861178-WS	
PSC-99-0152-FOF-WS	01/25/99	980957-WS	
PSC-04-0532-AS-WS	05/25/01	030667 WS	

LAWRENCE SCHUMACHER ISSUING OFFICER

SANLANDO UTILITIES CORPORATION WATER TARIFF

DESCRIPTION OF TERRITORY

A tract of land lying in Township 20 South, Range 29 East and Township 21 South, Range 29 East, Seminole County, Florida, being more particularly described as follows:

Begin at the Southwest corner of Section 30 Township 20 South, Range 29 East; thence North 550 feet; thence East 2750 feet; thence North 57° East 650 feet; thence East 400 feet; thence South 38° East 780 feet; thence North 67° East 2050 feet; thence South 36° East 600 feet; thence East 685 feet; thence North 68' East 425 feet; thence East 300 feet; thence South 360 feet; thence East 300 feet; thence North 72° East 610 feet; thence South 77° East 630 feet; thence South 65° East 570 feet; thence South 240 feet; thence East along the South line of Section 29, Township 20 South, Range 29 East for 1300 feet to the Northwest corner of Section 33, Township 20 South, Range 29 East; thence East 5280 feet to the Northwest corner of Section 34, Township 20 South, Range 29 East; thence East 3320 feet; thence North 3560 feet; thence North 05° East 880 feet; thence North 45° East 620 feet; thence North 11° East 400 feet; thence East 410 feet; thence North 1200 feet; thence North 19° East 1975 feet; thence East 310 feet; to the West line of Section 23, Township 20 South, Range 29 East; thence North 1000 feet, thence East 1310 feet, thence North 1610 feet; thence East 1320 feet; thence South 330 feet; thence East 2640 feet; to the Northeast corner of said Section 23; thence continue East along the North line of Section 24, Township 20 South, Range 29 East for 2400 feet to the West Right-of-Way of Interstate No. 4, thence South 17° West along said Right-of-Way for 5500 feet to the North line of Section 25, Township 20 South, Range 29 East; thence East 2550 feet. thence South 500 feet, thence South 45° West 600 feet, thence West 160 feet, thence South 150 feet. thence East 140 feet, thence South 110 feet, thence West 150 feet, thence South 75 feet, thence West 125 feet, thence South 755 feet, thence East 275 feet, thence South 160 feet, thence West 350 feet, thence South 150 feet, thence East 1000 feet, thence South 400 feet; thence West 1000 feet; thence South 2640 feet to the North line of Section 36, Township 20 South, Range 29 East; thence East 200 feet; thence South 750 feet; thence East 300 feet; thence South 600 feet; thence East 400 feet; thence South 500 feet; thence East 900 feet to the East line of said

(Continued on Sheet No. 3.2)

LAWRENCE SCHUMACHER
ISSUING OFFICER

FIRST REVISED SHEET NO. 3.2 REPLACES ORIGINAL SHEET NO. 3.2

SANLANDO UTILITIES CORPORATION WATER TARIFF

(Continued from Sheet No. 3.1)

Section 36; thence South 2300 feet; thence West 1500 feet; thence South 1500 feet to the North line of Section 1, Township 21 South, Range 29 East; thence West 850 feet; thence South 2640 feet; thence West 1320 feet; thence South 330 feet; thence West 660 feet; thence North 330 feet; thence West 660 to the West line of Section 1; thence South 660 feet along the East line of Section 2, Township 21 South, Range 29 East; thence West 660 feet; thence North 660 feet; thence West 660 feet; thence South 300 feet; thence South 50° West for 700 feet; thence West 1500 feet; thence North 850 feet; thence South 55° West for 2500 feet to the East line of Section 3, Township 21 South. Range 29 East; thence South along said East line of Section 3 for 1320 feet to the Northeast corner of Section 10, Township 21 South, Range 29 East; thence West 570 feet; thence Southerly 1620 feet along an 80 degree arc to a point of reverse curvature also located 1200 feet West of the East line of said Section 10; thence Southerly 1530 feet along a 57 degree arc to a point also located 1300 feet West of the East line of said Section 10; thence South 1320 feet; thence East for 660 feet; thence North for 660 feet; thence East for 660 feet; thence South 1980 feet to the Southeast corner of Section 10, Township 21 South, Range 29 East; thence West along the South line of said Section 10 for 2640 feet; thence North for 5280 feet to the Northwest corner of the Northeasterly 1/4 of said Section 10; thence East for 1320 feet; thence North for 1320 feet to the North Right-of-Way of State Road 434; thence West along said Right-of-Way 2500 feet to Wekiva Springs Road; thence North 45° West along Wekiva Springs Road for 3500 feet; thence South 1000 feet; thence West 1320 feet; thence North 52° West for 850 feet; thence North 1450 feet to the Northeast corner of the Northwest 1/4 of Section 4, Township 21 South, Range 29 East; thence West 1320 feet; thence South for 3800 feet; thence West for 1320 feet; thence South 1320 feet to the Southwest corner of said Section 4; thence continue South along the East line of Section 8, Township 21 South, Range 29 East for 1320 feet; thence West 3000 feet; thence South for 660 feet; thence East for 360 feet; thence South for 1980 feet; thence East for 1320 feet; thence South for 1320 feet to the Southwest corner of the Southeast 1/4 of the Southeast 1/4 of said Section 8; thence continue South for 800 feet; thence West for 260 feet; thence South for 200 feet; thence West for 400 feet; thence North for 200 feet; thence West for 660 feet; thence South for 1980 feet; thence West for 1320 feet; thence North for 2500 feet; thence West for 1320 feet; thence North 140 feet to the Southeast corner of Section 7, Township 21 South, Range 29 East; thence North 150 feet; thence West 150 feet; thence North 50 feet; thence West 550 feet; thence South 50 feet; thence West 320 feet; thence North 1200 feet; thence East 1020

(Continued on Sheet No. 3.3)

LAWRENCE SCHUMACHER ISSUING OFFICER

FIRST REVISED SHEET NO. 3.3 REPLACES ORIGINAL SHEET NO. 3.3

SANLANDO UTILITIES CORPORATION WATER TARIFF

(Continued from Sheet No. 3.2)

feet to the East line of said Section 7; thence North 1320 feet; thence West 1320 feet; thence North 660 feet, thence East 660 feet, thence North 660 feet, thence West 4380 feet to the West line of Section 7, thence North 1300 feet to the Southwest corner of Section 6, Township 21 South, Range 29 East; thence North 5280 feet to the Northwest corner of said Section 6 and the Southwest corner of Section 31, Township 20 South, Range 29 East; thence North 5280 feet to the POINT OF BEGINNING.

LESS: The Southwest ¼ of the Northeast ¼ of Section 5, Township 21 South, Range 29 East.

That portion of Section 5, Township 21S, Range 29E, Seminole County, Florida, being more particularly described as follows:

Commence at the Northeast corner of said Section 5; thence West 1300 feet; thence South 1100 feet to the POINT OF BEGINNING; thence South 350 feet; thence East 100 feet; thence North 350 feet; thence West 100 feet to the POINT OF BEGINNING.

LAWRENCE SCHUMACHER ISSUING OFFICER

FIRST REVISED SHEET NOS. 3.4-3.9 SANLANDO UTILITIES CORPORATION REPLACES ORIGINAL SHEET NOS. 3.4-3.9 WATER TARIFF

DELETED

LAWRENCE SCHUMACHER ISSUING OFFICER

SANLANDO UTILITIES CORPORATION WATER TARIFF

SECOND REVISED SHEET NO. 3.0 CANCELS FIRST REVISED SHEET NO. 3.0

TERRITORY SERVED

CERTIFICATE NUMBER - 247-W

COUNTY -

SEMINOLE

COMMISSION ORDER(s) APPROVING TERRITORY SERVED -

Order Number	Date Issued	Docket Number	Filing Type
7128	02/26/76	75037-WS	
8354	06/12/78	780097-W	
9846	03/03/81	800643-WS	
9843	03/03/81	780727-W	
		780813-WS	
·		780952-W	
10084	06/19/81	810179-WS	
10326	10/07/81	810362-WS	
12567	09/30/83	830237-WS	
14180	03/14/85	840436-WS	
15331	11/04/85	850551-WS	
15750	02/26/86	860066-WS	
16748	10/20/86	861178-WS	
PSC-99-0152-F0F-WS	01/25/99	980957-WS	
PSC-04-0532-AS-WS	05/25/04	030667-WS	

LAWRENCE SCHUMACHER ISSUING OFFICER

SANLANDO UTILITIES CORPORATION WATER TARIFF

DESCRIPTION OF TERRITORY

A tract of land lying in Township 20 South, Range 29 East and Township 21 South, Range 29 East, Seminole County, Florida, being more particularly described as follows:

Begin at the Southwest corner of Section 30 Township 20 South, Range 29 East; thence North 550 feet; thence East 2750 feet; thence North 57° East 650 feet; thence East 400 feet; thence South 38° East 780 feet; thence North 67° East 2050 feet; thence South 36° East 600 feet; thence East 685 feet; thence North 68' East 425 feet; thence East 300 feet; thence South 360 feet; thence East 300 feet; thence North 72° East 610 feet; thence South 77° East 630 feet; thence South 65° East 570 feet; thence South 240 feet; thence East along the South line of Section 29, Township 20 South, Range 29 East for 1300 feet to the Northwest corner of Section 33, Township 20 South, Range 29 East; thence East 5280 feet to the Northwest corner of Section 34, Township 20 South, Range 29 East; thence East 3320 feet; thence North 3560 feet; thence North 05° East 880 feet; thence North 45° East 620 feet; thence North 11° East 400 feet; thence East 410 feet; thence North 1200 feet; thence North 19° East 1975 feet; thence East 310 feet; to the West line of Section 23, Township 20 South, Range 29 East; thence North 1000 feet, thence East 1310 feet, thence North 1610 feet; thence East 1320 feet; thence South 330 feet; thence East 2640 feet; to the Northeast corner of said Section 23; thence continue East along the North line of Section 24, Township 20 South, Range 29 East for 2400 feet to the West Right-of-Way of Interstate No. 4, thence South 17° West along said Right-of-Way for 5500 feet to the North line of Section 25, Township 20 South, Range 29 East; thence East 2550 feet. thence South 500 feet, thence South 45° West 600 feet, thence West 160 feet, thence South 150 feet, thence East 140 feet, thence South 110 feet, thence West 150 feet, thence South 75 feet, thence West 125 feet, thence South 755 feet, thence East 275 feet, thence South 160 feet, thence West 350 feet, thence South 150 feet, thence East 1000 feet, thence South 400 feet; thence West 1000 feet; thence South 2640 feet to the North line of Section 36, Township 20 South, Range 29 East; thence East 200 feet; thence South 750 feet; thence East 300 feet; thence South 600 feet; thence East 400 feet; thence South 500 feet; thence East 900 feet to the East line of said

(Continued on Sheet No. 3.2)

LAWRENCE SCHUMACHER
ISSUING OFFICER

FIRST REVISED SHEET NO. 3.2 REPLACES ORIGINAL SHEET NO. 3.2

SANLANDO UTILITIES CORPORATION WATER TARIFF

(Continued from Sheet No. 3.1)

Section 36; thence South 2300 feet; thence West 1500 feet; thence South 1500 feet to the North line of Section 1, Township 21 South, Range 29 East; thence West 850 feet; thence South 2640 feet; thence West 1320 feet; thence South 330 feet; thence West 660 feet; thence North 330 feet; thence West 660 to the West line of Section 1; thence South 660 feet along the East line of Section 2, Township 21 South, Range 29 East; thence West 660 feet; thence North 660 feet; thence West 660 feet; thence South 300 feet; thence South 50° West for 700 feet; thence West 1500 feet; thence North 850 feet; thence South 55° West for 2500 feet to the East line of Section 3, Township 21 South, Range 29 East; thence South along said East line of Section 3 for 1320 feet to the Northeast corner of Section 10, Township 21 South, Range 29 East; thence West 570 feet; thence Southerly 1620 feet along an 80 degree arc to a point of reverse curvature also located 1200 feet West of the East line of said Section 10; thence Southerly 1530 feet along a 57 degree arc to a point also located 1300 feet West of the East line of said Section 10; thence South 1320 feet; thence East for 660 feet; thence North for 660 feet; thence East for 660 feet; thence South 1980 feet to the Southeast corner of Section 10, Township 21 South, Range 29 East; thence West along the South line of said Section 10 for 2640 feet; thence North for 5280 feet to the Northwest corner of the Northeasterly ¼ of said Section 10; thence East for 1320 feet; thence North for 1320 feet to the North Right-of-Way of State Road 434; thence West along said Right-of-Way 2500 feet to Wekiva Springs Road; thence North 45° West along Wekiva Springs Road for 3500 feet; thence South 1000 feet; thence West 1320 feet; thence North 52' West for 850 feet; thence North 1450 feet to the Northeast corner of the Northwest 1/4 of Section 4, Township 21 South, Range 29 East; thence West 1320 feet: thence South for 3800 feet; thence West for 1320 feet; thence South 1320 feet to the Southwest corner of said Section 4; thence continue South along the East line of Section 8, Township 21 South, Range 29 East for 1320 feet; thence West 3000 feet; thence South for 660 feet; thence East for 360 feet; thence South for 1980 feet; thence East for 1320 feet; thence South for 1320 feet to the Southwest corner of the Southeast 1/4 of the Southeast 1/4 of said Section 8; thence continue South for 800 feet; thence West for 260 feet; thence South for 200 feet; thence West for 400 feet; thence North for 200 feet; thence West for 660 feet; thence South for 1980 feet; thence West for 1320 feet; thence North for 2500 feet: thence West for 1320 feet; thence North 140 feet to the Southeast corner of Section 7, Township 21 South, Range 29 East; thence North 150 feet; thence West 150 feet; thence North 50 feet; thence West 550 feet; thence South 50 feet; thence West 320 feet; thence North 1200 feet; thence East 1020

(Continued on Sheet No. 3.3)

LAWRENCE SCHUMACHER ISSUING OFFICER

FIRST REVISED SHEET NO. 3.3 REPLACES ORIGINAL SHEET NO. 3.3

SANLANDO UTILITIES CORPORATION WATER TARIFF

(Continued from Sheet No. 3.2)

feet to the East line of said Section 7; thence North 1320 feet; thence West 1320 feet; thence North 660 feet, thence East 660 feet, thence North 660 feet, thence West 4380 feet to the West line of Section 7, thence North 1300 feet to the Southwest corner of Section 6, Township 21 South, Range 29 East; thence North 5280 feet to the Northwest corner of said Section 6 and the Southwest corner of Section 31, Township 20 South, Range 29 East; thence North 5280 feet to the POINT OF BEGINNING.

LESS: The Southwest ¼ of the Northeast ¼ of Section 5, Township 21 South, Range 29 East.

That portion of Section 5, Township 21S, Range 29E, Seminole County, Florida, being more particularly described as follows:

Commence at the Northeast corner of said Section 5; thence West 1300 feet; thence South 1100 feet to the POINT OF BEGINNING; thence South 350 feet; thence East 100 feet; thence North 350 feet; thence West 100 feet to the POINT OF BEGINNING.

LAWRENCE SCHUMACHER ISSUING OFFICER

FIRST REVISED SHEET NOS. 3.4-3.9 SANLANDO UTILITIES CORPORATION REPLACES ORIGINAL SHEET NOS. 3.4-3.9 WATER TARIFF

DELETED

<u>LAWRENCE SCHUMACHER</u> ISSUING OFFICER

TERRITORY SERVED

CERTIFICATE NUMBER - 189-S

COUNTY -

SEMINOLE

COMMISSION ORDER(s) APPROVING TERRITORY SERVED -

Order Number	Date Issued	Docket Number	Filing Type
7128	02/26/76	75037-WS	
9846	03/03/81	800643-WS	
9843	03/03/81	780727-W	
		780813-WS	
		780952-W	
10084	06/19/81	810179-WS	
10326	10/07/81	810362-WS	
12567	09/30/83	830237-WS	
14180	03/14/85	840436-WS	
15331	11/04/85	850551-WS	•
15750	02/26/86	860066-WS	
16748	10/20/86	861178-WS	
PSC-99-0152-FOF-WS	01/25/99	980957-WS	
PSC-03-1103-FOF-SU	10/06/03	030485-SU	
PSC-04-0532-AS-WS	05/25/04	030667-WS	

(Continued to Sheet No. 3.1)

LAWRENCE SCHUMACHER ISSUING OFFICER

DESCRIPTION OF TERRITORY SERVED

CERTIFICATE NUMBER - 189-S

COUNTY -

SEMINOLE

A tract of land lying in Township 20 South, Range 29 East and Township 21 South, Range 29 East, Seminole County, Florida, being more particularly described as follows:

Begin at the Southwest corner of Section 30 Township 20 South, Range 29 East; thence North 550 feet; thence East 2750 feet; thence North 57° East 650 feet; thence East 400 feet; thence South 38° East 780 feet; thence North 67° East 2050 feet; thence South 36° East 600 feet; thence East 685 feet; thence North 68° East 425 feet; thence East 300 feet; thence South 360 feet; thence East 300 feet; thence North 72° East 610 feet; thence South 77° East 630 feet; thence South 65° East 570 feet; thence South 240 feet; thence East along the South line of Section 29, Township 20 South, Range 29 East for 1300 feet to the Northwest corner of Section 33, Township 20 South, Range 29 East: thence East 5280 feet to the Northwest corner of Section 34, Township 20 South, Range 29 East; thence East 3320 feet; thence North 3560 feet; thence North 05° East 880 feet; thence North 45° East 620 feet; thence North 11° East 400 feet; thence East 410 feet; thence North 1200 feet; thence North 19° East 1975 feet; thence East 310 feet; to the West line of Section 23, Township 20 South, Range 29 East; thence North 1000 feet, thence East 1310 feet, thence North 1610 feet; thence East 1320 feet; thence South 330 feet; thence East 2640 feet; to the Northeast corner of said Section 23; thence continue East along the North line of Section 24, Township 20 South, Range 29 East for 2400 feet to the West Right-of-Way of Interstate No. 4, thence South 17° West along said Right-of-Way for 5500 feet to the North line of Section 25, Township 20 South, Range 29 East; thence East 2550 feet, thence South 500 feet, thence South 45° West 600 feet, thence West 160 feet, thence South 150 feet, thence East 140 feet, thence South 110 feet, thence West 150 feet, thence South 75 feet, thence West 125 feet, thence South 755 feet, thence East 275 feet, thence South 160 feet, thence West 350 feet.

(Continued on Sheet No. 3.2)

LAWRENCE SCHUMACHER ISSUING OFFICER

SANLANDO UTILITIES CORPORATION WASTEWATER TARIFF

SECOND REVISED SHEET NO. 3.2 CANCELS FIRST REVISED SHEET NO. 3.2

(Continued from Sheet No. 3.1)

thence South 150 feet, thence East 1000 feet, thence South 400 feet; thence West 1,000 feet; thence South 2640 feet to the North line of Section 36, Township 20 South, Range 29 East; thence East 560 feet; thence South 1300 feet; thence East 420 feet; thence South 420 feet; thence East 930 feet to the East line of said Section 36; thence South 2300 feet; thence West 1500 feet; thence South 1500 feet to the North line of Section 1, Township 21 South, Range 29 East; thence West 850 feet; thence South 2640 feet; thence West 1320 feet; thence South 660 feet; thence West 4600 feet; thence North 850 feet to the North Right-of-Way of State Road 434; thence South 60° West 500 feet; thence South along the West Right-of-Way of Interstate No. 4 for 2700 feet; thence West 1700 feet to the Northwest corner of Section 11, Township 21 South, Range 29 East and the Northeast corner of Section 10, Township 21 South, Range 29 East; thence West 570 feet; thence Southerly 1620 feet along an 80 degree arc to a point of reverse curvature also located 1200 feet West of the East line of said Section 10; thence Southerly 1530 feet along a 57 degree arc to a point also located 1300 feet West of the East line of said Section 10; thence South 1320 feet; thence East for 660 feet; thence North for 660 feet; thence East for 660 feet; thence South 1980 feet to the Southeast corner of Section 10, Township 21 South, Range 29 East; thence West along the South line of said Section 10 for 2640 feet; thence North for 5280 feet to the Northwest corner of the Northeasterly 1/4 of said Section 10; thence East for 1320 feet, thence North 1320 feet to the North Right-of-Way of State Road 434; thence West 2625 feet; thence South 400 feet; thence West 100 feet; thence South 50 feet; thence West 100 feet; thence North 10° East for 500 feet; thence West along the North Right-of-Way of State Road 434 for 800 feet; thence North 800 feet; thence North 45° West 500 feet; thence West 1200 feet; thence North 52° West 700 feet; thence North 30° East 300 feet; thence West 600 feet; thence North 52° West for 850 feet; thence North 1450 feet to the Northeast corner of the Northwest 1/4 of Section 4, Township 21 South, Range 29 East; thence West 1320 feet; thence South for 3800 feet; thence West for 1320 feet; thence South 1320 feet to the Southwest corner of said Section 4; thence continue South along the East line of Section 8, Township 21 South, Range 29 East for 1320 feet; thence West 3000 feet; thence South for 660 feet; thence East for 360 feet; thence South for 1980 feet; thence East for 1320 feet; thence South for 1320 feet to the Southwest corner of the Southeast 1/4 of the Southeast 1/4 of said Section 8; thence continue South for 800 feet; thence West for 260 feet; thence South for 200 feet; thence West for 400 feet; thence North for 200 feet; thence

(Continued on Sheet No. 3.3)

LAWRENCE SCHUMACHER ISSUING OFFICER

SANLANDO UTILITIES CORPORATION WASTEWATER TARIFF

SECOND REVISED SHEET NO. 3.3 REPLACES FIRST REVISED SHEET NO. 3.3

(Continued from Sheet No. 3.2)

West for 660 feet; thence South for 1980 feet; thence West for 1320 feet; thence North for 2500 feet; thence West for 1320 feet; thence North 140 feet to the Southeast corner of Section 7, Township 21 South, Range 29 East; thence North 150 feet; thence West 150 feet; thence North 50 feet; thence East 1020 feet to the East line of said Section 7; thence West 320 feet; thence West 1320 feet; thence North 1320 feet; thence West 3960 feet to the West line of said Section 7; thence North 660 feet, thence East 660 feet, thence North 660 feet, thence 4380 feet to the West line of Section 7, thence North 1300 feet to the Southwest corner of Section 6, Township 21 South, Range 29 East; thence North 5280 feet to the Northwest corner of said Section 6 and the Southwest corner of Section 31, Township 20 South, Range 29 East; thence North 5280 feet to the POINT OF BEGINNING.

LESS: The Southwest ¼ of the Northeast ¼ of Section 5, Township 21 South, Range 29 East.

LAWRENCE SCHUMACHER ISSUING OFFICER

SANLANDO UTILITIES CORPORATION SECOND REVISED SHEET NOS. 3.4 - 3.10 WASTEWATER TARIFF CANCELS FIRST REVISED SHEET NOS. 3.4 - 3.10

(DELETED)

LAWRENCE SCHUMACHER ISSUING OFFICER

TERRITORY SERVED

CERTIFICATE NUMBER - 189-S

COUNTY -

SEMINOLE

COMMISSION ORDER(s) APPROVING TERRITORY SERVED -

Order Number	Date Issued	Docket Number	Filing Type
7128	02/26/76	75037-WS	
9846	03/03/81	800643-WS	
9843	03/03/81	780727-W	
		780813-WS	
		780952-W	
10084	06/19/81	810179-WS	
10326	10/07/81	810362-WS	
12567	09/30/83	830237-WS	
14180	03/14/85	840436-WS	
15331	11/04/85	850551-WS	
15750	02/26/86	860066-WS	
16748	10/20/86	861178-WS	
PSC-99-0152-FOF-WS	01/25/99	980957-WS	
PSC-03-1103-FOF-SU	10/06/03	030485-SU	
PSC-04-0532-AS-WS	05/25/04	030667-WS	
		the state of the s	

(Continued to Sheet No. 3.1)

LAWRENCE SCHUMACHER ISSUING OFFICER

DESCRIPTION OF TERRITORY SERVED

CERTIFICATE NUMBER - 189-S

COUNTY -

SEMINOLE

A tract of land lying in Township 20 South, Range 29 East and Township 21 South, Range 29 East, Seminole County, Florida, being more particularly described as follows:

Begin at the Southwest corner of Section 30 Township 20 South, Range 29 East; thence North 550 feet; thence East 2750 feet; thence North 57° East 650 feet; thence East 400 feet; thence South 38° East 780 feet; thence North 67° East 2050 feet; thence South 36° East 600 feet; thence East 685 feet; thence North 68° East 425 feet; thence East 300 feet; thence South 360 feet; thence East 300 feet; thence North 72° East 610 feet; thence South 77° East 630 feet; thence South 65° East 570 feet; thence South 240 feet; thence East along the South line of Section 29, Township 20 South, Range 29 East for 1300 feet to the Northwest corner of Section 33, Township 20 South, Range 29 East; thence East 5280 feet to the Northwest corner of Section 34, Township 20 South, Range 29 East; thence East 3320 feet; thence North 3560 feet; thence North 05° East 880 feet; thence North 45° East 620 feet; thence North 11° East 400 feet; thence East 410 feet; thence North 1200 feet; thence North 19° East 1975 feet; thence East 310 feet; to the West line of Section 23, Township 20 South, Range 29 East; thence North 1000 feet, thence East 1310 feet, thence North 1610 feet; thence East 1320 feet: thence South 330 feet; thence East 2640 feet: to the Northeast corner of said Section 23; thence continue East along the North line of Section 24, Township 20 South, Range 29 East for 2400 feet to the West Right-of-Way of Interstate No. 4, thence South 17° West along said Right-of-Way for 5500 feet to the North line of Section 25, Township 20 South, Range 29 East; thence East 2550 feet. thence South 500 feet, thence South 45° West 600 feet, thence West 160 feet, thence South 150 feet, thence East 140 feet, thence South 110 feet, thence West 150 feet, thence South 75 feet, thence West 125 feet, thence South 755 feet, thence East 275 feet, thence South 160 feet, thence West 350 feet,

(Continued on Sheet No. 3.2)

LAWRENCE SCHUMACHER ISSUING OFFICER

SANLANDO UTILITIES CORPORATION WASTEWATER TARIFF

SECOND REVISED SHEET NO. 3.2 CANCELS FIRST REVISED SHEET NO. 3.2

(Continued from Sheet No. 3.1)

thence South 150 feet, thence East 1000 feet, thence South 400 feet; thence West 1,000 feet; thence South 2640 feet to the North line of Section 36, Township 20 South, Range 29 East: thence East 560 feet; thence South 1300 feet; thence East 420 feet; thence South 420 feet; thence East 930 feet to the East line of said Section 36; thence South 2300 feet; thence West 1500 feet; thence South 1500 feet to the North line of Section 1, Township 21 South, Range 29 East; thence West 850 feet; thence South 2640 feet; thence West 1320 feet; thence South 660 feet; thence West 4600 feet; thence North 850 feet to the North Right-of-Way of State Road 434; thence South 60° West 500 feet; thence South along the West Right-of-Way of Interstate No. 4 for 2700 feet; thence West 1700 feet to the Northwest corner of Section 11, Township 21 South, Range 29 East and the Northeast corner of Section 10, Township 21 South, Range 29 East; thence West 570 feet; thence Southerly 1620 feet along an 80 degree arc to a point of reverse curvature also located 1200 feet West of the East line of said Section 10; thence Southerly 1530 feet along a 57 degree arc to a point also located 1300 feet West of the East line of said Section 10; thence South 1320 feet; thence East for 660 feet; thence North for 660 feet; thence East for 660 feet; thence South 1980 feet to the Southeast corner of Section 10, Township 21 South, Range 29 East; thence West along the South line of said Section 10 for 2640 feet; thence North for 5280 feet to the Northwest corner of the Northeasterly 4 of said Section 10; thence East for 1320 feet, thence North 1320 feet to the North Right-of-Way of State Road 434; thence West 2625 feet; thence South 400 feet; thence West 100 feet; thence South 50 feet; thence West 100 feet; thence North 10° East for 500 feet; thence West along the North Right-of-Way of State Road 434 for 800 feet; thence North 800 feet; thence North 45° West 500 feet; thence West 1200 feet; thence North 52° West 700 feet; thence North 30° East 300 feet; thence West 600 feet; thence North 52° West for 850 feet; thence North 1450 feet to the Northeast corner of the Northwest 44 of Section 4. Township 21 South, Range 29 East; thence West 1320 feet; thence South for 3800 feet; thence West for 1320 feet; thence South 1320 feet to the Southwest corner of said Section 4: thence continue South along the East line of Section 8, Township 21 South, Range 29 East for 1320 feet; thence West 3000 feet; thence South for 660 feet; thence East for 360 feet; thence South for 1980 feet; thence East for 1320 feet; thence South for 1320 feet to the Southwest corner of the Southeast 1/4 of the Southeast 1/4 of said Section 8; thence continue South for 800 feet; thence West for 260 feet; thence South for 200 feet; thence West for 400 feet; thence North for 200 feet; thence

(Continued on Sheet No. 3.3)

LAWRENCE SCHUMACHER ISSUING OFFICER

SANLANDO UTILITIES CORPORATION WASTEWATER TARIFF

SECOND REVISED SHEET NO. 3.3 REPLACES FIRST REVISED SHEET NO. 3.3

(Continued from Sheet No. 3.2)

West for 660 feet; thence South for 1980 feet; thence West for 1320 feet; thence North for 2500 feet; thence West for 1320 feet; thence North 140 feet to the Southeast corner of Section 7, Township 21 South, Range 29 East; thence North 150 feet; thence West 150 feet; thence North 50 feet; thence East 1020 feet to the East line of said Section 7; thence West 320 feet; thence West 1320 feet; thence North 1320 feet; thence West 3960 feet to the West line of said Section 7; thence North 660 feet, thence East 660 feet, thence North 660 feet, thence 4380 feet to the West line of Section 7, thence North 1300 feet to the Southwest corner of Section 6, Township 21 South, Range 29 East; thence North 5280 feet to the Northwest corner of Section 6 and the Southwest corner of Section 31, Township 20 South, Range 29 East; thence North 5280 feet to the POINT OF BEGINNING.

LESS: The Southwest ¼ of the Northeast ¼ of Section 5, Township 21 South, Range 29 East.

LAWRENCE SCHUMACHER ISSUING OFFICER

SANLANDO UTILITIES CORPORATION SECOND REVISED SHEET NOS. 3.4 - 3.10 WASTEWATER TARIFF CANCELS FIRST REVISED SHEET NOS. 3.4 - 3.10

(DELETED)

LAWRENCE SCHUMACHER ISSUING OFFICER

TERRITORY SERVED

CERTIFICATE NUMBER - 189-S

COUNTY -

SEMINOLE

COMMISSION ORDER(s) APPROVING TERRITORY SERVED -

Order Number	Date Issued	Docket Number	Filing Type
7128	02/26/76	75037-WS	
9846	03/03/81	800643-WS	
9843	03/03/81	780727-W	
		780813-WS	
		780952-W	
10084	06/19/81	810179-WS	
10326	10/07/81	810362-WS	•
12567	09/30/83	830237-WS	
14180	03/14/85	840436-WS	
15331	11/04/85	850551-WS	
15750	02/26/86	860066-WS	
16748	10/20/86	861178-WS	
PSC-99-0152-FOF-WS	01/25/99	980957-WS	
PSC-03-1103-FOF-SU	10/06/03	030485-SU	
PSC-04-0532-AS-WS	05/25/04	030667-WS	

(Continued to Sheet No. 3.1)

<u>LAWRENCE SCHUMACHER</u> ISSUING OFFICER

DESCRIPTION OF TERRITORY SERVED

CERTIFICATE NUMBER - 189-S

COUNTY -

SEMINOLE

A tract of land lying in Township 20 South, Range 29 East and Township 21 South, Range 29 East, Seminole County, Florida, being more particularly described as follows:

Begin at the Southwest corner of Section 30 Township 20 South, Range 29 East; thence North 550 feet; thence East 2750 feet; thence North 57° East 650 feet; thence East 400 feet; thence South 38° East 780 feet; thence North 67° East 2050 feet; thence South 36° East 600 feet; thence East 685 feet; thence North 68° East 425 feet; thence East 300 feet; thence South 360 feet; thence East 300 feet; thence North 72° East 610 feet; thence South 77° East 630 feet; thence South 65° East 570 feet; thence South 240 feet; thence East along the South line of Section 29, Township 20 South, Range 29 East for 1300 feet to the Northwest corner of Section 33, Township 20 South, Range 29 East; thence East 5280 feet to the Northwest corner of Section 34, Township 20 South, Range 29 East; thence East 3320 feet; thence North 3560 feet; thence North 05° East 880 feet; thence North 45° East 620 feet; thence North 11° East 400 feet; thence East 410 feet; thence North 1200 feet; thence North 19° East 1975 feet; thence East 310 feet; to the West line of Section 23, Township 20 South, Range 29 East; thence North 1000 feet, thence East 1310 feet, thence North 1610 feet; thence East 1320 feet; thence South 330 feet; thence East 2640 feet; to the Northeast corner of said Section 23; thence continue East along the North line of Section 24, Township 20 South, Range 29 East for 2400 feet to the West Right-of-Way of Interstate No. 4, thence South 17° West along said Right-of-Way for 5500 feet to the North line of Section 25, Township 20 South, Range 29 East; thence East 2550 feet, thence South 500 feet, thence South 45° West 600 feet, thence West 160 feet, thence South 150 feet, thence East 140 feet, thence South 110 feet, thence West 150 feet, thence South 75 feet, thence West 125 feet, thence South 755 feet, thence East 275 feet, thence South 160 feet, thence West 350 feet,

(Continued on Sheet No. 3.2)

LAWRENCE SCHUMACHER ISSUING OFFICER

SANLANDO UTILITIES CORPORATION WASTEWATER TARIFF

SECOND REVISED SHEET NO. 3.2 CANCELS FIRST REVISED SHEET NO. 3.2

(Continued from Sheet No. 3.1)

thence South 150 feet, thence East 1000 feet, thence South 400 feet; thence West 1,000 feet; thence South 2640 feet to the North line of Section 36, Township 20 South, Range 29 East; thence East 560 feet: thence South 1300 feet; thence East 420 feet; thence South 420 feet; thence East 930 feet to the East line of said Section 36; thence South 2300 feet; thence West 1500 feet; thence South 1500 feet to the North line of Section 1, Township 21 South, Range 29 East; thence West 850 feet; thence South 2640 feet; thence West 1320 feet; thence South 660 feet; thence West 4600 feet; thence North 850 feet to the North Right-of-Way of State Road 434; thence South 60° West 500 feet; thence South along the West Right-of-Way of Interstate No. 4 for 2700 feet; thence West 1700 feet to the Northwest corner of Section 11, Township 21 South, Range 29 East and the Northeast corner of Section 10, Township 21 South, Range 29 East; thence West 570 feet; thence Southerly 1620 feet along an 80 degree arc to a point of reverse curvature also located 1200 feet West of the East line of said Section 10; thence Southerly 1530 feet along a 57 degree arc to a point also located 1300 feet West of the East line of said Section 10; thence South 1320 feet; thence East for 660 feet; thence North for 660 feet; thence East for 660 feet; thence South 1980 feet to the Southeast corner of Section 10, Township 21 South, Range 29 East; thence West along the South line of said Section 10 for 2640 feet; thence North for 5280 feet to the Northwest corner of the Northeasterly 1/4 of said Section 10; thence East for 1320 feet, thence North 1320 feet to the North Right-of-Way of State Road 434; thence West 2625 feet; thence South 400 feet; thence West 100 feet; thence South 50 feet; thence West 100 feet; thence North 10° East for 500 feet; thence West along the North Right-of-Way of State Road 434 for 800 feet; thence North 800 feet; thence North 45° West 500 feet; thence West 1200 feet; thence North 52° West 700 feet; thence North 30° East 300 feet; thence West 600 feet; thence North 52° West for 850 feet; thence North 1450 feet to the Northeast corner of the Northwest 1/4 of Section 4, Township 21 South, Range 29 East; thence West 1320 feet; thence South for 3800 feet; thence West for 1320 feet; thence South 1320 feet to the Southwest corner of said Section 4; thence continue South along the East line of Section 8, Township 21 South, Range 29 East for 1320 feet; thence West 3000 feet; thence South for 660 feet; thence East for 360 feet; thence South for 1980 feet; thence East for 1320 feet; thence South for 1320 feet to the Southwest corner of the Southeast 1/4 of the Southeast 1/4 of said Section 8; thence continue South for 800 feet; thence West for 260 feet; thence South for 200 feet; thence West for 400 feet; thence North for 200 feet; thence

(Continued on Sheet No. 3.3)

LAWRENCE SCHUMACHER ISSUING OFFICER

SANLANDO UTILITIES CORPORATION WASTEWATER TARIFF

SECOND REVISED SHEET NO. 3.3 REPLACES FIRST REVISED SHEET NO. 3.3

(Continued from Sheet No. 3.2)

West for 660 feet; thence South for 1980 feet; thence West for 1320 feet; thence North for 2500 feet; thence West for 1320 feet; thence North 140 feet to the Southcast corner of Section 7, Township 21 South, Range 29 East; thence North 150 feet; thence West 150 feet; thence North 50 feet; thence West 550 feet; thence South 50 feet; thence West 320 feet; thence North 1200 feet; thence East 1020 feet to the East line of said Section 7; thence North 1320 feet; thence West 1320 feet; thence North 1320 feet; thence West 3960 feet to the West line of said Section 7; thence North 660 feet, thence East 660 feet, thence North 660 feet, thence 4380 feet to the West line of Section 7, thence North 1300 feet to the Southwest corner of Section 6, Township 21 South, Range 29 East; thence North 5280 feet to the Northwest corner of said Section 6 and the Southwest corner of Section 31, Township 20 South, Range 29 East; thence North 5280 feet to the POINT OF BEGINNING.

LESS: The Southwest 1/4 of the Northeast 1/4 of Section 5, Township 21 South, Range 29 East.

LAWRENCE SCHUMACHER ISSUING OFFICER

SANLANDO UTILITIES CORPORATION SECOND REVISED SHEET NOS. 3.4 - 3.10 WASTEWATER TARIFF CANCELS FIRST REVISED SHEET NOS. 3.4 - 3.10

(DELETED)

LAWRENCE SCHUMACHER ISSUING OFFICER