FREDERICK L. ASCHAUER, JR. CHRIS H. BENTLEY, P.A. ROBERT C. BRANNAN DAVID F. CHESTER F. MARSHALL DETERDING JOHN R. JENKINS, P.A. STEVEN T. MINDLIN, P.A. CHASITY H. O'STEEN DAREN L. SHIPPY WILLIAM E. SUNDSTROM, P.A. DIANE D. TREMOR, P.A. JOHN L. WHARTON

WAYNE L. SCHIEFELBEIN, OF COUNSEL ROBERT M. C. ROSE (1924-2006)

> Ann Cole, Commission Clerk Office of Commission Clerk Florida Public Service Commission 2540 Shumard Oak Boulevard Tallahassee, Florida 32399-0850

(850) 877-6555 FAX (850) 656-4029 www.rsbattorneys.com

LAW OFFICES ROSE, SUNDSTROM & BENTLEY, LLP **2548 BLAIRSTONE PINES DRIVE** TALLAHASSEE, FLORIDA 32301

REPLY TO CENTRAL FLORIDA OFFICE

June 6, 2007

VALERIE L. LORD BRIAN J. STREET

VIA HAND DELIVERY

Docket No.: 070360-45 Utilities, Inc. of Florida's Application for Amendment Re: to Water and Wastewater Certificate in Seminole County, Florida (Jansen, Ravenna Park/Lincoln Heights and Park Ridge Systems) Our File No.: 30057.143

Dear Ms. Cole:

Enclosed for filing is the original and twelve (12) copies of the Application of Utilities, Inc. of Florida, for an Amendment to its Water and Wastewater Certificates to Extend its Service Area in Seminole County, Florida. Also, enclosed is this firm's check in the amount of \$200.00 representing the appropriate filing fee.

Should you have any questions regarding this filing, please do not hesitate to give me

a call. 1 to ER U MAP & LARIFFS Check received with filing and forwarded to Fiscal for deposit. Fiscal to forward deposit Information to Records.

tais diagroon who forwarded check:

MSF/mp Enclosures Verv trulv vours.

FRIEDMAN

For the Firm

Bistated by Mr. Friedman But signed in his absence t8 aveld delay in mailing.

Steven M. Lubertozzi, Chief Regulatory Officer (w/enclosure) cc: John Hoy, Regional Vice President for Operations (w/o enclosure) Patrick Flynn, Regional Director (w/enclosure)

M:\1 ALTAMONTE\UTILITIES INC\UIF\(.143) 2007 Territory Extension\JANSEN, RAVENA, LINCOLN & PARK (SEMINOLE CO)\PSC DOCUMENT NUMBER - DATE Clerk 01 (File App).ltr.wpd

ORIGINAL

CENTRAL FLORI SANLANDO CENTER 2180 W. STATE ROAD, 434, LONGWOOD, FLORIDA 327 (407) 830-6331 FAX (407) 830-8522

MARTIN S. FRIEDMAN, P.A.

ORIGINAL

BEFORE THE FLORIDA PUBLIC SERVICE COMMISSION

IN RE: Application of UTILITIES, INC. OF FLORIDA for Amendment to Water and Wastewater Certificates in Seminole County, Florida (Jansen, Ravenna Park/Lincoln Heights and Park Ridge Systems

DOCKET NO.: 070360-1

APPLICATION FOR AMENDMENT TO CERTIFICATES OF AUTHORIZATION

UTILITIES INC. OF FLORIDA ("Applicant"), by and through its undersigned attorneys, and pursuant to Section 367.045(2), Florida Statutes, and Rule 25-30.036, Florida Administrative Code, files this Application for Amendment of Water Certificate No. 278-W and Wastewater Certificate No. 225-S to extend its water and wastewater service areas to include the land more fully described in Exhibit "A" ("Extension Area"), in Seminole County, and in support thereof states:

GENERAL INFORMATION

1. The exact name of the Applicant and the address of its principal business offices are:

Utilities, Inc. of Florida 200 Weathersfield Avenue Altamonte Springs, Florida 32714

and

c/o Utilities, Inc. 2335 Sanders Road Northbrook, IL 60062

2. The names and address of the persons authorized to receive notices and

DOCUMENT NUMBER-DATE

04554 JUN-65

FPSC-COMMISSION CLERK

communications in respect to this application are:

Martin S. Friedman, Esquire Rose, Sundstrom & Bentley, LLP 2180 W. State Road 434, Suite 2118 Longwood, FL 32779 PHONE: (407)830-6331 FAX: (407)830-8522 <u>mfriedman@rsbattorneys.com</u>

3. The Applicant is making this Application because the Applicant has been requested to provide, and is currently providing, water and wastewater service to the Extension Area, which serves approximately four customers and a public school. The Extension Area is adjacent to the Applicant's existing certificated water and wastewater service areas.

4. The approval of this Application is in the public interest because there (a) is a need for water and wastewater service to the Extension Area; (b) the Applicant has been providing water and wastewater service to the Extension Area; (c) it is in the public interest for the Applicant, as the utility whose certificated water and wastewater service areas adjoin the Extension Area, to continue to provide such service; and (d) the approval of the Application to amend the Applicant's water and wastewater certificates to include the Extension Area within its certificated water and wastewater service areas will not interrupt, curtail or otherwise affect the provision of water and wastewater service to existing customers.

INFORMATION REOUIRED BY RULE 25-30.036(3), FLORIDA ADMINISTRATIVE CODE

(a) The Applicant's complete name and address is as shown above.

- (b) The Applicant is an established water and wastewater utility which has been providing service for many years. It has both the financial and technical ability to render reasonably sufficient, adequate and efficient service. A copy of the financial sections of the Applicant's most recent Annual Report filed with the Commission is attached hereto as Exhibit "B". With respect to the Applicant's technical ability, attached as Exhibit "C" is a schedule listing the operators and their license numbers. There are no outstanding Consent Orders or Notices of Violation from DEP.
- (c) To the best of Applicant's knowledge, the provision by the Applicant of water and wastewater service to the Extension Area is consistent with the water and wastewater sections of the Seminole County Comprehensive Plan at the time this Application is filed, as approved by the Department of Community Affairs.
- (d) Documentary evidence of the Applicant's ownership of the land on which its plants are constructed is attached hereto as Exhibit "D".
- (e) A description of the Extension Area is attached as Exhibit "A".
- (f) A copy of the detailed system map showing the proposed lines, treatment facilities, and the territory proposed to be served is attached hereto as Exhibit "E".
- (g) N/A
- (h) N/A
- (i) A copy of the official county tax assessment map or other map showing township, range and section, is attached hereto as Exhibit "E".

3

- (j) The existing lines and treatment facilities currently serving the Applicant's existing certificated water and wastewater service areas have sufficient capacity to serve the Extension Area. The Applicant has been providing water and wastewater service to 99 water customers and 36 wastewater customers in the Extension Area. The Applicant's current water and wastewater systems serving the existing certificated water and wastewater service areas and the Extension Area have sufficient capacity to serve these customers.
- (k) N/A
- (l) N/A
- (m) The Applicant has been providing water and wastewater service to 99 water customers and 36 wastewater customers in the Extension Area. The Applicant serves a public school which comprises 36 of the water customers and all 36 of the wastewater customers.
- (n) The inclusion of the Extension Area within the Applicant's certificated water and wastewater service areas will not have any impact on the Applicant's rates or service availability charges.
- (o) The original and two copies of the tariff sheets reflecting the Extension Area are attached hereto as Exhibit "F".
- (p) The Applicant has not been able to locate the original certificate and requests a replacement certificate.
- (q) Rates for the Applicant are the subject of an Application to Increase Rates
 which is currently before this Commission. The Applicant's rates and charges

were last established by the Commission in Order No. PSC-03-1440-FOF-WS, dated December 22, 2003.

(r) Attached hereto as Exhibit "G" is an Affidavit regarding the current status of the Applicant's current Annual Report and Tariff on file with the PSC.

REQUIRED NOTICES

1. Attached hereto as Exhibit "H" is an affidavit that the notice of actual application was given in accordance with Section 367.045(1)(a), Florida Statutes, and Rule 25-30.030, Florida Administrative Code, by regular mail to the following:

- (a) the governing body of the municipality, county or counties in which the system or territory to be served is located;
- (b) the privately owned water and wastewater utility that holds a certificate granted by the Public Service Commission and that is located within the county in which the utility or the territory proposed to be served is located;
- (c) if any portion of the proposed territory is within one mile of a county boundary, the utility shall notice the privately owned utilities located in the bordering counties and holding a certificate granted by the Commission;
- (d) the regional planning council;
- (e) the Office of Public Counsel;
- (f) the Public Service Commission's Director of Records and Reporting;
- (g) the appropriate regional office of the Department of Environmental Protection; and
- (h) the appropriate water management district;

5

A copy of the Notice and a list of entities noticed shall accompany the affidavit.

2. Attached hereto as Exhibit "I" is an affidavit that notice of actual application was given in accordance with Rule 25-30.030, Florida Administrative Code, by regular mail or personal delivery to each property owner in the Extension Area.

3. Late Filed Exhibit "J" will be an affidavit that the notice of application was published once a week in a newspaper of general circulation in the territory in accordance with Rule 25-30.030, Florida Administrative Code. A copy of the proof of publication will accompany the affidavit.

FILING FEE

The number of water ERCs in the Extension Area is 99 and the number of wastewater ERCs in the Extension Area is 36 ERCs. Pursuant to Rule 25-30.020, Florida Administrative Code, the appropriate filing fee is \$200.00 (\$100.00 for water and \$100.00 for wastewater). A check for the amount of the filing fee is included with this Application.

Respectfully submitted on this Aay of June, 2007, by:

ROSE, SUNDSTROM & BENTLEY, LLP 2180 W. State Road 434, Suite 2118 Longwood, Florida 32779 Telephone: (407) 830-6331 Facsimile: (407) 830-8522

MARTIN S. FRIEDMAN For the Firm

6

EXHIBIT "A"

EXTENSION AREA

TO BE <u>ADDED</u> TO <u>WATER</u> CERTIFICATE:

Ravenna Park/Lincoln Heights

Township 19 South, Range 30 East

Section 34

From a Point of Beginning located at the Southeast corner of the Northwest $\frac{1}{4}$ of Section 34 run South 0°38'47" East a distance of 990.7 feet; thence run South 89°44'25" West a distance of 627.8 feet; thence run South 0°1'29" West a distance of 219.2 feet; thence run due West 292 feet; thence run due South 108.7 feet; thence run South 89°55'18" West a distance of 397.3 feet; thence run North 0°5'41" West a distance of 989.7 feet; thence run South 89°56'16" East a distance of 689.1 feet; thence run North 0°25'24" East a distance of 333 feet; thence run thence run due East a distance of 616.1 feet to the Point of Beginning.

Commence from the Southeast corner of the Northwest $\frac{1}{4}$ of Section 34 and run due North 590.2 feet and due East 633.0 feet to the Point of Beginning; thence run South 71°40'3" East a distance of 206 feet; thence run South 18°22'30" East a distance of 395.1 feet; thence run due West a distance of 297.8 feet; thence run North 0°36'17" East a distance of 118.3 feet; thence run South 89°48'26" West a distance of 88.9 feet; thence run North 0°23'36" West a distance of 181.5 feet; thence run North 89°8'35" East a distance of 67.8 feet; thence run North 0°31'22" West a distance of 139.2 feet to the Point of Beginning.

Park Ridge

Township 20 South, Range 30 East

Section 14

Commence from the Northwest corner of Section 14 and run due East 1,024.3 feet and due South 198.2 feet to the Point of Beginning; thence run North 50°41'48" East a distance of 117.4 feet; thence run South 45°38'28" East a distance of 63.2 feet; thence run South 32°33'28" East a distance of 93.5 feet; thence run South 18°2'19" East a distance of 70.4 feet to a point located on the shoreline of Lake Minnie; thence run North 38°57'21" West a distance of 222.2 feet to the Point of Beginning.

<u>Jansen</u>

Township 21 South, Range 29 East

Section 19

<u>Parcel 1</u>

Commence from the Southwest corner of the Northeast ¼ of Section 19 and run 1,311 feet due East and 442.1 feet due South to the Point of Beginning; thence run North 64°4'26" East a distance of 387.1 feet; thence run South 41°35'25" East a distance of 160.6 feet to a point located on the shoreline of Little Bear Lake; thence run Southwesterly along the meandering shoreline of said lake to a point located 1,381.2 feet due South and 1,985.5 feet due East of the Southwest corner of the Northeast ¼ of Section 19; thence run South 0°10'1" East a distance of 125.6 feet; thence run North 87°53'22" West a distance of 824.3 feet; thence run North 2°32'3" West a distance of 148.1 feet; thence run North 88°54'22" East a distance of 149.3 feet; thence run North 0°8'20" East a distance of 883.6 feet to the Point of Beginning.

<u>Parcel 2</u>

Commence from the Southwest corner of the Northeast $\frac{1}{4}$ of Section 19 and run 1,310.6 feet due South and 30.4 feet due East to the Point of Beginning; thence run North 89°41'26" East a distance of 637.1 feet; thence run North 0°32'49" West a distance of 318.5 feet; thence run North 89°9'39" West a distance of 625.2 feet; thence run South 1°44'27" West a distance of 324.4 feet to the Point of Beginning.

Parcel 3

Commence from the Southwest corner of the Northeast ¼ of Section 19 and run 1,331.8 feet due South and 23.3 feet due East to the Point of Beginning; thence run South 0°11'18" West a distance of 609.6 feet; thence run North 89°42'18" West a distance of 1,233.8 feet; thence run North 0°12'53" East a distance of 227.2 feet; thence run North 89°40'9" East a distance of 962.9 feet; thence run North 0°12'20" East a distance of 372.5 feet; thence run South 89°34'25" East a distance of 270.7 feet to the Point of Beginning.

Parcel 4

Commence from the Southwest corner of the Northeast ¼ of Section 19 and run 1,257 feet due West and 1,299.2 feet due South to the Point of Beginning; thence run South 89°53'1" East a distance of 384.9 feet; thence run North 1°15'40" East a distance of 202 feet; thence run North 89°58'48" West a distance of 384.2 feet; thence run South 1°13'29" West a distance of 201.4 feet to the Point of Beginning.

Parcel 5

Commence from the Southwest corner of the Northwest ¹/₄ of Section 19 and run due

North 1,482.9 feet to the Point of Beginning; thence continue due North a distance of 660.8 feet; thence run North 89°15'27" East a distance of 492.1 feet; thence run North 81°52'20" East a distance of 178.8 feet to a point located on the shoreline of Bear Lake; thence run Southeasterly along the meandering shoreline of said lake a distance of 527 feet to a point on Bear Lake Canal; thence run Southwesterly along said canal a distance of 820.3 feet to the Point of Beginning.

TO BE ADDED TO WASTEWATER CERTIFICATE

Ravenna Park/Lincoln Heights

Township 19 South, Range 30 East

Section 34

From a Point of Beginning located at the Southeast corner of the Northwest $\frac{1}{4}$ of Section 34 run South 0°38'47" East a distance of 990.7 feet; thence run South 89°44'25" West a distance of 627.8 feet; thence run South 0°1'29" West a distance of 219.2 feet; thence run due West 292 feet; thence run due South 108.7 feet; thence run South 89°55'18" West a distance of 397.3 feet; thence run North 0°5'41" West a distance of 989.7 feet; thence run South 89°56'16" East a distance of 689.1 feet; thence run North 0°25'24" East a distance of 333 feet; thence run thence run due East a distance of 616.1 feet to the Point of Beginning.

Commence from the Southeast corner of the Northwest ¼ of Section 34 and run due North 590.2 feet and due East 633.0 feet to the Point of Beginning; thence run South 71°40'3" East a distance of 206 feet; thence run South 18°22'30" East a distance of 395.1 feet; thence run due West a distance of 297.8 feet; thence run North 0°36'17" East a distance of 118.3 feet; thence run South 89°48'26" West a distance of 88.9 feet; thence run North 0°23'36" West a distance of 181.5 feet; thence run North 89°8'35" East a distance of 67.8 feet; thence run North 0°31'22" West a distance of 139.2 feet to the Point of Beginning.

EXHIBIT "B"

(FINANCIAL INFORMATION)

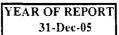
FINANCIAL SECTION

UTILITY NAME: UTILITIES, INC. OF FLORIDA

ACCT.	ASSETS AND OTHER I	REF.		PREVIOUS	<u> </u>	CURRENT
NO.	ACCOUNT NAME	PAGE			YEAR	
(a)	(b)	(c)	(d)			(e)
(<u>u</u>)	UTILITY PLANT	(0)		(u)		(0)
101-106	Utility Plant	F-7	\$	13,106,163	s	12 024 920
101-100	Less: Accumulated Depreciation and Amortization	F-8	l° –	4,441,198	°-	12,924,839 3,473,595
108-110	Less. Accumulated Depreciation and Amortization	<u> </u>	<u> </u>	4,441,190	+	3,473,393
	Net Plant		\$_	8,664,965	\$_	9,451,244
114-115	Utility Plant Acquisition adjustment (Net)	F-7		431,505		431,505
116 *	Other Utility Plant Adjustments					
	Total Net Utility Plant		\$_	9,096,470	\$	9,882,749
	OTHER PROPERTY AND INVESTMENTS				1	······································
121	Nonutility Property	F-9	\$		\$	
122	Less: Accumulated Depreciation and Amortization	<u> </u>	1 -		-	
	Net Nonutility Property		\$		\$	
123	Investment In Associated Companies	F-10				
124	Utility Investments	F-10	1 -		1 -	
125	Other Investments	F-10	1~		1 -	
126-127	Special Funds	F-10	1 -		-	
	Total Other Property & Investments		\$_		\$_	
	CURRENT AND ACCRUED ASSETS					
131	Cash		\$	2,256,339	\$	296,690
132	Special Deposits	F-9] _	3,490		3,600
133	Other Special Deposits	F-9				
134	Working Funds					
135	Temporary Cash Investments					
141-144	Accounts and Notes Receivable, Less Accumulated					
	Provision for Uncollectible Accounts	F-11		365,379		380,722
145	Accounts Receivable from Associated Companies	F-12				
146	Notes Receivable from Associated Companies	F-12				
151-153	Material and Supplies] _			
161	Stores Expense] _			
162	Prepayments			8,922		3,513
171	Accrued Interest and Dividends Receivable]	
172 *	Rents Receivable					
173 *	Accrued Utility Revenues					
174	Misc. Current and Accrued Assets	F-12	L	3,623		3,623
	Total Current and Accrued Assets		\$_	2,637,753	\$_	688,148

COMPARATIVE BALANCE SHEET ASSETS AND OTHER DEBITS

* Not Applicable for Class B Utilities



UTILITY NAME: UTILITIES, INC. OF FLORIDA

ACCT.		REF.	PREVIOUS	CURRENT
NO.	ACCOUNT NAME	PAGE	YEAR	YEAR
(a)	(b)	(c)	(d)	(e)
	DEFERRED DEBITS			
181	Unamortized Debt Discount & Expense	F-13	\$	\$
182	Extraordinary Property Losses	F-13		
183	Preliminary Survey & Investigation Charges			
184	Clearing Accounts	1		
185 *	Temporary Facilities			
186	Misc. Deferred Debits	F-14	521,532	393,335
187 *	Research & Development Expenditures			
190	Accumulated Deferred Income Taxes		13,388	28,128
	Total Deferred Debits		\$534,920_	\$421,463
	TOTAL ASSETS AND OTHER DEBITS		\$ 12,269,143	\$

COMPARATIVE BALANCE SHEET ASSETS AND OTHER DEBITS

Not Applicable for Class B Utilities

NOTES TO THE BALANCE SHEET

The space below is provided for important notes regarding the balance sheet.

YEAR OF REPORT 31-Dec-05

UTILITY NAME: UTILITIES, INC. OF FLORIDA

ACCT.	EQUITY CAPITAL AND L	REF.		PREVIOUS	T o	CURRENT
NO.	ACCOUNT NAME	PAGE				YEAR
(a)	(b)	(c)		(d)		(e)
	EQUITY CAPITAL				<u> </u>	
201	Common Stock Issued	F-15	\$	200,000	\$	200,000
204	Preferred Stock Issued	F-15	·		1	
202,205 *	Capital Stock Subscribed			······································	-	
203,206 *	Capital Stock Liability for Conversion				-	
207 *	Premium on Capital Stock					
209 *	Reduction in Par or Stated Value of Capital Stock				-	
210*	Gain on Resale or Cancellation of Reacquired		_		-	
	Capital Stock					
211	Other Paid - In Capital			5,434,763		6,322,411
212	Discount On Capital Stock		_			
213	Capital Stock Expense				1	
214-215	Retained Earnings	F-16		972,437		1,159,315
216	Reacquired Capital Stock					
218	Proprietary Capital		_		1 -	
	(Proprietorship and Partnership Only)					
	Total Equity Capital		\$	6,607,200	\$_	7,681,726
1 1	LONG TERM DEBT	ł .				
221	Bonds	F-15	_		_	
222 *	Reacquired Bonds		_		-	
223	Advances from Associated Companies	F-17				
224	Other Long Term Debt	F-17			_	
	Total Long Term Debt		\$		\$_	
	CURRENT AND ACCRUED LIABILITIES					·
231	Accounts Payable			157,639		204,147
232	Notes Payable	F-18				
233	Accounts Payable to Associated Companies	F-18		2,971,819		748,953
234	Notes Payable to Associated Companies	F-18				
235	Customer Deposits			83,740		84,690
236	Accrued Taxes	W/S-3		65,741		67,088
237	Accrued Interest	F-19		(3,948)		(3,929)
238	Accrued Dividends					
239	Matured Long Term Debt					
240	Matured Interest					
241	Miscellaneous Current & Accrued Liabilities	F-20			-	
	Total Current & Accrued Liabilities		\$	3,274,991	\$_	1,100,949

COMPARATIVE BALANCE SHEET EQUITY CAPITAL AND LIABILITIES

* Not Applicable for Class B Utilities

YEAR OF REPORT 31-Dec-05

UTILITY NAME: UTILITIES, INC. OF FLORIDA

ACCT.		REF.	PREVIOUS	CURRENT
NO.	ACCOUNT NAME	PAGE	YEAR	YEAR
(a)	(b)	(c)	(d)	(e)
	DEFERRED CREDITS			
251	Unamortized Premium On Debt	F-13	\$	\$
252	Advances For Construction	F-20	97,052	(2,948)
253	Other Deferred Credits	F-21		
255	Accumulated Deferred Investment Tax Credits		107,595	105,239
	Total Deferred Credits		\$204,647	\$
	OPERATING RESERVES			
261	Property Insurance Reserve		\$	\$
262	Injuries & Damages Reserve			
263	Pensions and Benefits Reserve			
265	Miscellaneous Operating Reserves			
	Total Operating Reserves		\$	\$
	CONTRIBUTIONS IN AID OF CONSTRUCTION	7		
271	Contributions in Aid of Construction	F-22	\$ 2,654,396	\$ 2,914,403
272	Accumulated Amortization of Contributions	1		
	in Aid of Construction	F-22	1,529,826	1,871,702
	Total Net C.I.A.C.		\$1,124,570	\$
281	ACCUMULATED DEFERRED INCOME TAXES Accumulated Deferred Income Taxes - Accelerated Depreciation		\$ 883,368	\$ 895,632
282	Accumulated Deferred Income Taxes - Liberalized Depreciation			
283	Accumulated Deferred Income Taxes - Other		174,367	169,061
	Total Accumulated Deferred Income Tax		\$ 1,057,735	\$1,064,693
TOTAL E	QUITY CAPITAL AND LIABILITIES		\$12,269,143	\$

COMPARATIVE BALANCE SHEET EQUITY CAPITAL AND LIABILITIES

UTILITY NAME: UTILITIES, INC. OF FLORIDA

ACCT. NO. (a)	ACCOUNT NAME (b)	REF. PAGE (c)	I	PREVIOUS YEAR (d)		CURRENT YEAR * (e)
400 469, 530	UTILITY OPERATING INCOME Operating Revenues Less: Guaranteed Revenue and AFPI	F-3(b) F-3(b)	\$	2,628,906	\$	2,616,458
	Net Operating Revenues		\$_	2,628,906	s_	2,616,458
401	Operating Expenses	F-3(b)	\$	1,815,148	\$	1,899,629
403	Depreciation Expense: Less: Amortization of CIAC	F-3(b) F-22	\$_	406,017 (77,881)	\$_	436,894 (82,664)
	Net Depreciation Expense		\$	328,136	\$_	354,230
406	Amortization of Utility Plant Acquisition Adjustment	F-3(b)			+	
407	Amortization Expense (Other than CIAC)	F-3(b)	1 -		-	
408	Taxes Other Than Income	W/S-3	1 -	236,370	-	218,188
409	Current Income Taxes	W/S-3	-	(175,168)	-	(91,993)
410.10	Deferred Federal Income Taxes	W/S-3	1 -	154,552	-	(32,005)
410.11	Deferred State Income Taxes	W/S-3	1 -	(3,905)	-	(5,534)
411.10	Provision for Deferred Income Taxes - Credit	W/S-3				-
412.10	Investment Tax Credits Deferred to Future Periods	W/S-3	1 _			-
412.11	Investment Tax Credits Restored to Operating Income	W/S-3		(2,355)		(2,356)
	Utility Operating Expenses		\$	2,352,778	\$_	2,340,160
Net Utility Operating Income		\$	276,128	\$_	276,298	
469, 530	Add Back: Guaranteed Revenue and AFPI	F-3(b)			Τ	
413	Income From Utility Plant Leased to Others] _		-	
414	Gains (losses) From Disposition of Utility Property] _			
420	Allowance for Funds Used During Construction			23,645		28,534
Total Util	ity Operating Income [Enter here and on Page F-3(c)]		\$_	299,773	\$_	304,832

COMPARATIVE OPERATING STATEMENT

 For each account, Column e should agree with Cloumr f, g and h on F-3(b)

WATER SCHEDULE W-3 * (f)	WASTEWATER SCHEDULE S-3 * (g)	OTHER THAN REPORTING
\$1,596,633_	\$	\$
\$1,596,633_	\$	\$
\$ 1,047,311	\$ 852,318	\$-
<u>336,764</u> (50,001)	<u>100,130</u> (32,663)	
\$286,763	\$67,467	\$
<u>136,189</u> (51,335) (17,860) (3,088) (1,434)	81,999 (40,658) (14,145) (2,446) 	
\$1,396,547	\$943,613	\$
\$	\$76,212	\$
<u>_</u>		
\$	\$87,380	\$

COMPARATIVE OPERATING STATEMENT (Cont'd)

* Total of Schedules W-3 / S-3 for all rate groups.

YEAR OF REPORT 31-Dec-05

UTILITY NAME: UTILITIES, INC. OF FLORIDA

ACCT. NO. (a)	ACCOUNT NAME (b)	REF. PAGE (c)	PREVIOUS YEAR (d)		CURRENT YEAR (e)	
Total Utili	ty Operating Income [from page F-3(a)]		\$	299,773	\$	304,832
415	OTHER INCOME AND DEDUCTIONS Revenues-Merchandising, Jobbing, and Contract Deductions		\$		\$	
416	Costs & Expenses of Merchandising Jobbing, and Contract Work		Ì			
419	Interest and Dividend Income			888		406
421	Nonutility Income			2,836		(121,253)
426	Miscellaneous Nonutility Expenses		1 —	-		-
	Total Other Income and Deductions	_	\$	3,724	\$	(120,847)
	TAXES APPLICABLE TO OTHER INCOME	I				
408.20	Taxes Other Than Income		\$		\$	
409.20	Income Taxes				_	
410.20	Provision for Deferred Income Taxes					
411.20	Provision for Deferred Income Taxes - Credit					
412.20	Investment Tax Credits - Net					
412.30	Investment Tax Credits Restored to Operating Income					
	Total Taxes Applicable To Other Incom	e	\$		\$	<u>-</u>
	INTEREST EXPENSE		1			
427	Interest Expense	F-19	\$	313,334	\$	363,864
428	Amortization of Debt Discount & Expense	F-13				
429	Amortization of Premium on Debt	F-13				
	Total Interest Expense		\$	313,334	\$	363,864
	EXTRAORDINARY ITEMS	1	1			
433	Extraordinary Income		\$		\$	
434	Extraordinary Deductions		1 -		1	
409.30	Income Taxes, Extraordinary Items	1	1			
	Total Extraordinary Items	-	\$		\$	
	NET INCOME		\$	(9,837)	\$	(179,874)

COMPARATIVE OPERATING STATEMENT (Cont'd)

Explain Extraordinary Income:

NONE

EXHIBIT "C"

(OPERATORS)

Allan Finch, Operator (Class "C" Water License) Alexander Lorenzo, Operator (Class "C" Water and Class "C" Wastewater Licenses) Terry Sillitoe, PT Operator (Class "A" Water and Class "A" Wastewater License) Chris Alday, Meter Reader Chris Phillips, Meter Reader (DEEDS TO PLANT SITES)

EXHIBIT "D"

	и и и и и и и и и и и и и и и и и и и	
	WARRANTY DEED	
·	- Welarranty Deed Seminole county Plorida	
	This Judenture, Made. this 31st day of December , A.D. 19 75.	
	Bettueen Southern Gulf Utilities, Inc. , a corporation	
den te de la segura de la seconda de la s	existing under the laws of the State of Florida , having its principal place of business in the County of Dade and State of Florida , and lawfully authorized to transact business in the State of Florida, party of the first part, and Utilities, Inc., an Illinois corporation, 2335 Sanders Road Northbrook, Illinois 60062	
	of the County of Cook and State of Illinois	
	party of the second part Mitnesseth:	
	That the said party of the first part, for and its consideration of the sum of Dollars, TEN AND NO/100 (\$10,00) and OVC Dollars, to it in hand paid by the said party of the second part, the receipt whereof is hereby acknowledged has granted, bargained and sold to the said party of the second part ^{and} definitional assignt joreser, the following described land situate, lying and being in the County of Somirole and State of Florida, to with	
a na serie de la constante de l	Parcels One through Nine inclusive and Parcel Thirteen as described in Schedule A, pages 2, 3 and 4 Attached hereto, being Schedule A to title commitment No. EA 446578 as prepared by Lawyers Title Insurance Corporation.	
Manga Catalogue Angeles a	Subject to: Easements, restrictions and limitations of record; real and personal property taxes for the years 1974 and 1975; and, any zoning or other regulatory re- quirements of any governmental body or subdivision thereof having jurisdiction.	
 Standard and set of the set of	STATE OF FLORIDA COUMENTARY FE STAMPTA E JAN-271 162.00	8
		67 68 69 60
	And the said party of the first part does hereby fully warrant the title to said land, and will defend the	
	(Corporate Seal) (A be the seal of party of the first part has caused these presents to be signed in its name by its proper officers, and its corporate seal to be affixed, attest- ed by its secretary, the day and year above written.	
	Alled margaret margar Marchaelt Cohen Grad Secretary Southern Gulf (TILITIES, INC. 6) Marchaelt Margaret Signed, seeled and belivered in presence of us:	
and the second	Aus Deldeug	
	This Instrument prepared by: S. William Fuller 10 E. Commercial St. Address P. O. Box 1793 Sanford, Florida 3277)	
	() Sanford, Florida 32771	

10730932 BOOK FAGE SEMINOLE COUNTY FLORICA State of Florida, County of DADE I Hereby Clertify that on this 31st day of December A.D. 1975, before me personally appeared J. Peter Martin and Marshall L. Cohen Philespect ANAZOR I Southern Gulf Utilities, Inc. Aces L President and Secretary respectively of , a corporation under the laws of the State of Florida to me known to be the persons who signed the foregoing instrument as such officers and severally acknowledged the execution thereof to be their free net and deed as such officers for the uses and purposes therein mentioned and that they affixed thereto the official seal of said corporation, and that the said instrument is the ast and decid of said corporation. Mitness my signature and official seaf at Miami and Side of Florida in the County of Dade the day and year last aforesaid. MUTART HUBLE STATE OF FLORIDA IN LARGE MY COMMISSION EXPIRES APR. 26, 1977 . annage Notory Public, . Bated ABSTRACT OF DESCRIPTION (FROM CORPORATION) arranty RAMCO 70 NUMBER ł Deed



Lawyers Title Insurance Grporation

Home Office - Richmond Virginia

<u>د ت</u>

738

CC-

ယ္ဆ

SCHENULE____A___cont'd.

Item 4 - Legal Description:

The following land is located in Seminole County, Florida: PARCEL ONS: Lot 11, Block B, and the East 50 feet of Lot 9, Block E, of LITTLE WERLING ESTATES SUBDIVISION NO. 1, according to the Flat thereof, as recorded in Flat Book 9, Fage 52, of the Public Records of Seminole County, Florida.

PARCEL TWO: Begin at the Northeasterly corper of Lot 11, Block H of OAKLAND SHORES SUBDIVISION, FIRST ADDITION, according to the Plat thereof, as recorded in Plat Book 10, Page 59, of the Public Records of Seminole County, Florida; thence run South 52°39'13" Mest along the Northerly line of said Lot 11, a distance of 197.56 feet; thence run South 36°20'47" East a distance of 50 feet; thence run North 40°47'8" East a distance of 200.42 feet to the Easterly line of said Lot 11; thence run Northwesterly 10 feet to the point of beginning.

PARCEL THREE: The West 14 feet of Lot 1, LOCH AREOR, FAIR ANE SECTION, according to the plat thereof as recorded in Plat Book 9, Page 100, of the Public Records of Seminole County, Florida.

PARCEL FOUR: A Parcel of land in Section 4, Township 20 South, Range 30 East, Sem Hole County, Florida, man particularly described as follows: Commence at the Northeast corner of Section 4, Township 20 South, Range 30 East, thence run South 2826.78 feet; thence West 473.22 feet; thence South 392 feet to the point of beginning of the Tract hereinafter described: Run South 81.2 feet; thence run West 83.0 feet; thence run North 45° East a distance of 116.11 feet to the point of beginning, said land being, lying

and situate in Seminole County, Florida.

DI and S., OI day Faster WEATHERSFIELD SUBDIVISION, according to the Plat thereof <u>PARCEL SIX</u>: Block B of WEATHERSFIELD SUBDIVISION, according to the Plat thereof as recorded in Plat Book 12, Pagus 64 and 65, of the Public Records of Seminole County, Florida, less the following described property: From the Southeast corner of Block "B" in "WEATHERSFIELD SUBDIVISION" as recorded in Plat Book 12, at Page 65 of the Public Records of Seminole County, Florida. Run thence North $00^{\circ}20'40"$ East along the Eastern line of Block "B" a distance of 410.10 feet for a point; thence North 89°37'07" West a distance of 178.78 feet; thence North $00^{\circ}22'53"$ East a distance of 128.01 feet to the Point of Beginning; thence North 99'34'57" West a distance of 175.30 feet; thence North 00°20'40" East a distance of 135.26 feet to the Southern R/W line of S.R. #436 and also being on a curve conceve to the North and having a radius of 2042.08 feet; run thence in an Easterly direction along said curve an arc distance cf 175.64 feet; thence South $00^{\circ} \ 33"$ West a distance of 126.93 feet to the Point of Beginning.

West a distance of 120.95 feet of the former in WEATMERSTIELD SUBDIVISION, as recorded AND From the Southeast corner of Block "B" in WEATMERSTIELD SUBDIVISION, as recorded in Plat Book 12, Page 65, in the Public Records of Seminole County, Florida, run thence North 00°20'40" East along the Eastern line of Block "B" a distance of 410.10 feet for a Point of Beginning; thence North 80°37'07" West a distance of 178.78 feet; thence North 00°22'53" East a distance of 214.94 feet to the Southern R/W line of State Road #436 and also being on a curve concave to the North and having a radius of 2042.08 feet; run thence in an Easterly direction along said curve an arc distance (CONINUED ON FAGE 3 OF THIS SCHEDULE)

Schedul: A Poge 2 No. BA446678

. . . .

Lawyers Title Insurance Corporation 0730934

A Slock Company

SEMINULE COUNTY FLORIDA " Home Office - Richmond Virginia

SCHEDULE A cons'd.

Item 4 - Legal Description Continued:

of 11.22 feet to the P.T. of said curve thence continue along said Southern R/W South 89°38'26" East a distance of 157.40 feet to the Eastorn line of Block "B"; thence run South 00°20'40" West along the Eastern line of Block "B" a distance of 255.00 feet to the Point of Beginning; and less the South 40 feet; Plus the following described property: From the SE Corner of Block A, WEATHERSFIELD, according to the Plat thereof as recorded in Plat Book 12, Pages 64 and 65, of the Public Records of Seminole County, Florida, run North 0°20'40" East along the East line of said Block A. 312.35 feet for a POINT OF BEGINNING; thence continue North 0°20'40" East 166.75 feet; thence run South 86°48'13" West, 109.80 feet, thence run South 03*41*20* East, 161.30 feet; thence xmn North 89*47*53* East 98.25 feet to the Point of Beginning.

PARCEL SEVEN: The North 50 fest of Lot 7, Block C, BEAR LAKE MANOR, according to the Plat thereof as recorded in Plat Book 11, Page 79, of the Public Records of Seminole County, Florida.

PARCEL EIGHT: Lot 42, of JANSEN SUBDIVISION, Seminole County, Florids, according to the Plat thereof as recorded in Plat Book 11, Page 57, of the Public Records of Seminole County, Florida.

Lot 47, BEAR LAKE ESTATES, according to the Plat thereof as recorded in Plat Book 12, Page 95, of the Public Records of Seminole County, Florida. PARCEL NINE: Lot 3, Block 1, FAIRLANE ESTATES SECTION 1 REPLAT, according to the Plat thereof as recorded in Plat Book 12, Page 101, of the Public Records

of Seminole County, Florida. PARCEL TEN: (See PARCEL THREE of Orange County Commitment #BA445032) PARCEL ELEVEN: (See PARCEL TWO of Orange County Commitment #BA445032) (See PARCEL ONE of Orange County Commitment #B&445032) PARCEL TWELVE: PARCEL THIRTEEN: The North 565 feet of the East 640 feet of the following described parcel, being, lying and situate in Seminole Courty, Florida: Lots 37, 38, 47, and 48, of Block B, H. H. SHITH'S SECAND SUBDIVISION, according to the Plat thereof, as recorded in Plat Book 1, Page 101, Seminole County Public Records, and the South 1/2 of Lots 40 and 41, H. M. SMITH'S SUBDIVISION, according to the Plat thereof mas recorded in Plat Book 1, at Page 55, of the Public Records of Seminole County, Florida, including road right-of-way lying South of said Lots 40 and 41, and 1/2 of road rightof-way lying East of said Lots 37, 38 and 41.

AND The East 75 feet, less the North 565 feet thereof, of the following described parcel, being, lying and situate in Seminole County, Floridar Lots 37, 38, 39 and 40, Block B, M. H. SMITH'S SECOND SUBDIVISION, according to the Plat thereof, as recorded in Plat Book 1, Page 101, of the Public Records of Seminole County, Florida, and the South 1/2 of Lot 41 of M. H. SMITH'S SUBPIVISION, according to the Plat thereof, as recorded in Plat Book 1, Page 55, of the Public Records of Seminole County, Florida, including the road right-of-way lying South of said Lot 41 and 1/2 of the road right-of-way lying East of said lots 37, 38, 39, 40 and 41. AND The West 125 feet of the following described parcel, being, lying and situate in Seminole County, Florida: Block A, FIRST ADDITION TO LOCKHART'S SUBDIVISION, according to the Plat thereof, as recorded in Plat Book 4, Page 26, of the Public Records of Seminole County, Florida; and also Lots 35 and 36, Block B, of M. M. SHITH'S SECOND SUBDIVISION, according to the Plat thereof, as recorded in Plat Book 1, at page 101, of the Public Records of Seminole County, Florida, and also Block 58, less the North 328.6 feet thereof, of M. M. SMITH'S SUBDIVISION, (CONTINUED ON PAGE 4 OF THIS SCHEDULE)

A Pope 3 No. BA446678 Schedule

1 2000 In 12.5.5.

Lawyers Title Insurance Grporation A Stock Company Home Office - Richmond Miginia

SCHEDULE A cont'd.

Legal Description Continued: Item 4

according to the Plat thereof as recorded in Plat Book 1, Page 55, of the Public Records of Seminole County, Florida; together with the road right of way lying between said Block A and Lot 35, Block B; the road right of way lying between said Lot 36, Block B and said Block 58; and 1/2 of the road right of way lying West of said Blocks A and 36, Block B.



heduit

FLORIDA

BA446678

0935

KANNET AND AND AND

This Westendy Dood Made and excrupted the 19th day of April . 11 10 76 hr

UTILITIES, INC. a comparation systemy under the laws of humans at 2335 Sanders Road, Northbrook, Illinois 60062 , and having its procupal place of becomalies called the grantice to UTILITIES, INC. OF PLORIDA

a corporation visiting value the laws of the State of Plorida , with its permanent postallar uddress at 200 Weathersfield Avenue, Altamonte Springs, Florida 12701. hereinafter called the granies

Where as used herein the torson "grapper" and "grapper" inchade all the gastors on this emblades and the here: legal representation and annual of endoribude, and the taxonance and another of terperatures

Winessein: That the granter, for and in remainsation of the sum of \$ 10.00 and other valuable considerations, receipt whereaf is hereby acknowledged, by these presents does grant, bergain, sell, alien, remise, release, conner and confirm unto the granter, all that certain land situate in Seminole County Florida, viz

Parcels One through Nine inclusive and Parcel Thirteen as described in Schedule A, pages 2, 3 and 4 attached hereto, being Schedule A to title commitment No. BA 446678 as prepared by Lawyers Title Insurance Corporation.

Subject to: Easements, restrictions and limitations of record; real and personal property taxes for the years 1974 and 1975; any zoning or other regulatory requirements of any governmental body or subdivision thereof having jurisdiction; and that certain Mortgage dated December 31, 1975 from Utilities, Inc. to Southern Gulf Utilities, Inc., as recorded in OR Book 1073, page 0936, Public Records of Seminole County, Florida.

Together with all the tenements, hereditaments and supertenances thereto belonging or in anywire appertaining

To Have and to Hold, the same in few simple forever.

And the grantoe hereby covenants with said grantee that it is lawfully seized of said land in fee simple; that it has pool right and lawful authority to sell and one said land; that it hereby fully war-routs the title to said land and will defend the same against the lawful claims of all persons whomeseure; and that said land is free of all encumbrances

	In Witness Waterss the grantur has caused these presents to be executed in its name, and its corporate soal to be hereunto affixed, by the resour efficers thereunin duly autionized, the day and year first abave written.
1 0 9 1 5 3 2 More countre	ATTENT DOUDLUR UTILITIES, INC.
	STATE OF FLLINOIS COUNTY OF COOK 1 HEREAU CERTIFY that an the star, before set, an officer skely authorized in the State and Genety alcreaded to take acknowledgewises.
255 255 255 255	personally appeared Perry B. Owens and David L. Owens well bases to use a bo the Provident and SECRECARY respectively of the proparation manual to pressive in the temporal shell, and that the pressive baseshedged exercises the pressure of two subscribing witnesses front and velocately under advantig the press in them by usid temporatum and that the sum attined therews in the two responses and of velocately under advantig the press in them by usid temporatum and that the sum attined therews in the two responses and of velocately
Lanian Lenian Levi-4	WITNESS a loss and attain and in the County and Same has alcound at 16th day of April A. D. 19 76.
•	146 Instantiant prepared by Frederick R. Carson Addass One First National Plaza, Suite 42:0

Lawyors Title Insurance Corporation

Home Office - Richarond Mirginia

Itco 4 - Legal Description:

The following land is located in Seminole County, Florida: FARCEL ONE: Lot 11, Block B, and the East 50 feet of Lot 9, Block E, of ELITTLE WEXHAR ESTATES SUBDIVISION NO. 1, according to the Flat thereof, as recorded in Plat Book 9, Page 52, of the Public Records of Seminole County, Florida.

PARCEL TWO: Begin at the Northpastorly conner of Lot 11, Block M of OAKLAND SHORES SUBDIVISION, FIRST ADDITION, according to the Plat thereof, as recorded in Plat Book 10, Page 58, of the Public Records of Saminola County, Florida; thence run South 52°39'13" West along the Northerly line of said Lot 11, a distance of 197.56 feet; thence run South 36°20'47" East a distance of 50 feet; thence run North 40°47'67 East a distance of 200.42 feet to the Easterly line of said Lot 11; thence run Northwesterly 10 feet to the point of beginning.

PARCEL THREE: The West 14 feet of Lot 1, 10CH ARBOR, FAIRLANE SECTION, according to the plat thereof as recorded in Flat Bock 9, Page 100, of the Fublic Records of Seminole County, Florida.

PARCEL FOUR: A Parcel of land in Section 4, Township 20 South, Range 30 Reast, Seminole County, Florida, more particularly described as follows: Commence at the Northeast corner of Section 4, Township 20 South, Range 30 East, thence run South 2826.78 fast; thence West 473.22 feet; thence South 392 feet to the point of beginning of the Tract hereinafter described: Run South 81.2 feet; thence run Nest 83.0 feet; thence run North 45° Rest a distance of 116.11 feet to the point of beginning, said land being, lying and situate in Seminole County, Florida.

PARCEL FIVE: All of Block F of RAVERNA PARK SUBDIVISION SECTION OF LOCH ARBOR, according to the Plat thereof, as recorded in Plat Book 12, Pages 61 and 62, of the Public Records of Seminole County, Florida.

PARCEL SIX: Block B of WEATHERSFIELD SUBDIVISION, according to the Plat thereof as recorded in Plat Book 12, Pages 64 and 65, of the Public Records of Semimole County, Florida, lass the following described property: From the Southeast corner of Block "B" in "WEATHERSFIELD SUBDIVISION" as recorded in Plat Book 12, at Page 65 of the Public Records of Semimole County, Florida. Num thence North -00°20'40" East along the Eastern line of Block "B" a distance of 410.10 feet for a point; thence North 89°37'07" Wost a distance of 178.78 feet; thence North 00°22'53" East a distance of 128.01 feet to the Point of Beginning; thence Morth B9°34'57" West a distance of 175.30 feet; thence North 60°20'40" East a distance of 135.26 feet to the Southern R/W line of S.R. 4436 and also being on a curve conceve to the North and having a radius of 2042.08 feet; run thence in an Easterly direction along said curve an arc distance of 175.64 feet; thence South 00°22'53" West a distance of 126.93 feet to the Point of Beginning.

AND From the Southeast corner of Block "B" in MEATHERSFIELD SUBDIVISION, as recorded in Plat Book 12, Page 65, in the Public Records of Seminole County, Florida, run thence North 00°20'40" East along the Eastern line of Block "B" a distance of 410.10 feet for a Point of Beginning; thence North B9°37'07" West a distance of 178.78 feet; thence North 00°22'53" East a distance of 254.94 feet to the Southern R/R line of State Road #436 and also being on a curve concave to the North and having a radius of 2042.08 feet; run thence in an Easterly direction along said curve an arc distance (CONTINUED ON PAGE 3 OF THIS SCHEDULE)

Schedile_A_Page_2_No. BA446678



Languers Title Insurance Corporation

Home Office - Rubinmant Nigman

SCHEDULE_A_cont'd.

Item 4 - Legal Description Continued:

of 11.22 feet to the P.T. of said curve thence continue along said Southern R/W South 89*30*20" East a distance of 167.40 feet to the Eastern line of Block "B"; thence run South 00*20*40" West along the Eastern line of Block "B" a distance of 255.00 feet to the Point of Beginning; and Iens the South 40 feet; Plus the following described property: From the SE Corner of Block A, WEATHERSFIELD, according to the Plat thereof as recorded in Plat Book 12, Pages 64 and 65, of the Public Records of Seminole County, Florida, run North 0*20*40" East along the East line of Said Block A, 312.35 feet for a FOINT OF BEGINNING; thence continue North 0*20*40" East

166.75 feet; thence run South 86°48'13" West, 109.80 feet; thence run South 93°41'20" East, 161.30 feet; thence run North 89°47'53" East 98.25 feet to the Point of Beginning.

PARCEL SEVEN: The North 50 feet of Lot 7, Block C, HEAR LAKE MANOR, according to the Plat thereof as recorded in Plat Book 11, Page 79, of the Public Records of Seminole County, Florida. PARCEL EIGHT: Lot 42, of JANSEN SUBDIVISION, Seminole County, Florida, according to the Plat thereof as recorded in Plat Book 11, Page 57, of the Public Records

of Seminole County, Florida.

Book 12, Page 95, of the Public Records of Seminole County, Florida. <u>PARCEL NINE:</u> Lot 3, Block 1, FAIRLANE ESTATES SECTION 1 REPLAT, according to the Plat thereof as recorded in Plat Book 12, Page 101, of the Public Records of Seminole County, Florida.

PARCEL TEN: (See PARCEL THREE of Orange County Commitment #BA445032) PARCEL ELEVEN: (See PARCEL TWO of Orange County Commitment #BA445032) PARCEL TWELVE: (See PARCEL ONE of Orange County Commitment #BA445032) PARCEL TWELVE: (See PARCEL ONE of Orange County Commitment #BA445032) PARCEL THIRTEEN: The North 565 feet of the East 640 feet of the following described parcel, being, lying and situate in Semisole County, Floridar Lots 37, 38, 47, and 48, of Block B, M. H. SHITH'S SECOND SUBDIVISION, according to the Plat thereof. as recorded in Plat Book 1, Page 101, Seminole County Public Records, and the South 1/2 of Lots 40 and 41, M. M. SMITH'S SUBDIVISION, according to the Plat thereof mas recorded in Plat Book 1, at Page 55, of the Public Records of Seminole County, Tlorida, including road right-of-way lying South of Said Lots 40 and 41, and 1/2 of road rightof-way lying East of said Lots 37, 38 and 41.

AND The East 75 feet, less the North 565 feet thereof, of the following described parcel, being, lying and situate in Seminole County, Florida: Lots 37, 38, 39 and 40, Block B, M. M. SMITH'S SECOND SUBDIVISION, according to the Plat thereof, as recorded in Plat Book 1, Page 101, of the Public Records of Seminole County, Florida, and the South 1/2 of Lot 41 of M. M. SMITH'S SUBDIVISION, according to the Plat thereof, as recorded in Plat Book 1, Page 55, of the Public Records of Seminole County, Florida, including the road right-of-way lying South of said Lot 41 and 1/2 of the road right-of-way lying East of said Lots 37, 38, 39, 40 and 41. AND The West 125 feet of the following described parcel, being, lying and situate in Seminole County, Florida: Block A, FIRST ADDITION TO LOCKHART'S SUBDIVISION, according to the Plat thereof, as recorded in Plat Book 4, Page 26, of the Public Records of Seminole County, Florida; and also Lots 35 and 36, Block B, of M. M. SMITH'S SECOND SUBDIVISION, according to the Plat thereof, as recorded in Plat Book 1, at page 101, of the Public Records of Seminole County, Florida, and also Block 56, less the North 328.6 feet thereof, of M. M. SMITH'S SUBDIVISION, (CONTINUED ON PAGE 4 OF THIS SCHEDULE)

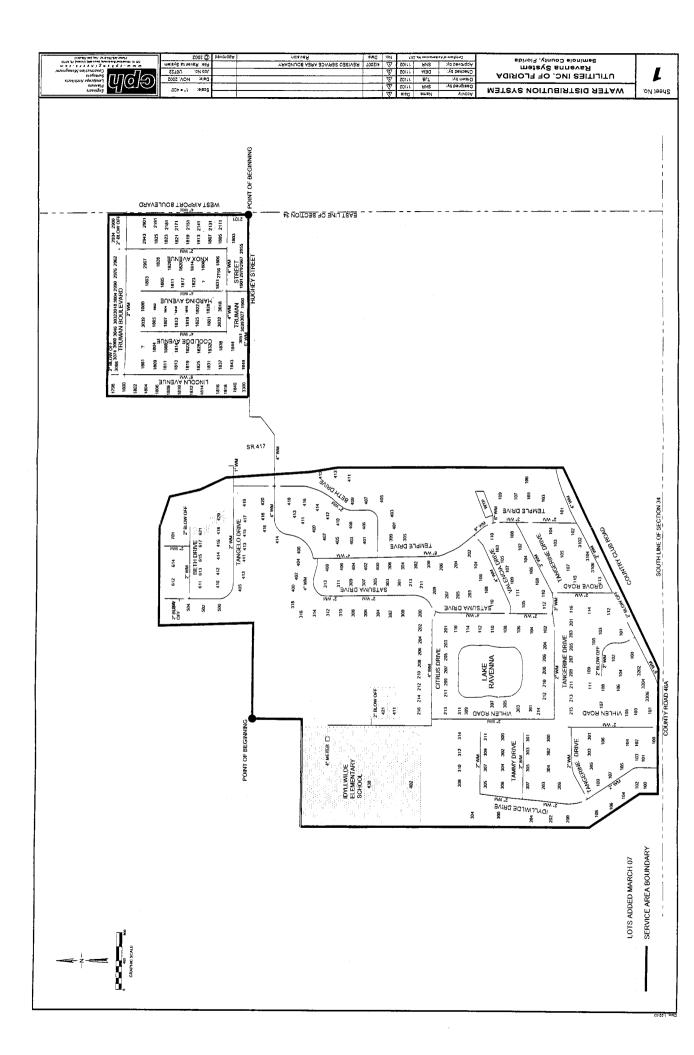
Schedule A. Page 3. No. BA446678

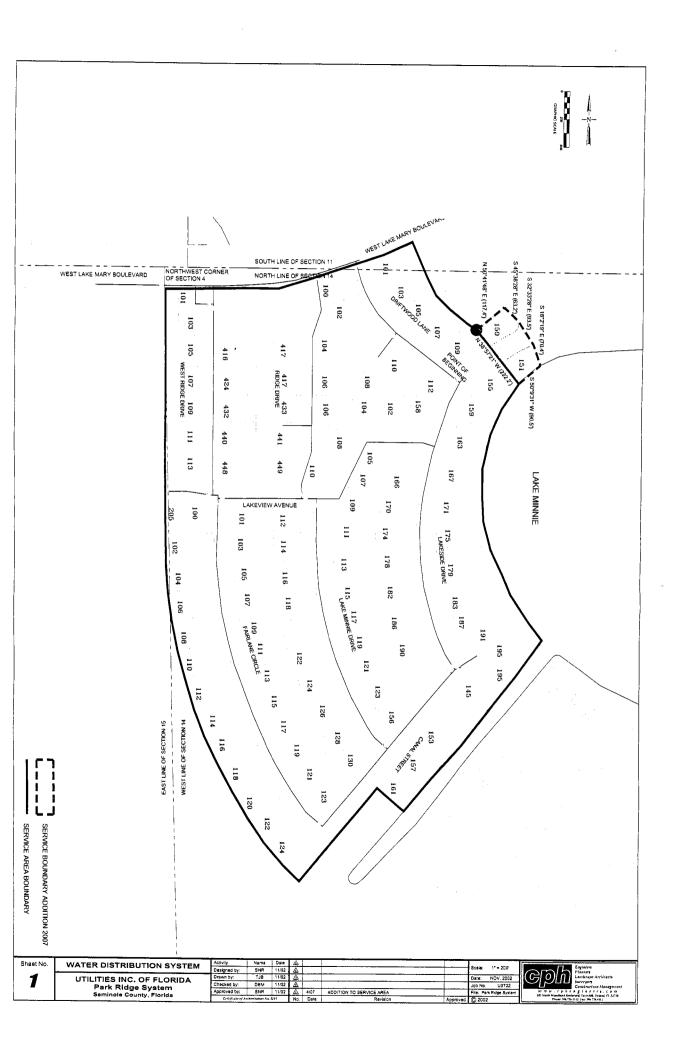
Jouvers Title Insurance Corporation A Stock Company Hone Ollice - Richmond Nirginia Item 4 - Lemal Description Continued: according to the Plat thereof as recorded in Plat Book 1, Page 55, of the Public Records of Seminole County, Florida; together with the road right of way lying between said Block A and Lot 35, Block B; the road right of way lying between said Lot 36, Block B and said Block 58; and 1/2 of the road right of way lying West of said Blocks A and 5, and also lying West of said Lots 35 and 36, Block B. 3 10 FH to Q Q.

EXHIBIT "E"

(DETAILED SYSTEM MAPS)

Original forwardal to Ecf





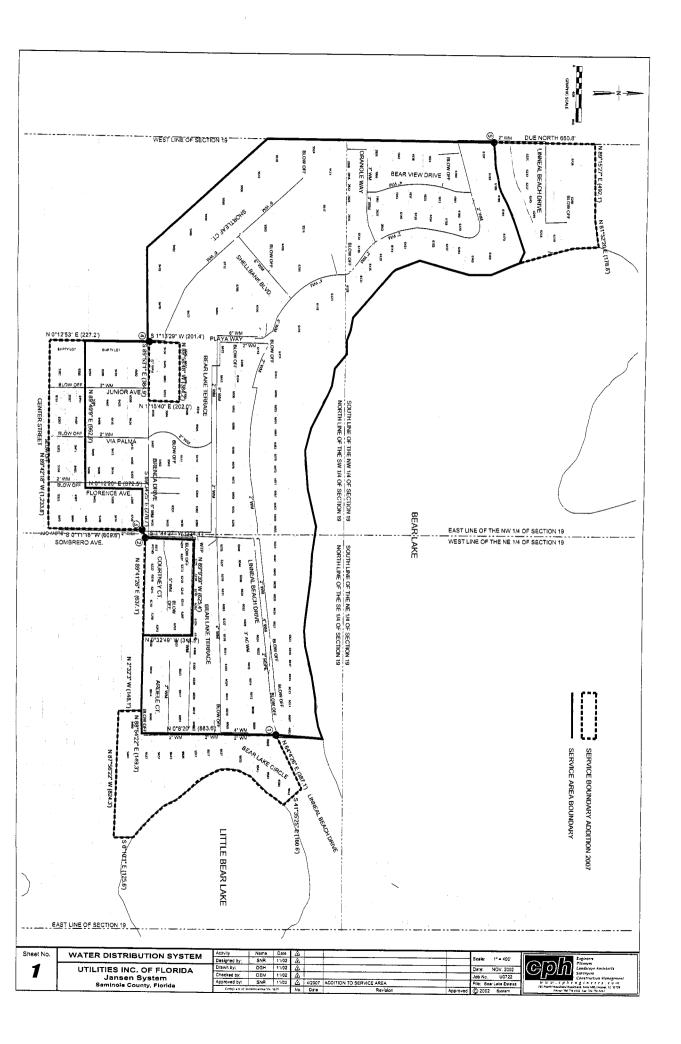


EXHIBIT "F"

(TARIFF SHEETS)

Original 's forwarded to ECR

FOURTH REVISED SHEET NO. 3.5 CANCELS THIRD REVISED SHEET NO. 3.5

NAME OF COMPANY: UTILITIES, INC. OF FLORIDA

WATER TARIFF - SEMINOLE COUNTY

TERRITORY SERVED

CERTIFICATE NO. - 278-W

COUNTY - SEMINOLE

COMMISSION ORDERS APPROVING TERRITORY SERVED -

Order No.	Date Issued	Docket No.	Filing Type
7053	12/17/75	750719-WS	Transfer of Certificate
7209	04/16/76	760182-WS	Transfer of Certificate
7562	12/27/76	760421-WS	Original Certificate
9317	04/04/80	790969-W	Extension of Territory
10643	03/04/82	810389-WS	Transfer of Territory to Government
17445	04/22/;87	870306-WU	Extension of Territory
17445-A	05/04/87	870306-WU	Amendatory Order
18508	12/08/87	870057-WU	Deletion of Territory
PSC-99-2171-FOF-WU	11/08/99	981589-WU	Partial Transfer of Government
PSC-99-2373-FOF-WS	12/06/99	991288-WS	Transfer to Government
PSC-04-0078-FOF-WU	01/26/04	030958-WU	Extension of Territory
PSC-07-			Extension of Territory
PSC-07-			Extension of Territory

Continued on Sheet No. 3.5-A

STEVEN M. LUBERTOZZI ISSUING OFFICER CHIEF REGULATORY OFFICER TITLE

FIRST REVISED SHEET NO. 3.5-F CANCELS ORIGINAL SHEET NO. 3.5-F

NAME OF COMPANY: UTILITIES, INC. OF FLORIDA

WATER TARIFF - SEMINOLE COUNTY

Continued from Sheet No. 3.1-E

DESCRIPTION OF TERRITORY SERVED

Order No. 7562 Park Ridge

Township 20 South, Range 30 East

Section 14

From a Point of Beginning at the Northwest corner of Section 14, run East along the boundary of Fairlane Estates Subdivision to the Northeast corner of Lot 1, Block 7; thence run Southeasterly along the East boundary line of Lots 1, 2, 3, 4 and 5, Block 7, and Lot 1, Block 10 to the shore line of Lake Minnie; thence run South along said shore line and Southwesterly along Lake Minnie Canal to the Southwest corner of Lot 1, Block 5; thence Northwesterly to the Canal Street right-of-way and Southwesterly to the West boundary pf the Fairlane Estates Subdivision; thence ruin North along said boundary and West Ridge Drive to the Point of Beginning.

Order No. PSC-07-

Township 20 South, Range 30 East

Section 14

Commence from the Northwest corner of Section 14 and run due East 1,024.3 feet and due South 198.2 feet to the Point of Beginning; thence run North 50°41'48" East a distance of 117.4 feet; thence run South 45°38'28" East a distance of 63.2 feet; thence run South 32°33'28" East a distance of 93.5 feet; thence run South 18°2'19" East a distance of 70.4 feet to a point located on the shoreline of Lake Minnie; thence run North 38°57'21" West a distance of 222.2 feet to the Point of Beginning.

Continued on Sheet No. 3.5-G

STEVEN M. LUBERTOZZI
ISSUING OFFICER
CHIEF REGULATORY OFFICER
TITLE

WATER TARIFF - SEMINOLE COUNTY

Continued from Sheet No. 3.5-N

DESCRIPTION OF TERRITORY SERVED

Order No.PSC-07-

Ravenna Park/Lincoln Heights Extension

Township 19 South, Range 30 East

Section 34

From a Point of Beginning located at the Southeast corner of the Northwest ¼ of Section 34 run South 0°38'47" East a distance of 990.7 feet; thence run South 89°44'25" West a distance of 627.8 feet; thence run South 0°1'29" West a distance of 219.2 feet; thence run due West 292 feet; thence run due South 108.7 feet; thence run South 89°55'18" West a distance of 397.3 feet; thence run North 0°5'41" West a distance of 989.7 feet; thence run South 89°56'16" East a distance of 689.1 feet; thence run North 0°25'24" East a distance of 333 feet; thence run due East a distance of 616.1 feet to the Point of Beginning.

Commence from the Southeast corner of the Northwest ¼ of Section 34 and run due North 590.2 feet and due East 633.0 feet to the Point of Beginning; thence run South 71°40'3" East a distance of 206 feet; thence run South 18°22'30" East a distance of 395.1 feet; thence run due West a distance of 297.8 feet; thence run North 0°36'17" East a distance of 118.3 feet; thence run South 89°48'26" West a distance of 88.9 feet; thence run North 0°23'36" West a distance of 181.5 feet; thence run North 89°8'35" East a distance of 67.8 feet; thence run North 0°31'22" West a distance of 139.2 feet to the Point of Beginning.

STEVEN M. LUBERTOZZI ISSUING OFFICER CHIEF REGULATORY OFFICER______ TITLE

WATER TARIFF - SEMINOLE COUNTY

Continued from Sheet No. 3.5-O

DESCRIPTION OF TERRITORY SERVED

Order No. PSC-07-

Jansen Extension

Township 21 South, Range 29 East

Section 19

Parcel 1

Commence from the Southwest corner of the Northeast ¼ of Section 19 and run 1,311 feet due East and 442.1 feet due South to the Point of Beginning; thence run North 64°4'26" East a distance of 387.1 feet; thence run South 41°35'25" East a distance of 160.6 feet to a point located on the shoreline of Little Bear Lake; thence run Southwesterly along the meandering shoreline of said lake to a point located 1,381.2 feet due South and 1,985.5 feet due East of the Southwest corner of the Northeast ¼ of Section 19; thence run South 0°10'1" East a distance of 125.6 feet; thence run North 87°53'22" West a distance of 824.3 feet; thence run North 2°32'3" West a distance of 148.1 feet; thence run North 88°54'22" East a distance of 149.3 feet; thence run North 0°8'20" East a distance of 883.6 feet to the Point of Beginning.

Parcel 2

Commence from the Southwest corner of the Northeast ¼ of Section 19 and run 1,310.6 feet due South and 30.4 feet due East to the Point of Beginning; thence run North 89°41'26" East a distance of 637.1 feet; thence run North 0°32'49" West a distance of 318.5 feet; thence run North 89°9'39" West a distance of 625.2 feet; thence run South 1°44'27" West a distance of 324.4 feet to the Point of Beginning.

Parcel 3

Commence from the Southwest corner of the Northeast $\frac{1}{4}$ of Section 19 and run 1,331.8 feet due South and 23.3 feet due East to the Point of Beginning; thence run South 0°11'18" West a distance of 609.6 feet; thence run North 89°42'18" West a distance of 1,233.8 feet; thence run North 0°12'53" East a distance of 227.2 feet; thence run North 89°40'9" East a distance of 962.9 feet; thence run North 0°12'20" East a distance of 372.5 feet; thence run South 89°34'25" East a distance of 270.7 feet to the Point of Beginning.

STEVEN M. LUBERTOZZI ISSUING OFFICER CHIEF REGULATORY OFFICER TITLE

WATER TARIFF - SEMINOLE COUNTY

Continued from Sheet No. 3.5-P

Parcel 4

Commence from the Southwest-corner of the Northeast ¼ of Section 19 and run 1,257 feet due West and 1,299.2 feet due South to the Point of Beginning; thence run South 89°53'1" East a distance of 384.9 feet; thence run North 1°15'40" East a distance of 202 feet; thence run North 89°58'48" West a distance of 384.2 feet; thence run South 1°13'29" West a distance of 201.4 feet to the Point of Beginning.

Parcel 5

Commence from the Southwest corner of the Northwest ¼ of Section 19 and run due North 1,482.9 feet to the Point of Beginning; thence continue due North a distance of 660.8 feet; thence run North 89°15'27" East a distance of 492.1 feet; thence run North 81°52'20" East a distance of 178.8 feet to a point located on the shoreline of Bear Lake; thence run Southeasterly along the meandering shoreline of said lake a distance of 527 feet to a point on Bear Lake Canal; thence run Southwesterly along said canal a distance of 820.3 feet to the Point of Beginning.

STEVEN M. LUBERTOZZI ISSUING OFFICER CHIEF REGULATORY OFFICER TITLE

SECOND REVISED SHEET NO. 3.0 CANCELS FIRST REVISED SHEET NO. 3.0

NAME OF COMPANY: UTILITIES, INC. OF FLORIDA

WASTEWATER TARIFF - SEMINOLE COUNTY

TERRITORY SERVED

CERTIFICATE NO. - 225-S

COUNTY - SEMINOLE

COMMISSION ORDERS APPROVING TERRITORY SERVED -

Order No.	Date Issued	Docket No.	Filing Type
7053	12/17/75	750719-WS	Transfer of Certificate
7209	04/16/76	760182-WS	Transfer of Certificate
7562	12/27/76	760421-WS	Original Certificate
9317	04/04/80	790969-W	Extension of Territory
10643	03/04/82	810389-WS	Transfer of Territory to Government
17445	04/22/;87	870306-WU	Extension of Territory
17445-A	05/04/87	870306-WU	Amendatory Order
18508	12/08/87	870057-WU	Deletion of Territory
PSC-99-2373-FOF-WS	12/06/99	991288-WS	Transfer to Government
PSC-07-			Extension of Territory

Continued on Sheet No. 3.0-A

STEVEN M. LUBERTOZZI	
ISSUING OFFICER	
CHIEF REGULATORY OFFICER	
TITLE	

WASTEWATER TARIFF - SEMINOLE COUNTY

Continued from Sheet No. 3.0-B

DESCRIPTION OF TERRITORY SERVED

Order No.PSC-07-

Ravenna Park/Lincoln Heights Extension

Township 19 South, Range 30 East

Section 34

From a Point of Beginning located at the Southeast corner of the Northwest ¹/₄ of Section 34 run South 0°38'47" East a distance of 990.7 feet; thence run South 89°44'25" West a distance of 627.8 feet; thence run South 0°1'29" West a distance of 219.2 feet; thence run due West 292 feet; thence run due South 108.7 feet; thence run South 89°55'18" West a distance of 397.3 feet; thence run North 0°5'41" West a distance of 989.7 feet; thence run South 89°56'16" East a distance of 689.1 feet; thence run North 0°25'24" East a distance of 333 feet; thence run due East a distance of 616.1 feet to the Point of Beginning.

Commence from the Southeast corner of the Northwest $\frac{1}{4}$ of Section 34 and run due North 590.2 feet and due East 633.0 feet to the Point of Beginning; thence run South 71°40'3" East a distance of 206 feet; thence run South 18°22'30" East a distance of 395.1 feet; thence run due West a distance of 297.8 feet; thence run North 0°36'17" East a distance of 118.3 feet; thence run South 89°48'26" West a distance of 88.9 feet; thence run North 0°23'36" West a distance of 181.5 feet; thence run North 89°8'35" East a distance of 67.8 feet; thence run North 0°31'22" West a distance of 139.2 feet to the Point of Beginning.

STEVEN M. LUBERTOZZI
SSUING OFFICER
CHIEF REGULATORY OFFICER
TITLE

EXHIBIT "G"

(AFFIDAVIT OF TARIFF AND ANNUAL REPORT)

AFFIDAVIT

STATE OF FLORIDA

COUNTY OF SEMINOLE

Before me, the undersigned authority, authorized to administer oaths and take acknowledgments, personally appeared MARTIN S. FRIEDMAN, ESQUIRE, who, after being duly sworn on oath, did depose on oath and say that he is the attorney for Utilities, Inc. of Florida; that Utilities, Inc. of Florida has a Tariff on file with the Public Service Commission; and that on June 5, 2007, he did verify on the Public Service Commission's website that Utilities, Inc. of Florida's 2005 Annual Report is on file and the Utility has requested an extension to file its 2006 Annual Report.

FURTHER AFFIANT SAYETH NAUGHT.

Wars. andu

MARTIN S. FRIEDMAN

Sworn to and subscribed before me this the 4 day of June, 2007, by MARTIN S. FRIEDMAN, who is personally known to me.



EXHIBIT "G"

EXHIBIT "H"

(AFFIDAVIT OF NOTICE TO GOVERNMENTAL ENTITIES)

AFFIDAVIT OF MAILING

STATE OF FLORIDA

COUNTY OF SEMINOLE

Before me, the undersigned authority, authorized to administer oaths and take acknowledgments, personally appeared TRINA L. COLLINS, who, after being duly sworn on oath, did depose on oath and say that she is the secretary to Martin S. Friedman, Esquire, attorney for Utilities, Inc. of Florida, and that on the day of June, 2007, she did send by regular U.S. mail, a copy of the notice attached hereto to each of the utilities, governmental bodies, agencies, or municipalities, in accordance with the list provided by the Florida Public Service Commission, which is also attached hereto.

FURTHER AFFIANT SAYETH NAUGHT.

A. Collers

TRINA L. COLLINS

Sworn to and subscribed before me this $\frac{1}{2}$ day of June, 2007, by Trina L. Collins, who is personally known to me.

NOTARY PUBLIC - STATE OF FLORIDA Print Name ______ My Commission Expires: _____



EXHIBIT "H"

NOTICE OF APPLICATION TO AMEND WATER CERTIFICATE

Pursuant to Section 367.045, Florida Statutes, and Rule 25-30.030, Florida Administrative Code, notice is hereby given on June 5, 2007, by Utilities, Inc. of Florida, 200 Weathersfield Avenue, Altamonte Springs, Florida 32714, of its application for amendment to Water Certificate No. 278-W and Wastewater Certificate No. 225-S for the following described territory in Seminole County, Florida:

WATER

RAVENNA PARK/LINCOLN HEIGHTS

Township 19 South, Range 30 East

Section 34

From a Point of Beginning located at the Southeast corner of the Northwest ¼ of Section 34 run South 0°38'47" East a distance of 990.7 feet; thence run South 89°44'25" West a distance of 627.8 feet; thence run South 0°1'29" West a distance of 219.2 feet; thence run due West 292 feet; thence run due South 108.7 feet; thence run South 89°55'18" West a distance of 397.3 feet; thence run North 0°5'41" West a distance of 989.7 feet; thence run South 89°56'16" East a distance of 689.1 feet; thence run North 0°25'24" East a distance of 333 feet; thence run due East a distance of 616.1 feet to the Point of Beginning.

Commence from the Southeast corner of the Northwest $\frac{1}{4}$ of Section 34 and run due North 590.2 feet and due East 633.0 feet to the Point of Beginning; thence run South 71°40'3" East a distance of 206 feet; thence run South 18°22'30" East a distance of 395.1 feet; thence run due West a distance of 297.8 feet; thence run North 0°36'17" East a distance of 118.3 feet; thence run South 89°48'26" West a distance of 88.9 feet; thence run North 0°23'36" West a distance of 181.5 feet; thence run North 89°8'35" East a distance of 67.8 feet; thence run North 0°31'22" West a distance of 139.2 feet to the Point of Beginning.

JANSEN

Township 21 South, Range 29 East

Section 19

Parcel 1

Commence from the Southwest corner of the Northeast ¼ of Section 19 and run 1,311 feet due East and 442.1 feet due South to the Point of Beginning; thence run North 64*4'26" East a distance of 387.1 feet; thence run South 41°35'25" East a distance of 160.6 feet to a point located on the shoreline of Little Bear Lake; thence run Southwesterly along the meandering shoreline of said lake to a point located 1,381.2 feet due South and 1,985.5 feet due East of the Southwest corner of the Northeast ¼ of Section 19; thence run South 0°10'1" East a distance of 125.6 feet; thence run North 87°53'22" West a distance of 824.3 feet; thence run

North 2°32'3" West a distance of 148.1 feet; thence run North 88°54'22" East a distance of 149.3 feet; thence run North 0°8'20" East a distance of 883.6 feet to the Point of Beginning.

Parcel 2

Commence from the Southwest corner of the Northeast ¼ of Section 19 and run 1,310.6 feet due South and 30.4 feet due East to the Point of Beginning; thence run North 89°41'26" East a distance of 637.1 feet; thence run North 0°32'49" West a distance of 318.5 feet; thence run North 89°9'39" West a distance of 625.2 feet; thence run South 1°44'27" West a distance of 324.4 feet to the Point of Beginning.

Parcel 3

Commence from the Southwest corner of the Northeast ¼ of Section 19 and run 1,331.8 feet due South and 23.3 feet due East to the Point of Beginning; thence run South 0°11'18" West a distance of 609.6 feet; thence run North 89°42'18" West a distance of 1,233.8 feet; thence run North 0°12'53" East a distance of 227.2 feet; thence run North 89°40'9" East a distance of 962.9 feet; thence run North 0°12'20" East a distance of 372.5 feet; thence run South 89°34'25" East a distance of 270.7 feet to the Point of Beginning.

Parcel 4

Commence from the Southwest corner of the Northeast ¼ of Section 19 and run 1,257 feet due West and 1,299.2 feet due South to the Point of Beginning; thence run South 89°53'1" East a distance of 384.9 feet; thence run North 1°15'40" East a distance of 202 feet; thence run North 89°58'48" West a distance of 384.2 feet; thence run South 1°13'29" West a distance of 201.4 feet to the Point of Beginning.

Parcel 5

Commence from the Southwest corner of the Northwest ¼ of Section 19 and run due North 1,482.9 feet to the Point of Beginning; thence continue due North a distance of 660.8 feet; thence run North 89°15'27" East a distance of 492.1 feet; thence run North 81°52'20" East a distance of 178.8 feet to a point located on the shoreline of Bear Lake; thence run Southeasterly along the meandering shoreline of said lake a distance of 527 feet to a point on Bear Lake Canal; thence run Southwesterly along said canal a distance of 820.3 feet to the Point of Beginning.

PARK RIDGE

Township 20 South, Range 30 East

Section 14

Commence from the Northwest corner of Section 14 and run due East 1,024.3 feet and due South 198.2 feet to the Point of Beginning; thence run North 50°41'48" East a distance of 117.4 feet; thence run South 45°38'28" East a distance of 63.2 feet; thence run South 32°33'28" East a distance of 93.5 feet; thence run South 18°2'19" East a distance of 70.4 feet to a point located on the shoreline of Lake Minnie; thence run North 38°57'21" West a distance of 222.2 feet to the Point of Beginning.

WASTEWATER

RAVENNA PARK/LINCOLN HEIGHTS

Township 19 South, Range 30 East

Section 34

From a Point of Beginning located at the Southeast corner of the Northwest $\frac{1}{4}$ of Section 34 run South 0°38'47" East a distance of 990.7 feet; thence run South 89°44'25" West a distance of 627.8 feet; thence run South 0°1'29" West a distance of 219.2 feet; thence run due West 292 feet; thence run due South 108.7 feet; thence run South 89°55'18" West a distance of 397.3 feet; thence run North 0°5'41" West a distance of 989.7 feet; thence run South 89°56'16" East a distance of 689.1 feet; thence run North 0°25'24" East a distance of 333 feet; thence run due East a distance of 616.1 feet to the Point of Beginning.

Commence from the Southeast corner of the Northwest ¼ of Section 34 and run due North 590.2 feet and due East 633.0 feet to the Point of Beginning; thence run South 71°40'3" East a distance of 206 feet; thence run South 18°22'30" East a distance of 395.1 feet; thence run due West a distance of 297.8 feet; thence run North 0°36'17" East a distance of 118.3 feet; thence run South 89°48'26" West a distance of 88.9 feet; thence run North 0°23'36" West a distance of 181.5 feet; thence run North 89°8'35" East a distance of 67.8 feet; thence run North 0°31'22" West a distance of 139.2 feet to the Point of Beginning.

Objections must be in writing and filed with the Office of Commission Clerk, Florida Public Service Commission, 2540 Shumard Oak Boulevard, Tallahassee, Florida 32399, and a copy provided to Martin S. Friedman, Esquire, Rose, Sundstrom & Bentley, LLP, Sanlando Center, 2180 W. State Road 434, Suite 2118, Longwood, Florida 32779, no later than thirty (30) days after the last date this Notice was mailed or published, whichever is later.

UTILITY NAME

SEMINOLE COUNTY

MANAGER

ALAFAYA UTILITIES, INC. (SU445) 200 WEATHERSFIELD AVENUE ALTAMONTE SPRINGS, FL 32714-4027

AQUA UTILITIES FLORIDA, INC. (WS886) 762 WEST LANCASTER AVENUE BRYN MAWR, PA 19010-3402

CWS COMMUNITIES LP D/B/A PALM VALLEY UTILITIES (WS832) 3700 PALM VALLEY CIRCLE OVIEDO, FL 32765-4904

SANLANDO UTILITIES CORPORATION (WS397) 200 WEATHERSFIELD AVENUE ALTAMONTE SPRINGS, FL 32714-4027

UTILITIES, INC. OF FLORIDA (WS251) 200 WEATHERSFIELD AVENUE ALTAMONTE SPRINGS, FL 32714-4027

UTILITIES, INC. OF LONGWOOD (SU761) 200 WEATHERSFIELD AVENUE ALTAMONTE SPRINGS, FL 32714-4027 PATRICK C. FLYNN (407) 869-1919

KATHY L. PAPE (610) 645-1142

SANDY SEYFFART (407) 365-6651

PATRICK C. FLYNN (407) 869-1919

PATRICK C. FLYNN (407) 869-1919

PATRICK C. FLYNN (407) 869-1919

UTILITY NAME

GOVERNMENTAL AGENCIES

<u>MANAGER</u>

CITY MANAGER, CITY OF CASSELBERRY 95 TRIPLET LAKE DRIVE CASSELBERRY, FL 32707-3399

CLERK, BOARD OF COUNTY COMMISSIONERS, SEMINOLE COUNTY P. O. DRAWER C SANFORD, FL 32772-0659

DEP CENTRAL DISTRICT 3319 MAGUIRE BLVD., SUITE 232 ORLANDO, FL 32803-3767

EAST CENTRAL FLORIDA PLANNING COUNCIL 631 NORTH WYMORE ROAD, SUITE 100 MAITLAND, FL 32751

MAYOR, CITY OF ALTAMONTE SPRINGS 225 NEWBURYPORT AVENUE ALTAMONTE SPRINGS, FL 32701-3642

MAYOR, CITY OF LAKE MARY P. O. BOX 958445 LAKE MARY, FL 32795-8445

MAYOR, CITY OF LONGWOOD 175 WEST WARREN AVENUE LONGWOOD, FL 32750-4107

MAYOR, CITY OF OVIEDO 400 ALEXANDRIA BLVD. OVIEDO, FL 32765-6770

MAYOR, CITY OF SANFORD P. O. BOX 1788 SANFORD, FL 32772-1788

MAYOR, CITY OF WINTER SPRINGS 1126 EAST S. R. 434 WINTER SPRINGS, FL 32708-2715

ST.JOHNS RIVER WTR MANAGEMENT DISTRICT P.O. BOX 1429 PALATKA, FL 32178-1429

UTILITY NAME

.

,

STATE OFFICIALS

MANAGER

STATE OF FLORIDA PUBLIC COUNSEL C/O THE HOUSE OF REPRESENTATIVES THE CAPITOL TALLAHASSEE, FL 32399-1300

OFFICE OF COMMISSION CLERK FLORIDA PUBLIC SERVICE COMMISSION 2540 SHUMARD OAK BOULEVARD TALLAHASSEE, FL 32399-0850

UTILITY NAME

e

ORANGE COUNTY

MANAGER

AQUA UTILITIES FLORIDA, INC. (WU882) 762 WEST LANCASTER AVENUE BRYN MAWR, PA 19010-3402

EAST CENTRAL FLORIDA SERVICES, INC. (WU643) 4550 DEER PARK ROAD ST. CLOUD, FL 34773

OAK SPRINGS, LLC (WU875) 1886 CANOVA STREET S. PALM BAY, FL 32909-2931

UTILITIES, INC. OF FLORIDA (WU413) 200 WEATHERSFIELD AVENUE ALTAMONTE SPRINGS, FL 32714-4027

WEDGEFIELD UTILITIES, INC. (WS759) 200 WEATHERSFIELD AVENUE ALTAMONTE SPRINGS, FL 32714-4027 KATHY L. PAPE (610) 645-1142

JAMES B. PAYNE (407) 957-6651

MICHAEL CAMPBELL (321) 837-0565

PATRICK C. FLYNN (407) 869-1919

PATRICK C. FLYNN (407) 869-1919

UTILITY NAME

GOVERNMENTAL AGENCIES

<u>MANAGER</u>

CLERK, BOARD OF COUNTY COMMISSIONERS, ORANGE COUNTY P. O. BOX 38 ORLANDO, FL 32802-0038

DEP CENTRAL DISTRICT 3319 MAGUIRE BLVD., SUITE 232 ORLANDO, FL 32803-3767

EAST CENTRAL FLORIDA PLANNING COUNCIL 631 NORTH WYMORE ROAD, SUITE 100 MAITLAND, FL 32751

MAYOR, CITY OF APOPKA P. O. DRAWER 1229 APOPKA, FL 32704-1229

MAYOR, CITY OF BAY LAKE P. O. BOX 22066 BAY LAKE, FL 32830-2066

MAYOR, CITY OF BELLE ISLE 1600 NELA AVENUE BELLE ISLE, FL 32809-6199

MAYOR, CITY OF EDGEWOOD 405 LA RUE AVENUE EDGEWOOD, FL 32809-3406

MAYOR, CITY OF LAKE BUENA VISTA P. O. BOX 22035 LAKE BUENA VISTA, FL 32830-2035

MAYOR, CITY OF MAITLAND 1776 INDEPENDENCE LANE MAITLAND, FL 32751-5639

MAYOR, CITY OF OCOEE 150 NORTH LAKESHORE DRIVE OCOEE, FL 34761-2258

MAYOR, CITY OF ORLANDO 400 SOUTH ORANGE AVENUE ORLANDO, FL 32801-3302

UTILITY NAME

.

GOVERNMENTAL AGENCIES

MANAGER

MAYOR, CITY OF WINTER GARDEN 251 WEST PLANT STREET WINTER GARDEN, FL 34787-3099

MAYOR, CITY OF WINTER PARK 401 SOUTH PARK AVENUE WINTER PARK, FL 32789-4319

MAYOR, TOWN OF EATONVILLE P. O. BOX 2163 EATONVILLE, FL 32751-1999

MAYOR, TOWN OF OAKLAND P. O. BOX 98 OAKLAND, FL 34760-0098

MAYOR, TOWN OF WINDERMERE P. O. DRAWER 669 WINDERMERE, FL 34786-0669

SO. FLORIDA WATER MANAGEMENT DISTRICT P.O. BOX 24680 WEST PALM BEACH, FL 33416-4680

ST.JOHNS RIVER WTR MANAGEMENT DISTRICT P.O. BOX 1429 PALATKA, FL 32178-1429

UTILITY NAME

٠

.

STATE OFFICIALS

<u>MANAGER</u>

STATE OF FLORIDA PUBLIC COUNSEL C/O THE HOUSE OF REPRESENTATIVES THE CAPITOL TALLAHASSEE, FL 32399-1300

OFFICE OF COMMISSION CLERK FLORIDA PUBLIC SERVICE COMMISSION 2540 SHUMARD OAK BOULEVARD TALLAHASSEE, FL 32399-0850

EXHIBIT "I"

(AFFIDAVIT OF NOTICE TO PROPERTY OWNERS)

AFFIDAVIT OF MAILING

STATE OF FLORIDA

COUNTY OF SEMINOLE

Before me, the undersigned authority, authorized to administer oaths and take acknowledgments, personally appeared $\underline{Warda Copley}$, who, after being duly sworn on oath, did depose on oath and say that she is the $\underline{Marda Copley}$, for Utilities, Inc. of Florida, and that on May \underline{Marda} , 2007, she did send by regular U.S. mail, a copy of the notice attached hereto to each of the property owners in the proposed territory.

FURTHER AFFIANT SAYETH NAUGHT.

Print Name ANA M AGAPON NOTARY PUBLIC My Commission Expires:

ANN M. RAPONI HOTARY PUBLIC-STATE OF FLORIDA COMMISSION # DD450231 EXPIRES 7/12/2009 SONDED THRU 1-888-NOTARY1

NOTICE OF APPLICATION TO AMEND WATER CERTIFICATE

Pursuant to Section 367.045, Florida Statutes, and Rule 25-30.030, Florida Administrative Code, notice is hereby given on May 25, 2007, by Utilities, Inc. of Florida, 200 Weathersfield Avenue, Altamonte Springs, Florida 32714, of its application for amendment to Water Certificate No. 278-W and Wastewater Certificate No. 225-S for the following described territory in Seminole County, Florida:

WATER

RAVENNA PARK/LINCOLN HEIGHTS

Township 19 South, Range 30 East

Section 34

From a Point of Beginning located at the Southeast corner of the Northwest $\frac{1}{4}$ of Section 34 run South 0°38'47" East a distance of 990.7 feet; thence run South 89°44'25" West a distance of 627.8 feet; thence run South 0°1'29" West a distance of 219.2 feet; thence run due West 292 feet; thence run due South 108.7 feet; thence run South 89°55'18" West a distance of 397.3 feet; thence run North 0°5'41" West a distance of 989.7 feet; thence run South 89°56'16" East a distance of 689.1 feet; thence run North 0°25'24" East a distance of 333 feet; thence run thence run due East a distance of 616.1 feet to the Point of Beginning.

Commence from the Southeast corner of the Northwest $\frac{1}{4}$ of Section 34 and run due North 590.2 feet and due East 633.0 feet to the Point of Beginning; thence run South 71°40'3" East a distance of 206 feet; thence run South 18°22'30" East a distance of 395.1 feet; thence run due West a distance of 297.8 feet; thence run North 0°36'17" East a distance of 118.3 feet; thence run South 89°48'26" West a distance of 88.9 feet; thence run North 0°23'36" West a distance of 181.5 feet; thence run North 89°8'35" East a distance of 67.8 feet; thence run North 0°31'22" West a distance of 139.2 feet to the Point of Beginning.

JANSEN

Township 21 South, Range 29 East

Section 19

Parcel 1

Commence from the Southwest corner of the Northeast ¼ of Section 19 and run 1,311 feet due East and 442.1 feet due South to the Point of Beginning; thence run North 64°4'26" East a distance of 387.1 feet; thence run South 41°35'25" East a distance of 160.6 feet to a point located on the shoreline of Little Bear Lake; thence run Southwesterly along the meandering shoreline of said lake to a point located 1,381.2 feet due South and 1,985.5 feet due East of the Southwest corner of the Northeast ¼ of Section 19; thence run South 0°10'1" East a distance of 125.6 feet; thence run North 87°53'22" West a distance of 824.3 feet; thence run

North 2°32'3" West a distance of 148.1 feet; thence run North 88°54'22" East a distance of 149.3 feet; thence run North 0°8'20" East a distance of 883.6 feet to the Point of Beginning.

Parcel 2

Commence from the Southwest corner of the Northeast ¼ of Section 19 and run 1,310.6 feet due South and 30.4 feet due East to the Point of Beginning; thence run North 89°41'26" East a distance of 637.1 feet; thence run North 0°32'49" West a distance of 318.5 feet; thence run North 89°9'39" West a distance of 625.2 feet; thence run South 1°44'27" West a distance of 324.4 feet to the Point of Beginning.

Parcel 3

Commence from the Southwest corner of the Northeast $\frac{1}{4}$ of Section 19 and run 1,331.8 feet due South and 23.3 feet due East to the Point of Beginning; thence run South 0°11'18" West a distance of 609.6 feet; thence run North 89°42'18" West a distance of 1,233.8 feet; thence run North 0°12'53" East a distance of 227.2 feet; thence run North 89°40'9" East a distance of 962.9 feet; thence run North 0°12'20" East a distance of 372.5 feet; thence run South 89°34'25" East a distance of 270.7 feet to the Point of Beginning.

Parcel 4

Commence from the Southwest corner of the Northeast ¼ of Section 19 and run 1,257 feet due West and 1,299.2 feet due South to the Point of Beginning; thence run South 89°53'1" East a distance of 384.9 feet; thence run North 1°15'40" East a distance of 202 feet; thence run North 89°58'48" West a distance of 384.2 feet; thence run South 1°13'29" West a distance of 201.4 feet to the Point of Beginning.

Parcel 5

Commence from the Southwest corner of the Northwest ¼ of Section 19 and run due North 1,482.9 feet to the Point of Beginning; thence continue due North a distance of 660.8 feet; thence run North 89°15'27" East a distance of 492.1 feet; thence run North 81°52'20" East a distance of 178.8 feet to a point located on the shoreline of Bear Lake; thence run Southeasterly along the meandering shoreline of said lake a distance of 527 feet to a point on Bear Lake Canal; thence run Southwesterly along said canal a distance of 820.3 feet to the Point of Beginning.

PARK RIDGE

Township 20 South, Range 30 East

Section 14

Commence from the Northwest corner of Section 14 and run due East 1,024.3 feet and due South 198.2 feet to the Point of Beginning; thence run North 50°41'48" East a distance of 117.4 feet; thence run South 45°38'28" East a distance of 63.2 feet; thence run South 32°33'28" East a distance of 93.5 feet; thence run South 18°2'19" East a distance of 70.4 feet to a point located on the shoreline of Lake Minnie; thence run North 38°57'21" West a distance of 222.2 feet to the Point of Beginning.

WASTEWATER

RAVENNA PARK/LINCOLN HEIGHTS

Township 19 South, Range 30 East

Section 34

From a Point of Beginning located at the Southeast corner of the Northwest $\frac{1}{4}$ of Section 34 run South 0°38'47" East a distance of 990.7 feet; thence run South 89°44'25" West a distance of 627.8 feet; thence run South 0°1'29" West a distance of 219.2 feet; thence run due West 292 feet; thence run due South 108.7 feet; thence run South 89°55'18" West a distance of 397.3 feet; thence run North 0°5'41" West a distance of 989.7 feet; thence run South 89°56'16" East a distance of 689.1 feet; thence run North 0°25'24" East a distance of 333 feet; thence run due East a distance of 616.1 feet to the Point of Beginning.

Commence from the Southeast corner of the Northwest $\frac{1}{4}$ of Section 34 and run due North 590.2 feet and due East 633.0 feet to the Point of Beginning; thence run South 71°40'3" East a distance of 206 feet; thence run South 18°22'30" East a distance of 395.1 feet; thence run due West a distance of 297.8 feet; thence run North 0°36'17" East a distance of 118.3 feet; thence run South 89°48'26" West a distance of 88.9 feet; thence run North 0°23'36" West a distance of 181.5 feet; thence run North 89°8'35" East a distance of 67.8 feet; thence run North 0°31'22" West a distance of 139.2 feet to the Point of Beginning.

Objections must be in writing and filed with the Office of Commission Clerk, Florida Public Service Commission, 2540 Shumard Oak Boulevard, Tallahassee, Florida 32399, and a copy provided to Martin S. Friedman, Esquire, Rose, Sundstrom & Bentley, LLP, Sanlando Center, 2180 W. State Road 434, Suite 2118, Longwood, Florida 32779, no later than thirty (30) days after the last date this Notice was mailed or published, whichever is later.

EXHIBIT "J"

(AFFIDAVIT OF PUBLICATION)

TO BE LATE-FILED