LAW OFFICES

ROSE, SUNDSTROM & BENTLEY, LLP

ORIGINAL

2548 Blairstone Pines Drive Tallahassee, Florida 32301

FREDERICK L. ASCHAUER, JR.
CHRIS H. BENTLEY, P.A.
ROBERT C. BRANNAN
DAVID F. CHESTER
F. MARSHALL DETERDING
JOHN R. JENKINS, P.A.
STEVEN T. MINDLIN, P.A.
CHASITY H. O'STEEN
DAREN L. SHIPPY
WILLIAM E. SUNDSTROM, P.A.
DIANE D. TREMOR, P.A.
JOHN L. WHARTON

Wayne L. Schiefelbein, Of Counsel Robert M. C. Rose (1924-2006)

> Ann Cole, Commission Clerk Office of Commission Clerk Florida Public Service Commission 2540 Shumard Oak Boulevard Tallahassee, FL 32399

(850) 877-6555 Fax (850) 656-4029 www.rsbattorneys.com

REPLY TO CENTRAL FLORIDA OFFICE

June 21, 2007

CENTRAL FLORIDA OFFICE
SANLANDO CENTER
2180 W. STATE ROAD 434, SUITE 2118
LONGWOOD, FLORIDA 32779
(407) 830-6331
FAX (407) 830-8522

MARTIN S. FRIEDMAN, P.A. VALERIE L. LORD BRIAN J. STREET

VIA HAND DELIVERY

Check received with filling and forwarded to Fiscal for deposit. Fiscal to forward deposit information to Records.

penson who forwarded **check**

CONFINISSION CLERK

CEVED-FRSC

RE: Docket No. 070325-WU; Application of Utilities, Inc. of Florida for Amendment to Certificate No. 278-W to Extend Water Service in Seminole County, Florida (Crystal Lake, Oakland Shores and Philips Systems)

Our File No. 30057.143

CMP	Dea r Ms. Cole:
COM	
CTR ECR GCL	Enclosed for filing in the above-referenced docket are the an original and twelve (12) copies of Utilities, Inc. of Florida's Application for Amendment to Certificate No. 278-W to Extend Water Service in Seminole County, Florida along with this firm's check in the amount of \$100.00 which represents the appropriate filing fee.
OPC .	Should you have any questions regarding this filing, please do not hesitate to contact me.
RCA .	
SCR	Very truly yours,
SGA	Lluxan Gandr
SEC	MARTIN S. FRIEDMAN

MSF/mp Enclosures

OTH NONNYE

cc: Mr. Richard Redemann, Division of Economic Regulation (w/enc -via hand delivery)

For the Firm

Steven M. Lubertozzi, Chief Regulatory Officer (w/enclosure) John Hoy, Regional Vice President for Operations (w/o enclosure)

Patrick C. Flynn, Regional Director (w/enclosure)

M:\1 ALTAMONTE\UTILITIES INC\UIF\(.143) 2007 Territory Extension\CRYSTAL LK, OAKLAND & PHILIPS (SEMINOLE CO)\PSC Clerk 02 (Filing App Crystal Lk, Oakland, Philips - Seminole).wpd

05041 JUN 25 6

ORIGINAL

BEFORE THE FLORIDA PUBLIC SERVICE COMMISSION

IN RE: Application of UTILITIES, INC. OF FLORIDA for amendment to Water Certificate No. 278-W in Seminole County, Florida (Crystal Lake, Oakland Shores & Philips Systems)

Docket No. 070325-WU

APPLICATION FOR AMENDMENT TO CERTIFICATE OF AUTHORIZATION

UTILITIES INC. OF FLORIDA ("Applicant"), by and through its undersigned attorneys, and pursuant to Section 367.045(2), Florida Statutes, and Rule 25-30.036, Florida Administrative Code, files this Application for Amendment of Certificate No. 278-W to extend its water service area to include the land more fully described in Exhibit "A" ("Extension Area"), in Seminole County, and in support thereof states:

GENERAL INFORMATION

1. The exact name of the Applicant and the address of its principal business offices are:

Utilities, Inc. of Florida 200 Weathersfield Avenue Altamonte Springs, Florida 32714

and

c/o Utilities, Inc. 2335 Sanders Road Northbrook, IL 60062

2. The names and address of the persons authorized to receive notices and

DOCUMENT NUMBER - DATE

05041 JUN 25 5

FPSC-COMMISSION CLERK

communications in respect to this application are:

Martin S. Friedman, Esquire
Rose, Sundstrom & Bentley, LLP
2180 W. State Road 434, Suite 2118
Longwood, FL 32779
(407)830-6331
(407)830-8522 fax
mfriedman@rsbattorneys.com

- 3. The Applicant is making this Application because the Applicant has been requested to provide, and is currently providing, water service to the Extension Area. The Extension Area is adjacent to the Applicant's existing certificated water service area.
- 4. The approval of this Application is in the public interest because there (a) is a need for water service to the Extension Area; (b) the Applicant has been providing water service to the Extension Area; (c) it is in the public interest for the Applicant, as the utility whose certificated water service area adjoins the Extension Area, to continue to provide such service; and (d) the approval of the Application to amend the Applicant's water certificate to include the Extension Area within its certificated water service area will not interrupt, curtail or otherwise affect the provision of water service to existing customers.
- 5. The statement required by Rule 25-30.036(2), Florida Administrative Code, is attached hereto.

INFORMATION REQUIRED BY RULE 25-30.036(3), FLORIDA ADMINISTRATIVE CODE

- (a) The Applicant's complete name and address is as shown above.
- (b) The Applicant is an established water and wastewater utility which has been providing service for many years. It has both the financial and technical

ability to render reasonably sufficient, adequate and efficient service. A copy of the financial sections of the Applicant's most recent Annual Report filed with the Commission is attached hereto as Exhibit "B". With respect to the Applicant's technical ability, attached as Exhibit "C" is a schedule listing the operators and their license numbers. There are no outstanding Consent Orders or Notices of Violation from DEP.

- (c) To the best of Applicant's knowledge, the provision by the Applicant of water service to the Extension Area is consistent with the water and wastewater sections of the Seminole County Comprehensive Plan at the time this Application is filed, as approved by the Department of Community Affairs.
- (d) Documentary evidence of the Applicant's ownership of the land on which its plant is constructed is attached hereto as Exhibit "D".
- (e) A description of the Extension Area is attached as Exhibit "A".
- (f) A copy of the detailed system map showing the proposed lines, treatment facilities, and the territory proposed to be served is attached hereto as Exhibit "E".
- (g) N/A
- (h) N/A
- (i) A copy of the official county tax assessment map or other map showing township, range and section, is attached hereto as Exhibit "E".
- (j) The existing lines and treatment facilities currently serving the Applicant's existing certificated water service area have sufficient capacity to serve the

Extension Area. The Applicant has been providing water service to 25 water customers in the Extension Area. The Applicant's current water system serving the existing certificated water service area and the Extension Area has sufficient capacity to serve these customers.

- (k) N/A
- (1) N/A
- (m) The Applicant has been providing water service to 25 water customers in the Extension Area.
- (n) The inclusion of the Extension Area within the Applicant's certificated water service area will not have any impact on the Applicant's rates or service availability charges.
- (o) The original and two copies of the tariff sheets reflecting the Extension Area are attached hereto as Exhibit "F".
- (p) The Applicant has not been able to locate the original certificate and requests a replacement certificate.
- (q) Rates for the Applicant are the subject of an Application to Increase Rates which is currently before this Commission. The Applicant's rates and charges were last established by the Commission in Order No. PSC-03-1440-FOF-WS, dated December 22, 2003.
- (r) Attached hereto as Exhibit "G" is an Affidavit that the Applicant has on file with the PSC a tariff and current annual report.

REQUIRED NOTICES

- 1. Exhibit "H" attached hereto is an affidavit that the notice of actual application was given in accordance with Section 367.045(1)(a), Florida Statutes, and Rule 25-30.030, Florida Administrative Code, by regular mail to the following:
 - (a) the governing body of the municipality, county or counties in which the system or territory to be served is located;
 - (b) the privately owned water and wastewater utility that holds a certificate granted by the Public Service Commission and that is located within the county in which the utility or the territory proposed to be served is located;
 - (c) if any portion of the proposed territory is within one mile of a county boundary, the utility shall notice the privately owned utilities located in the bordering counties and holding a certificate granted by the Commission;
 - (d) the regional planning council;
 - (e) the Office of Public Counsel;
 - (f) the Public Service Commission's Director of Records and Reporting;
 - (g) the appropriate regional office of the Department of Environmental Protection; and
- (h) the appropriate water management district;Copies of the Notice and a list of entities noticed shall accompany the affidavit.
- 2. Exhibit "I" attached hereto is an affidavit that notice of actual application was given in accordance with Rule 25-30.030, Florida Administrative Code, by regular mail or personal delivery to each property owner in the Extension Area.

3. Exhibit "J" attached hereto is an affidavit that the notice of application was published once a week in a newspaper of general circulation in the territory in accordance with Rule 25-30.030, Florida Administrative Code. A copy of the proof of publication will accompany the affidavit.

FILING FEE

The number of ERCs in the Extension Area is 25 ERCs. Pursuant to Rule 25-30.020, Florida Administrative Code, the appropriate filing fee is \$100.00. A check for the amount of the filing fee is included with this Application.

Respectfully submitted on this 25TH day of June, 2007, by:

ROSE, SUNDSTROM & BENTLEY, LLP 2180 W. State Road 434, Suite 2118 Longwood, Florida 32779

Telephone: (407) 830-6331 Facsimile: (407) 830-8522

MARTIN S. FRIEDMAN

For the Firm

STATEMENT REQUIRED UNDER RULE 25-30.036, FLORIDA ADMINISTRATIVE CODE

STATE OF FLORIDA

COUNTY OF SEMINOLE

BEFORE ME, the undersigned authority, authorized to administer oaths and take acknowledgments, personally appeared PMRICK C. FOUND, who, after being duly sworn on oath, did depose on oath and say that he is the REGIONAL DIRECTOR for Utilities, Inc. of Florida (Utility), and that he is authorized to make the following statements on behalf of the Utility:

- 1. The proposed new territory includes a maximum of 25 equivalent residential connections;
- 2. Upon investigation, and to the best of his knowledge, there is no other utility in the area of the proposed new territory that is willing and capable of providing reasonably adequate service to the proposed new territory and the persons or businesses requesting water and/or wastewater service have demonstrated to the Utility that service is necessary because service is otherwise not available.

FURTHER AFFIANT SAYETH NAUGHT.

PATRICK C. FLYNN, REGIONAL DIRECTOR (Print Name and Title)

Sworn to and subscribed before me this 18 day of MAM, 2007, by who is personally known to me.

Print Name Wanda L' Cupley

NOTARY PUBLIC

My Commission Expires: ///27/2010

WANDA L. COPLEY

NOTARY PUBLIC - STATE OF FLORIDA

COMMISSION # DD617705

EXPIRES 11/27/2010

BONDED THRU 1-888-NOTARY1

EXHIBIT "A"

EXTENSION AREA

TO BE <u>ADDED</u> TO <u>WATER</u> CERTIFICATE:

Crystal Lake

Township 20 South, Range 30 East

Section 3

Commence from the Northwest corner of Section 3 and run due East 845.4 feet and due South 335.1 feet to the Point of Beginning; thence run North 89°46'12" East a distance of 233.2 feet; thence run North 0°4'11" East a distance of 164.8 feet; thence run South 89°31'42" West a distance of 232 feet; thence run South 0°30'27" West a distance of 164.2 feet to the Point of Beginning.

Commence from the Northwest corner of Section 3 and run due South 1,369.9 feet and due East 723.7 feet to the Point of Beginning; thence run North 61°24'44" East a distance of 112.6 feet; thence run North 46°6'15" East a distance of 73.4 feet; thence run North 34°35'16" East a distance of 43.6 feet; thence run North 17°4'52" East a distance of 130.6 feet; thence run North 42°29'6" East a distance of 371.1 feet; thence run South 46°3'28" East a distance of 191.6 feet to a point located on the shoreline of De Forest Lake; thence run Southwesterly along the meandering shoreline of said lake to a point located 1,517 feet due South and 800.9 feet dues East of the Northwest corner of Section 3; thence run North 27°41'4" West a distance of 166.3 feet to the Point of Beginning.

Oakland Shores

Township 21 South, Range 29 East

Section 24

Parcel 1

Commence from the Southwest corner of the Southeast $\frac{1}{4}$ of the Southeast $\frac{1}{4}$ of Section 24 and run North 1°36′44″ West a distance of 181.6 feet to the Point of Beginning; thence run North 89°24′59″ East a distance of 287.6 feet; thence run South 0°4′52″ East a distance of 90.6 feet; thence run North 89°38′33″ West a distance of 274 feet; thence run North 9°4′5″ West a distance of 87.1 feet to the Point of Beginning.

Parcel 2

Commence from the Southwest corner of the Southeast ¼ of the Southeast ¼ of Section 24 and run North 3°8'17" West a distance of 615.8 feet to the Point of Beginning; thence run South 89°47'27" East a distance of 343.5 feet; thence run due North a distance of 160.2 feet; thence run South 89°45'8" West a distance of 349.1 feet; thence run South 2°2'3" East a distance of 157.5 feet to the Point of Beginning.

Phillips

Township 20 South, Range 30 East

Sections 3 & 4

From a Point of Beginning located at the Southeast corner of the Northeast ¼ of Section 4 run North 9°0'48" East a distance of 204.9 feet to a point located on the shoreline of Amory Lake; thence run Northeasterly along the meandering shoreline of said lake to a point located 429.5 feet due North and 449.8 feet due East of the Southwest corner of the Northwest ¼ of Section 3; thence run South 26°39'12" East a distance of 154.2 feet; thence run South 13°46'21" East a distance of 302.8 feet; thence run South 45°9'5" West a distance of 330.2 feet to a point located on the shoreline of East Crystal Lake; thence run Southwesterly along the meandering shoreline of said lake to a point located South 1°43'23" West a distance of 770.7 feet from the Southeast corner of the Northeast ¼ of Section 4; thence continue along the shoreline of East Crystal Lake North 35°56'35" West a distance of 271.2 feet; thence run North 14°34'21" West a distance of 56.6 feet; thence run North 11°46'51" East a distance of 59.7 feet; thence run North 27°3'12" East a distance of 368.6 feet; thence run North 8°8'11" East a distance of 117.2 feet to the Point of Beginning.

Commence from the Southeast corner of the Northwest ¼ of the Southeast ¼ of Section 4 run due East 28.7 feet to the Point of Beginning; thence run due South 623.8 feet; thence run South 89°21'9" East a distance of 164.6 feet; thence run South 0°12'59" West a distance of 517.5 feet; thence run South 89°26'38" West a distance of 212.6 feet; thence run due North a distance of 983.3 feet; thence run North 89°2'46" West a distance of 117.9 feet; thence run North 7°49'0" West a distance of 115.7 feet; thence run North 88°18'12" East a distance of 189.1 feet to the Point of Beginning.

EXHIBIT "B"

(FINANCIAL INFORMATION)

FINANCIAL SECTION

UTILITY NAME: <u>UTILITIES, INC. OF FLORIDA</u>

COMPARATIVE BALANCE SHEET ASSETS AND OTHER DEBITS

ACCT.	т	CURRENT				
NO.	ACCOUNT NAME	REF. PAGE	PREVIOUS YEAR			YEAR
(a)	(b)	(c)		(d)		(e)
\ <u>\\\\\\\\\\\\\\\\\\\\\\\\\\\\\\\\\\\\</u>	UTILITY PLANT	(0)	├──	(4)	╁─	(0)
101-106	Utility Plant	F-7	\$	13,106,163	s	12,924,839
108-110	Less: Accumulated Depreciation and Amortization	F-8	 	4,441,198	"-	3,473,595
100-110	Less. Recallidated Depreciation and Amortization	1-0	┢	7,771,170	╁	3,473,373
	Net Plant		\$_	8,664,965	\$_	9,451,244
114-115	Utility Plant Acquisition adjustment (Net)	F-7		431,505		431,505
116 *	Other Utility Plant Adjustments				L	
	Total Net Utility Plant		\$_	9,096,470	\$_	9,882,749
	OTHER PROPERTY AND INVESTMENTS	1			Т	
121	Nonutility Property	F-9	\$		\$	
122	Less: Accumulated Depreciation and Amortization		1_			
	Net Nonutility Property		\$		\$	
123	Investment In Associated Companies	F-10	Ι_		I _	
124	Utility Investments	F-10] _		1_	
125	Other Investments	F-10	_		_	
126-127	Special Funds	F-10	<u> </u>		_	
	Total Other Property & Investments		\$_		\$_	
	CURRENT AND ACCRUED ASSETS					
131	Cash		\$_	2,256,339	\$_	296,690
132	Special Deposits	F-9] _	3,490		3,600
133	Other Special Deposits	F-9	┨_		١_	
134	Working Funds		┨_		_	
135	Temporary Cash Investments		_		l _	
141-144	Accounts and Notes Receivable, Less Accumulated		Ì		ì	
	Provision for Uncollectible Accounts	F-11	↓ _	365,379	_	380,722
145	Accounts Receivable from Associated Companies	F-12	! -		-	·
146	Notes Receivable from Associated Companies	F-12	- 1		1 -	
151-153	Material and Supplies		- 1		1 -	
161	Stores Expense		- 1	2 222	1 -	
162	Prepayments		1 -	8,922	-	3,513
171	Accrued Interest and Dividends Receivable	ļ	4 -		-	
172 *	Rents Receivable		-		-	
173 *	Accrued Utility Revenues	E 10	- 1	2 (22	-	2 (22
174	Misc. Current and Accrued Assets	F-12	 	3,623	+	3,623
	Total Current and Accrued Assets		\$_	2,637,753	\$_	688,148

^{*} Not Applicable for Class B Utilities

COMPARATIVE BALANCE SHEET ASSETS AND OTHER DEBITS

ACCT.		REF.	PREVIOUS	CURRENT
NO.	ACCOUNT NAME	PAGE	YEAR	YEAR
(a)	(b)	(c)	(d)	(e)
	DEFERRED DEBITS			
181	Unamortized Debt Discount & Expense	F-13	\$	\$
182	Extraordinary Property Losses	F-13		
183	Preliminary Survey & Investigation Charges			
184	Clearing Accounts			
185 *	Temporary Facilities			
186	Misc. Deferred Debits	F-14	521,532	393,335
187 *	Research & Development Expenditures			
190	Accumulated Deferred Income Taxes		13,388	28,128
		<u> </u>		
	Total Deferred Debits		\$ 534,920	\$ 421,463
	TOTAL ASSETS AND OTHER DEBITS		\$12,269,143	\$10,992,360

^{*} Not Applicable for Class B Utilities

NOTES TO THE BALANCE SHEET

The space below is provided for important notes regarding the balance sheet.

UTILITY NAME: <u>UTILITIES, INC. OF FLORIDA</u>

COMPARATIVE BALANCE SHEET EQUITY CAPITAL AND LIABILITIES

ACCT.	EQUITY CAPITAL AND L	REF.		PREVIOUS	7	CURRENT
NO.	ACCOUNT NAME	PAGE		YEAR		YEAR
(a)	(b)	(c)		(d)		(e)
	EQUITY CAPITAL					
201	Common Stock Issued	F-15	\$	200,000	\$	200,000
204	Preferred Stock Issued	F-15	_		l –	
202,205 *	Capital Stock Subscribed		_]	
203,206 *	Capital Stock Liability for Conversion		-		_	
207 *	Premium on Capital Stock		-		-	
209 *	Reduction in Par or Stated Value of Capital Stock				1 -	
210 *	Gain on Resale or Cancellation of Reacquired				-	
1	Capital Stock					
211	Other Paid - In Capital			5,434,763	-	6,322,411
212	Discount On Capital Stock		-		-	
213	Capital Stock Expense	1			-	
214-215	Retained Earnings	F-16		972,437	-	1,159,315
216	Reacquired Capital Stock		l] _	
218	Proprietary Capital					
[[(Proprietorship and Partnership Only)	ļ			1	
	Total Equity Capital LONG TERM DEBT	I	\$_	6,607,200	\$_	7,681,726
221	Bonds	F-15			Į.	
222 *	Reacquired Bonds		1 -		-	
223	Advances from Associated Companies	F-17	1 -		-	•
224	Other Long Term Debt	F-17	1 -		-	
	Total Long Term Debt		\$_		\$_	-
	CURRENT AND ACCRUED LIABILITIES					
231	Accounts Payable	<u> </u>	l _	157,639]	204,147
232	Notes Payable	F-18	_		_	
233	Accounts Payable to Associated Companies	F-18	<u>ا</u> ا	2,971,819	l _	748,953
234	Notes Payable to Associated Companies	F-18	l _		l _	
235	Customer Deposits		_	83,740	_	84,690
236	Accrued Taxes	W/S-3	<u>ا</u> ا	65,741	1 _	67,088
237	Accrued Interest	F-19	_	(3,948)		(3,929)
238	Accrued Dividends] _]_	
239	Matured Long Term Debt	<u></u>	l _		_	
240	Matured Interest	L	l _		_	
241	Miscellaneous Current & Accrued Liabilities	F-20	-		-	
	Total Current & Accrued Liabilities	*	\$_	3,274,991	\$_	1,100,949

^{*} Not Applicable for Class B Utilities

UTILITY NAME: <u>UTILITIES, INC. OF FLORIDA</u>

COMPARATIVE BALANCE SHEET EQUITY CAPITAL AND LIABILITIES

ACCT.		REF.	PREVIOUS	CURRENT
NO.	ACCOUNT NAME	PAGE	YEAR	YEAR
(a)	(b)	(c)	(d)	(e)
	DEFERRED CREDITS			
251	Unamortized Premium On Debt	F-13	\$	\$
252	Advances For Construction	F-20	97,052	(2,948)
253	Other Deferred Credits	F-21	i	
255	Accumulated Deferred Investment Tax Credits		107,595	105,239
	Total Deferred Credits		\$ 204,647	\$ 102,291
	OPERATING RESERVES			
261	Property Insurance Reserve		\$	\$
262	Injuries & Damages Reserve	I		
263	Pensions and Benefits Reserve			
265	Miscellaneous Operating Reserves			
	Total Operating Reserves		\$	\$
	CONTRIBUTIONS IN AID OF CONSTRUCTION			
271	Contributions in Aid of Construction	F-22	\$ 2,654,396	\$ 2,914,403
272	Accumulated Amortization of Contributions			
	in Aid of Construction	F-22	1,529,826	1,871,702
	Total Net C.I.A.C.		\$ 1,124,570	\$1,042,701
281	ACCUMULATED DEFERRED INCOME TAXES Accumulated Deferred Income Taxes - Accelerated Depreciation		\$ 883,368	\$ 895,632
282	Accumulated Deferred Income Taxes - Liberalized Depreciation			
283	Accumulated Deferred Income Taxes - Other		174,367	169,061
	Total Accumulated Deferred Income Tax		\$1,057,735_	\$1,064,693
TOTAL E	QUITY CAPITAL AND LIABILITIES		\$ 12,269,143	\$10,992,360

UTILITY NAME: <u>UTILITIES</u>, INC. OF FLORIDA

COMPARATIVE OPERATING STATEMENT

ACCT. NO. (a)	ACCOUNT NAME (b)	REF. PAGE (c)]	PREVIOUS YEAR (d)		CURRENT YEAR * (e)
100	UTILITY OPERATING INCOME					
400	Operating Revenues Less: Guaranteed Revenue and AFPI		^{\$} _	2,628,906	\$_	2,616,458
469, 530	Less: Guaranteed Revenue and AFPI	F-3(b)	_		-	
	Net Operating Revenues		\$_	2,628,906	\$_	2,616,458
401	Operating Expenses	F-3(b)	\$	1,815,148	\$	1,899,629
403	Depreciation Expense:	F-3(b)	\$_	406,017	\$_	436,894
	Less: Amortization of CIAC	F-22		(77,881)	<u> </u>	(82,664)
Net Depreciation Expense			\$_	328,136	\$ _	354,230
406	Amortization of Utility Plant Acquisition Adjustment	F-3(b)				
407	Amortization Expense (Other than CIAC)	F-3(b)	_	-	-	-
408	Taxes Other Than Income	W/S-3	-	236,370	-	218,188
409	Current Income Taxes	W/S-3	-	(175,168)	-	(91,993)
410.10	Deferred Federal Income Taxes	W/S-3	-	154,552	-	(32,005)
410.11	Deferred State Income Taxes	W/S-3	_	(3,905)	i –	(5,534)
411.10	Provision for Deferred Income Taxes - Credit	W/S-3	_		-	-
412.10	Investment Tax Credits Deferred to Future Periods	W/S-3	_		_	-
412.11	Investment Tax Credits Restored to Operating Income	W/S-3		(2,355)		(2,356)
	Utility Operating Expenses		\$_	2,352,778	\$_	2,340,160
Net Utility Operating Income			\$_	276,128	\$	276,298
469, 530	Add Back: Guaranteed Revenue and AFPI	F-3(b)				
413	Income From Utility Plant Leased to Others				-	
414	Gains (losses) From Disposition of Utility Property				1 -	
420	Allowance for Funds Used During Construction		L	23,645	L	28,534
Total Utility Operating Income [Enter here and on Page F-3(c)]				299,773	\$_	304,832

^{*} For each account, Column e should agree with Cloumr f, g and h on F-3(b)

COMPARATIVE OPERATING STATEMENT (Cont'd)

WATER SCHEDULE W-3 * (f)	WASTEWATER SCHEDULE S-3 * (g)	OTHER THAN REPORTING SYSTEMS (h)
\$1,596,633	\$1,019,825_	\$
\$1,596,633_	\$1,019,825	\$
\$ 1,047,311	\$ 852,318	\$ -
336,764 (50,001)	100,130 (32,663)	<u>.</u>
\$ 286,763	\$ 67,467	\$_ <u>-</u>
136,189 (51,335) (17,860) (3,088)	81,999 (40,658) (14,145) (2,446)	
\$1,396,547_	\$ 943,613	\$
\$200,086	\$76,212_	s
17,366		-
\$ 217,452	\$ 87,380	\$

^{*} Total of Schedules W-3 / S-3 for all rate groups.

UTILITY NAME: <u>UTILITIES, INC. OF FLORIDA</u>

COMPARATIVE OPERATING STATEMENT (Cont'd)

ACCT.		REF.	P	REVIOUS		CURRENT
NO.	ACCOUNT NAME	PAGE		YEAR	1	YEAR
(a)	(b)	(c)		(d)	<u> </u>	(e)
Total Utili	Total Utility Operating Income [from page F-3(a)]			299,773	\$_	304,832
	OTHER INCOME AND DEDUCTIONS					
415	Revenues-Merchandising, Jobbing, and					
	Contract Deductions		\$		\$	
416	Costs & Expenses of Merchandising					
	Jobbing, and Contract Work				l	
419	Interest and Dividend Income			888	1 _	406
421	Nonutility Income		1 _	2,836		(121,253)
426	Miscellaneous Nonutility Expenses		1 —	-	_	-
	Total Other Income and Deductions		\$-	3,724	\$_	(120,847)
	TAXES APPLICABLE TO OTHER INCOME					
408.20	Taxes Other Than Income		\$		\$:
409.20	Income Taxes					
410.20	Provision for Deferred Income Taxes				1 _	
411.20	Provision for Deferred Income Taxes - Credit		1			
412.20	Investment Tax Credits - Net					
412.30	Investment Tax Credits Restored to Operating Income] _			
	Total Taxes Applicable To Other Income	2	\$	-	\$_	-
	INTEREST EXPENSE					
427	Interest Expense	F-19	\$	313,334	\$	363,864
428	Amortization of Debt Discount & Expense	F-13	1		_	
429	Amortization of Premium on Debt	F-13			I^{-}	
	Total Interest Expense		\$	313,334	\$_	363,864
	EXTRAORDINARY ITEMS		†		+-	
433	Extraordinary Income		\$		\$	
434	Extraordinary Deductions		1 —			
409.30	Income Taxes, Extraordinary Items		1		1	
	Total Extraordinary Items		\$	-	\$_	
NET INCOME			\$	(9,837)	\$_	(179,874)

				
Explain Extraordinary Income: NONE				
		, , , ,	 	

EXHIBIT "C"

(OPERATORS)

Allan Finch, Operator (Class "C" Water License) Alexander Lorenzo (Class "C" Water and Class "C" Wastewater Licenses) Terry Sillitoe, PT Operator (Class "A" Water and Class "A" Wastewater License)

EXHIBIT "D"

(DEED TO WATER TREATMENT PLANT SITE)

This Maryania Deed Shade and secular the 19th day of April

UTILITIES, INC.
a corporation executed index the lame of humans of 2335 Sanders Road, Northbrook, Illinois 60062 , and having its principal place of becommafive called the grantor to UTILITIES, INC. OF PLORIDA

a corporation vecting males the laws of the Sans of Plorida with its premionent postultus address at 200 Weathersfield Avenue, Altamonte Springs, Florida 32701hereinafter called the granter

this expension with an emerge with the abstract "manager" but "scenary and the partner on the contember and the last partner to empress the contember and th

That the granter for and in consideration of the sum of \$10.00 and wher infinithly considerations receipt whereof is hereby acknowledged, by these persons does grant, hargain, sell. alten, remise release control and confirm unto the grantes, all that certain land situate in Seminole County Florida, cu

Parcels One through Nine inclusive and Parcel Thirteen as described in Schedule A, pages 2, 3 and 4 attached hereto, being Schedule A to title commitment No. BA 446678 as prepared by Lawyers Title Insurance Corporation.

Subject to: Easements, restrictions and limitations of record; real and personal property taxes for the years 1974 and 1975; and personal property taxes for the years 1974 and 1975; any zoning or other regulatory requirements of any governmental body or subdivision thereof having jurisdiction; and that certain Mortgage dated December 31, 1975 from Utilities, Inc. to Southern Gulf Utilities, Inc., as recorded in OR Book 1073, page 0936, Public Records of Seminole County, Florida.

Isocher with all the tenements, hereditaments and aspurionances thereto belonging or in any-

To Have and to Hold, the same in far simple forever

And the granter hereby coverants with said grantes that it is lawfully seized of said land in fee simple, that it has pood right and lawful eatherity to sell and convey said land; that it hereby fully warrones the title to said land and will defend the same against the lawful claims of all persons who and that end land is free of all enrupthenness

er;

In Winess Whereof the grantur has caused these presents to he executed in its name, and its proporate real to be hereunte affixed, by its our officers thereunin duly authorized, the day and year first whose written.

iens

UTILITIES, INC.

imped, scaled and delivered in the presence of

STATE OF ILLINOIS COUNTY OF COOK

I BEERERY CERTIFY that on this star, before one, an officer dialy authorized in the State

process special Perry B. Owens and David L. Owens

Product and Secretary

PHALIC

His Instrument prepared by Frederick R. Carson

Addas One First National Plaza, Suite 42:0

Chicago, II. 60603

A Maria

Home Office - Richmond Airginia

SCHEDULE_A_cont'd.

Item 4 - Legal Description:

The following land is located in Seminole County, Florida:

PARCEL ONE: Lot 11, Block B, and the East 50 feet of Lot 9, Block E, of

LITTLE WENTER ESTATES SUBDIVISION NO. 1, according to the Flat thereof,
as recorded in Plat Book 9, Page 52, of the Public Records of Seminole

County, Florida.

PARCEL TWO: Begin at the Northeasterly common of Lot 11, Block H of CAKLAND SHORES SUBDIVISION, FIRST ADDITION, according to the Plat thereof, as recorded in Plat Book 10, Page 59, of the Public Records of Seminols County, Florida; thence run South 52°39'13' West along the Northerly line of said Lot 11, a distance of 197.56 feet; thence run South 36°20'47" East a distance of 50 feet; thence run North 40'47'8" East a distance of 200.42 feet to the Easterly line of said Lot 11; thence run Northwesterly 10 feet to the point of beginning.

PARCEL THREE: The West 14 feet of Lot 1, 1908 ARBOR, FAIRLANE SECTION, according to the plat thereof as recorded in Flat Book 9, Fage 100, of the Public

Records of Seminole County, Florida.

PARCEL FOUR: A Parcel of land im Section 6, Township 20 South, Range 30 East, Seminole County, Florida, more particularly described as follows: Commence at the Northeast corner of Section 4, Township 20 South, Range 30 East, thence run South 2826.78 feet; thence West 473.22 feet; thence South 392 feet to the point of beginning of the Tract hereinafter described: Run South 81.2 feet; thence run West 83.0 feet; thence run North 45° East a distance of 116.11 feet to the point of beginning, said land being, lying and situate in Seminole County, Florida.

PARCEL FIVE: All of Block F of ENVERNA PARK SUBDIVISION SECTION OF LOCA ARBOR, according to the Plat thereof, as recorded in Plat Book 12, Pages 61 and 62, of the Public Records of Seminole County, Florida.

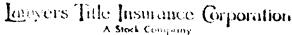
West a distance of 126.93 feet to the Point of Beginning.

AMB From the Boutheast corner of Block "B" in MEATHERSFIELD SUBDIVISION, as recorded in Plat: Book 12, Page 65, in the Public Records of Seminole County, Figrida, run thence North 00°20'40" East along the Eastern line of Block "B" a distance of 410.10 feet for a Point of Beginning; thence North 89°37'07" Mest a distance of 178.78 feet; thence North 00°22'53" East a distance of 254.94 feet to the Southern R/W line of State Road #436 and also being on a curve concave to the North and having a radius of 2042,08 feet; run thence in an Easterly direction along said curve an arc distance

(CONTINUED ON PAGE 3 OF THIS SCHEDULE)

School in A Page 2 No. BA446678

1 109 153



Bone Office - Radingual Airma

SCHEDUIL_A_conta.

Item 4 - Legal Description Continued:

of 11.22 feet to the P.T. of said curve thence continue along said Southern RAW South 89*38'78" East a distance of 367.40 feet to the Mastern line of Block "B"; thence run houth 90"20"40" West along the Eastern line of Block "D" a distance of 255.00 feet to the Point of Beginning; and less the South 40 feet; Plus the following described property: From the St Corner of Block A, WEATHERSTIELD, according to the Plat thereof as recorded in Plat Book 12, Pages 64 and 65, of the Public Records of Seminole County, Florida, run Borth 0°20°40" East along the East line of said Block A. 312.35 feet for a POINT OF BEGINNING, thence continue North 0"20"40" East 166.75 feet; thence run South 86'48'13" West, 109.00 feet, thence run South 03*41'20" East, 161.30 feet; thence man North 89*47'53" East 98.25 feet to the Point of Beginning. PARCEL SEVEN: The North 50 feet of Lot 7, Block C, BEAR LAKE MANOR, according to the Plat thereof as recorded in Plat Book 11, Page 79, of the Public Records of Scainole County, Florida. PARCEL EIGHT: Lot 42, of JANSEN SUBDIVISION, Seminole County, Plorida, according to the Plat thereof as recorded in Plat Book 11, Page 57, of the Public Records of Seminole County, Florida. Lot 47, BEAR LAGE ESTATES, according to the Plat thereof as recorded in Plat Book 12, Page 95, of the Public Records of Seminole County, Florida. PARCEL NIME: Lot 3, Block 1, FAIRLANE ESTATES SECTION 1 REPLAT, according to the Plat thereof as recorded in Plat Book 12, Page 101, of the Public Records of Seminole County, Florida. PARCEL TEN: (See PARCEL THREE of Orange County Commitment #BA445032) PARCEL ELEVEN: (See PARCEL TWO of Orange County Commitment #BA445032)
PARCEL TWELVE: (See PARCEL ONE of Orange County Commitment #BA445032) PARCEL THIRTHER: The North 565 feet of the East 640 feet of the following described parcel, being, lying and situate in Seminole County, Florida: Lots 37, 38, 47, and 48, of Block B, M. H. SHITH'S SECOND SUBBIVISION, according to the Plat thereof. as recorded in Plat Book 1, Page 101, Seminohe County Public Records, and the South 1/2 of Lots 40 and 41, M. M. SMITH'S SUBDIVISION, according to the Plat thereof was recorded in Plat Book 1, at Page 55, of the Public Records of Seminole County, Florida, including road right-of-way lying South of said Lots 40 and 41, and 1/2 of road rightof-way lying East of said Lots 37, 38 and 41. AND The East 75 feet, less the North 565 feet thereof, of the following described parcel, being, lying and situate in Seminole County, Florida: Lots 37, 38, 39 and 40, Block B. M. M. SMITH'S SECOND SUBDIVISION, according to the Plat thereof, as recorded in Plat Book 1, Page 101, of the Public Records of Seminole County, Florida. and the South 1/2 of Lot 41 of N. M. SMITH'S SUBDIVESION, according to the Plat thereof, as recorded in Plat Book 1, Page 55, of the Public Records of Seminole County, Florida, including the road right-of-way lying South of said Lot 41 and 1/2 of the road right-of-way lying East of said Lots 37, 38, 39, 40 and 41, AND The Nest 125 feet of the following described parcel, being, lying and situate in Seminole County, Florida: Block A, FIRST ADDITION TO LOCKHART'S SUBDIVISION, according to the Plat thereof, as recorded in Plat Book 4, Page 26, of the Public Records of Scminole County, Florida; and also Lots 35 and 36, Block B, of H. M. SMITH'S SECOND SUBDIVISION, according to the Plat thereof, as recorded in Plat Book 1, at page 101, of the Public Records of Seminole County, Florida, and also Block 58, less the North 328.6 feet thereof, of M. M. SMITH'S SUBDIVISION, (CONTINUED ON PAGE 4 OF THIS SCHEDULE)

Schedule_A__Fage_3_He. BA446678

Invers Title Insurance Corporation

A Stock Company

Home Office - Richmond Nirginia

SCHEDUIT __ A __ confd.

Item 4 - Legal Description Continued:

according to the Plat thereof as recorded in Plat Book 1, Page 55, of the Public Records of Seminole County, Florids; together with the road right of way lying between said Block A and Lot 35, Block B; the road right of way lying between said Lot 36, Block B and said Block 58; and 1/2 of the road right of way lying said Lot 36, Block B and 5, and also lying West of said Blocks A and 5, and also lying West of said Block 35 and 36, Block B.







040491

Schedule__A__Poge_4__No. BA446678

WAPRANTY DEED

1073 0931

Warranty Deed

This Indenture, Made this 3186 day of

December . A.D. 19 75

Between Southern Culf Utilities, Inc.

, a corporation

existing under the laws of the State of Florida business in the County of Dades

, having in principal place of and State of Florida .

and lawfully authorized to transact business in the State of Florids, party of the few part, and

Utilities, Inc., an Illinois corporation, 2335 Sanders Road

Northbrook, Illinois 60002

of the Country of Cook

and Saw of Illinois

party of the second part Witnesseth:

That the wild party of the first part, for and on consideration of the sum of TER AND 90/100 (\$10.00) and 0vc

to it in hand paid by the said party of the second part, the receipt whereof is hereby acknowledged has granted, barground and sold to the said party of the second part, bard while some a wight, present, the following described and State of Florida, to-wit land situate, Ising and being in the County of Somlandle

Farcels One through Nine inclusive and Parcel Thirteen er described in Schedule A, pages 2, 3 and 4 (thached hereto, being Schedula A to title commitment to. EA 446678 as prepared by Lawyers Title Insurance Corpor tion.

Subject to: Easements, restrictions and limi ations of record; real and personal property takes for the years 1974 and 1975; and, any conling or other regulatory requirements of any governmental body or subdiv sion thereof to ving jurisdiction.



And the and pany of the few pail does health fally manant the tale to and land, and will defend the same agains the langed dame of all persons whomselver

In Witness Phoreol, the and pure of the first gree has roused these presents to be signed in its name by ne proper officers and as conscient scal to be affixed, assettnd by its secreeny, the day and year above written

And In a capage of Imag ser Signed, sealed and delibered in presence of us:

Racen Deldberg

SOUTHERN GULF A TILITIES,

This Instrument prepared by:

Life God Satterflow

S. William Fuller 110 E. Commercial St. P. O. Box 1793

Sanford, Clortda 32371

Address

___S___

10730932

SEMINGLE COUNTY
FEBRUAR

State of Fiorida, County of

A Hereby Cartily that on the 31st day of December

A.D. 1975 before one personally appeared. J. Peter Martin and Marshall L. Cohen Physics Inc. Fouthern Gulf Utilities, Inc. President and Secretary respectively of , a corporation under the laws of the State of Florida to me known to be the persons who signed the foregoing instrument as such officers and severally acknowledged the execution thereof to be their free and and deed as such officers for the 1800 and purposes therein membered and that they affixed thereto the official scal of said corporation, and that the said sourcement is the act and deed of said corporation

Militiess my signature and official scale Miami

in the County of Dade the day and year law ajoresoid.

A STARY PHOLET'S FATE FLORIDA SI LABOT.
BY COMMISSION EXPRESS APR. 28, 1977

and Radio of Florida

ABSTRACT OF DESCRIPTION **通ced**



Home Office - Richmond Virginia

SCHEDULE __ B __ cont'd

Item 4 - Legal Description:

The following land is located in Seminole County, Florida:
PARCEL ONS: Lot 11, Block B, and the East 5; feet of Lot 9, Block E, of
LITTLE WERLWA ESTATES SUBDIVISION NO. 1, according to the Plat thereof,
as recorded in Plat Book 9, Page 52, of the Public Records of Seminole
County, Florida.

PARCEL TWO: Begin at the Northeasterly corner of Lot II, Block H of OAKIAND SHORES SUBDIVISION, FIRST ADDITION, according to the Plat thereof, as recorded in Flat Book 10, Fage 59, of the Fubblic Records of Seminole County, Florida; thence run South 52°39'13" west along the Northerly line of said Lot II, a distance of 197.56 feet; thence run South 36°20'47" East a distance of 50 feet; thence run North 40°41'8" East a distance of 200.42 feet to the Easterly line of said Lot II; thence run Northwesterly 10 feet to the point of beginning.

PARCEL THREE: The Nest 14 feet of Lot 1, LOTH ARBOR, FAIR AND SECTION, according to the plat thereof as recorded in Plat Book 9, Page 100, of the Public

Records of Seminole County, Florida.

PARCEL FOUR: A Parcel of land in Section 4, Township 20 South, Range 30
East, Sem hole County, Florida, may particularly described as follows:
Commence at the Northeast corner of Section 4, Township 20 South, Range 30
East, thence run South 2828.78 feet; thence West 473.22 feet; thence South
392 feet to the point of beginning of the Tract hereinafter described: Run
South 81.2 feet; thence run West 83.0 feet; thence run North 45° East a
distance of 116.11 feet to the point of beginning, said land being, lying

and situate in Seminole County, Florida.

PARKEL FIVE: All of Block F of RAVENNA PARK SUBDIVISION SECTION OF LOCK
MARGE, according to the Plat thereof, as recorded in Plat Book 12, Pages
61 and 62, of the Public Records of Seminole County, Florida.

PARCEL SIX: Block B of WEATHERSFIELD SUBDIVISION, according to the Plat thereof as recorded in Plat Book 12, Pages 64 and 65, of the Public Records of Seminole County, Florida, less the following described preperty: From the Southeast commer of Block "B" in "WEATHERSFIELD SUBDIVISION" as recorded in Plat Book 12, at Page 65 of the Public Records of Seminole County, Florida. Run thence North 00°20'40" East along the Eastern line of Block "B" a distance of 410.10 feet for a point; thence North 89°37'07" West a distance of 178.78 feet; thence North 00°22'53" East a distance of 128.01 feet to the Point of Beginning; thence North 89°34'57" West a distance of 175.30 feet; thence North 00°20'40" East a distance of 175.30 feet; thence North 00°20'40" East a distance of 135.26 feet to the Southern R/W line of S.R. #436 and also being on a curve conceve to the North and having a radius of 2042.08 feet; run thence in an Easterly direction along said curve an arc distance of 175.64 feet; thence South 00° J3" West a distance of 126.93 feet to the Point of Beginning.

AND From the Southeast corner of Block "B" in WEATHERSFIELD SUBDIVISION, as recorded in Plat Book 12, Page 65, in the Public Records of Seminole County, Florida, run thence North 00°20'40" East along the Eastern line of Block "B" a distance of 410,10 feet for a Point of Reginning, thence North 80°37'07" West a distance of 178,78 feet; thence North 80°22'53" East a distance of 2:4,94 feet to the Southern R/W line of State Road #436 and also being on a curve concave to the North and having a radius of 2042.08 feet; run thence in an Easterly Cirection along said curve an arc distance (CONIENDED ON FAGE 3 OF THIS SCHEDDLE)

Schedul: A Page 2 No. BA446678

time in this

Lawyers Title Insurance Corporation 073 9934 A Stock Company

Home Office - Richmond Winginia

SEM NULL COUNTY

SCHEDULE A com'd.

Item 4 - Legal Description Continued:

of 11.22 feet to the P.T. of said curve thence continue along said Southern R/W South 89°30'28" East a distance of 167.40 feet to the Eastern line of Block "B"; thence run South 00°20'40" West along the Easter: line of Block "B" a distance of 255.00 feet to the Point of Beginning; and less the South 40 feet; Plus the following described property: From the SE Corner of Block A. WEATHERSFIELD, according to the Plat thereof as recorded in "lat Book 12, Pages (4 and 65, of the Public Records of Seminole County, Florida, run North 0*20'40" East along the East line of said Block A. 312.35 feet for a FOINT OF BEGINNING; thence continue North 0°20'40" East 160.75 feet; thence run South 86°48'13" West, 109.80 feet, thence run South 03*41'20" East, 161.30 feet; thence run North 89*47'53" East 98.25 feet to the Point of Beginning. PARCEL SEVEN: The North 50 feet of Lot 7, Block C, BEAR LAKE MANOR, according to the Plat thereof as recorded in Plat Book 11, Page 79, of the Public Records of Seminole County, Florida. PARCEL EIGHT: Lot 42, of JANSEN SUBDIVISION, Seminole County, Florids, according to the Plat thereof as recorded in Plat Book 11, Page 57, of the Public Records of Seminole County, Florida. Lot 47, BEAR LAXE ESTATES, according to the Plat thereof as recorded in Plat Book 12, Page 95, of the Public Records of Seminole County, Florida. PARCEL NINE: Lot 3, Block 1, FAIRLAND ESTATES SECTION 1 REPLAT, according to the Plat thereof as recorded in Plat Book 12, Page 101, of the Public Records of Seminole County, Florida. PARCEL TEN: (See PARCEL THREE of Orange County Commitment #BA445032) PARCEL ELEVEN: (See TARCEL TWO of Orange County Commitment #BA445032) PARCEL 'NELVE: (See PARCEL ONE of Orange County Commitment #BA445032) PARCEL TEIRTEEN: The North 565 feet of the East 640 feet of the following described parcel, being, lying and situate in Seminole Courty, Florida: Lots 37, 38, 47, and 48, of Block B, H. H. SHITH'S SECUND SUBDIVICTION, according to the Plat thereof, as recorded in Plat Book 1, Fage 101, Seminole County Public Records, and the South 1/2 of Lots 40 and 41, H. M. SMITH'S SUBDEVISION, according to the Plat thereof was recorded in Plat Book 1, at Page 55, of the Public Records of Seminole County, Florida, including road right-of-way lying South of said lots 40 and 41, and 1/2 of road rightof-way lying East of said Lots 37, 38 and 41. AND The East 75 feet, less the North 565 feet thereof, of the following described parcel, being, lying and situate in Seminole Courty, Florida: Lots 37, 38, 39 and 40, Block B, M. M. SMITH'S SECOND SURDIVISION, according to the Plat thereof, as recorded in Plat Book 1, Page 101, of the Public Records of Seminole County, Florida, and the South 1/2 of Lot 41 of M. M. SMITH'S SUBSTVISTON, according to the Plat thereof, as recorded in Flat Book 1, Page 55, of the Public Records of Seminole County, Florida, including the road right-of-way lying South of said Lot 41 and 1/2 of the road right-of-way lying East of said lots 37, 38, 39, 40 and 41. AND The West 125 feet of the following described parcel, being, lying and situate

in Seminole County, Florida: Block A, FIRST ADDITION TO LOXXHART'S SUBDIVISION, according to the Plat thereof, as recorded in Plat Book 4, Page 26, of the Public Records of Seminole County, Florids; and also Lots 35 and 36, Block B, of M. H. SMITH'S SECOND SUBDIVISION, according to the Plan thereof, as recorded in Plat Book 1, at page 101, of the Public Records of Seminole County, Florida, and also Block 58, less the North 328.6 feet thereof, of F. H. SHITH'S SUBDIVISION, (CONTINUED ON PAGE 4 OF THIS SCHEDULE) Schedule A Pope 3 No. BA446678

Lawyers Title Insurance Corporation A Stock Company Home Office - Richmond Miginia

SCHEDULE ___ A ___conf'd.

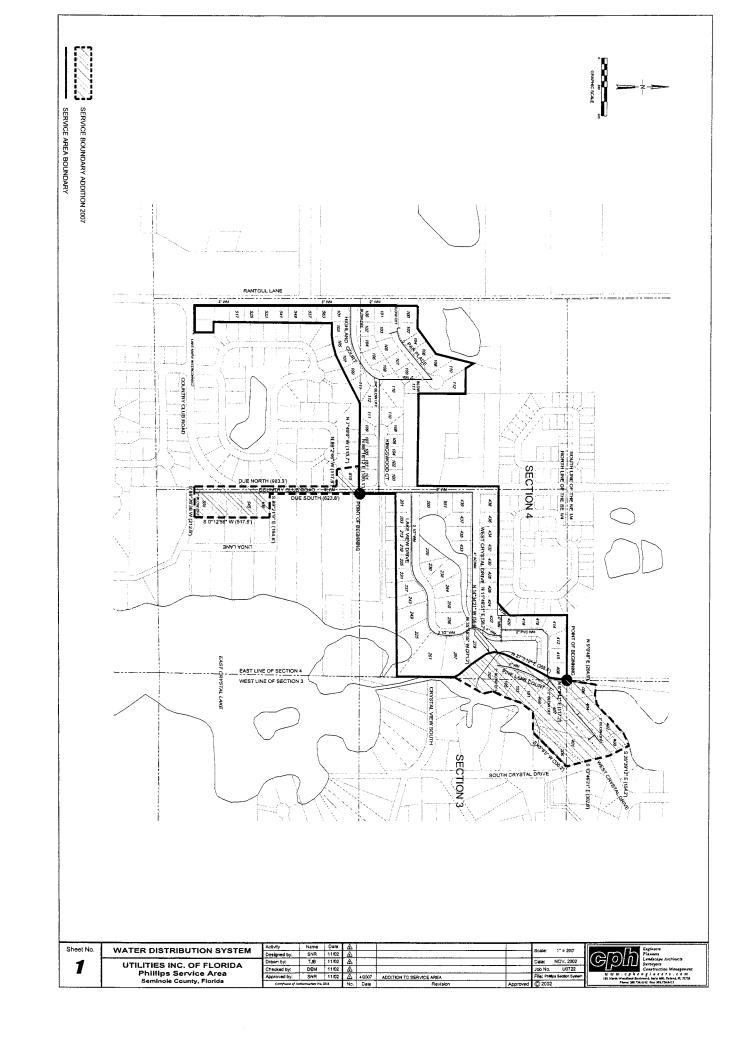
Item 4 - Legal Description Continued:

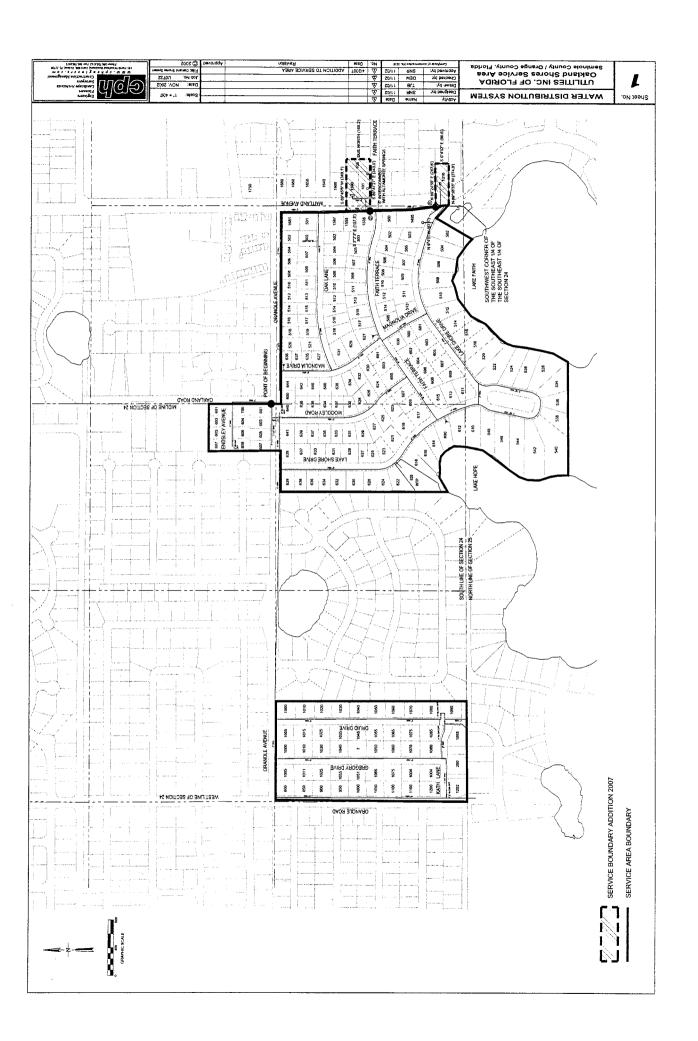
according to the Plat thereof as recorded in Plat Book 1, Page 55, of the Public Records of Seminole County, Florida; together with the road right of way lying between said Block A and Lot 35, Block B; the road right of way lying between said Lot 36, Block B and said Block 58; and 1/2 of the road right of way lying said Lot 36, Block A and 5, and also lying West of said Lots 35 and 36, Block B.



EXHIBIT "E"

(DETAILED SYSTEM MAP)





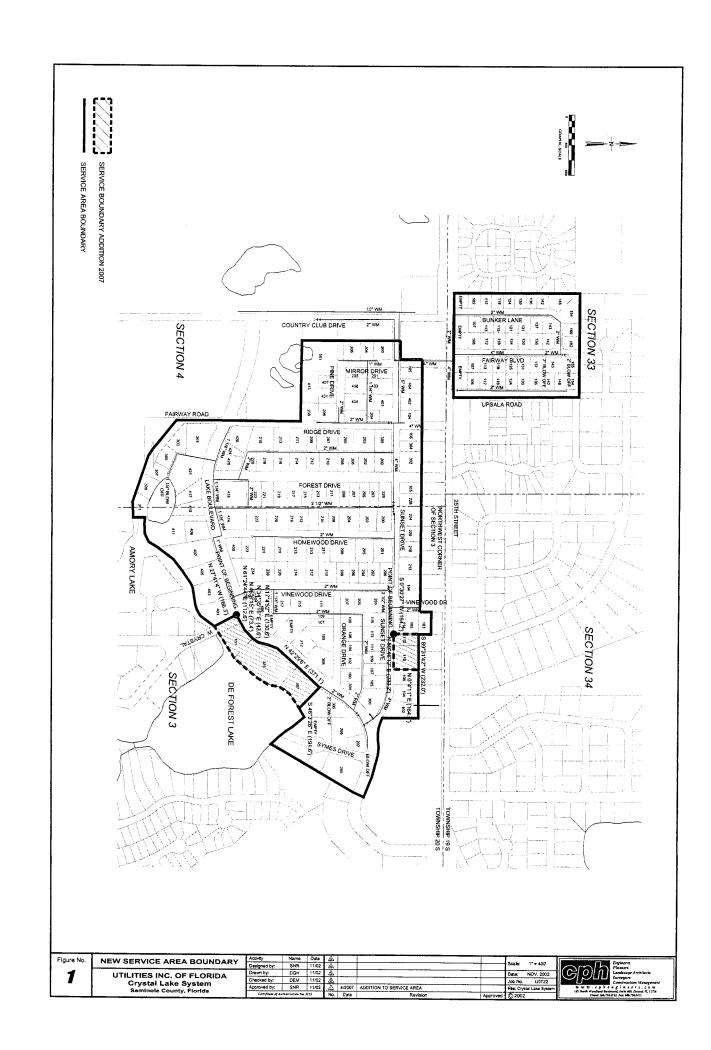


EXHIBIT "F"

(TARIFF SHEETS)

NAME OF COMPANY: UTILITIES, INC. OF FLORIDA

WATER TARIFF - SEMINOLE COUNTY

TERRITORY SERVED

CERTIFICATE NO. - 278-W

COUNTY - SEMINOLE

COMMISSION ORDERS APPROVING TERRITORY SERVED -

Order No.	Date Issued	Docket No.	Filing Type
7053	12/17/75	750719-WS	Transfer of Certificate
7209	04/16/76	760182-WS	Transfer of Certificate
7562	12/27/76	760421-WS	Original Certificate
9317	04/04/80	790969-W	Extension of Territory
10643	03/04/82	810389-WS	Transfer of Territory to Government
17445	04/22/;87	870306-WU	Extension of Territory
17445-A	05/04/87	870306-WU	Amendatory Order
18508	12/08/87	870057-WU	Deletion of Territory
PSC-99-2171-FOF-WU	11/08/99	981589-WU	Partial Transfer of Government
PSC-99-2373-FOF-WS	12/06/99	991288-WS	Transfer to Government
PSC-04-0078-FOF-WU	01/26/04	030958-WU	Extension of Territory
PSC-07-			Extension of Territory
PSC-07-			Extension of Territory

Continued on Sheet No. 3.5-A

STEVEN M. LUBERTOZZI
ISSUING OFFICER
CHIEF REGULATORY OFFICER
TITLE

WATER TARIFF - SEMINOLE COUNTY

TERRITORY SERVED

CERTIFICATE NO. - 278-W

COUNTY - SEMINOLE

COMMISSION ORDERS APPROVING TERRITORY SERVED -

Order No.	Date Issued	Docket No.	Filing Type
7053	12/17/75	750719-WS	Transfer of Certificate
7209	04/16/76	760182-WS	Transfer of Certificate
7562	12/27/76	760421-WS	Original Certificate
9317	04/04/80	790969-W	Extension of Territory
10643	03/04/82	810389-WS	Transfer of Territory to Government
17445	04/22/;87	870306-WU	Extension of Territory
17445-A	05/04/87	870306-WU	Amendatory Order
18508	12/08/87	870057-WU	Deletion of Territory
PSC-99-2171-FOF-WU	11/08/99	981589-WU	Partial Transfer of Government
PSC-99-2373-FOF-WS	12/06/99	991288-WS	Transfer to Government
PSC-04-0078-FOF-WU	01/26/04	030958-WU	Extension of Territory
PSC-07-			Extension of Territory
PSC-07-			Extension of Territory

Continued on Sheet No. 3.5-A

WATER TARIFF - SEMINOLE COUNTY

TERRITORY SERVED

CERTIFICATE NO. - 278-W

COUNTY - SEMINOLE

COMMISSION ORDERS APPROVING TERRITORY SERVED -

Order No.	Date Issued	Docket No.	Filing Type
7053	12/17/75	750719-WS	Transfer of Certificate
7209	04/16/76	760182-WS	Transfer of Certificate
7562	12/27/76	760421-WS	Original Certificate
9317	04/04/80	790969-W	Extension of Territory
10643	03/04/82	810389-WS	Transfer of Territory to Government
17445	04/22/;87	870306-WU	Extension of Territory
17445-A	05/04/87	870306-WU	Amendatory Order
18508	12/08/87	870057-WU	Deletion of Territory
PSC-99-2171-FOF-WU	11/08/99	981589-WU	Partial Transfer of Government
PSC-99-2373-FOF-WS	12/06/99	991288-WS	Transfer to Government
PSC-04-0078-FOF-WU	01/26/04	030958-WU	Extension of Territory
PSC-07-			Extension of Territory
PSC-07-			Extension of Territory

Continued on Sheet No. 3.5-A

WATER TARIFF - SEMINOLE COUNTY

Continued from Sheet No. 3.5-A

DESCRIPTION OF TERRITORY SERVED
Order No. 7562
Crystal Lakes

Township 19 South, Range 39 East Section 33

Township 20 South, Range 30 East Sections 3 and 4

From a Point of Beginning at the Southwest corner of the Southeast 1/4 of the Southeast 1/4 of Section 33; thence run North to the Northwest corner of Tee 'N Green Estates Subdivision; thence East to Upsula Road; thence South to the South right-of-way line of Country Club Road; thence East to the Northeast corner and South to the Southeast corner of Lot 1, Block 6 of Loch Arbor Subdivision; thence run East to Vinewood Drive and South to the South right-of-way of Sunset drive; thence run East to the Northwest corner of Lot 176; thence North to the Northwest corner of Lot 55A; thence East to the Easterly boundary line of said subdivision; thence run South to Lake Boulevard and Southwesterly to the North right-of-way line of Orange Drive; thence run West along said right-of-way line to the Northeast corner of Lot 137; thence run South to the Southeast corner of Lot 146 and West to the Northeast corner of Lot 198; thence Southeasterly to the North right-of-way line of Lot 10; thence Westerly along Lake Boulevard to the Northeast corner of Lot 8 in the George Section of Loch Arbor Subdivision; thence run South and West along Fairway Street, and North along Ridge Drive crossing Lake Boulevard to the South right-of-way line of Pine Drive; thence run West to the Southwest corner of Lot 15, orth to the Northwest corner of Lot 12, and East to Mirror drive; thence run North to the North right-of-way line of Sunset Drive, West to Lake Mary Boulevard and North to the Point of Beginning.

Order No. PSC-07-

Township 20 South, Range 30 East

Section 3

Commence from the Northwest corner of Section 3 and run due East 845.4 feet and due South 335.1 feet to the Point of Beginning; thence run North 89°46'12" East a distance of 233.2 feet; thence run North 0°4'11" East a distance of 164.8 feet; thence run South 89°31'42" West a distance of 232 feet; thence run South 0°30'27" West a distance of 164.2 feet to the Point of Beginning.

Commence from the Northwest corner of Section 3 and run due South 1,369.9 feet and due East 723.7 feet to the Point of Beginning; thence run North 61°24'44" East a distance of 112.6 feet; thence run North 46°6'15" East a distance of 73.4 feet; thence run North 34°35'16" East a distance of 43.6 feet; thence run North 17°4'52" East a distance of 130.6 feet; thence run North 42°29'6" East a distance of 371.1 feet; thence run South 46°3'28" East a distance of 191.6 feet to a point located on the shoreline of De Forest Lake; thence run Southwesterly along the meandering shoreline of said lake to a point located 1,517 feet due South and 800.9 feet dues East of the Northwest corner of Section 3; thence run North 27°41'4" West a distance of 166.3 feet to the Point of Beginning.

Continued on Sheet No. 3.5-C.

WATER TARIFF - SEMINOLE COUNTY

Continued from Sheet No. 3.5-A

DESCRIPTION OF TERRITORY SERVED
Order No. 7562
Crystal Lakes

Township 19 South, Range 39 East Section 33

Township 20 South, Range 30 East Sections 3 and 4

From a Point of Beginning at the Southwest corner of the Southeast 1/4 of the Southeast 1/4 of Section 33; thence run North to the Northwest corner of Tee 'N Green Estates Subdivision; thence East to Upsula Road; thence South to the South right-of-way line of Country Club Road; thence East to the Northeast corner and South to the Southeast corner of Lot 1, Block 6 of Loch Arbor Subdivision; thence run East to Vinewood Drive and South to the South right-of-way of Sunset drive; thence run East to the Northwest corner of Lot 176; thence North to the Northwest corner of Lot 55A; thence East to the Easterly boundary line of said subdivision; thence run South to Lake Boulevard and Southwesterly to the North right-of-way line of Orange Drive; thence run West along said right-of-way line to the Northeast corner of Lot 137; thence run South to the Southeast corner of Lot 146 and West to the Northeast corner of Lot 198; thence Southeasterly to the North right-of-way lien of Lot 10; thence Westerly along Lake Boulevard to the Northeast corner of Lot 8 in the George Section of Loch Arbor Subdivision; thence run South and West along Fairway Street, and North along Ridge Drive crossing Lake Boulevard to the South right-of-way line of Pine Drive; thence run West to the Southwest corner of Lot 15, orth to the Northwest corner of Lot 12, and East to Mirror drive; thence run North to the North right-of-way line of Sunset Drive, West to Lake Mary Boulevard and North to the Point of Beginning.

Order No. PSC-07-

Township 20 South, Range 30 East

Section 3

Commence from the Northwest corner of Section 3 and run due East 845.4 feet and due South 335.1 feet to the Point of Beginning; thence run North 89°46'12" East a distance of 233.2 feet; thence run North 0°4'11" East a distance of 164.8 feet; thence run South 89°31'42" West a distance of 232 feet; thence run South 0°30'27" West a distance of 164.2 feet to the Point of Beginning.

Commence from the Northwest corner of Section 3 and run due South 1,369.9 feet and due East 723.7 feet to the Point of Beginning; thence run North 61°24'44" East a distance of 112.6 feet; thence run North 46°6'15" East a distance of 73.4 feet; thence run North 34°35'16" East a distance of 43.6 feet; thence run North 17°4'52" East a distance of 130.6 feet; thence run North 42°29'6" East a distance of 371.1 feet; thence run South 46°3'28" East a distance of 191.6 feet to a point located on the shoreline of De Forest Lake; thence run Southwesterly along the meandering shoreline of said lake to a point located 1,517 feet due South and 800.9 feet dues East of the Northwest corner of Section 3; thence run North 27°41'4" West a distance of 166.3 feet to the Point of Beginning.

Continued on Sheet No. 3.5-C

STEVEN M. LUBERTOZZI
ISSUING OFFICER
CHIEF REGULATORY OFFICER

TITLE

WATER TARIFF - SEMINOLE COUNTY

Continued from Sheet No. 3.5-A

DESCRIPTION OF TERRITORY SERVED
Order No. 7562
Crystal Lakes

Township 19 South, Range 39 East Section 33

Township 20 South, Range 30 East Sections 3 and 4

From a Point of Beginning at the Southwest corner of the Southeast 1/4 of the Southeast 1/4 of Section 33; thence run North to the Northwest corner of Tee 'N Green Estates Subdivision; thence East to Upsula Road; thence South to the South right-of-way line of Country Club Road; thence East to the Northeast corner and South to the Southeast corner of Lot 1, Block 6 of Loch Arbor Subdivision; thence run East to Vinewood Drive and South to the South right-of-way of Sunset drive; thence run East to the Northwest corner of Lot 176; thence North to the Northwest corner of Lot 55A; thence East to the Easterly boundary line of said subdivision; thence run South to Lake Boulevard and Southwesterly to the North right-of-way line of Orange Drive; thence run West along said right-of-way line to the Northeast corner of Lot 137; thence run South to the Southeast corner of Lot 146 and West to the Northeast corner of Lot 198; thence Southeasterly to the North right-of-way lien of Lot 10; thence Westerly along Lake Boulevard to the Northeast corner of Lot 8 in the George Section of Lot 10; thence Westerly along Lake Boulevard to the Northeast corner of Lot 8 in the George Section of Loch Arbor Subdivision; thence run South and West along Fairway Street, and North along Ridge Drive crossing Lake Boulevard to the South right-of-way line of Pine Drive; thence run West to the Southwest corner of Lot 15, orth to the Northwest corner of Lot 12, and East to Mirror drive; thence run North to the North right-of-way line of Sunset Drive, West to Lake Mary Boulevard and North to the Point of Beginning.

Order No. PSC-07-

Township 20 South, Range 30 East

Section 3

Commence from the Northwest corner of Section 3 and run due East 845.4 feet and due South 335.1 feet to the Point of Beginning; thence run North 89°46'12" East a distance of 233.2 feet; thence run North 0°4'11" East a distance of 164.8 feet; thence run South 89°31'42" West a distance of 232 feet; thence run South 0°30'27" West a distance of 164.2 feet to the Point of Beginning.

Commence from the Northwest corner of Section 3 and run due South 1,369.9 feet and due East 723.7 feet to the Point of Beginning; thence run North 61°24'44" East a distance of 112.6 feet; thence run North 46°6'15" East a distance of 73.4 feet; thence run North 34°35'16" East a distance of 43.6 feet; thence run North 17°4'52" East a distance of 130.6 feet; thence run North 42°29'6" East a distance of 371.1 feet; thence run South 46°3'28" East a distance of 191.6 feet to a point located on the shoreline of De Forest Lake; thence run Southwesterly along the meandering shoreline of said lake to a point located 1,517 feet due South and 800.9 feet dues East of the Northwest corner of Section 3; thence run North 27°41'4" West a distance of 166.3 feet to the Point of Beginning.

Continued on Sheet No. 3.5-C

SECOND REVISED SHEET NO. 3.5-E CANCELS FIRST REVISED SHEET NO. 3.5-E

NAME OF COMPANY: UTILITIES, INC. OF FLORIDA

WATER TARIFF - SEMINOLE COUNTY

Continued from Sheet No. 3.5-D.

DESCRIPTION OF TERRITORY SERVED

Order No. PSC-99-2171-FOF-WU
Oakland Shores

Township 21 South, Range 29 East

Section 24

A portion of Section 24, Township 21 South, Range 29 East, Seminole County, Florida, being more particularly described as follows: Commencing at the Southwest corner of said section 24, same point also being the Point of Beginning; thence run due East along the South line of said Section 24, a distance of 660 feet to a point; thence run due North a distance of 1250 feet tot a point; thence run due West a distance of 660 feet to the West line of Section 24; thence run due South along the West line of said section 24 a distance of 1250 feet to the Point of Beginning.

Order No. PSC-07-

Township 21 South, Range 29 East

Section 24

Parcel 1

Commence from the Southwest corner of the Southeast ¼ of the Southeast ¼ of Section 24 and run North 1°36'44" West a distance of 181.6 feet to the Point of Beginning; thence run North 89°24'59" East a distance of 287.6 feet; thence run South 0°4'52" East a distance of 90.6 feet; thence run North 89°38'33" West a distance of 274 feet; thence run North 9°4'5" West a distance of 87.1 feet to the Point of Beginning.

Parcel 2

Commence from the Southwest corner of the Southeast ¼ of the Southeast ¼ of Section 24 and run North 3°8′17" West a distance of 615.8 feet to the Point of Beginning; thence run South 89°47′27" East a distance of 343.5 feet; thence run due North a distance of 160.2 feet; thence run South 89°45′8" West a distance of 349.1 feet; thence run South 2°2′3" East a distance of 157.5 feet to the Point of Beginning.

Continued on Sheet No. 3.5-F

SECOND REVISED SHEET NO. 3.5-E CANCELS FIRST REVISED SHEET NO. 3.5-E

NAME OF COMPANY: UTILITIES, INC. OF FLORIDA

WATER TARIFF - SEMINOLE COUNTY

Continued from Sheet No. 3.5-D

DESCRIPTION OF TERRITORY SERVED

Order No. PSC-99-2171-FOF-WU
Oakland Shores

Township 21 South, Range 29 East

Section 24

A portion of Section 24, Township 21 South, Range 29 East, Seminole County, Florida, being more particularly described as follows: Commencing at the Southwest corner of said section 24, same point also being the Point of Beginning; thence run due East along the South line of said Section 24, a distance of 660 feet to a point; thence run due North a distance of 1250 feet tot a point; thence run due West a distance of 660 feet to the West line of Section 24; thence run due South along the West line of said section 24 a distance of 1250 feet to the Point of Beginning.

Order No. PSC-07-

Township 21 South, Range 29 East

Section 24

Parcel 1

Commence from the Southwest corner of the Southeast ¼ of the Southeast ¼ of Section 24 and run North 1°36′44″ West a distance of 181.6 feet to the Point of Beginning; thence run North 89°24′59″ East a distance of 287.6 feet; thence run South 0°4′52″ East a distance of 90.6 feet; thence run North 89°38′33″ West a distance of 274 feet; thence run North 9°4′5″ West a distance of 87.1 feet to the Point of Beginning.

Parcel 2

Commence from the Southwest corner of the Southeast ½ of the Southeast ¼ of Section 24 and run North 3°8′17" West a distance of 615.8 feet to the Point of Beginning; thence run South 89°47′27" East a distance of 343.5 feet; thence run due North a distance of 160.2 feet; thence run South 89°45′8" West a distance of 349.1 feet; thence run South 2°2′3" East a distance of 157.5 feet to the Point of Beginning.

Continued on Sheet No. 3.5-F

SECOND REVISED SHEET NO. 3.5-E CANCELS FIRST REVISED SHEET NO. 3.5-E

NAME OF COMPANY: UTILITIES, INC. OF FLORIDA

WATER TARIFF - SEMINOLE COUNTY

Continued from Sheet No. 3.5-D

DESCRIPTION OF TERRITORY SERVED

Order No. PSC-99-2171-FOF-WU
Oakland Shores

Township 21 South, Range 29 East

Section 24

A portion of Section 24, Township 21 South, Range 29 East, Seminole County, Florida, being more particularly described as follows: Commencing at the Southwest corner of said section 24, same point also being the Point of Beginning; thence run due East along the South line of said Section 24, a distance of 660 feet to a point; thence run due North a distance of 1250 feet tot a point; thence run due West a distance of 660 feet to the West line of Section 24; thence run due South along the West line of said section 24 a distance of 1250 feet to the Point of Beginning.

Order No. PSC-07-

Township 21 South, Range 29 East

Section 24

Parcel 1

Commence from the Southwest corner of the Southeast ¼ of the Southeast ¼ of Section 24 and run North 1°36'44" West a distance of 181.6 feet to the Point of Beginning; thence run North 89°24'59" East a distance of 287.6 feet; thence run South 0°4'52" East a distance of 90.6 feet; thence run North 89°38'33" West a distance of 274 feet; thence run North 9°4'5" West a distance of 87.1 feet to the Point of Beginning.

Parcel 2

Commence from the Southwest corner of the Southeast ¼ of the Southeast ¼ of Section 24 and run North 3°8′17" West a distance of 615.8 feet to the Point of Beginning; thence run South 89°47′27" East a distance of 343.5 feet; thence run due North a distance of 160.2 feet; thence run South 89°45′8" West a distance of 349.1 feet; thence run South 2°2′3" East a distance of 157.5 feet to the Point of Beginning.

Continued on Sheet No. 3.5-F

NAME OF COMPANY: UTILITIES, INC. OF FLORIDA WATER TARIFF - SEMINOLE COUNTY

Continued from Sheet No. 3.5-F

DESCRIPTION OF TERRITORY SERVED Order No. 7562 Phillips

Township 20 South, Range 30 East Sections 3 and 4

From a Point of Beginning at the Northwest corner of Southeast 1/4 of Section 4; thence run South along the East property line of Lot 16, Block 1 of the Phillips Section, Loch Arbor Subdivision to Pine Lake Drive; thence Easterly and Southerly along the boundary of the subdivision and the meandering shore line of Pine Lake Canal to the Southeast corner of said subdivision; thence run West to the East right-of-way of Country Club Road; thence South to the center point of the Southeast 1/4 of Section 4; thence crossing Country Club Road run West to the Southwest corner of Lot 10 of the Third section of Greenbriar of Loch Arbor Subdivision; thence run West to the Northeast corner of Lot 3of the Fourth Section of Greenbriar of Loch Arbor; thence run South and East to the Northeast corner of Lot 12 and South to the North right-of-way line of Country Club Road; thence West and North along Rantoul Lane to the Northwest corner of Lot 1, Second Section of Greenbriar of Loch Arbor Subdivision; thence run Easterly and Northeasterly to the Northeast corner of Lot 7; thence run South to the Southeast corner of Lot 8; thence East to the West right-of-way line of Country Club Road to the North Boundary of the Phillips Section of Loch Arbor Subdivision; thence East to the Northwest corner of Lot 9, North to the Northwest corner of Lot 13, Block 1 of said subdivision, and East to the Point of Beginning.

Order No. PSC-07-

Township 20 South, Range 30 East

Sections 3 & 4

From a Point of Beginning located at the Southeast corner of the Northeast ¼ of Section 4 run North 9°0'48" East a distance of 204.9 feet to a point located on the shoreline of Amory Lake; thence run Northeasterly along the meandering shoreline of said lake to a point located 429.5 feet due North and 449.8 feet due East of the Southwest corner of the Northwest ¼ of Section 3; thence run South 26°39'12" East a distance of 154.2 feet; thence run South 13°46'21" East a distance of 302.8 feet; thence run South 45°9'5" West a distance of 330.2 feet to a point located on the shoreline of East Crystal Lake; thence run Southwesterly along the meandering shoreline of said lake to a point located South 1°43'23" West a distance of 770.7 feet from the Southeast corner of the Northeast ¼ of Section 4; thence continue along the shoreline of East Crystal Lake North 35°56'35" West a distance of 271.2 feet; thence run North 14°34'21" West a distance of 56.6 feet; thence run North 11°46'51" East a distance of 59.7 feet; thence run North 27°3'12" East a distance of 368.6 feet; thence run North 8°8'11" East a distance of 117.2 feet to the Point of Beginning.

Commence from the Southeast corner of the Northwest ¼ of the Southeast ¼ of Section 4 run due East 28.7 feet to the Point of Beginning; thence run due South 623.8 feet; thence run South 89°21'9" East a distance of 164.6 feet; thence run South 0°12'59" West a distance of 517.5 feet; thence run South 89°26'38" West a distance of 212.6 feet; thence run due North a distance of 983.3 feet; thence run North 89°2'46" West a distance of 117.9 feet; thence run North 7°49'0" West a distance of 115.7 feet; thence run North 88°18'12" East a distance of 189.1 feet to the Point of Beginning.

Continued on Sheet No. 3.5-H

NAME OF COMPANY: UTILITIES, INC. OF FLORIDA WATER TARIFF - SEMINOLE COUNTY

Continued from Sheet No. 3.5-F

DESCRIPTION OF TERRITORY SERVED

Order No. 7562 Phillips

Township 20 South, Range 30 East Sections 3 and 4

From a Point of Beginning at the Northwest corner of Southeast 1/4 of Section 4; thence run South along the East property line of Lot 16, Block 1 of the Phillips Section, Loch Arbor Subdivision to Pine Lake Drive; thence Easterly and Southerly along the boundary of the subdivision and the meandering shore line of Pine Lake Canal to the Southeast corner of said subdivision; thence run West to the East right-of-way of Country Club Road; thence South to the center point of the Southeast 1/4 of Section 4; thence crossing Country Club Road run West to the Southwest corner of Lot 10 of the Third section of Greenbriar of Loch Arbor Subdivision; thence run West to the Northeast corner of Lot 3 of the Fourth Section of Greenbriar of Loch Arbor; thence run South and East to the Northeast corner of Lot 12 and South to the North right-of-way line of Country Club Road; thence West and North along Rantoul Lane tot he Northwest corner of Lot 1, Second Section of Greenbriar of Loch Arbor Subdivision; thence run Easterly and Northeasterly to the Northeast corner of Lot 7; thence run South to the Southeast corner of Lot 8; thence East to the West right-of-way line of Country Club Road to the North Boundary of the Phillips Section of Loch Arbor Subdivision; thence East to the Northwest corner of Lot 9, North to the Northwest corner of Lot 13, Block 1 of said subdivision, and East to the Point of Beginning.

Order No. PSC-07-

Township 20 South, Range 30 East

Sections 3 & 4

From a Point of Beginning located at the Southeast corner of the Northeast ¼ of Section 4 run North 9°0'48" East a distance of 204.9 feet to a point located on the shoreline of Amory Lake; thence run Northeasterly along the meandering shoreline of said lake to a point located 429.5 feet due North and 449.8 feet due East of the Southwest corner of the Northwest ¼ of Section 3; thence run South 26°39'12" East a distance of 154.2 feet; thence run South 13°46'21" East a distance of 302.8 feet; thence run South 45°9'5" West a distance of 330.2 feet to a point located on the shoreline of East Crystal Lake; thence run Southwesterly along the meandering shoreline of said lake to a point located South 1°43'23" West a distance of 770.7 feet from the Southeast corner of the Northeast ¼ of Section 4; thence continue along the shoreline of East Crystal Lake North 35°56'35" West a distance of 271.2 feet; thence run North 14°34'21" West a distance of 56.6 feet; thence run North 11°46'51" East a distance of 59.7 feet; thence run North 27°3'12" East a distance of 368.6 feet; thence run North 8°8'11" East a distance of 117.2 feet to the Point of Beginning.

Commence from the Southeast corner of the Northwest ¼ of the Southeast ¼ of Section 4 run due East 28.7 feet to the Point of Beginning; thence run due South 623.8 feet; thence run South 89°21'9" East a distance of 164.6 feet; thence run South 0°12'59" West a distance of 517.5 feet; thence run South 89°26'38" West a distance of 212.6 feet; thence run due North a distance of 983.3 feet; thence run North 89°2'46" West a distance of 117.9 feet; thence run North 7°49'0" West a distance of 115.7 feet; thence run North 88°18'12" East a distance of 189.1 feet to the Point of Beginning.

Continued on Sheet No. 3.5-H

NAME OF COMPANY: UTILITIES, INC. OF FLORIDA WATER TARIFF - SEMINOLE COUNTY

Continued from Sheet No. 3.5-F

DESCRIPTION OF TERRITORY SERVED Order No. 7562

Phillips

Township 20 South, Range 30 East Sections 3 and 4

From a Point of Beginning at the Northwest corner of Southeast 1/4 of Section 4; thence run South along the East property line of Lot 16, Block 1 of the Phillips Section, Loch Arbor Subdivision to Pine Lake Drive; thence Easterly and Southerly along the boundary of the subdivision and the meandering shore line of Pine Lake Canal to the Southeast corner of said subdivision; thence run West to the East right-of-way of Country Club Road; thence South to the center point of the Southeast 1/4 of Section 4; thence crossing Country Club Road run West to the Southwest corner of Lot 10 of the Third section of Greenbriar of Loch Arbor Subdivision; thence run West to the Northeast corner of Lot 3 of the Fourth Section of Greenbriar of Loch Arbor; thence run South and East to the Northeast corner of Lot 12 and South to the North right-of-way line of Country Club Road; thence West and North along Rantoul Lane tot he Northwest corner of Lot 1, Second Section of Greenbriar of Loch Arbor Subdivision; thence run Easterly and Northeasterly to the Northeast corner of Lot 7; thence run South to the Southeast corner of Lot 8; thence East to the West right-of-way line of Country Club Road to the North Boundary of the Phillips Section of Loch Arbor Subdivision; thence East to the Northwest corner of Lot 9, North to the Northwest corner of Lot 13, Block 1 of said subdivision, and East to the Point of Beginning.

Order No. PSC-07-

Township 20 South, Range 30 East

Sections 3 & 4

From a Point of Beginning located at the Southeast corner of the Northeast ¼ of Section 4 run North 9°0'48" East a distance of 204.9 feet to a point located on the shoreline of Amory Lake; thence run Northeasterly along the meandering shoreline of said lake to a point located 429.5 feet due North and 449.8 feet due East of the Southwest corner of the Northwest ¼ of Section 3; thence run South 26°39'12" East a distance of 154.2 feet; thence run South 13°46'21" East a distance of 302.8 feet; thence run South 45°9'5" West a distance of 330.2 feet to a point located on the shoreline of East Crystal Lake; thence run Southwesterly along the meandering shoreline of said lake to a point located South 1°43'23" West a distance of 770.7 feet from the Southeast corner of the Northeast ¼ of Section 4; thence continue along the shoreline of East Crystal Lake North 35°56'35" West a distance of 271.2 feet; thence run North 14°34'21" West a distance of 56.6 feet; thence run North 11°46'51" East a distance of 59.7 feet; thence run North 27°3'12" East a distance of 368.6 feet; thence run North 8°8'11" East a distance of 117.2 feet to the Point of Beginning.

Commence from the Southeast corner of the Northwest ¼ of the Southeast ¼ of Section 4 run due East 28.7 feet to the Point of Beginning; thence run due South 623.8 feet; thence run South 89°21'9" East a distance of 164.6 feet; thence run South 0°12'59" West a distance of 517.5 feet; thence run South 89°26'38" West a distance of 212.6 feet; thence run due North a distance of 983.3 feet; thence run North 89°2'46" West a distance of 117.9 feet; thence run North 7°49'0" West a distance of 115.7 feet; thence run North 88°18'12" East a distance of 189.1 feet to the Point of Beginning.

Continued on Sheet No. 3.5-H

EXHIBIT "G"

(AFFIDAVIT OF TARIFF AND ANNUAL REPORT)

AFFIDAVIT

STATE OF FLORIDA

COUNTY OF SEMINOLE

Before me, the undersigned authority, authorized to administer oaths and take acknowledgments, personally appeared MARTIN S. FRIEDMAN, ESQUIRE, who, after being duly sworn on oath, did depose on oath and say that he is the attorney for Utilities, Inc. of Florida; that Utilities, Inc. of Florida has a Tariff on file with the Public Service Commission; and that on June 21, 2007, he verified on the Public Service Commission's website that Utilities, Inc. of Florida has a current 2006 Annual Report on file.

FURTHER AFFIANT SAYETH NAUGHT.

MARTIN S. FRIEDMAN

Sworn to and subscribed before me this the

day of June, 2007, by MARTIN S.

FRIEDMAN, who is personally known to me.

D. Michele Parks
Commission # DD580151
Expires September 24, 2010

PRINTED NAME:

NOTARY PUBLIC

My Commission Expires:

EXHIBIT "H"

(AFFIDAVIT OF NOTICE TO GOVERNMENTAL ENTITIES)

AFFIDAVIT OF MAILING

STATE OF FLORIDA

COUNTY OF SEMINOLE

BEFORE ME, the undersigned authority, authorized to administer oaths and take acknowledgments, personally appeared MICHELE PARKS, who, after being duly sworn on oath, did depose on oath and say that she is the legal assistant to Martin S. Friedman, Esquire, attorney for Utilities, Inc. of Florida, and that on May 16, 2007, she did send by regular U.S. mail, a copy of the notice attached hereto to each of the utilities, governmental bodies, agencies, or municipalities, in accordance with the list provided by the Florida Public Service Commission, which is also attached hereto.

FURTHER AFFIANT SAYETH NAUGHT.

MICHELE PARKS

Sworn to and subscribed before me this \(\frac{1}{10^4} \) day of May, 2007, by Michele Parks, who is personally known to me.

Trina L. Collins

Commission # DD290253

Expires February 12, 2008

Bonded Troy Fath Insurance for an 2013 55 7000

Print Name

NOTARY PUBLIC

My Commission Expires:

NOTICE OF APPLICATION TO AMEND WATER CERTIFICATE

Pursuant to Section 367.045, Florida Statutes, and Rule 25-30.030, Florida Administrative Code, notice is hereby given on May 16, 2007, by Utilities, Inc. of Florida, 200 Weathersfield Avenue, Altamonte Springs, Florida 32714, of its "quick take" application for amendment to Water Certificate No. 278-W for the following described territory in Seminole County, Florida:

Oakland Shores

Township 21 South, Range 29 East

Section 24

Parcel 1

Commence from the Southwest corner of the Southeast $\frac{1}{4}$ of the Southeast $\frac{1}{4}$ of Section 24 and run North 1°36'44" West a distance of 181.6 feet to the Point of Beginning; thence run North 89°24'59" East a distance of 287.6 feet; thence run South 0°4'52" East a distance of 90.6 feet; thence run North 89°38'33" West a distance of 274 feet; thence run North 9°4'5" West a distance of 87.1 feet to the Point of Beginning.

Parcel 2

Commence from the Southwest corner of the Southeast ¼ of the Southeast ¼ of Section 24 and run North 3°8'17" West a distance of 615.8 feet to the Point of Beginning; thence run South 89°47'27" East a distance of 343.5 feet; thence run due North a distance of 160.2 feet; thence run South 89°45'8" West a distance of 349.1 feet; thence run South 2°2'3" East a distance of 157.5 feet to the Point of Beginning.

Objections must be in writing and filed with the Office of Commission Clerk, Florida Public Service Commission, 2540 Shumard Oak Boulevard, Tallahassee, Florida 32399, and a copy provided to Martin S. Friedman, Esquire, Rose, Sundstrom & Bentley, LLP, Sanlando Center, 2180 W. State Road 434, Suite 2118, Longwood, Florida 32779, no later than thirty (30) days after the last date this Notice was mailed or published, whichever is later.

LIST OF WATER AND WASTEWATER UTILITIES IN SEMINOLE COUNTY (VALID FOR 60 DAYS) 05/10/2007 - 07/08/2007

UTILITY NAME

MANAGER

SEMINOLE COUNTY

ALAFAYA UTILITIES, INC. (SU445) 200 WEATHERSFIELD AVENUE ALTAMONTE SPRINGS, FL 32714-4027 PATRICK C. FLYNN (407) 869-1919

AQUA UTILITIES FLORIDA, INC. (WS886) 762 WEST LANCASTER AVENUE BRYN MAWR, PA 19010-3402 KATHY L. PAPE (610) 645-1142

CWS COMMUNITIES LP D/B/A PALM VALLEY UTILITIES (WS832) 3700 PALM VALLEY CIRCLE OVIEDO, FL 32765-4904

SANDY SEYFFART (407) 365-6651

SANLANDO UTILITIES CORPORATION (WS397) 200 WEATHERSFIELD AVENUE ALTAMONTE SPRINGS, FL 32714-4027

PATRICK C. FLYNN (407) 869-1919

UTILITIES, INC. OF FLORIDA (WS251) 200 WEATHERSFIELD AVENUE ALTAMONTE SPRINGS, FL 32714-4027

PATRICK C. FLYNN (407) 869-1919

UTILITIES, INC. OF LONGWOOD (SU761) 200 WEATHERSFIELD AVENUE ALTAMONTE SPRINGS, FL 32714-4027

PATRICK C. FLYNN (407) 869-1919

LIST OF WATER AND WASTEWATER UTILITIES IN SEMINOLE COUNTY (VALID FOR 60 DAYS) 05/10/2007 - 07/08/2007

UTILITY NAME

MANAGER

GOVERNMENTAL AGENCIES

CITY MANAGER, CITY OF CASSELBERRY 95 TRIPLET LAKE DRIVE CASSELBERRY, FL 32707-3399

CLERK, BOARD OF COUNTY COMMISSIONERS, SEMINOLE COUNTY P. O. DRAWER C SANFORD, FL 32772-0659

DEP CENTRAL DISTRICT 3319 MAGUIRE BLVD., SUITE 232 ORLANDO, FL 32803-3767

EAST CENTRAL FLORIDA PLANNING COUNCIL 631 NORTH WYMORE ROAD, SUITE 100 MAITLAND, FL 32751

MAYOR, CITY OF ALTAMONTE SPRINGS 225 NEWBURYPORT AVENUE ALTAMONTE SPRINGS, FL 32701-3642

MAYOR, CITY OF LAKE MARY P. O. BOX 958445 LAKE MARY, FL 32795-8445

MAYOR, CITY OF LONGWOOD 175 WEST WARREN AVENUE LONGWOOD, FL 32750-4107

MAYOR, CITY OF OVIEDO 400 ALEXANDRIA BLVD. OVIEDO, FL 32765-6770

MAYOR, CITY OF SANFORD P. O. BOX 1788 SANFORD, FL 32772-1788

MAYOR, CITY OF WINTER SPRINGS 1126 EAST S. R. 434 WINTER SPRINGS, FL 32708-2715

ST.JOHNS RIVER WTR MANAGEMENT DISTRICT P.O. BOX 1429 PALATKA, FL 32178-1429

LIST OF WATER AND WASTEWATER UTILITIES IN SEMINOLE COUNTY (VALID FOR 60 DAYS) 05/10/2007 - 07/08/2007

UTILITY NAME

MANAGER

STATE OFFICIALS

STATE OF FLORIDA PUBLIC COUNSEL C/O THE HOUSE OF REPRESENTATIVES THE CAPITOL TALLAHASSEE, FL 32399-1300

OFFICE OF COMMISSION CLERK FLORIDA PUBLIC SERVICE COMMISSION 2540 SHUMARD OAK BOULEVARD TALLAHASSEE, FL 32399-0850

LIST OF WATER AND WASTEWATER UTILITIES IN ORANGE COUNTY (VALID FOR 60 DAYS) 05/10/2007 - 07/08/2007

UTILITY NAME

MANAGER

ORANGE COUNTY

AQUA UTILITIES FLORIDA, INC. (WU882) 762 WEST LANCASTER AVENUE BRYN MAWR, PA 19010-3402 KATHY L. PAPE (610) 645-1142

EAST CENTRAL FLORIDA SERVICES, INC. (WU643) 4550 DEER PARK ROAD ST. CLOUD, FL 34773

JAMES B. PAYNE (407) 957-6651

OAK SPRINGS, LLC (WU875) 1886 CANOVA STREET S. PALM BAY, FL 32909-2931

MICHAEL CAMPBELL (321) 837-0565

PATRICK C. FLYNN

UTILITIES, INC. OF FLORIDA (WU413) 200 WEATHERSFIELD AVENUE ALTAMONTE SPRINGS, FL 32714-4027

(407) 869-1919

WEDGEFIELD UTILITIES, INC. (WS759) 200 WEATHERSFIELD AVENUE ALTAMONTE SPRINGS, FL 32714-4027 PATRICK C. FLYNN (407) 869-1919

LIST OF WATER AND WASTEWATER UTILITIES IN ORANGE COUNTY (VALID FOR 60 DAYS) 05/10/2007 - 07/08/2007

UTILITY NAME

MANAGER

GOVERNMENTAL AGENCIES

CLERK, BOARD OF COUNTY COMMISSIONERS, ORANGE COUNTY P. O. BOX 38 ORLANDO, FL 32802-0038

DEP CENTRAL DISTRICT 3319 MAGUIRE BLVD., SUITE 232 ORLANDO, FL 32803-3767

EAST CENTRAL FLORIDA PLANNING COUNCIL 631 NORTH WYMORE ROAD, SUITE 100 MAITLAND, FL 32751

MAYOR, CITY OF APOPKA P. O. DRAWER 1229 APOPKA, FL 32704-1229

MAYOR, CITY OF BAY LAKE P. O. BOX 22066 BAY LAKE, FL 32830-2066

MAYOR, CITY OF BELLE ISLE 1600 NELA AVENUE BELLE ISLE, FL 32809-6199

MAYOR, CITY OF EDGEWOOD 405 LA RUE AVENUE EDGEWOOD, FL 32809-3406

MAYOR, CITY OF LAKE BUENA VISTA P. O. BOX 22035 LAKE BUENA VISTA, FL 32830-2035

MAYOR, CITY OF MAITLAND 1776 INDEPENDENCE LANE MAITLAND, FL 32751-5639

MAYOR, CITY OF OCOEE 150 NORTH LAKESHORE DRIVE OCOEE, FL 34761-2258

MAYOR, CITY OF ORLANDO 400 SOUTH ORANGE AVENUE ORLANDO, FL 32801-3302

LIST OF WATER AND WASTEWATER UTILITIES IN ORANGE COUNTY (VALID FOR 60 DAYS) 05/10/2007 - 07/08/2007

UTILITY NAME

MANAGER

GOVERNMENTAL AGENCIES

MAYOR, CITY OF WINTER GARDEN 251 WEST PLANT STREET WINTER GARDEN, FL 34787-3099

MAYOR, CITY OF WINTER PARK 401 SOUTH PARK AVENUE WINTER PARK, FL 32789-4319

MAYOR, TOWN OF EATONVILLE P. O. BOX 2163 EATONVILLE, FL 32751-1999

MAYOR, TOWN OF OAKLAND P. O. BOX 98 OAKLAND, FL 34760-0098

MAYOR, TOWN OF WINDERMERE P. O. DRAWER 669 WINDERMERE, FL 34786-0669

SO. FLORIDA WATER MANAGEMENT DISTRICT P.O. BOX 24680 WEST PALM BEACH, FL 33416-4680

ST.JOHNS RIVER WTR MANAGEMENT DISTRICT P.O. BOX 1429 PALATKA, FL 32178-1429

LIST OF WATER AND WASTEWATER UTILITIES IN ORANGE COUNTY (VALID FOR 60 DAYS) 05/10/2007 - 07/08/2007

UTILITY NAME

MANAGER

STATE OFFICIALS

STATE OF FLORIDA PUBLIC COUNSEL C/O THE HOUSE OF REPRESENTATIVES THE CAPITOL TALLAHASSEE, FL 32399-1300

OFFICE OF COMMISSION CLERK FLORIDA PUBLIC SERVICE COMMISSION 2540 SHUMARD OAK BOULEVARD TALLAHASSEE, FL 32399-0850

AFFIDAVIT OF MAILING

STATE OF FLORIDA

COUNTY OF SEMINOLE

BEFORE ME, the undersigned authority, authorized to administer oaths and take acknowledgments, personally appeared MICHELE PARKS, who, after being duly sworn on oath, did depose on oath and say that she is the legal assistant to Martin S. Friedman, Esquire, attorney for Utilities, Inc. of Florida, and that on May 16, 2007, she did send by regular U.S. mail, a copy of the notice attached hereto to each of the utilities, governmental bodies, agencies, or municipalities, in accordance with the list provided by the Florida Public Service Commission, which is also attached hereto.

FURTHER AFFIANT SAYETH NAUGHT.

MICHELE PARKS

Sworn to and subscribed before me this <u>lot</u> day of May, 2007, by Michele Parks, who is personally known to me.

Print Name

NOTARY PUBLIC

My Commission Expires:

NOTICE OF APPLICATION TO AMEND WATER CERTIFICATE

Pursuant to Section 367.045, Florida Statutes, and Rule 25-30.030, Florida Administrative Code, notice is hereby given on May 16, 2007, by Utilities, Inc. of Florida, 200 Weathersfield Avenue, Altamonte Springs, Florida 32714, of its "Quick Take" Application for amendment to Water Certificate No. 278-W for the following described territory in Seminole County, Florida:

Crystal Lake

Township 20 South, Range 30 East

Section 3

Commence from the Northwest corner of Section 3 and run due East 845.4 feet and due South 335.1 feet to the Point of Beginning; thence run North 89°46'12" East a distance of 233.2 feet; thence run North 0°4'11" East a distance of 164.8 feet; thence run South 89°31'42" West a distance of 232 feet; thence run South 0°30'27" West a distance of 164.2 feet to the Point of Beginning.

Commence from the Northwest corner of Section 3 and run due South 1,369.9 feet and due East 723.7 feet to the Point of Beginning; thence run North 61°24'44" East a distance of 112.6 feet; thence run North 46°6'15" East a distance of 73.4 feet; thence run North 34°35'16" East a distance of 43.6 feet; thence run North 17°4'52" East a distance of 130.6 feet; thence run North 42°29'6" East a distance of 371.1 feet; thence run South 46°3'28" East a distance of 191.6 feet to a point located on the shoreline of De Forest Lake; thence run Southwesterly along the meandering shoreline of said lake to a point located 1,517 feet due South and 800.9 feet dues East of the Northwest corner of Section 3; thence run North 27°41'4" West a distance of 166.3 feet to the Point of Beginning.

Objections must be in writing and filed with the Office of Commission Clerk, Florida Public Service Commission, 2540 Shumard Oak Boulevard, Tallahassee, Florida 32399, and a copy provided to Martin S. Friedman, Esquire, Rose, Sundstrom & Bentley, LLP, Sanlando Center, 2180 W. State Road 434, Suite 2118, Longwood, Florida 32779, no later than thirty (30) days after the last date this Notice was mailed or published, whichever is later.

AFFIDAVIT OF MAILING

STATE OF FLORIDA

COUNTY OF SEMINOLE

BEFORE ME, the undersigned authority, authorized to administer oaths and take acknowledgments, personally appeared MICHELE PARKS, who, after being duly sworn on oath, did depose on oath and say that she is the legal assistant to Martin S. Friedman, Esquire, attorney for Utilities, Inc. of Florida, and that on May 16, 2007, she did send by regular U.S. mail, a copy of the notice attached hereto to each of the utilities, governmental bodies, agencies, or municipalities, in accordance with the list provided by the Florida Public Service Commission, which is also attached hereto.

FURTHER AFFIANT SAYETH NAUGHT.

MICHELE PARKS

Sworn to and subscribed before me this day of May, 2007, by Michele Parks, who is personally known to me.

Trina L. Collins
Commission # DD290253
Expires February 12, 2008
Bonded Tow February 10, 800-385-7009

Print Name

NOTARY PUBLIC

My Commission Expires:

NOTICE OF APPLICATION TO AMEND WATER CERTIFICATE

Pursuant to Section 367.045, Florida Statutes, and Rule 25-30.030, Florida Administrative Code, notice is hereby given on May 16, 2007, by Utilities, Inc. of Florida, 200 Weathersfield Avenue, Altamonte Springs, Florida 32714, of its "Quick Take" Application for amendment to Water Certificate No. 278-W for the following described territory in Seminole County, Florida:

Philips

Township 20 South, Range 30 East

Sections 3 & 4

From a Point of Beginning located at the Southeast corner of the Northeast ¼ of Section 4 run North 9°0'48" East a distance of 204.9 feet to a point located on the shoreline of Amory Lake; thence run Northeasterly along the meandering shoreline of said lake to a point located 429.5 feet due North and 449.8 feet due East of the Southwest corner of the Northwest ¼ of Section 3; thence run South 26°39'12" East a distance of 154.2 feet; thence run South 13°46'21" East a distance of 302.8 feet; thence run South 45°9'5" West a distance of 330.2 feet to a point located on the shoreline of East Crystal Lake; thence run Southwesterly along the meandering shoreline of said lake to a point located South 1°43'23" West a distance of 770.7 feet from the Southeast corner of the Northeast ¼ of Section 4; thence continue along the shoreline of East Crystal Lake North 35°56'35" West a distance of 271.2 feet; thence run North 14°34'21" West a distance of 56.6 feet; thence run North 11°46'51" East a distance of 59.7 feet; thence run North 27°3'12" East a distance of 368.6 feet; thence run North 8°8'11" East a distance of 117.2 feet to the Point of Beginning.

Commence from the Southeast corner of the Northwest ¼ of the Southeast ¼ of Section 4 run due East 28.7 feet to the Point of Beginning; thence run due South 623.8 feet; thence run South 89°21'9" East a distance of 164.6 feet; thence run South 0°12'59" West a distance of 517.5 feet; thence run South 89°26'38" West a distance of 212.6 feet; thence run due North a distance of 983.3 feet; thence run North 89°2'46" West a distance of 117.9 feet; thence run North 7°49'0" West a distance of 115.7 feet; thence run North 88°18'12" East a distance of 189.1 feet to the Point of Beginning.

Objections must be in writing and filed with the Office of Commission Clerk, Florida Public Service Commission, 2540 Shumard Oak Boulevard, Tallahassee, Florida 32399, and a copy provided to Martin S. Friedman, Esquire, Rose, Sundstrom & Bentley, LLP, Sanlando Center, 2180 W. State Road 434, Suite 2118, Longwood, Florida 32779, no later than thirty (30) days after the last date this Notice was mailed or published, whichever is later.

LIST OF WATER AND WASTEWATER UTILITIES IN SEMINOLE COUNTY (VALID FOR 60 DAYS) 05/10/2007 - 07/08/2007

UTILITY NAME		<u>MANAGER</u>
	SEMINOLE COUNTY	
ALAFAYA UTILITIES, INC. (SU445) 200 WEATHERSFIELD AVENUE ALTAMONTE SPRINGS, FL 32714-4027		PATRICK C. FLYNN (407) 869-1919
AQUA UTILITIES FLORIDA, INC. (WS886) 762 WEST LANCASTER AVENUE BRYN MAWR, PA 19010-3402		KATHY L. PAPE (610) 645-1142
CWS COMMUNITIES LP D/B/A PALM VALI 3700 PALM VALLEY CIRCLE OVIEDO, FL 32765-4904	LEY UTILITIES (WS832)	SANDY SEYFFART (407) 365-6651
SANLANDO UTILITIES CORPORATION (W 200 WEATHERSFIELD AVENUE ALTAMONTE SPRINGS, FL 32714-4027	⁷ S397)	PATRICK C. FLYNN (407) 869-1919
UTILITIES, INC. OF FLORIDA (WS251) 200 WEATHERSFIELD AVENUE ALTAMONTE SPRINGS, FL 32714-4027		PATRICK C. FLYNN (407) 869-1919
UTILITIES, INC. OF LONGWOOD (SU761) 200 WEATHERSFIELD AVENUE		PATRICK C. FLYNN (407) 869-1919

ALTAMONTE SPRINGS, FL 32714-4027

LIST OF WATER AND WASTEWATER UTILITIES IN SEMINOLE COUNTY (VALID FOR 60 DAYS) 05/10/2007 - 07/08/2007

UTILITY NAME

MANAGER

GOVERNMENTAL AGENCIES

CITY MANAGER, CITY OF CASSELBERRY 95 TRIPLET LAKE DRIVE CASSELBERRY, FL 32707-3399

CLERK, BOARD OF COUNTY COMMISSIONERS, SEMINOLE COUNTY P. O. DRAWER C SANFORD, FL 32772-0659

DEP CENTRAL DISTRICT 3319 MAGUIRE BLVD., SUITE 232 ORLANDO, FL 32803-3767

EAST CENTRAL FLORIDA PLANNING COUNCIL 631 NORTH WYMORE ROAD, SUITE 100 MAITLAND, FL 32751

MAYOR, CITY OF ALTAMONTE SPRINGS 225 NEWBURYPORT AVENUE ALTAMONTE SPRINGS, FL 32701-3642

MAYOR, CITY OF LAKE MARY P. O. BOX 958445 LAKE MARY, FL 32795-8445

MAYOR, CITY OF LONGWOOD 175 WEST WARREN AVENUE LONGWOOD, FL 32750-4107

MAYOR, CITY OF OVIEDO 400 ALEXANDRIA BLVD. OVIEDO, FL 32765-6770

MAYOR, CITY OF SANFORD P. O. BOX 1788 SANFORD, FL 32772-1788

MAYOR, CITY OF WINTER SPRINGS 1126 EAST S. R. 434 WINTER SPRINGS, FL 32708-2715

ST.JOHNS RIVER WTR MANAGEMENT DISTRICT P.O. BOX 1429 PALATKA, FL 32178-1429

LIST OF WATER AND WASTEWATER UTILITIES IN SEMINOLE COUNTY (VALID FOR 60 DAYS) 05/10/2007 - 07/08/2007

UTILITY NAME

MANAGER

STATE OFFICIALS

STATE OF FLORIDA PUBLIC COUNSEL C/O THE HOUSE OF REPRESENTATIVES THE CAPITOL TALLAHASSEE, FL 32399-1300

OFFICE OF COMMISSION CLERK FLORIDA PUBLIC SERVICE COMMISSION 2540 SHUMARD OAK BOULEVARD TALLAHASSEE, FL 32399-0850

EXHIBIT "I"

(AFFIDAVIT OF NOTICE TO PROPERTY OWNERS)

AFFIDAVIT OF MAILING

STATE OF FLORIDA

COUNTY OF SEMINOLE

Before me, the undersigned authority, authorized to administer oaths and take acknowledgments, personally appeared WADA Copyla, who, after being duly sworn on oath, did depose on oath and say that she is the State for Utilities, Inc. of Florida, and that on May 25, 2007, she did send by regular U.S. mail, a copy of the notice attached hereto to each of the property owners in the proposed territory.

FURTHER AFFIANT SAYETH NAUGHT.

(Printed Name)

Sworn to and subscribed before me this 25th day of May, 2007, by and colour, who is personally known to me.

ANN M. RAPONI
NOTARY PUBLIC-STATE OF FLORIDA
COMMISSION # DD450231
EXPIRES 7/12/2009
BONDED THRU 1-888-NOTARY1

Print Name NOTARY PUBLIC

My Commission Expires:

NOTICE OF APPLICATION TO AMEND WATER CERTIFICATE

Pursuant to Section 367.045, Florida Statutes, and Rule 25-30.030, Florida Administrative Code, notice is hereby given on May 18, 2007, by Utilities, Inc. of Florida, 200 Weathersfield Avenue, Altamonte Springs, Florida 32714, of its "Quick Take" Application for amendment to Water Certificate No. 278-W for the following described territory in Seminole County, Florida:

Philips

Township 20 South, Range 30 East

Sections 3 & 4

From a Point of Beginning located at the Southeast corner of the Northeast ¼ of Section 4 run North 9°0'48" East a distance of 204.9 feet to a point located on the shoreline of Amory Lake; thence run Northeasterly along the meandering shoreline of said lake to a point located 429.5 feet due North and 449.8 feet due East of the Southwest corner of the Northwest ¼ of Section 3; thence run South 26°39'12" East a distance of 154.2 feet; thence run South 13°46'21" East a distance of 302.8 feet; thence run South 45°9'5" West a distance of 330.2 feet to a point located on the shoreline of East Crystal Lake; thence run Southwesterly along the meandering shoreline of said lake to a point located South 1°43'23" West a distance of 770.7 feet from the Southeast corner of the Northeast ¼ of Section 4; thence continue along the shoreline of East Crystal Lake North 35°56'35" West a distance of 271.2 feet; thence run North 14°34'21" West a distance of 56.6 feet; thence run North 11°46'51" East a distance of 59.7 feet; thence run North 27°3'12" East a distance of 368.6 feet; thence run North 8°8'11" East a distance of 117.2 feet to the Point of Beginning.

Commence from the Southeast corner of the Northwest ¼ of the Southeast ¼ of Section 4 run due East 28.7 feet to the Point of Beginning; thence run due South 623.8 feet; thence run South 89°21'9" East a distance of 164.6 feet; thence run South 0°12'59" West a distance of 517.5 feet; thence run South 89°26'38" West a distance of 212.6 feet; thence run due North a distance of 983.3 feet; thence run North 89°2'46" West a distance of 117.9 feet; thence run North 7°49'0" West a distance of 115.7 feet; thence run North 88°18'12" East a distance of 189.1 feet to the Point of Beginning.

Objections must be in writing and filed with the Office of Commission Clerk, Florida Public Service Commission, 2540 Shumard Oak Boulevard, Tallahassee, Florida 32399, and a copy provided to Martin S. Friedman, Esquire, Rose, Sundstrom & Bentley, LLP, Sanlando Center, 2180 W. State Road 434, Suite 2118, Longwood, Florida 32779, no later than thirty (30) days after the last date this Notice was mailed or published, whichever is later.

AFFIDAVIT OF MAILING

STATE OF FLORIDA

COUNTY OF SEMINOLE

Before me, the undersigned authority, authorized to administer oaths and take acknowledgments, personally appeared ward Copley, who, after being duly sworn on oath, did depose on oath and say that she is the Sagh Ass. for Utilities, Inc. of Florida, and that on May 95, 2007, she did send by regular U.S. mail, a copy of the notice attached hereto to each of the property owners in the proposed territory.

FURTHER AFFIANT SAYETH NAUGHT.

(Printed Name)

Sworn to and subscribed before me this ____ day of May, 2007, by who is personally known to me.

Print Name Ann M Rapon

NOTARY PUBLIC

My Commission Expires:

ANN M. RAPONI
NOTARY PUBLIC - STATE OF FLORIDA
COMMISSION # DD450231
EXPIRES 7/12/2009
BONDED THRU 1-888-NOTARY1

NOTICE OF APPLICATION TO AMEND WATER CERTIFICATE

Pursuant to Section 367.045, Florida Statutes, and Rule 25-30.030, Florida Administrative Code, notice is hereby given on May 18, 2007, by Utilities, Inc. of Florida, 200 Weathersfield Avenue, Altamonte Springs, Florida 32714, of its "Quick Take" Application for amendment to Water Certificate No. 278-W for the following described territory in Seminole County, Florida:

Crystal Lake

Township 20 South, Range 30 East

Section 3

Commence from the Northwest corner of Section 3 and run due East 845.4 feet and due South 335.1 feet to the Point of Beginning; thence run North 89°46'12" East a distance of 233.2 feet; thence run North 0°4'11" East a distance of 164.8 feet; thence run South 89°31'42" West a distance of 232 feet; thence run South 0°30'27" West a distance of 164.2 feet to the Point of Beginning.

Commence from the Northwest corner of Section 3 and run due South 1,369.9 feet and due East 723.7 feet to the Point of Beginning; thence run North 61°24'44" East a distance of 112.6 feet; thence run North 46°6'15" East a distance of 73.4 feet; thence run North 34°35'16" East a distance of 43.6 feet; thence run North 17°4'52" East a distance of 130.6 feet; thence run North 42°29'6" East a distance of 371.1 feet; thence run South 46°3'28" East a distance of 191.6 feet to a point located on the shoreline of De Forest Lake; thence run Southwesterly along the meandering shoreline of said lake to a point located 1,517 feet due South and 800.9 feet dues East of the Northwest corner of Section 3; thence run North 27°41'4" West a distance of 166.3 feet to the Point of Beginning.

Objections must be in writing and filed with the Office of Commission Clerk, Florida Public Service Commission, 2540 Shumard Oak Boulevard, Tallahassee, Florida 32399, and a copy provided to Martin S. Friedman, Esquire, Rose, Sundstrom & Bentley, LLP, Sanlando Center, 2180 W. State Road 434, Suite 2118, Longwood, Florida 32779, no later than thirty (30) days after the last date this Notice was mailed or published, whichever is later.

AFFIDAVIT OF MAILING

STATE OF FLORIDA

COUNTY OF SEMINOLE

Before me, the undersigned authority, authorized to administer oaths and take acknowledgments, personally appeared <u>Wanda Copyy</u>, who, after being duly sworn on oath, did depose on oath and say that she is the <u>Shape so</u> for Utilities, Inc. of Florida, and that on May, 2007, she did send by regular U.S. mail, a copy of the notice attached hereto to each of the property owners in the proposed territory.

FURTHER AFFIANT SAYETH NAUGHT.

(Printed Name)

Sworm to and subscribed before me this 25th day of May, 2007, by who is personally known to me.

Print Name Ann M Paponi

NOTARY PUBLIC

My Commission Expires:

ANN M. RAPON.
NOTARY PUBLIC - STATE OF FLORIDA
COMMISSION # DD450231
EXPIRES 7/12/2009
BONDED THRU 1-888-NOTARY1

NOTICE OF APPLICATION TO AMEND WATER CERTIFICATE

Pursuant to Section 367.045, Florida Statutes, and Rule 25-30.030, Florida Administrative Code, notice is hereby given on May 18, 2007, by Utilities, Inc. of Florida, 200 Weathersfield Avenue, Altamonte Springs, Florida 32714, of its "quick take" application for amendment to Water Certificate No. 278-W for the following described territory in Seminole County, Florida:

Oakland Shores

Township 21 South, Range 29 East

Section 24

Parcel 1

Commence from the Southwest corner of the Southeast ¼ of the Southeast ¼ of Section 24 and run North 1°36′44" West a distance of 181.6 feet to the Point of Beginning; thence run North 89°24′59" East a distance of 287.6 feet; thence run South 0°4′52" East a distance of 90.6 feet; thence run North 89°38′33" West a distance of 274 feet; thence run North 9°4′5" West a distance of 87.1 feet to the Point of Beginning.

Parcel 2

Commence from the Southwest corner of the Southeast $\frac{1}{4}$ of the Southeast $\frac{1}{4}$ of Section 24 and run North 3°8'17" West a distance of 615.8 feet to the Point of Beginning; thence run South 89°47'27" East a distance of 343.5 feet; thence run due North a distance of 160.2 feet; thence run South 89°45'8" West a distance of 349.1 feet; thence run South 2°2'3" East a distance of 157.5 feet to the Point of Beginning.

Objections must be in writing and filed with the Office of Commission Clerk, Florida Public Service Commission, 2540 Shumard Oak Boulevard, Tallahassee, Florida 32399, and a copy provided to Martin S. Friedman, Esquire, Rose, Sundstrom & Bentley, LLP, Sanlando Center, 2180 W. State Road 434, Suite 2118, Longwood, Florida 32779, no later than thirty (30) days after the last date this Notice was mailed or published, whichever is later.

EXHIBIT "J" (AFFIDAVIT OF PUBLICATION)

HERITAGE FLORIDA JEWISH NEWS

Published Weekly FERN PARK, SEMINOLE COUNTY, FLORIDA

STATE OF FLORIDA **COUNTY OF SEMINOLE**

Before the undersigned authority personally appeared Jeffrey Gaeser, who on oath says he is the publisher of the HERITAGE Florida Jewish News, a weekly newspaper published at Fern Park in Seminole County, Florida, that the attached copy of advertisement, being a

Notice of Application to Amend Water Certificate

in the matter of

Crystal Lake

In the Circuit Court, was published in said newspaper in the issues of

May 25, 2007

Affiant further says that the said HERITAGE Florida Jewish Newspaper is a newspaper published at Fern Park, in said Seminole County, Florida, and that the said newspaper has heretofore been continuously published in said Seminole County, Florida, each week and has been entered as periodical matter at the post office in Lake Mary in said Seminole County, Florida, for a period of I year next preceding the first publication of the attached copy of advertisement; and Affiant further says that he has neither paid nor promised any person, firm or corporation any discount, rebate, commission or refund for the purpose of securing this advertisement for publication in the said newspaper.

25th May Sworn to and subscribed before me this 2007 day of Name of Notary typed printed or stamped Signature of Notary WAYNE K GRAY MY COMMISSION # DD572971 Personally known or produced identification TO FLORE EXPIRES: July 11, 2010 Type of identification produced Florida Notary Service.com (407) 398-0153

Signature of Affiant

NOTICE OF APPLICATION TO AMEND WATER CERTIFICATE

Pursuant to Section 367.045 Florida Statutes, and Rule 25-30.030. Florida Administrative Code, notice is hereby given on May 25, 2007, by Utilities, Inc. of Florida, 200 Weathersfield Avenue, Altamonte Springs, Florida 32714, of its "quick take" application for amendment to Water Certificate No. 278-W for the described territory in County, Florida:

Crystal Lake

Township 20 South, Range 30 **Fast**

Section 3

Commence from the Northwest corner of Section 3 and run due East 845.4 feet and due South 335.1 feet to the Point of Beginning; thence run North 89°46'12" East a distance of 233.2 feet; thence run North 0°4'11" East a distance of 164.8 feet; thence run South 89°31'42" West a distance of 232 feet; thence run South 0°30'27" West a distance of 164.2 feet to the Point of Be-

ginning. Commence from the Northwest corner of Section 3 and run due South 1,369.9 feet and due East 723.7 feet to the Point of Beginning; thence run North 61°24'44" East a distance of 112.6 feet; thence run North 46°6'15" East a distance of 73.4 feet; thence run North 34°35'16" East a distance of 43.6 feet; thence run North 17°4'52" East a distance of 130.6 feet; thence run North 42°29'6" East a distance of 371.1 feet; thence run South 46°3'28" East a distance of 191.6 feet to a point located on the shoreline of De Forest Lake; thence run Southwesterly along the meandering shoreline of said lake to a point located 1,517 feet due South and 800.9 feet due East of the Northwest corner of Section 3; thence run North 27°41'4" West a distance of 166.3 feet to the Point of Be-

ginning. Objections must be in writing and filed with the Office of Commission Clerk, Florida Public Service Commission, 2540 Shumard Oak Boulevard, Tallahassee, Florida 32399, and a copy provided to Martin S. Friedman, Esquire. Rose, Sundstrom & Bentley, LLP, Sanlando Center, 2180 W. State Road 434, Suite 2118, Longwood, Florida 32779, no later than thirty (30) days after the last date this Notice was mailed or published. whichever is later

May 25, 2007

L5499

HERITAGE FLORIDA JEWISH NEWS

Published Weekly FERN PARK, SEMINOLE COUNTY, FLORIDA

STATE OF FLORIDA **COUNTY OF SEMINOLE**

Before the undersigned authority personally appeared Jeffrey Gaeser, who on oath says he is the publisher of the HERITAGE Florida Jewish News, a weekly newspaper published at Fern Park in Seminole County, Florida, that the attached copy of advertisement, being a

Notice of Application to Amend Water Certificate

in the matter of

Oakland Shores

In the Circuit Court, was published in said newspaper in the issues of

May 25, 2007

Affiant further says that the said HERITAGE Florida Jewish Newspaper is a newspaper published at Fern Park, in said Seminole County, Florida, and that the said newspaper has heretofore been continuously published in said Seminole County, Florida, each week and has been entered as periodical matter at the post office in Lake Mary in said Seminole County, Florida, for a period of 1 year next preceding the first publication of the attached copy of advertisement; and Affiant further says that he has neither paid nor promised any person, firm or corporation any discount, rebate, commission or refund for the purpose of securing this advertisement for publication in the said newspaper.


day of

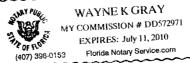
25th

Name of Notary typed printed or stamped

Sworn to and subscribed before me this

Personally known Vor produced identification Type of identification produced





NOTICE OF APPLICATION TO AMEND WATER CERTIFICATE

Pursuant to Section 367.045, Florida Statutes, and Rule 25-30.030, Florida Administrative Code, notice is hereby given on May 25, 2007, by Utilities, Inc. of Florida, 200 Weathersfield Avenue, Altamonte Springs, Florida 32714, of its "quick take" application for amendment to Water Certificate No. 278-W for the following described territory in County, Florida:

Oakland Shore Township 21 South, Range 29

Section 24 Parcel 1

Commence from the Southwest corner of the Southeast 1/4 of the Southeast 1/4 of Section 24 and run North 1°36'44" West a distance of 181.6 feet to the Point of Beginning; thence run North 89°24'59" East a dis-tance of 287.6 feet; thence run South 0°4'52" East a distance of 90.6 feet; thence run North 89°38'33" West a distance of 274 feet; thence run North 9°4'5" West a distance of 87.1 feet to the Point of Beginning. Parcel 2

Commence from the Southwes corner of the Southeast 1/4 of the Southeast 1/4 of Section 24 and run North 3°8'17" West a distance of 615.8 feet to the Point of Beginning; thence run South 89°47'27" East a distance of 343.5 feet; thence run due North a distance of 160.2 feet; thence run South 89°45'8' West a distance of 349.1 feet; thence run South 2°2'3" East a distance of 157.5feet to the

Point of Beginning.
Objections must be in writing and filed with the Office of Commission Clerk, Florida Public Service Commission, 2540 Shumard Oak Boulevard. Tallahassee, 32399, and a copy provided to Martin S. Friedman, Esquire, Rose, Sundstrom & Bentley, LLP, Sanlando Center, 2180 W. State Road 434. Suite 2118, Longwood, Florida 32779, no later than thirty (30) days after the last date this Notice was mailed or published,

May 25, 2007

L5502

HERITAGE FLORIDA JEWISH NEWS

Published Weekly FERN PARK, SEMINOLE COUNTY, FLORIDA

STATE OF FLORIDA COUNTY OF SEMINOLE

Before the undersigned authority personally appeared Jeffrey Gaeser, who on oath says he is the publisher of the *IHERITAGE Florida Jewish News*, a weekly newspaper published at Fern Park in Seminole County, Florida, that the attached copy of advertisement, being a

Notice of Application to Amend Water Certificate

in the matter of

Philips

In the Circuit Court, was published in said newspaper in the issues of

May 25, 2007

Type of identification produced

Affiant further says that the said HERITAGE Florida Jewish Newspaper is a newspaper published at Fern Park, in said Seminole County, Florida, and that the said newspaper has heretofore been continuously published in said Seminole County, Florida, each week and has been entered as periodical matter at the post office in Lake Mary in said Seminole County, Florida, for a period of 1 year next preceding the first publication of the attached copy of advertisement; and Affiant further says that he has neither paid nor promised any person, firm or corporation any discount, rebate, commission or refund for the purpose of securing this advertisement for publication in the said newspaper.

Signature of Affiant

Name of Notary typed printed or stamped

Personally known or produced identification

Name of Notary typed printed or stamped

WAYNE K GRAY
MY COMMISSION # DD572971

EXPIRES: July 11, 2010
(407) 398-0153

EXPIRES: July 11, 2010
Florida Notary Service.com

NOTICE OF APPLICATION TO AMEND WATER CERTIFICATE

Pursuant to Section 367.045, Florida Statutes, and Rule 25-30,030, Florida Administrative Code, notice is hereby given on May 25, 2007, by Utilities, Inc. of Florida, 200 Weathersfield Avenue,

Altamonte Springs, Florida 32714, of its "quick take" application for amendment to Water Certificate No. 278-W for the following described territory in Serninole County, Florida:

Philips

Township 20 South, Range 30

Sections 3 & 4

From a Point of Beginning lo-cated at the Southeast corner of the Northeast 1/4 of Section 4 run North 9°0'48" East a distance of 204.9 feet to a point located on the shoreline of Amory Lake; thence run Northeasterly along the mean-dering shoreline of said lake to a point located 429.5 feet due North and 449.8 feet due East of the Southwest corner of the Northwest 1/4 of Section 3; thence run South 26°39'12" East a distance of 154.2 feet; thence run South 13°46'21' East a distance of 302.8 feet; thence run South 45°9'5" West a distance of 330.2 feet to a point located on the shoreline of East Crystal Lake; thence run Southwesterly along the meandering shoreline of said lake to a point located South 1°43'23" West a distance of 770.7 feet from the Southeast corner of the Northeast 1/4 of Section 4; thence continue along the shoreline of East Crystal Lake North 35°56'35' West a distance of 271.2 feet; thence run North 14°34'21' West a distance of 56.6 feet; thence run North 11°46'51 East a distance of 59.7 feet; thence run North 27°3'12' East a distance of 368.6 feet; thence run North 8°8'11" East a distance of 117.2 feet to the Point of Beginning.
Commence from the Southeast

corner of the Northwest 1/4 of the Southeast 1/4 of Section 4 run due East 28.7 feet to the Point of Beginning; thence run due South 623.8 feet; thence run South 89°21'9" East a distance of 164.6 feet; thence run South 0°12'59" West a distance of 517.5 feet; thence run South 89°26'38" West a distance of 212.6 feet; thence run due North a distance of 983.3 feet; thence run North 89°2'46" West a distance of 117.9 feet; thence run North 7°49'0" West a distance of 115.7 feet; thence run North 88°18'12" East a dis-tance of 189.1 feet to the Point of Beginning.

Olbections must be in writing and filed with the Office of Commission Clerk, Florida Public Service Commission, 2540 Shumard Oak Boulevard, Tallahassee, Florida 32399, and a copy provided to Martin S. Friedman, Esquire, Rose, Sundstrom & Bentley, LLP, Sanlando Center, 2180 W. State Road 434, Suite 2118, Longwood, Florida 32779, no later than thirty (30) days after the last date this Notice was mailed or published, whichever is later.

May 25, 2007