

**Annual Reporting for High-Cost Recipients  
47 C.F.R. §54.313(h)**



4001 Rodney Parham Drive • Little Rock, Arkansas 72212  
(501) 748-7000

**REDACTED FOR PUBLIC INSPECTION**

June 23, 2016

Ms. Carlotta S. Stauffer , Commission Clerk  
Florida Public Service Commission  
2540 Shumard Oak Boulevard  
Tallahassee, FL 32399-0850

RE: Docket No. 160119-TP, Annual Certifications Related to Eligible Telecommunications Carriers (ETC) Use of the Federal Universal Support, WC Docket No. 14-58

Pursuant to Section 54.313 and 54.422 of the Federal Communications Commission's rules, all reports pursuant to this section shall be filed with the FCC, Universal Service Administrative Company (USAC) and relevant state commissions. I have enclosed a copy of the 2016 annual report and certification that has been filed with the Administrator for the following:

SAC 210336 - Windstream Florida, Inc.

This filing contains a redacted (200) Service Outage Reporting (Voice) form. The information that was redacted is considered Confidential by the FCC and would cause Windstream to reveal proprietary information and trade secrets and cause damage to its competitive position.

This filing contains redacted forms (330) Unfulfilled Broadband Service Requests and (710) Company Broadband Service Price Offerings. Windstream does not make this information available to the public in the format required by this report. Release of this data would be detrimental to Windstream as it would provide other broadband providers servicing these areas a competitive advantage.

Should you have any questions, please contact me via email at [jeff.l.heacox@windstream.com](mailto:jeff.l.heacox@windstream.com) or by phone at 501-748-5390.

Sincerely,

/s/ Jeff Heacox

Jeff Heacox  
Staff Manager Regulatory Compliance

Enclosures

**FCC Form 481 - Carrier Annual Reporting  
Data Collection Form**FCC Form 481  
OMB Control No. 3060-0986/OMB Control No. 3060-0819  
July 2013

<010> Study Area Code	210336
<015> Study Area Name	WINDSTREAM FL
<020> Program Year	2017
<030> Contact Name: Person USAC should contact with questions about this data	Jeff Heacox
<035> Contact Telephone Number: Number of the person identified in data line <030>	5017485390 ext.
<039> Contact Email Address: Email of the person identified in data line <030>	jeff.l.heacox@windstream.com
Form Type	54.313 and 54.422

<b>(100) Service Quality Improvement Reporting Data Collection Form</b>	FCC Form 481 OMB Control No. 3060-0986/OMB Control No. 3060-0819 July 2013
---	--

<010>	Study Area Code	210336
<015>	Study Area Name	WINDSTREAM FL
<020>	Program Year	2017
<030>	Contact Name - Person USAC should contact regarding this data	Jeff Heacox
<035>	Contact Telephone Number - Number of person identified in data line <030>	5017485390 ext.
<039>	Contact Email Address - Email Address of person identified in data line <030>	jeff.l.heacox@windstream.com

<110>	Has your company received its ETC certification from the FCC?	(yes / no) <input type="radio"/> <input checked="" type="radio"/>
<111>	If your answer to Line <110> is yes, do you have an existing §54.202(a) "5 year plan" filed with the FCC?	(yes / no) <input type="radio"/> <input type="radio"/>

If your answer to Line <111> is yes, please file a progress report, on line <112> delineating the status of your company's existing § 54.202(a) "5 year plan" on file with the FCC, as it relates to your provision of voice telephony service.

<112> Attach Five-Year Service Quality Improvement Plan or, in subsequent years, your annual progress report filed pursuant to 47 C.F.R. § 54.313(a)(1). If your company is a CETC which only receives frozen support, your progress report is only required to address voice telephony service.

Name of Attached Document

Please select the appropriate responses below (Yes, No, Not Applicable) to confirm that the attached document(s), on line 112, contains a progress report on its five-year service quality improvement plan pursuant to §54.202(a). The information shall be submitted at the wire center level or census block as appropriate.

- <113> Maps detailing progress towards meeting plan targets
- <114> Report how much universal service (USF) support was received
- <115> How much (USF) was used to improve service quality and how support was used to improve service quality
- <116> How much (USF) was used to improve service coverage and how support was used to improve service coverage
- <117> How much (USF) was used to improve service capacity and how support was used to improve service capacity
- <118> Provide an explanation of network improvement targets not met in the prior calendar year.




**(300) Unfulfilled Service Request  
Data Collection Form**

FCC Form 481  
OMB Control No. 3060-0986/OMB Control No. 3060-0819  
July 2013

<010> Study Area Code	210336
<015> Study Area Name	WINDSTREAM FL
<020> Program Year	2017
<030> Contact Name - Person USAC should contact regarding this data	Jeff Heacox
<035> Contact Telephone Number - Number of person identified in data line <030>	5017485390 ext.
<039> Contact Email Address - Email Address of person identified in data line <030>	jeff.l.heacox@windstream.com

<300> Unfulfilled service request (voice)   
210336FL310.pdf

<310> Detail on attempts (voice)

Name of Attached Document

<320> Unfulfilled service request (broadband)   
210336FL330.pdf

<330> Detail on attempts (broadband)

Name of Attached Document

(400) Number of Complaints per 1,000 customers  
Data Collection Form

FCC Form 481  
OMB Control No. 3060-0986/OMB Control No. 3060-0819  
July 2013

<010>	Study Area Code	210336	
<015>	Study Area Name	WINDSTREAM FL	
<020>	Program Year	2017	
<030>	Contact Name - Person USAC should contact regarding this data	Jeff Heacox	
<035>	Contact Telephone Number - Number of person identified in data line <030>	5017485390 ext.	
<039>	Contact Email Address - Email Address of person identified in data line <030>	jeff.l.heacox@windstream.com	
<400>	Select from the drop-down list to indicate how you would like to report voice complaints (zero or greater) for voice telephony service in the prior calendar year for each service area in which you are designated an ETC for any facilities you own, operate, lease, or otherwise utilize.	Offered only fixed voice	
<410>	Complaints per 1000 customers for fixed voice	28.7	
<420>	Complaints per 1000 customers for mobile voice		
<430>	Select from the drop-down list to indicate how you would like to report end-user customer complaints (zero or greater) for broadband service in the prior calendar year for each service area in which you are designated an ETC for any facilities you own, operate, lease, or otherwise utilize.	Offered only fixed broadband	
<440>	Complaints per 1000 customers for fixed broadband	21.09	
<450>	Complaints per 1000 customers for mobile broadband		

**(500) Compliance With Service Quality Standards and Consumer Protection Rules**  
**Data Collection Form**

FCC Form 481  
OMB Control No. 3060-0986/OMB Control No. 3060-0819  
July 2013

<010>	Study Area Code	210336
<015>	Study Area Name	WINDSTREAM FL
<020>	Program Year	2017
<030>	Contact Name - Person USAC should contact regarding this data	Jeff Heacox
<035>	Contact Telephone Number - Number of person identified in data line <030>	5017485390 ext.
<039>	Contact Email Address - Email Address of person identified in data line <030>	jeff.l.heacox@windstream.com
<500>	Certify compliance with applicable service quality standards and consumer protection rules	Yes
<510>	Descriptive document for Service Quality Standards & Consumer Protection Rules Compliance	210336FL510.pdf

**(600) Functionality in Emergency Situations  
Data Collection Form**

FCC Form 481

OMB Control No. 3060-0986/OMB Control No. 3060-0819

July 2013

<010> Study Area Code	210336
<015> Study Area Name	WINDSTREAM FL
<020> Program Year	2017
<030> Contact Name - Person USAC should contact regarding this data	Jeff Heacox
<035> Contact Telephone Number - Number of person identified in data line <030>	5017485390 ext.
<039> Contact Email Address - Email Address of person identified in data line <030>	jeff.l.heacox@windstream.com
<600> Certify compliance regarding ability to function in emergency situations	Yes
<610> Descriptive document for Functionality in Emergency Situations	210336FL610.pdf







**(900) Tribal Lands Reporting  
Data Collection Form**

FCC Form 481  
OMB Control No. 3060-0986/OMB Control No. 3060-0819  
July 2013

<010> Study Area Code	210336
<015> Study Area Name	WINDSTREAM FL
<020> Program Year	2017
<030> Contact Name - Person USAC should contact regarding this data	Jeff Heacox
<035> Contact Telephone Number - Number of person identified in data line <030>	5017485390 ext.
<039> Contact Email Address - Email Address of person identified in data line <030>	jeff.l.heacox@windstream.com

<900> Does the filing entity offer tribal land services? (Y/N) No

<910> Tribal Land(s) on which ETC Serves

<920> Tribal Government Engagement Obligation

Name of Attached Document

If your company serves Tribal lands, please select (Yes, No, NA) for each these boxes to confirm the status described on the attached document(s), on line 920, demonstrates coordination with the Tribal government pursuant to § 54.313(a)(9) includes:

- <921> Needs assessment and deployment planning with a focus on Tribal community anchor institutions.
- <922> Feasibility and sustainability planning;
- <923> Marketing services in a culturally sensitive manner;
- <924> Compliance with Rights of way processes
- <925> Compliance with Land Use permitting requirements
- <926> Compliance with Facilities Siting rules
- <927> Compliance with Environmental Review processes
- <928> Compliance with Cultural Preservation review processes
- <929> Compliance with Tribal Business and Licensing requirements.

Select Yes or No or Not Applicable

**(1000) Voice and Broadband Service Rate Comparability  
Data Collection Form**

FCC Form 481

OMB Control No. 3060-0986/OMB Control No. 3060-0819

July 2013

<010>	Study Area Code	210336
<015>	Study Area Name	WINDSTREAM FL
<020>	Program Year	2017
<030>	Contact Name - Person USAC should contact regarding this data	Jeff Heacox
<035>	Contact Telephone Number - Number of person identified in data line <030>	5017485390 ext.
<039>	Contact Email Address - Email Address of person identified in data line <030>	jeff.l.heacox@windstream.com

<1000> Voice services rate comparability certification Yes

<1010> Attach detailed description for voice services rate comparability compliance 210336FL1010.pdf

---

Name of Attached Document

<1020> Broadband comparability certification Yes - Pricing is no more than the most recent applicable benchmark announced by the Wireline Competition Bureau

<1030> Attach detailed description for broadband comparability compliance 210336FL1030.pdf

---

Name of Attached Document

<b>(1100) No Terrestrial Backhaul Reporting Data Collection Form</b>	FCC Form 481 OMB Control No. 3060-0986/OMB Control No. 3060-0819 July 2013
--	--

<010>	Study Area Code	210336
<015>	Study Area Name	WINDSTREAM FL
<020>	Program Year	2017
<030>	Contact Name - Person USAC should contact regarding this data	Jeff Heacox
<035>	Contact Telephone Number - Number of person identified in data line <030>	5017485390 ext.
<039>	Contact Email Address - Email Address of person identified in data line <030>	jeff.l.heacox@windstream.com

<1100> Certify whether terrestrial backhaul options exist (Y/N)

<1130> Please select the appropriate response (Yes, No, Not Applicable) to confirm the reporting carrier offers broadband service of at least 1 Mbps downstream and 256 kbps upstream within the supported area pursuant to § 54.313(g).

<b>(1200) Terms and Condition for Lifeline Customers</b> <b>Lifeline</b> <b>Data Collection Form</b>	FCC Form 481 OMB Control No. 3060-0986/OMB Control No. 3060-0819 July 2013
--	--

<010>	Study Area Code	210336
<015>	Study Area Name	WINDSTREAM FL
<020>	Program Year	2017
<030>	Contact Name - Person USAC should contact regarding this data	Jeff Heacox
<035>	Contact Telephone Number - Number of person identified in data line <030>	5017485390 ext.
<039>	Contact Email Address - Email Address of person identified in data line <030>	jeff.l.heacox@windstream.com

<1210> Terms & Conditions of Voice Telephony Lifeline Plans	210336FL1210.pdf    Name of Attached Document
---	---

<1220> Link to Public Website	HTTP
-------------------------------	------

“Please check these boxes below to confirm that the attached document(s), on line 1210, or the website listed, on line 1220, contains the required information pursuant to § 54.422(a)(2) annual reporting for ETCs receiving low-income support, carriers must annually report:

- |  |                                     |
|--|-------------------------------------|
| <1221> Information describing the terms and conditions of any voice telephony service plans offered to Lifeline subscribers, | <input checked="" type="checkbox"/> |
|--|-------------------------------------|
- |   |                                     |
|---|-------------------------------------|
| <1222> Details on the number of minutes provided as part of the plan, | <input checked="" type="checkbox"/> |
|---|-------------------------------------|
- |   |                                     |
|---|-------------------------------------|
| <1223> Additional charges for toll calls, and rates for each such plan. | <input checked="" type="checkbox"/> |
|---|-------------------------------------|

<b>(2000) Price Cap Carrier Additional Documentation</b>	FCC Form 481
<b>Data Collection Form</b>	OMB Control No. 3060-0986/OMB Control No. 3060-0819
<i>Including Rate-of-Return Carriers affiliated with Price Cap Local Exchange Carriers</i>	July 2013

<b>&lt;010&gt;</b>	Study Area Code	210336
<b>&lt;015&gt;</b>	Study Area Name	WINDSTREAM FL
<b>&lt;020&gt;</b>	Program Year	2017
<b>&lt;030&gt;</b>	Contact Name - Person USAC should contact regarding this data	Jeff Heacox
<b>&lt;035&gt;</b>	Contact Telephone Number - Number of person identified in data line <030>	5017485390 ext.
<b>&lt;039&gt;</b>	Contact Email Address - Email Address of person identified in data line <030>	jeff.l.heacox@windstream.com

Select the appropriate responses below (Yes, No, Not Applicable) to note compliance as a recipient of Incremental High Cost support, High Cost support to offset access charge reductions, and Connect America Phase II support as set forth in 47 CFR § 54.313(b),(c),(d),(e). The information reported on this form and in the documents attached below is accurate.

**Incremental Connect America Phase I reporting**

<b>&lt;2010&gt;</b> 2nd Year Certification 47 CFR § 54.313(b)(1)(i) - Note that for the July 1 2016 certification, this applies to Round 2 recipients of Incremental Support	<input style="width: 100%;" type="text" value="Yes"/>	
<b>&lt;2011&gt;</b> 3rd Year Certification 47 CFR § 54.313(b)(1)(ii) - Note that for the July 1 2016 certification, this applies to Round 1 recipients of Incremental Support	<input style="width: 100%;" type="text" value="Not Applicable"/>	
<b>&lt;2022&gt;</b> Recipient certifies, representing year two after filing a notice of acceptance of funding pursuant to 54.312(c), that the locations in question are not receiving support under the Broadband Initiatives Program or the Broadband Technology Opportunities Program for projects that will provide broadband with speeds of at least 4 Mbps/1Mbps - 54.313(b)(2)(i). Round 2 recipients only.	<input style="width: 100%;" type="text" value="Yes"/>	
<b>&lt;2023&gt;</b> The attachment on line 2024 includes a statement of the total amount of capital funding expended in the previous year in meeting Connect America Phase I deployment obligations, accompanied by a list of census blocks indicating where funding was spent. This covers year two - 54.313(b)(2)(ii). Round 2 recipients only.	<input style="width: 100%;" type="text" value="Yes"/>	
<b>&lt;2024A&gt;</b> Round 2 Recipient of Incremental Support?	<input style="width: 100%;" type="text" value="Yes"/>	<input style="width: 100%; height: 60px;" type="text" value="210336FL2024.xlsx"/>
<b>&lt;2024B&gt;</b> Attach list of census blocks indicating where funding was spent in year two - 54.313(b)(2)(ii). Round 2 recipients only.	Name of Attached Document Listing Required Information	
<b>&lt;2025A&gt;</b> Round 1 or Round 2 Recipient of Incremental Support?	<input style="width: 100%;" type="text" value="Yes"/>	
<b>&lt;2025B&gt;</b> Attach geocoded Information for Phase I milestone reports (Round 1 for year three and Round 2 for year two) - Connect America Fund , WC Docket 10-90, Report and Order, FCC 13-	Name of Attached Document Listing Required Information	<input style="width: 100%; height: 60px;" type="text" value="210336FL2025.xlsx"/>
<b>&lt;2015&gt;</b> 2016 and future Frozen Support Certification 47 CFR § 54.313(c)(4)	<input style="width: 100%;" type="text" value="No"/>	

**(2000) Price Cap Carrier Additional Documentation (Continued)**

FCC Form 481

**Data Collection Form**

OMB Control No. 3060-0986/OMB Control No. 3060-0819

*Including Rate-of-Return Carriers affiliated with Price Cap Local Exchange Carriers*

July 2013

**Price Cap Carrier Connect America ICC Support {47 CFR § 54.313(d)}**

<2016> Certification support used to build broadband

**Connect America Phase II Reporting {47 CFR § 54.313(e)}**

<2017A> Connect America Fund Phase II recipient?

<2017B> Attach information for Phase II - 54.313(e)(1) - list of geocoded locations already meeting the 54.309 public interest obligations at the end of calendar year 2015 and total amount of Phase II support, if any, the price

Name of Attached Document Listing Required Information

cap carrier used for capital expenditures in 2015.

<2018> Attach the number, names, and addresses of community anchor institutions to which the carrier newly began providing access to broadband service in the preceding calendar year - 54.313(e)(2)(ii)

Name of Attached Document Listing Required Information

<2019> Recipient certifies that it bid on category one telecommunications and Internet access services in response to all FCC Form 470 postings seeking broadband service that meets the connectivity targets for the schools and libraries universal service support program for eligible schools and libraries located within any area in a census block where the carrier is receiving Phase II model-based support, and that such bids were at rates reasonably comparable to rates charged to eligible schools and libraries in urban areas for comparable offerings - 54.313(e)(2)(v)

<2020> Recipient certifies that it offered broadband meeting the requisite public interest obligations specified in §54.309 to 40% of its supported locations in the state on December 31, 2017 - 54.313(e)(3)

<2021> Recipient certifies that it offered broadband meeting the requisite public interest obligations specified in §54.309 to 60% of its supported locations in the state on December 31, 2018 - 54.313(e)(4)

<2026> Recipient certifies that it offered broadband meeting the requisite public interest obligations specified in §54.309 to 80% of its supported locations in the state on December 31, 2019 - 54.313(e)(5)

<2027> Recipient certifies that it offered broadband meeting the requisite public interest obligations specified in §54.309 to 100% of its supported locations in the state on December 31, 2020 - 54.313(e)(6)

<010>	Study Area Code	210336
<015>	Study Area Name	WINDSTREAM FL
<020>	Program Year	2017
<030>	Contact Name - Person USAC should contact regarding this data	Jeff Heacox
<035>	Contact Telephone Number - Number of person identified in data line <030>	5017485390 ext.
<039>	Contact Email Address - Email Address of person identified in data line <030>	jeff.l.heacox@windstream.com

Complete the items below to note compliance with five year service quality plan (pursuant to 47 CFR § 54.202(a)) and, for privately held carriers, ensuring compliance with the financial reporting requirements set forth in 47 CFR § 54.313(f)(2). I further certify that the information reported on this form and in the documents attached below is accurate.

(3009) Progress Report on 5 Year Plan  
Carrier certifies to 54.313(f)(1)(iii)

(3010A) Milestone Certification {47 CFR § 54.313(f)(1)(i)}

(3010B) Please Provide Attachment Name of Attached Document Listing Required Information

(3012A) Community Anchor Institutions {47 CFR § 54.313(f)(1)(ii)}

(3012B) Please Provide Attachment Name of Attached Document Listing Required Information

(3013) Is your company a Privately Held ROR Carrier {47 CFR § 54.313(f)(2)} (Yes/No)

(3014) If yes, does your company file the RUS annual report (Yes/No)

Please check these boxes to confirm that the attached PDF, on line 3017, contains the required information pursuant to § 54.313(f)(2) compliance requires:

(3015) Electronic copy of their annual RUS reports (Operating Report for Telecommunications Borrowers)

(3016) Document(s) with Balance Sheet, Income Statement and Statement of Cash Flows

(3017) If the response is yes on line 3014, attach your company's RUS annual report and all required documentation Name of Attached Document Listing Required Information

(3018) If the response is no on line 3014, is your company audited? (Yes/No)

If the response is yes on line 3018, please check the boxes below to confirm your submission on line 3026 pursuant to § 54.313(f)(2), contains:

(3019) Either a copy of their audited financial statement; or (2) a financial report in a format comparable to RUS Operating Report for Telecommunications Borrowers

(3020) Document(s) for Balance Sheet, Income Statement and Statement of Cash Flows

(3021) Management letter and/or audit opinion issued by the independent certified public accountant that performed the company's financial audit.

If the response is no on line 3018, please check the boxes below to confirm your submission on line 3026 pursuant to § 54.313(f)(2), contains:

(3022) Copy of their financial statement which has been subject to review by an independent certified public accountant; or 2) a financial report in a format comparable to RUS Operating Report for Telecommunications Borrowers

(3023) Underlying information subjected to a review by an independent certified public accountant

(3024) Underlying information subjected to an officer certification.

(3025) Document(s) for Balance Sheet, Income Statement and Statement of Cash Flows

(3026) Attach the worksheet listing required information Name of Attached Document Listing Required Information

<b>(3005) Rate Of Return Carrier Additional Documentation (Continued)</b>	FCC Form 481
Data Collection Form	OMB Control No. 3060-0986/OMB Control No. 3060-0819
	July 2013

<b>&lt;010&gt;</b> Study Area Code	210336
<b>&lt;015&gt;</b> Study Area Name	WINDSTREAM FL
<b>&lt;020&gt;</b> Program Year	2017
<b>&lt;030&gt;</b> Contact Name - Person USAC should contact regarding this data	Jeff Heacox
<b>&lt;035&gt;</b> Contact Telephone Number - Number of person identified in data line <030>	5017485390 ext.
<b>&lt;039&gt;</b> Contact Email Address - Email Address of person identified in data line <030>	jeff.l.heacox@windstream.com

**Financial Data Summary**

(3027) Revenue	
(3028) Operating Expenses	
(3029) Net Income	
(3030) Telephone Plant In Service(TPIS)	
(3031) Total Assets	
(3032) Total Debt	
(3033) Total Equity	
(3034) Dividends	

<010>	Study Area Code	210336
<015>	Study Area Name	WINDSTREAM FL
<020>	Program Year	2017
<030>	Contact Name - Person USAC should contact regarding this data	Jeff Heacox
<035>	Contact Telephone Number - Number of person identified in data line <030>	5017485390 ext.
<039>	Contact Email Address - Email Address of person identified in data line <030>	jeff.l.heacox@windstream.com

**4005 Rural Broadband Experiment**

Authorized Rural Broadband Experiment (RBE) recipients must address the certification for public interest obligations, provide a list of newly served community anchor institutions, and provide a list of locations where broadband has been deployed.

**Public Interest Obligations – FCC 14-98 (paragraphs 26-29, 78)**

Please address Line 4001 regarding compliance with the Commission's public interest obligations. All RBE participants must provide a response to Line 4001.

**4001.** Recipient certifies that it is offering broadband to the identified locations meeting the requisite public interest obligations consistent with the category for which they were selected, including broadband speed, latency, usage capacity, and rates that are reasonably comparable to rates for comparable offerings in urban areas?

**Community Anchor Institutions – FCC 14-98 (paragraph 79)**

**4003a.** RBE participants must provide the number, names, and addresses of community anchor institutions to which they newly deployed broadband service in the preceding calendar year. On this line, please respond (yes – attach new community anchors, no – no new anchors) to indicate whether this list will be provided.

**If yes to 4003A, please provide a response for 4003B.**

**4003b.** Provide the number, names and addresses of community anchor institutions to which the recipient newly began providing access to broadband service in the preceding calendar year. Name of Attached Document Listing Required Information

---

**Broadband Deployment Locations – FCC 14-98 (paragraph 80)**

**4004a.** Attach a list of geocoded locations to which broadband has been deployed as of the June 1st immediately preceding the July 1st filing deadline for the FCC Form 481. Name of Attached Document Listing Required Information

---

**4004b.** Attach evidence demonstrating that the recipient is meeting the relevant public service obligations for the identified locations. Materials must at least detail the pricing, offered broadband speed and data usage allowances available in the relevant geographic area. Name of Attached Document Listing Required Information

---

<b>Certification - Reporting Carrier Data Collection Form</b>	FCC Form 481 OMB Control No. 3060-0986/OMB Control No. 3060-0819 July 2013
---	--

<b>&lt;010&gt;</b>	Study Area Code	210336
<b>&lt;015&gt;</b>	Study Area Name	WINDSTREAM FL
<b>&lt;020&gt;</b>	Program Year	2017
<b>&lt;030&gt;</b>	Contact Name - Person USAC should contact regarding this data	Jeff Heacox
<b>&lt;035&gt;</b>	Contact Telephone Number - Number of person identified in data line <030>	5017485390 ext.
<b>&lt;039&gt;</b>	Contact Email Address - Email Address of person identified in data line <030>	jeff.l.heacox@windstream.com

**TO BE COMPLETED BY THE REPORTING CARRIER, IF THE REPORTING CARRIER IS FILING ANNUAL REPORTING ON ITS OWN BEHALF:**

<b>Certification of Officer as to the Accuracy of the Data Reported for the Annual Reporting for CAF or LI Recipients</b>	
I certify that I am an officer of the reporting carrier; my responsibilities include ensuring the accuracy of the annual reporting requirements for universal service support recipients; and, to the best of my knowledge, the information reported on this form and in any attachments is accurate.	
Name of Reporting Carrier: WINDSTREAM FL	
Signature of Authorized Officer: CERTIFIED ONLINE	Date 06/17/2016
Printed name of Authorized Officer: Tim Loken	
Title or position of Authorized Officer: Director	
Telephone number of Authorized Officer: 5017487442 ext.	
Study Area Code of Reporting Carrier: 210336	Filing Due Date for this form: 07/01/2016
Persons willfully making false statements on this form can be punished by fine or forfeiture under the Communications Act of 1934, 47 U.S.C. §§ 502, 503(b), or fine or imprisonment under Title 18 of the United States Code, 18 U.S.C. § 1001.	

<b>Certification - Agent / Carrier Data Collection Form</b>	FCC Form 481 OMB Control No. 3060-0986/OMB Control No. 3060-0819 July 2013
---	--

<010>	Study Area Code	210336
<015>	Study Area Name	WINDSTREAM FL
<020>	Program Year	2017
<030>	Contact Name - Person USAC should contact regarding this data	Jeff Heacox
<035>	Contact Telephone Number - Number of person identified in data line <030>	5017485390 ext.
<039>	Contact Email Address - Email Address of person identified in data line <030>	jeff.l.heacox@windstream.com

**TO BE COMPLETED BY THE REPORTING CARRIER, IF AN AGENT IS FILING ANNUAL REPORTS ON THE CARRIER'S BEHALF:**

Certification of Officer to Authorize an Agent to File Annual Reports for CAF or LI Recipients on Behalf of Reporting Carrier	
<p>I certify that (Name of Agent) _____ is authorized to submit the information reported on behalf of the reporting carrier. I also certify that I am an officer of the reporting carrier; my responsibilities include ensuring the accuracy of the annual data reporting requirements provided to the authorized agent; and, to the best of my knowledge, the reports and data provided to the authorized agent is accurate.</p>	
Name of Authorized Agent:	
Name of Reporting Carrier:	
Signature of Authorized Officer:	Date:
Printed name of Authorized Officer:	
Title or position of Authorized Officer:	
Telephone number of Authorized Officer:	
Study Area Code of Reporting Carrier:	Filing Due Date for this form:
<small>Persons willfully making false statements on this form can be punished by fine or forfeiture under the Communications Act of 1934, 47 U.S.C. §§ 502, 503(b), or fine or imprisonment under Title 18 of the United States Code, 18 U.S.C. § 1001.</small>	

**TO BE COMPLETED BY THE AUTHORIZED AGENT:**

Certification of Agent Authorized to File Annual Reports for CAF or LI Recipients on Behalf of Reporting Carrier	
<p>I, as agent for the reporting carrier, certify that I am authorized to submit the annual reports for universal service support recipients on behalf of the reporting carrier; I have provided the data reported herein based on data provided by the reporting carrier; and, to the best of my knowledge, the information reported herein is accurate.</p>	
Name of Reporting Carrier:	
Name of Authorized Agent Firm:	
Signature of Authorized Agent or Employee of Agent:	Date:
Name of Authorized Agent Employee:	
Title or position of Authorized Agent or Employee of Agent:	
Telephone number of Authorized Agent or Employee of Agent:	
Study Area Code of Reporting Carrier:	Filing Due Date for this form:
<small>Persons willfully making false statements on this form can be punished by fine or forfeiture under the Communications Act of 1934, 47 U.S.C. §§ 502, 503(b), or fine or imprisonment under Title 18 of the United States Code, 18 U.S.C. § 1001.</small>	

## Attachments

<b>(200) Service Outage Reporting (Voice)</b>	FCC Form 481
<b>Data Collection Form</b>	OMB Control No. 3060-0986/OMB Control No. 3060-0819
	July 2013

<b>&lt;010&gt;</b>	Study Area Code	210336
<b>&lt;015&gt;</b>	Study Area Name	WINDSTREAM FL
<b>&lt;020&gt;</b>	Program Year	2017
<b>&lt;030&gt;</b>	Contact Name - Person USAC should contact regarding this data	Jeff Heacox
<b>&lt;035&gt;</b>	Contact Telephone Number - Number of person identified in data line <030>	5017485390 ext.
<b>&lt;039&gt;</b>	Contact Email Address - Email Address of person identified in data line <030>	jeff.l.heacox@windstream.com

**<210>** For the prior calendar year, were there any reportable voice service outages? Yes

**<220>**

<b>&lt;a&gt;</b>	<b>&lt;b1&gt;</b>	<b>&lt;b2&gt;</b>	<b>&lt;b3&gt;</b>	<b>&lt;b4&gt;</b>	<b>&lt;c1&gt;</b>	<b>&lt;c2&gt;</b>	<b>&lt;d&gt;</b>	<b>&lt;e&gt;</b>	<b>&lt;f&gt;</b>	<b>&lt;g&gt;</b>	<b>&lt;h&gt;</b>
<b>NORS Reference Number</b>	<b>Outage Start Date</b>	<b>Outage Start Time</b>	<b>Outage End Date</b>	<b>Outage End Time</b>	<b>Number of Customers Affected</b>	<b>Total Number of Customers</b>	<b>911 Facilities Affected (Yes / No)</b>	<b>Service Outage Description (Check all that apply)</b>	<b>Did This Outage Affect Multiple Study Areas (Yes / No)</b>	<b>Service Outage Resolution</b>	<b>Preventative Procedures</b>

**(700) Price Offerings including Voice Rate Data  
Data Collection Form**

FCC Form 481  
OMB Control No. 3060-0986/OMB Control No. 3060-0819  
July 2013

<010>	Study Area Code	210336
<015>	Study Area Name	WINDSTREAM FL
<020>	Program Year	2017
<030>	Contact Name - Person USAC should contact regarding this data	Jeff Heacox
<035>	Contact Telephone Number - Number of person identified in data line <030>	5017485390 ext.
<039>	Contact Email Address - Email Address of person identified in data line <030>	jeff.l.heacox@windstream.com

<701>	Residential Local Service Charge Effective Date	1/1/2016
<702>	Single State-wide Residential Local Service Charge	

<703>

<a1>	<a2>	<a3>	<b1>	<b2>	<b3>	<b4>	<b5>	<c>
State	Exchange (ILEC)	SAC (CETC)	Rate Type	Residential Local Service Rate	State Subscriber Line Charge	State Universal Service Fee	Mandatory Extended Area Service Charge	Total per line Rates and Fees
FL	ALACHUA		FR	10.89	0.0	0.0	0.0	10.89
FL	BOYS RANCH		FR	10.68	0.0	0.0	0.0	10.68
FL	BRANFORD		FR	13.46	0.0	0.0	0.0	13.46
FL	BROOKER		FR	10.89	0.0	0.0	0.0	10.89
FL	CALLAHAN		FR	12.06	0.0	0.0	0.0	12.06
FL	CITRA		FR	10.89	0.0	0.0	0.0	10.89
FL	CRESCENT CITY		FR	10.51	0.0	0.0	0.0	10.51
FL	DOWLING PARK		FR	10.68	0.0	0.0	0.0	10.68
FL	FLORAHOME		FR	10.68	0.0	0.0	0.0	10.68
FL	FORT WHITE		FR	13.35	0.0	0.0	0.0	13.35
FL	HASTINGS		FR	10.89	0.0	0.0	0.0	10.89
FL	HIGH SPRINGS		FR	10.89	0.0	0.0	0.0	10.89
FL	HILLIARD		FR	10.24	0.0	0.0	0.0	10.24
FL	INTERLACHEN		FR	10.68	0.0	0.0	0.0	10.68
FL	JASPER		FR	10.24	0.0	0.0	0.0	10.24
FL	JENNINGS		FR	10.24	0.0	0.0	0.0	10.24
FL	LAKE BUTLER		FR	10.89	0.0	0.0	0.0	10.89
FL	LIVE OAK		FR	10.68	0.0	0.0	0.0	10.68
FL	LURAVILLE		FR	10.68	0.0	0.0	0.0	10.68
FL	MAYO		FR	10.68	0.0	0.0	0.0	10.68
FL	MCINTOSH		FR	10.89	0.0	0.0	0.0	10.89



<b>(710) Broadband Price Offerings</b> <b>Data Collection Form</b>	FCC Form 481 OMB Control No. 3060-0986/OMB Control No. 3060-0819 July 2013
---	--

<010>	Study Area Code	210336
<015>	Study Area Name	WINDSTREAM FL
<020>	Program Year	2017
<030>	Contact Name - Person USAC should contact regarding this data	Jeff Heacox
<035>	Contact Telephone Number - Number of person identified in data line <030>	5017485390 ext.
<039>	Contact Email Address - Email Address of person identified in data line <030>	jeff.l.heacox@windstream.com

<711>      <a1>                      <a2>                      <b1>                      <b2>                      <c>                      <d1>                      <d2>                      <d3>                      <d4>


State	Exchange (ILEC)	Residential Rate	State Regulated Fees		Broadband Service - Download Speed (Mbps)	Broadband Service - Upload Speed (Mbps)	Usage Allowance (GB)	Usage Allowance Action Taken When Limit Reached {select}
[REDACTED]								

<b>(710) Broadband Price Offerings</b> <b>Data Collection Form</b>	FCC Form 481 OMB Control No. 3060-0986/OMB Control No. 3060-0819 July 2013
---	--

<010>	Study Area Code	210336
<015>	Study Area Name	WINDSTREAM FL
<020>	Program Year	2017
<030>	Contact Name - Person USAC should contact regarding this data	Jeff Heacox
<035>	Contact Telephone Number - Number of person identified in data line <030>	5017485390 ext.
<039>	Contact Email Address - Email Address of person identified in data line <030>	jeff.l.heacox@windstream.com

<711>	<a1>	<a2>	<b1>	<b2>	<c>	<d1>	<d2>	<d3>	<d4>
-------	------	------	------	------	-----	------	------	------	------

State	Exchange (ILEC)	Residential Rate	State Regulated Fees		Broadband Service - Download Speed (Mbps)	Broadband Service - Upload Speed (Mbps)	Usage Allowance (GB)	
-------	-----------------	------------------	----------------------	--	---	---	----------------------	--



<b>(710) Broadband Price Offerings Data Collection Form</b>	FCC Form 481 OMB Control No. 3060-0986/OMB Control No. 3060-0819 July 2013
---	--

<010>	Study Area Code	210336
<015>	Study Area Name	WINDSTREAM FL
<020>	Program Year	2017
<030>	Contact Name - Person USAC should contact regarding this data	Jeff Heacox
<035>	Contact Telephone Number - Number of person identified in data line <030>	5017485390 ext.
<039>	Contact Email Address - Email Address of person identified in data line <030>	jeff.l.heacox@windstream.com

<711>	<a1>	<a2>	<b1>	<b2>	<c>	<d1>	<d2>	<d3>	<d4>
-------	------	------	------	------	-----	------	------	------	------

State	Exchange (ILEC)	Residential Rate	State Regulated Fees		Broadband Service - Download Speed (Mbps)	Broadband Service - Upload Speed (Mbps)	Usage Allowance (GB)	
-------	-----------------	------------------	----------------------	--	---	---	----------------------	--

--	--	--	--	--	--	--	--	--

<b>(710) Broadband Price Offerings Data Collection Form</b>	FCC Form 481
	OMB Control No. 3060-0986/OMB Control No. 3060-0819
	July 2013

<010>	Study Area Code	210336
<015>	Study Area Name	WINDSTREAM FL
<020>	Program Year	2017
<030>	Contact Name - Person USAC should contact regarding this data	Jeff Heacox
<035>	Contact Telephone Number - Number of person identified in data line <030>	5017485390 ext.
<039>	Contact Email Address - Email Address of person identified in data line <030>	jeff.l.heacox@windstream.com

<711>	<a1>	<a2>	<b1>	<b2>	<c>	<d1>	<d2>	<d3>	<d4>
	State	Exchange (ILEC)	Residential Rate	State Regulated Fees		Broadband Service - Download Speed (Mbps)	Broadband Service - Upload Speed (Mbps)	Usage Allowance (GB)	
[REDACTED]									

<b>(710) Broadband Price Offerings</b> <b>Data Collection Form</b>	FCC Form 481 OMB Control No. 3060-0986/OMB Control No. 3060-0819 July 2013
---	--

<010>	Study Area Code	210336
<015>	Study Area Name	WINDSTREAM FL
<020>	Program Year	2017
<030>	Contact Name - Person USAC should contact regarding this data	Jeff Heacox
<035>	Contact Telephone Number - Number of person identified in data line <030>	5017485390 ext.
<039>	Contact Email Address - Email Address of person identified in data line <030>	jeff.l.heacox@windstream.com

<711>	<a1>	<a2>	<b1>	<b2>	<c>	<d1>	<d2>	<d3>	<d4>
-------	------	------	------	------	-----	------	------	------	------

State	Exchange (ILEC)	Residential Rate	State Regulated Fees		Broadband Service - Download Speed (Mbps)	Broadband Service - Upload Speed (Mbps)	Usage Allowance (GB)	
-------	-----------------	------------------	----------------------	--	---	---	----------------------	--



<b>(710) Broadband Price Offerings Data Collection Form</b>	FCC Form 481 OMB Control No. 3060-0986/OMB Control No. 3060-0819 July 2013
---	--

<010>	Study Area Code	210336
<015>	Study Area Name	WINDSTREAM FL
<020>	Program Year	2017
<030>	Contact Name - Person USAC should contact regarding this data	Jeff Heacox
<035>	Contact Telephone Number - Number of person identified in data line <030>	5017485390 ext.
<039>	Contact Email Address - Email Address of person identified in data line <030>	jeff.l.heacox@windstream.com

<711>	<a1>	<a2>	<b1>	<b2>	<c>	<d1>	<d2>	<d3>	<d4>
-------	------	------	------	------	-----	------	------	------	------

State	Exchange (ILEC)	Residential Rate	State Regulated Fees		Broadband Service - Download Speed (Mbps)	Broadband Service - Upload Speed (Mbps)	Usage Allowance (GB)	
-------	-----------------	------------------	----------------------	--	---	---	----------------------	--

--	--	--	--	--	--	--	--	--

<b>(710) Broadband Price Offerings Data Collection Form</b>	FCC Form 481 OMB Control No. 3060-0986/OMB Control No. 3060-0819 July 2013
---	--

<010>	Study Area Code	210336
<015>	Study Area Name	WINDSTREAM FL
<020>	Program Year	2017
<030>	Contact Name - Person USAC should contact regarding this data	Jeff Heacox
<035>	Contact Telephone Number - Number of person identified in data line <030>	5017485390 ext.
<039>	Contact Email Address - Email Address of person identified in data line <030>	jeff.l.heacox@windstream.com

<711>	<a1>	<a2>	<b1>	<b2>	<c>	<d1>	<d2>	<d3>	<d4>
	State	Exchange (ILEC)	Residential Rate	State Regulated Fees		Broadband Service - Download Speed (Mbps)	Broadband Service - Upload Speed (Mbps)	Usage Allowance (GB)	


CONFIDENTIAL  
 REDACTED FOR PUBLIC INSPECTION

<b>(710) Broadband Price Offerings          Data Collection Form</b>	FCC Form 481 OMB Control No. 3060-0986/OMB Control No. 3060-0819 July 2013
--	--

<010>	Study Area Code	210336
<015>	Study Area Name	WINDSTREAM FL
<020>	Program Year	2017
<030>	Contact Name - Person USAC should contact regarding this data	Jeff Heacox
<035>	Contact Telephone Number - Number of person identified in data line <030>	5017485390 ext.
<039>	Contact Email Address - Email Address of person identified in data line <030>	jeff.l.heacox@windstream.com

<711>	<a1>	<a2>	<b1>	<b2>	<c>	<d1>	<d2>	<d3>	<d4>
-------	------	------	------	------	-----	------	------	------	------

State	Exchange (ILEC)	Residential Rate	State Regulated Fees		Broadband Service - Download Speed (Mbps)	Broadband Service - Upload Speed (Mbps)	Usage Allowance (GB)	
-------	-----------------	------------------	----------------------	--	---	---	----------------------	--







**FCC Form 481**

**Line 310 - Unfulfilled Voice Telephony Service Requests Resolution**

**Study Area Code:** 210336  
**Study Area Name:** Windstream Florida, Inc.  
**Year:** 2015

Date the Request was Held	Name of Exchange	How service was attempted/Reason it was Unfulfilled ( If fulfilled, the date it was fulfilled)
12/18/2015	Alachua	Unfulfilled due to lack of cable facilities. Construction complete, dispatch was re-scheduled. Completed: 1/5/2016
10/21/2015	Callahan	Unfulfilled due to lack of cable facilities. Construction complete, dispatch was re-scheduled. Completed: 1/11/2016
11/02/2015	Callahan	Unfulfilled due to lack of cable facilities. Construction complete, dispatch was re-scheduled.
11/09/2015	Callahan	Unfulfilled due to lack of cable facilities. Engineered, WO issued, waiting for contractor to finish construction. Completed: 1/30/2016
10/21/2015	Crescent City	Unfulfilled due to lack of cable facilities. Engineered, WO issued, waiting for contractor to finish construction. Completed: 1/26/2016
12/17/2015	High Springs	Unfulfilled due to lack of cable facilities. Construction complete, dispatch was re-scheduled. Completed: 1/4/2016
12/03/2015	Hilliard	Unfulfilled due to lack of cable facilities. Construction complete, dispatch was re-scheduled. Completed: 1/7/2016
10/13/2015	Jasper	Unfulfilled due to lack of cable facilities. Engineered, WO issued, waiting for contractor to finish construction.
12/02/2015	Jasper	Unfulfilled due to lack of cable facilities. Waiting on OSP Engineer to review and/or get work order issued. Completed: 2/6/2016

**FCC Form 481**

**Line 310 - Unfulfilled Voice Telephony Service Requests Resolution**

**Study Area Code:** 210336  
**Study Area Name:** Windstream Florida, Inc.  
**Year:** 2015

<b>Date the Request was Held</b>	<b>Name of Exchange</b>	<b>How service was attempted/Reason it was Unfulfilled ( If fulfilled, the date it was fulfilled)</b>
11/05/2015	Lake Butler	Unfulfilled due to lack of cable facilities. Waiting on customer. Completed: 1/6/2016
11/02/2015	Live Oak	Unfulfilled due to lack of cable facilities. Waiting on OSP Engineer to review and/or get work order issued. Completed: 1/27/2016
11/05/2015	Live Oak	Unfulfilled due to lack of cable facilities. Engineered, WO issued, waiting for contractor to finish construction. Completed: 1/7/2016
11/25/2015	Live Oak	Unfulfilled due to lack of cable facilities. Engineered, WO issued, waiting for contractor to finish construction. Completed: 1/25/2016
12/01/2015	Live Oak	Unfulfilled due to lack of cable facilities. Waiting on OSP Engineer to review and/or get work order issued. Completed: 1/13/2016
12/15/2015	Live Oak	Unfulfilled due to lack of cable facilities. Waiting on OSP Engineer to review and/or get work order issued.
11/13/2015	McIntosh	Unfulfilled due to lack of cable facilities. Waiting on OSP Engineer to review and/or get work order issued. Completed: 3/1/2016
12/03/2015	McIntosh	Unfulfilled due to lack of cable facilities. Engineered, WO issued, waiting for contractor to finish construction. Completed: 3/21/2016

**FCC Form 481**

**Line 310 - Unfulfilled Voice Telephony Service Requests Resolution**

**Study Area Code:** 210336  
**Study Area Name:** Windstream Florida, Inc.  
**Year:** 2015

<b>Date the Request was Held</b>	<b>Name of Exchange</b>	<b>How service was attempted/Reason it was Unfulfilled ( If fulfilled, the date it was fulfilled)</b>
12/30/2015	Orange Springs	Unfulfilled due to lack of cable facilities. Waiting on installation of new cabinet. Completed: 1/28/2016
12/15/2015	Waldo	Unfulfilled due to lack of cable facilities. Construction complete, dispatch was re-scheduled. Completed: 3/28/2016
12/01/2015	White Springs	Unfulfilled due to lack of cable facilities. Engineered, WO issued, waiting for contractor to finish construction. Completed: 2/11/2016

FCC Form 481  
Line 330 - Unfulfilled Broadband Service Requests Resolution

Study Area Code: 210336  
Study Area Name: Windstream Florida, Inc.  
Year: 2015

Date the Request was Held	Name of Exchange	How service was attempted/Reason it was Unfulfilled ( If fulfilled, the date it was fulfilled)
		

Line 510-Description of Compliance with Service Quality Standards and Consumer Protection:

**Voice Certification:**

Windstream certifies that we comply with applicable service quality standards and consumer protection rules as required by the state regulatory commission and the Federal Communications Commission.

1. Service quality metrics are monitored and reviewed each month
2. Windstream is founded on integrity. All employees are required to complete a course on integrity each year.
3. Windstream employees have at their disposal our People Practices Overview Course which is a general overview of the guidelines that govern all Windstream employees.
4. Windstream's Customer Proprietary Network Information (CPNI) training manual documents when personnel are, and are not, authorized to use CPNI. This Manual constitutes Windstream's policies and procedures related to CPNI. All employees are required to follow the policies and procedures specified in this manual.
5. Windstream IT has in place numerous measures to insure the integrity of the network and the customer data that resides on the network. The network is monitored 24/7 and periodic reviews of the security processes are performed.
6. Windstream makes every attempt to achieve one-call resolution on customer invoice issues.
7. Windstream has developed a program to help spot the Red Flags of identity theft, which is consistent with the FTC's guidelines, and has procedures in place to mitigate the potential damage of identity theft.
8. Windstream has implemented our Customer Account Protection Plan (CAPP) to provide increased security against unauthorized changes (cramming) to customer accounts. This plan requires third-party carriers to have a customer's Passcode to change the customer's service or access the customer's account information.

Line 510-Continued:

**Broadband Certifications**

Windstream certifies that it complies with applicable service quality standards, if any, and consumer protection rules as required by the state regulatory commission and the Federal Communications Commission.

Specifically:

1. All Windstream employees are required to complete a security awareness training every year.
2. Windstream's Customer Proprietary Network Information (CPNI) training manual documents when personnel are, and are not, authorized to use CPNI. This Manual constitutes Windstream's policies and procedures related to CPNI. All employees are required to follow the policies and procedures specified in this manual.
3. Windstream IT has in place numerous measures to insure the integrity of the network and the customer data that resides on the network. The network is monitored 24/7 and periodic reviews of the security processes are performed.
4. Windstream has developed a program to help spot the Red Flags of identity theft, which is consistent with the FTC's guidelines, and has procedures in place to mitigate the potential damage of identity theft.

## **Line 610 – Description of Functionality in Emergency Situations**

### Voice:

Windstream certifies that it is compliant with applicable rules on service provision in emergency situations. Windstream central offices are designed to withstand limited commercial power failures through the use of emergency batteries supplemented by on site or portable generators. Windstream personnel perform routine maintenance on this essential equipment based on the manufacturer's service recommendations and Windstream service practices. The backup batteries are load tested routinely and the on site generators are tested monthly.

Windstream's network is engineered to handle traffic spikes that can occur as the result of emergency situations. The network is monitored 24/7 by our Network Operations Center ensuring quick response whenever and where ever it is needed. Network redundancy is built into our network where ever possible to ensure alternate routing is available when necessary.

### Broadband:

Windstream certifies that it is compliant with applicable rules on service provision in emergency situations. Windstream central offices are designed to withstand limited commercial power failures through the use of emergency batteries supplemented by on site or portable generators. Windstream personnel perform routine maintenance on this essential equipment based on the manufacturer's service recommendations and Windstream service practices. The backup batteries are load tested routinely and the on site generators are tested monthly.

**AFFIDAVIT**

STATE OF ARKANSAS        )

)

COUNTY OF PULASKI        )

I, Tim Loken, being duly sworn upon oath, do hereby depose and state as follows:

I am an officer of the reporting carriers, as listed on the Carrier List; my responsibilities include ensuring the accuracy of the rates reported in this report.


I hereby certify pursuant to the requirements under 47 C.F.R. §54.313(a)(10) that:

- (1) The pricing of Windstream's voice services is no more than two standard deviations above the national average urban rate for voice service.



\_\_\_\_\_  
Tim Loken, Director – Regulatory Reporting


Subscribed and sworn to before me this 13 of June, 2016.    —



\_\_\_\_\_  
Notary Public

My Commission expires:

August 2, 2016



## Carrier List

STATE	Legal Entity	SAC	Certify fixed voice service is no more than two standard deviations above the applicable national average urban rate. Yes/No
AL	Windstream Alabama, LLC	250302	Yes
AR	Windstream Arkansas, LLC	401691	Yes
FL	Windstream Florida, Inc.	210336	Yes
GA	Windstream Georgia, LLC	220357	Yes
GA	Windstream Georgia Telephone, LLC	220364	Yes
GA	Windstream Standard, LLC	220386	Yes
GA	Windstream Accucomm Telecommunications, LLC	220395	Yes
GA	Georgia Windstream, LLC	223036	Yes
GA	Windstream Georgia Communications, LLC	223037	Yes
IA	Windstream Iowa Communications, Inc.	351167	Yes
IA	Windstream Iowa Communications, Inc.	351170	Yes
IA	Windstream Iowa Communications, Inc.	351178	Yes
IA	Windstream Montezuma, Inc.	351248	Yes
KY	Windstream Kentucky West, LLC	260402	Yes
KY	Windstream Norlight, Inc.	269004	Yes
KY	Windstream Kentucky East, LLC	269690	Yes
KY	Windstream Kentucky East, LLC	269691	Yes
MN	Windstream Lakedale, Inc.	361414	Yes
MN	Windstream Lakedale, Inc.	361482	Yes
MO	Windstream Missouri, Inc.	421885	Yes
MS	Windstream Mississippi, LLC	280453	Yes
NC	Windstream Concord Telephone, Inc.	230474	Yes
NC	Windstream North Carolina, LLC	230476	Yes
NC	Windstream Lexcom Communications, Inc.	230483	Yes
NE	Windstream Nebraska, Inc.	371568	Yes
NM	Valor Telecommunications of Texas, LLC	491164	Yes
NM	Valor Telecommunications of Texas, LLC	491193	Yes
NY	Windstream New York, Inc.	150106	Yes
NY	Windstream New York, Inc.	150109	Yes
NY	Windstream New York, Inc.	150113	Yes
OH	Windstream Ohio, Inc.	300665	Yes
OH	Windstream Western Reserve, Inc.	300666	Yes
OK	Valor Telecommunications of Texas, LLC	431165	Yes

STATE	Legal Entity	SAC	Certify fixed voice service is no more than two standard deviations above the applicable national average urban rate. Yes/No
OK	Windstream Oklahoma, LLC	431965	Yes
OK	Oklahoma Windstream, LLC	432011	Yes
PA	Windstream Buffalo Valley, Inc.	170151	Yes
PA	Windstream Conestoga, Inc.	170162	Yes
PA	Windstream D & E, Inc.	170165	Yes
PA	Windstream Pennsylvania, LLC	170176	Yes
SC	Windstream South Carolina, LLC	240517	Yes
TN	Windstream Norlight, Inc.	299008	Yes
TX	Valor Telecommunications of Texas, LLC	441163	Yes
TX	Windstream Communications Kerrville, LLC	442097	Yes
TX	Windstream Sugar Land, Inc.	442147	Yes
TX	Texas Windstream, Inc.	442153	Yes

**FCC Form 481**

**Line 1030 - Description of Broadband Comparability Compliance**

Windstream offers the following broadband plans:

<b>Download Speeds</b>	<b>Upload Speeds</b>	<b>Usage Allowance</b>	<b>Rate</b>	<b>Benchmark</b>
6MB	1MB	Unlimited	\$ 59.99	\$ 73.54
12MB	1.5MB	Unlimited	\$ 64.99	\$ 76.39
16MB	1.5MB	Unlimited	\$ 64.99	\$ 79.29
20MB	1.5MB	Unlimited	\$ 64.99	\$ 83.02
24MB	1.5MB	Unlimited	\$ 64.99	\$ 87.57
24MB	4MB	Unlimited	\$ 64.99	\$ 87.86
40MB	4MB	Unlimited	\$ 64.99	

Windstream's broadband pricing is well below the relevant benchmark rates.

## Carrier List

STATE	Legal Entity	SAC	Certify Windstream's broadband pricing is below the relevant benchmark rate.  Yes/No
AL	Windstream Alabama, LLC	250302	Yes
AR	Windstream Arkansas, LLC	401691	Yes
FL	Windstream Florida, Inc.	210336	Yes
GA	Windstream Georgia, LLC	220357	Yes
GA	Windstream Georgia Telephone, LLC	220364	Yes
GA	Windstream Standard, LLC	220386	Yes
GA	Windstream Accucomm Telecommunications, LLC	220395	Yes
GA	Georgia Windstream, LLC	223036	Yes
GA	Windstream Georgia Communications, LLC	223037	Yes
IA	Windstream Iowa Communications, Inc.	351167	Yes
IA	Windstream Iowa Communications, Inc.	351170	Yes
IA	Windstream Iowa Communications, Inc.	351178	Yes
IA	Windstream Montezuma, Inc.	351248	Yes
KY	Windstream Kentucky West, LLC	260402	Yes
KY	Windstream Norlight, Inc.	269004	Yes
KY	Windstream Kentucky East, LLC	269690	Yes
KY	Windstream Kentucky East, LLC	269691	Yes
MN	Windstream Lakedale, Inc.	361414	Yes
MN	Windstream Lakedale, Inc.	361482	Yes
MO	Windstream Missouri, Inc.	421885	Yes
MS	Windstream Mississippi, LLC	280453	Yes
NC	Windstream Concord Telephone, Inc.	230474	Yes
NC	Windstream North Carolina, LLC	230476	Yes
NC	Windstream Lexcom Communications, Inc.	230483	Yes
NE	Windstream Nebraska, Inc.	371568	Yes
NM	Valor Telecommunications of Texas, LLC	491164	Yes
NM	Valor Telecommunications of Texas, LLC	491193	Yes
NY	Windstream New York, Inc.	150106	Yes
NY	Windstream New York, Inc.	150109	Yes
NY	Windstream New York, Inc.	150113	Yes
OH	Windstream Ohio, Inc.	300665	Yes
OH	Windstream Western Reserve, Inc.	300666	Yes
OK	Valor Telecommunications of Texas, LLC	431165	Yes

STATE	Legal Entity	SAC	Certify Windstream's broadband pricing is below the relevant benchmark rate. Yes/No
OK	Windstream Oklahoma, LLC	431965	Yes
OK	Oklahoma Windstream, LLC	432011	Yes
PA	Windstream Buffalo Valley, Inc.	170151	Yes
PA	Windstream Conestoga, Inc.	170162	Yes
PA	Windstream D & E, Inc.	170165	Yes
PA	Windstream Pennsylvania, LLC	170176	Yes
SC	Windstream South Carolina, LLC	240517	Yes
TN	Windstream Norlight, Inc.	299008	Yes
TX	Valor Telecommunications of Texas, LLC	441163	Yes
TX	Windstream Communications Kerrville, LLC	442097	Yes
TX	Windstream Sugar Land, Inc.	442147	Yes
TX	Texas Windstream, Inc.	442153	Yes

## LIFELINE SERVICE

### Definition

- A. Lifeline Service is a retail local service offering available to qualifying low-income residential customers and is provided pursuant to the FCC Order 12-11 released on February 6, 2012.

### Discounts

- A. The following credits will apply for customers deemed eligible for Lifeline assistance:  
Monthly Credit

Federal Credit	\$9.25
State Credit to Residential Access Line	Varies by state

Residents of federally recognized tribal lands may Receive an additional reduction up to	\$25.00
---	---------

- B. The monthly discounted residential rate for qualified low-income customers may not be reduced below zero. Therefore, the credit amount defined in A. above shall not exceed the total of the subscriber line charge and the customer's normal residential local exchange service rate.

### General

- A. The Company shall offer toll blocking to all qualifying low income customers at no charge at the time such customers subscribe to Lifeline service. If the customer voluntarily elects to receive toll blocking, the service shall become part of the customer's Lifeline service and all service deposits will be waived.
- B. Lifeline program rate reductions do not apply to long distance service or any other services (i.e., Custom Calling, CLASS, construction charges, etc.) which may or may not be tariffed. Customers may obtain such services, where available, at their discretion, although the Lifeline program rate reduction does not apply.
- C. Lifeline program service will not be available on a retro-active basis.

### Eligibility Requirements

- A. The Lifeline program rate reduction shall apply to one (1) telephone line per residential household, at the subscriber's principal place of residence. Service is limited to only one Service per qualified customer or household; within this section, 'household' is defined as "any individual or group of individuals who are living together at the same address as one economic unit," with an 'economic unit' defined as, "all adult individuals contributing to and sharing in the income and expenses of a household."
- B. The service must be provided in the eligible customer's name.
- C. An applicant whose household income is at or below 135% of the Federal Poverty Guidelines, or who participate in one of the following programs:

- Medicaid
- Food Stamps
- Supplemental Security Income
- Federal Public Housing Assistance
- Low Income Home Energy Assistance Program
- Temporary Assistance to Needy Families
- National School Lunch's Free Lunch Program

- D. The customer must sign, under penalty of perjury, a document certifying:

He/she is receiving benefits from one of the programs listed in C. above.  
Name of the program(s) from which they are receiving benefits.

That he/she will notify the company if he/she no longer participates in the program(s) named in C. preceding.

- E. Customers qualifying for Lifeline Service are offered the services or functionalities enumerated in 47 Code of Federal Regulations §54.101 (a) (1)-(8) (relating to Supported Service for Rural, Insular and High Cost Areas).
- F. The Company has certification processes in place which at the time of enrollment requires a documentation review that confirms the consumer's household eligibility. The Company will retain copies of the self-certification records of both the applicant and the Company. A Company officer will attest that these procedures are in place.
- G. The Company will annually verify the continued eligibility pursuant to the FCC Order 12-11 released on February 6, 2012.

#### Credits and Deposits

- A. The credit verification procedures available for all applicants who apply for service with the Company will also be used for applicants who apply for service under the Lifeline program.
- B. The deposit standards used for all applicants who apply for service with the Company will also be used for applicants who apply for service under the Lifeline Program with the exception that deposit requirements will be waived for Lifeline Service applicants who voluntarily elect to subscribe to toll blocking service.

#### Service Charges

- A. Service charges do not apply when eligible customers with existing residential service convert to Lifeline Service.
- B. A service order deposit is not applicable to customers who elect toll blocking when initiating Lifeline service.
- C. A service order charge does apply when:

At the time Lifeline Service billing is initiated, eligible residential local exchange access service customers also request additional optional calling features such as Custom Calling Features, CLASS features, etc.

Any subsequent moves or changes after the initial connection to Lifeline service are requested by the customer.

Service is established for new residential applicants (those without existing local exchange access service) eligible for Lifeline Service.

#### Payments and Disconnection of Service

- A. Lifeline service may not be disconnected for non-payment of toll charges. In addition, the Company will not deny re-establishment of local service to customers who are eligible for Lifeline Assistance and have previously been disconnected for nonpayment of toll charges.
- B. Partial payments that are received from Lifeline customers will first be applied to local service charges and then to any outstanding toll charges.

Windstream Residential Service Rates by Service Area  
Rates shown with and without state and federal Lifeline discounts applied

<b>Year</b>	<b>SAC</b>	<b>Without Lifeline Discounts</b>		<b>With Lifeline Discounts</b>	
		<b>Low</b>	<b>High</b>	<b>Low</b>	<b>High</b>
2015	210336	\$16.61	\$19.83	\$3.86	\$7.08

**54.313(e)(1)-(2) requires carriers report the total amount of Phase II support, if any, the price cap carrier used for capital expenditures in the previous calendar year. Please complete the statement below.**

**Prior Calendar Year**

The total amount of Phase II support that the price cap carrier used for capital expenditures in the previous calendar year is:

\$4,759.57

































































































































































































Please use this tab to report Geocoded Information for locations newly built in the prior calendar year (FCC 14-190, Paragraph 125)

15-Digit Census Block Code	NECA assigned operating company code (OCN)	Study Area Code (SAC)	Latitude (to six decimal places)	Longitude (to six decimal places)	Street address	City	State	Zip Code	Phase II-funded block or extremely high-cost census block	Date of deployment	Number of Units	Explanation (if # of units exceeds 1; e.g., a multi-dwelling unit)
121219705002063	0336	210336	30.161018	-82.811286	3348 COUNTY ROAD 252	WELLBORN	FL	32094	Phase II Funded Census Block	12/31/2015	1	
121219705002063	0336	210336	30.161036	-82.810650	3324 COUNTY ROAD 252	WELLBORN	FL	32094	Phase II Funded Census Block	12/31/2015	1	
121219705002063	0336	210336	30.161063	-82.810074	3312 COUNTY ROAD 252	WELLBORN	FL	32094	Phase II Funded Census Block	12/31/2015	1	
121219705002063	0336	210336	30.160893	-82.818830	3578 COUNTY ROAD 252	WELLBORN	FL	32094	Phase II Funded Census Block	12/31/2015	1	
121219705002063	0336	210336	30.160853	-82.822178	3700 COUNTY ROAD 252	WELLBORN	FL	32094	Phase II Funded Census Block	12/31/2015	1	
121219705002063	0336	210336	30.159341	-82.822013	16064 37TH DR	WELLBORN	FL	32094	Phase II Funded Census Block	12/31/2015	1	
121219705002063	0336	210336	30.160271	-82.822019	16028 37TH DR	WELLBORN	FL	32094	Phase II Funded Census Block	12/31/2015	1	
121219705002063	0336	210336	30.160733	-82.822021	16010 37TH DR	WELLBORN	FL	32094	Phase II Funded Census Block	12/31/2015	1	
121219705002063	0336	210336	30.156561	-82.822060	16246 37TH DR	WELLBORN	FL	32094	Phase II Funded Census Block	12/31/2015	1	
121219705002063	0336	210336	30.156598	-82.822017	16220 37TH DR	WELLBORN	FL	32094	Phase II Funded Census Block	12/31/2015	1	
121219705002063	0336	210336	30.156809	-82.822062	16232 37TH DR	WELLBORN	FL	32094	Phase II Funded Census Block	12/31/2015	1	
121219705002063	0336	210336	30.156880	-82.822062	16228 37TH DR	WELLBORN	FL	32094	Phase II Funded Census Block	12/31/2015	1	
121219705002063	0336	210336	30.153496	-82.822171	16217 37TH DR	WELLBORN	FL	32094	Phase II Funded Census Block	12/31/2015	1	
121219705002063	0336	210336	30.153813	-82.822209	16235 37TH DR	WELLBORN	FL	32094	Phase II Funded Census Block	12/31/2015	1	
121219705002063	0336	210336	30.154378	-82.822277	16267 37TH DR	WELLBORN	FL	32094	Phase II Funded Census Block	12/31/2015	1	
121219705002068	0336	210336	30.145334	-82.801731	16848 27TH PL	LAKE CITY	FL	32024	Phase II Funded Census Block	12/31/2015	1	
121219705002071	0336	210336	30.150945	-82.828107	3942 166TH ST	WELLBORN	FL	32094	Phase II Funded Census Block	12/31/2015	1	
121219705002071	0336	210336	30.150888	-82.823470	3944 166TH ST	WELLBORN	FL	32094	Phase II Funded Census Block	12/31/2015	1	
121219705002071	0336	210336	30.150948	-82.826033	3984 166TH ST	WELLBORN	FL	32094	Phase II Funded Census Block	12/31/2015	1	
121219705002072	0336	210336	30.152972	-82.827556	16453 COUNTY ROAD 137	WELLBORN	FL	32094	Phase II Funded Census Block	12/31/2015	1	
121219705002072	0336	210336	30.153475	-82.827398	16413 COUNTY ROAD 137	WELLBORN	FL	32094	Phase II Funded Census Block	12/31/2015	1	
121219705002076	0336	210336	30.128066	-82.828220	17692 COUNTY ROAD 137	WELLBORN	FL	32094	Phase II Funded Census Block	12/31/2015	1	
121219705002091	0336	210336	30.124163	-82.844536	4961 180TH ST	MC ALPIN	FL	32062	Phase II Funded Census Block	12/31/2015	1	
121219705002091	0336	210336	30.124308	-82.849083	4993 180TH ST	MC ALPIN	FL	32062	Phase II Funded Census Block	12/31/2015	1	
121219705002091	0336	210336	30.124144	-82.849390	5195 180TH ST	MC ALPIN	FL	32062	Phase II Funded Census Block	12/31/2015	1	
121219705002091	0336	210336	30.124377	-82.853707	5375 180TH ST	MC ALPIN	FL	32062	Phase II Funded Census Block	12/31/2015	1	
121219705002091	0336	210336	30.124347	-82.859550	5545 180TH ST	MC ALPIN	FL	32062	Phase II Funded Census Block	12/31/2015	1	
121219705002091	0336	210336	30.127944	-82.838492	17872 47TH DR	WELLBORN	FL	32094	Phase II Funded Census Block	12/31/2015	1	
121219705002091	0336	210336	30.129804	-82.841533	17649 47TH DR	WELLBORN	FL	32094	Phase II Funded Census Block	12/31/2015	1	
121219705002091	0336	210336	30.130125	-82.841667	17637 47TH DR	WELLBORN	FL	32094	Phase II Funded Census Block	12/31/2015	1	
121219705002094	0336	210336	30.124113	-82.855417	5398 180TH ST	MC ALPIN	FL	32062	Phase II Funded Census Block	12/31/2015	1	
121219705002094	0336	210336	30.124153	-82.847840	5150 180TH ST	MC ALPIN	FL	32062	Phase II Funded Census Block	12/31/2015	1	
121219705002094	0336	210336	30.120036	-82.828415	18199 COUNTY ROAD 137	WELLBORN	FL	32094	Phase II Funded Census Block	12/31/2015	1	
121219705002094	0336	210336	30.117140	-82.828529	18081 COUNTY ROAD 137	WELLBORN	FL	32094	Phase II Funded Census Block	12/31/2015	1	
121219705002109	0336	210336	30.106659	-82.799031	6818 27TH RD	WELLBORN	FL	32094	Phase II Funded Census Block	12/31/2015	2	Geocoding
121219705002109	0336	210336	30.106659	-82.799031	6814 27TH RD	WELLBORN	FL	32094	Phase II Funded Census Block	12/31/2015	2	Geocoding
121219705002122	0336	210336	30.116727	-82.803764	13461 29TH RD	WELLBORN	FL	32094	Phase II Funded Census Block	12/31/2015	1	
121219705002122	0336	210336	30.206151	-82.807481	13484 29TH RD	WELLBORN	FL	32094	Phase II Funded Census Block	12/31/2015	1	
121219705003005	0336	210336	30.167494	-82.946861	20291 97TH DR	LIVE OAK	FL	32060	Phase II Funded Census Block	12/31/2015	10	Geocoding
121219705003005	0336	210336	30.167494	-82.946861	20673 97TH DR	LIVE OAK	FL	32060	Phase II Funded Census Block	12/31/2015	10	Geocoding
121219705003005	0336	210336	30.167494	-82.946861	20665 97TH DR	LIVE OAK	FL	32060	Phase II Funded Census Block	12/31/2015	10	Geocoding
121219705003005	0336	210336	30.167494	-82.946861	20277 97TH DR	LIVE OAK	FL	32060	Phase II Funded Census Block	12/31/2015	10	Geocoding
121219705003005	0336	210336	30.167494	-82.946861	20678 97 DR	LIVE OAK	FL	32060	Phase II Funded Census Block	12/31/2015	10	Geocoding
121219705003005	0336	210336	30.167494	-82.946861	20688 97TH DR	LIVE OAK	FL	32060	Phase II Funded Census Block	12/31/2015	10	Geocoding
121219705003005	0336	210336	30.167494	-82.946861	20656 97TH DR	LIVE OAK	FL	32060	Phase II Funded Census Block	12/31/2015	10	Geocoding
121219705003005	0336	210336	30.167494	-82.946861	20641 97TH DR	LIVE OAK	FL	32060	Phase II Funded Census Block	12/31/2015	10	Geocoding
121219705003005	0336	210336	30.167494	-82.946861	20209 97TH DR	LIVE OAK	FL	32060	Phase II Funded Census Block	12/31/2015	10	Geocoding
121219705003005	0336	210336	30.167494	-82.946861	20461 97TH DR	LIVE OAK	FL	32060	Phase II Funded Census Block	12/31/2015	10	Geocoding
121219705003005	0336	210336	30.163220	-82.953181	8949 COUNTY ROAD 252	LIVE OAK	FL	32060	Phase II Funded Census Block	12/31/2015	1	
121219705003005	0336	210336	30.164814	-82.940641	15614 93RD DR	LIVE OAK	FL	32060	Phase II Funded Census Block	12/31/2015	1	
121219705003005	0336	210336	30.175518	-82.922404	13571 150TH PL	LIVE OAK	FL	32060	Phase II Funded Census Block	12/31/2015	1	
121219705003005	0336	210336	30.184974	-82.944991	9586 146TH ST	LIVE OAK	FL	32060	Phase II Funded Census Block	12/31/2015	1	
121219705003005	0336	210336	30.209769	-82.938839	13200 93RD LN	LIVE OAK	FL	32060	Phase II Funded Census Block	12/31/2015	1	
121219705003005	0336	210336	30.184893	-82.944182	9710 146TH ST	LIVE OAK	FL	32060	Phase II Funded Census Block	12/31/2015	1	
121219705003005	0336	210336	30.184969	-82.936501	9158 146TH ST	LIVE OAK	FL	32060	Phase II Funded Census Block	12/31/2015	1	
121219705003005	0336	210336	30.200557	-82.940817	13656 93RD DR	LIVE OAK	FL	32060	Phase II Funded Census Block	12/31/2015	1	
121219705003005	0336	210336	30.167253	-82.940325	15478 93RD DR	LIVE OAK	FL	32060	Phase II Funded Census Block	12/31/2015	1	
121219705003005	0336	210336	30.168212	-82.940489	15466 93RD DR	LIVE OAK	FL	32060	Phase II Funded Census Block	12/31/2015	1	
121219705003005	0336	210336	30.168737	-82.940489	15448 93RD DR	LIVE OAK	FL	32060	Phase II Funded Census Block	12/31/2015	1	
121219705003005	0336	210336	30.169671	-82.946794	15296 97TH DR	LIVE OAK	FL	32060	Phase II Funded Census Block	12/31/2015	1	
121219705003005	0336	210336	30.171237	-82.947049	15260 97TH DR	LIVE OAK	FL	32060	Phase II Funded Census Block	12/31/2015	1	
121219705003005	0336	210336	30.172455	-82.946865	15218 97TH DR	LIVE OAK	FL	32060	Phase II Funded Census Block	12/31/2015	1	
121219705003005	0336	210336	30.168552	-82.947027	15460 97TH DR	LIVE OAK	FL	32060	Phase II Funded Census Block	12/31/2015	1	
121219705003005	0336	210336	30.169986	-82.946746	15432 97TH DR	LIVE OAK	FL	32060	Phase II Funded Census Block	12/31/2015	1	
121219705003005	0336	210336	30.169126	-82.946730	15436 97TH DR	LIVE OAK	FL	32060	Phase II Funded Census Block	12/31/2015	1	
121219705003005	0336	210336	30.164045	-82.947114	15666 97TH DR	LIVE OAK	FL	32060	Phase II Funded Census Block	12/31/2015	1	
121219705003005	0336	210336	30.164542	-82.947057	15654 97TH DR	LIVE OAK	FL	32060	Phase II Funded Census Block	12/31/2015	1	
121219705003005	0336	210336	30.165307	-82.946987	15626 97TH DR	LIVE OAK	FL	32060	Phase II Funded Census Block	12/31/2015	1	
121219705003005	0336	210336	30.165640	-82.946950	15604 97TH DR	LIVE OAK	FL	32060	Phase II Funded Census Block	12/31/2015	1	
121219705003005	0336	210336	30.170187	-82.946708	15295 97TH DR	LIVE OAK	FL	32060	Phase II Funded Census Block	12/31/2015	1	
121219705003005	0336	210336	30.170193	-82.946710	15293 97TH DR	LIVE OAK	FL	32060	Phase II Funded Census Block	12/31/2015	1	
121219705003005	0336	210336	30.171406	-82.946951	15279 97TH DR	LIVE OAK	FL	32060	Phase II Funded Census Block	12/31/2015	1	
121219705003005	0336	210336	30.167662	-82.946718	15479 97TH DR	LIVE OAK	FL	32060	Phase II Funded Census Block	12/31/2015	1	
121219705003005	0336	210336	30.168151	-82.946739	15457 97TH DR	LIVE OAK	FL	32060	Phase II Funded Census Block	12/31/2015	1	
121219705003005	0336	210336	30.168692	-82.946643	15429 97TH DR	LIVE OAK	FL	32060	Phase II Funded Census Block	12/31/2015	1	
121219705003005	0336	210336	30.169550	-82.946622	15445 97TH DR	LIVE OAK	FL	32060	Phase II Funded Census Block	12/31/2015	1	
121219705003005	0336	210336	30.169913	-82.946581	15411 97TH DR	LIVE OAK	FL	32060	Phase II Funded Census Block	12/31/2015	1	
121219705003005	0336	210336	30.163996	-82.946801	15663 97TH DR	LIVE OAK	FL	32060	Phase II Funded Census Block	12/31/2015	1	
121219705003005	0336	210336	30.165320	-82.946667	15617 97TH DR	LIVE OAK	FL	32060	Phase II Funded Census Block	12/31/2015	1	
121219705003005	0336	210336	30.165352	-82.946664	15615 97TH DR	LIVE OAK	FL	32060	Phase II Funded Census Block	12/31/2015	1	
121219705003005	0336	210336	30.166524	-82.946789	15651 97TH DR	LIVE OAK	FL	32060	Phase II Funded Census Block			

Please use this tab to report Geocoded Information for locations newly built to in the prior calendar year (FCC 14-190, Paragraph 125)

15-Digit Census Block Code	NECA assigned operating company code (OCN)	Study Area Code (SAC)	Latitude (to six decimal places)	Longitude (to six decimal places)	Street address	City	State	Zip Code	Phase II-funded block or extremely high-cost census block	Date of deployment	Number of Units	Explanation (if # of units exceeds 1: e.g., a multi-dwelling unit)
121219705003005	0336	210336	30.191916	-82.937332	14262 97TH RD	LIVE OAK	FL	32060	Phase II Funded Census Block	12/31/2015	1	
121219705003005	0336	210336	30.192406	-82.939234	14234 97TH RD	LIVE OAK	FL	32060	Phase II Funded Census Block	12/31/2015	1	
121219705003005	0336	210336	30.192421	-82.938498	14244 97TH RD	LIVE OAK	FL	32060	Phase II Funded Census Block	12/31/2015	1	
121219705003005	0336	210336	30.184883	-82.938854	9386 146TH ST	LIVE OAK	FL	32060	Phase II Funded Census Block	12/31/2015	1	
121219705003005	0336	210336	30.159567	-82.930715	8953 COUNTY ROAD 252	LIVE OAK	FL	32060	Phase II Funded Census Block	12/31/2015	1	
121219705003005	0336	210336	30.159567	-82.930651	8949 COUNTY ROAD 252	LIVE OAK	FL	32060	Phase II Funded Census Block	12/31/2015	1	
121219705003005	0336	210336	30.160192	-82.937087	9361 COUNTY ROAD 252	LIVE OAK	FL	32060	Phase II Funded Census Block	12/31/2015	1	
121219705003005	0336	210336	30.160283	-82.937410	9371 COUNTY ROAD 252	LIVE OAK	FL	32060	Phase II Funded Census Block	12/31/2015	1	
121219705003005	0336	210336	30.160483	-82.938121	9393 COUNTY ROAD 252	LIVE OAK	FL	32060	Phase II Funded Census Block	12/31/2015	1	
121219705003005	0336	210336	30.162614	-82.945774	9707 COUNTY ROAD 252	LIVE OAK	FL	32060	Phase II Funded Census Block	12/31/2015	1	
121219705003005	0336	210336	30.162835	-82.947103	9761 COUNTY ROAD 252	LIVE OAK	FL	32060	Phase II Funded Census Block	12/31/2015	1	
121219705003005	0336	210336	30.163185	-82.949181	9945 COUNTY ROAD 252	LIVE OAK	FL	32060	Phase II Funded Census Block	12/31/2015	1	
121219705003005	0336	210336	30.163276	-82.952374	9917 COUNTY ROAD 252	LIVE OAK	FL	32060	Phase II Funded Census Block	12/31/2015	1	
121219705003005	0336	210336	30.161974	-82.942514	9579 COUNTY ROAD 252	LIVE OAK	FL	32060	Phase II Funded Census Block	12/31/2015	1	
121219705003005	0336	210336	30.161691	-82.941584	9505 COUNTY ROAD 252	LIVE OAK	FL	32060	Phase II Funded Census Block	12/31/2015	1	
121219705003005	0336	210336	30.173256	-82.940535	15210 93RD DR	LIVE OAK	FL	32060	Phase II Funded Census Block	12/31/2015	1	
121219705003005	0336	210336	30.173283	-82.940361	15206 93RD DR	LIVE OAK	FL	32060	Phase II Funded Census Block	12/31/2015	1	
121219705003005	0336	210336	30.166051	-82.940311	15806 93RD DR	LIVE OAK	FL	32060	Phase II Funded Census Block	12/31/2015	1	
121219705003005	0336	210336	30.166481	-82.940633	15491 93RD DR	LIVE OAK	FL	32060	Phase II Funded Census Block	12/31/2015	1	
121219705003005	0336	210336	30.168112	-82.940649	15445 93RD DR	LIVE OAK	FL	32060	Phase II Funded Census Block	12/31/2015	1	
121219705003005	0336	210336	30.168891	-82.940649	15423 93RD DR	LIVE OAK	FL	32060	Phase II Funded Census Block	12/31/2015	1	
121219705003005	0336	210336	30.169245	-82.940649	15413 93RD DR	LIVE OAK	FL	32060	Phase II Funded Census Block	12/31/2015	1	
121219705003005	0336	210336	30.165171	-82.940558	15655 93RD DR	LIVE OAK	FL	32060	Phase II Funded Census Block	12/31/2015	1	
121219705003007	0336	210336	30.200095	-82.940872	13694 93RD DR	LIVE OAK	FL	32060	Phase II Funded Census Block	12/31/2015	1	
121219705003025	0336	210336	30.162264	-82.912684	7928 COUNTY ROAD 252	LIVE OAK	FL	32060	Phase II Funded Census Block	12/31/2015	1	
121219705003029	0336	210336	30.157740	-82.933894	9133 160TH TER	LIVE OAK	FL	32060	Phase II Funded Census Block	12/31/2015	1	
121219705003029	0336	210336	30.157663	-82.930178	8955 160TH TER	LIVE OAK	FL	32060	Phase II Funded Census Block	12/31/2015	1	
121219705003029	0336	210336	30.157734	-82.930758	8983 160TH TER	LIVE OAK	FL	32060	Phase II Funded Census Block	12/31/2015	1	
121219705003029	0336	210336	30.157911	-82.931131	8987 160TH TER	LIVE OAK	FL	32060	Phase II Funded Census Block	12/31/2015	1	
121219705003029	0336	210336	30.157734	-82.933978	9137 160TH TER	LIVE OAK	FL	32060	Phase II Funded Census Block	12/31/2015	1	
121219705003029	0336	210336	30.157756	-82.933644	9121 160TH TER	LIVE OAK	FL	32060	Phase II Funded Census Block	12/31/2015	1	
121219705003029	0336	210336	30.157920	-82.934724	9135 160TH TER	LIVE OAK	FL	32060	Phase II Funded Census Block	12/31/2015	1	
121219705003030	0336	210336	30.159210	-82.937251	16009 93RD RD	LIVE OAK	FL	32060	Phase II Funded Census Block	12/31/2015	1	
121219705003030	0336	210336	30.157687	-82.934315	9152 160TH TER	LIVE OAK	FL	32060	Phase II Funded Census Block	12/31/2015	2	Geocoding
121219705003030	0336	210336	30.157687	-82.934315	9152 160TH TER # 1	LIVE OAK	FL	32060	Phase II Funded Census Block	12/31/2015	2	MDU
121219705003030	0336	210336	30.157593	-82.936996	9150 160TH TER # 1	LIVE OAK	FL	32060	Phase II Funded Census Block	12/31/2015	1	
121219705003030	0336	210336	30.157679	-82.936462	9124 160TH TER	LIVE OAK	FL	32060	Phase II Funded Census Block	12/31/2015	1	
121219705003030	0336	210336	30.157685	-82.934270	9150 160TH TER	LIVE OAK	FL	32060	Phase II Funded Census Block	12/31/2015	1	
121219705003030	0336	210336	30.157914	-82.934717	9132 160TH TER	LIVE OAK	FL	32060	Phase II Funded Census Block	12/31/2015	1	
121219705003030	0336	210336	30.157944	-82.935807	9142 160TH TER	LIVE OAK	FL	32060	Phase II Funded Census Block	12/31/2015	1	
121219705003030	0336	210336	30.157495	-82.940525	9510 160TH TER	LIVE OAK	FL	32060	Phase II Funded Census Block	12/31/2015	1	
121219705003030	0336	210336	30.159627	-82.937333	16021 93RD RD	LIVE OAK	FL	32060	Phase II Funded Census Block	12/31/2015	1	
121219705003030	0336	210336	30.154543	-82.943806	16265 95TH DR	LIVE OAK	FL	32060	Phase II Funded Census Block	12/31/2015	1	
121219705003030	0336	210336	30.157651	-82.931251	8980 160TH TER	LIVE OAK	FL	32060	Phase II Funded Census Block	12/31/2015	1	
121219705003030	0336	210336	30.157777	-82.941215	9511 160TH TER	LIVE OAK	FL	32060	Phase II Funded Census Block	12/31/2015	1	
121219705003030	0336	210336	30.157801	-82.939742	9379 160TH TER	LIVE OAK	FL	32060	Phase II Funded Census Block	12/31/2015	1	
121219705003030	0336	210336	30.157826	-82.939540	9361 160TH TER	LIVE OAK	FL	32060	Phase II Funded Census Block	12/31/2015	1	
121219705003030	0336	210336	30.157927	-82.938825	9351 160TH TER	LIVE OAK	FL	32060	Phase II Funded Census Block	12/31/2015	1	
121219705003030	0336	210336	30.160456	-82.938914	9376 COUNTY ROAD 252	LIVE OAK	FL	32060	Phase II Funded Census Block	12/31/2015	1	
121219705003030	0336	210336	30.161431	-82.941683	9500 COUNTY ROAD 252	LIVE OAK	FL	32060	Phase II Funded Census Block	12/31/2015	1	
121219705003030	0336	210336	30.162212	-82.945041	9542 COUNTY ROAD 252	LIVE OAK	FL	32060	Phase II Funded Census Block	12/31/2015	1	
121219705003030	0336	210336	30.162565	-82.947156	9576 COUNTY ROAD 252	LIVE OAK	FL	32060	Phase II Funded Census Block	12/31/2015	1	
121219705003030	0336	210336	30.154242	-82.939564	16287 93RD DR	LIVE OAK	FL	32060	Phase II Funded Census Block	12/31/2015	1	
121219705003030	0336	210336	30.154671	-82.939627	16249 93RD DR	LIVE OAK	FL	32060	Phase II Funded Census Block	12/31/2015	1	
121219705003030	0336	210336	30.154789	-82.939659	16239 93RD DR	LIVE OAK	FL	32060	Phase II Funded Census Block	12/31/2015	1	
121219705003030	0336	210336	30.156511	-82.939453	16097 93RD DR	LIVE OAK	FL	32060	Phase II Funded Census Block	12/31/2015	1	
121219705003030	0336	210336	30.156722	-82.939539	16081 93RD DR	LIVE OAK	FL	32060	Phase II Funded Census Block	12/31/2015	1	
121219705003030	0336	210336	30.154340	-82.939417	16286 93RD DR	LIVE OAK	FL	32060	Phase II Funded Census Block	12/31/2015	1	
121219705003030	0336	210336	30.154451	-82.939261	16256 93RD DR	LIVE OAK	FL	32060	Phase II Funded Census Block	12/31/2015	1	
121219705003030	0336	210336	30.155048	-82.939400	16202 93RD DR	LIVE OAK	FL	32060	Phase II Funded Census Block	12/31/2015	1	
121219705003030	0336	210336	30.163113	-82.950966	9922 COUNTY ROAD 252	LIVE OAK	FL	32060	Phase II Funded Census Block	12/31/2015	1	
121219705003030	0336	210336	30.163122	-82.952090	9980 COUNTY ROAD 252	LIVE OAK	FL	32060	Phase II Funded Census Block	12/31/2015	1	
121219705003030	0336	210336	30.156199	-82.939291	16090 93RD DR	LIVE OAK	FL	32060	Phase II Funded Census Block	12/31/2015	1	
121219705003030	0336	210336	30.156575	-82.939224	16056 93RD DR	LIVE OAK	FL	32060	Phase II Funded Census Block	12/31/2015	1	
121219705003030	0336	210336	30.161586	-82.954167	15882 97TH LN	MC ALPIN	FL	32062	Phase II Funded Census Block	12/31/2015	1	
121219705003032	0336	210336	30.162763	-82.958390	10384 COUNTY ROAD 252	LIVE OAK	FL	32060	Phase II Funded Census Block	12/31/2015	1	
121219705003032	0336	210336	30.162812	-82.956749	10148 COUNTY ROAD 252	LIVE OAK	FL	32060	Phase II Funded Census Block	12/31/2015	1	
121219705003032	0336	210336	30.162876	-82.958042	10176 COUNTY ROAD 252	LIVE OAK	FL	32060	Phase II Funded Census Block	12/31/2015	1	
121219705003032	0336	210336	30.162876	-82.957771	10162 COUNTY ROAD 252	LIVE OAK	FL	32060	Phase II Funded Census Block	12/31/2015	1	
121219705003032	0336	210336	30.162783	-82.962321	10356 COUNTY ROAD 252	LIVE OAK	FL	32060	Phase II Funded Census Block	12/31/2015	2	Geocoding
121219705003032	0336	210336	30.162863	-82.959026	10316 COUNTY ROAD 252	LIVE OAK	FL	32060	Phase II Funded Census Block	12/31/2015	1	
121219705003032	0336	210336	30.162783	-82.962321	10518 COUNTY ROAD 252	LIVE OAK	FL	32060	Phase II Funded Census Block	12/31/2015	2	Geocoding
121219705003032	0336	210336	30.162863	-82.959972	10514 COUNTY ROAD 252	LIVE OAK	FL	32060	Phase II Funded Census Block	12/31/2015	1	
121219705003033	0336	210336	30.162930	-82.958197	10195 COUNTY ROAD 252	LIVE OAK	FL	32060	Phase II Funded Census Block	12/31/2015	1	
121219705003033	0336	210336	30.162778	-82.961616	10341 COUNTY ROAD 252	LIVE OAK	FL	32060	Phase II Funded Census Block	12/31/2015	1	
121219705003033	0336	210336	30.174771	-82.979183	11190 150TH ST	MC ALPIN	FL	32062	Phase II Funded Census Block	12/31/2015	1	
121219705003033	0336	210336	30.177759	-82.957981	10172 150TH ST	MC ALPIN	FL	32062	Phase II Funded Census Block	12/31/2015	1	
121219705003033	0336	210336	30.177875	-82.960437	10370 150TH ST	MC ALPIN	FL	32062	Phase II Funded Census Block	12/31/2015	1	
121219705003033	0336	210336	30.177889	-82.959912	10338 150TH ST	MC ALPIN	FL	32062	Phase II Funded Census Block	12/31/2015	1	
121219705003033	0336	210336	30.177956	-82.961645	10342 150TH ST	MC ALPIN	FL	32062	Phase II Funded Census Block	12/31/2015	1	
121219705003033	0336	210336	30.179964	-82.970604	10328 150TH ST	MC ALPIN	FL	32062	Phase II Funded Census Block	12/31/2015	1	
121219705003033	0											

Please use this tab to report Geocoded Information for locations newly built to in the prior calendar year (FCC 14-190, Paragraph 125)

15-Digit Census Block Code	NECA assigned operating company code (OCN)	Study Area Code (SAC)	Latitude (to six decimal places)	Longitude (to six decimal places)	Street address	City	State	Zip Code	Phase II-funded block or extremely high-cost census block	Date of deployment	Number of Units	Explanation (if # of units exceeds 1; e.g., a multi-dwelling unit)
121219705003033	0336	210336	30.183281	-82.971295	10926 150TH ST	MC ALPIN	FL	32062	Phase II Funded Census Block	12/31/2015	1	
121219705003033	0336	210336	30.170006	-82.973912	15290 US HIGHWAY 129	MC ALPIN	FL	32062	Phase II Funded Census Block	12/31/2015	1	
121219705003035	0336	210336	30.188163	-82.986823	11182 144TH ST	MC ALPIN	FL	32062	Phase II Funded Census Block	12/31/2015	1	
121219705003035	0336	210336	30.191626	-82.986834	10726 142ND ST	MC ALPIN	FL	32062	Phase II Funded Census Block	12/31/2015	1	
121219705003035	0336	210336	30.191553	-82.971259	10902 142ND ST	MC ALPIN	FL	32062	Phase II Funded Census Block	12/31/2015	1	
121219705003035	0336	210336	30.191623	-82.974325	11138 142ND ST	MC ALPIN	FL	32062	Phase II Funded Census Block	12/31/2015	1	
121219705003035	0336	210336	30.188186	-82.984487	11150 144TH ST	MC ALPIN	FL	32062	Phase II Funded Census Block	12/31/2015	1	
121219705003035	0336	210336	30.181088	-82.971056	10937 150TH ST	MC ALPIN	FL	32062	Phase II Funded Census Block	12/31/2015	1	
121219705003035	0336	210336	30.174498	-82.979176	11193 150TH ST	MC ALPIN	FL	32062	Phase II Funded Census Block	12/31/2015	1	
121219705003036	0336	210336	30.189208	-82.975265	14265 111TH PLA	UVE OAK	FL	32062	Phase II Funded Census Block	12/31/2015	1	
121219705003058	0336	210336	30.141395	-82.951919	16896 US HIGHWAY 129	MC ALPIN	FL	32062	Phase II Funded Census Block	12/31/2015	1	
121219705003061	0336	210336	30.136948	-82.951333	17206 US HIGHWAY 129	MC ALPIN	FL	32062	Phase II Funded Census Block	12/31/2015	1	
121219705003061	0336	210336	30.137186	-82.951516	17204 US HIGHWAY 129	MC ALPIN	FL	32062	Phase II Funded Census Block	12/31/2015	1	
121219705003061	0336	210336	30.138236	-82.951699	17094 US HIGHWAY 129	MC ALPIN	FL	32062	Phase II Funded Census Block	12/31/2015	1	
121219705003061	0336	210336	30.126575	-82.944341	95485 178TH ST	MC ALPIN	FL	32062	Phase II Funded Census Block	12/31/2015	1	
121219705003061	0336	210336	30.123257	-82.945090	9563 180TH ST	MC ALPIN	FL	32062	Phase II Funded Census Block	12/31/2015	1	
121219705003061	0336	210336	30.123262	-82.945130	9567 180TH ST	MC ALPIN	FL	32062	Phase II Funded Census Block	12/31/2015	1	
121219705003061	0336	210336	30.123328	-82.945262	9573 180TH ST	MC ALPIN	FL	32062	Phase II Funded Census Block	12/31/2015	1	
121219705003061	0336	210336	30.123412	-82.945292	9581 180TH ST	MC ALPIN	FL	32062	Phase II Funded Census Block	12/31/2015	1	
121219705003061	0336	210336	30.123727	-82.945309	9593 180TH ST	MC ALPIN	FL	32062	Phase II Funded Census Block	12/31/2015	1	
121219705003061	0336	210336	30.126544	-82.945829	9705 180TH ST	MC ALPIN	FL	32062	Phase II Funded Census Block	12/31/2015	1	
121219705003061	0336	210336	30.126545	-82.947380	9767 180TH ST	MC ALPIN	FL	32062	Phase II Funded Census Block	12/31/2015	1	
121219705003061	0336	210336	30.126719	-82.945935	9721 180TH ST	MC ALPIN	FL	32062	Phase II Funded Census Block	12/31/2015	1	
121219705003061	0336	210336	30.136738	-82.951466	17224 US HIGHWAY 129	MC ALPIN	FL	32062	Phase II Funded Census Block	12/31/2015	1	
121219705003061	0336	210336	30.139277	-82.946350	9578 170TH TER	MC ALPIN	FL	32062	Phase II Funded Census Block	12/31/2015	1	
121219705003069	0336	210336	30.116458	-82.935336	18255 91ST RD	MC ALPIN	FL	32062	Phase II Funded Census Block	12/31/2015	1	
121219705003069	0336	210336	30.120721	-82.940230	9374 182ND ST	MC ALPIN	FL	32062	Phase II Funded Census Block	12/31/2015	1	
121219705003069	0336	210336	30.113273	-82.934510	9184 184TH TER	MC ALPIN	FL	32062	Phase II Funded Census Block	12/31/2015	1	
121219705003069	0336	210336	30.113424	-82.934671	9163 184TH TER	MC ALPIN	FL	32062	Phase II Funded Census Block	12/31/2015	1	
121219705003069	0336	210336	30.113547	-82.934320	9147 184TH TER	MC ALPIN	FL	32062	Phase II Funded Census Block	12/31/2015	1	
121219705003069	0336	210336	30.109524	-82.948252	18662 US HIGHWAY 129	MC ALPIN	FL	32062	Phase II Funded Census Block	12/31/2015	1	
121219705003069	0336	210336	30.104886	-82.928901	18889 89TH RD	MC ALPIN	FL	32062	Phase II Funded Census Block	12/31/2015	1	
121219705003075	0336	210336	30.126116	-82.950265	17828 US HIGHWAY 129	MC ALPIN	FL	32062	Phase II Funded Census Block	12/31/2015	1	
121219705003075	0336	210336	30.126583	-82.950319	17816 US HIGHWAY 129	MC ALPIN	FL	32062	Phase II Funded Census Block	12/31/2015	1	
121219705003075	0336	210336	30.109214	-82.912705	18268 US HIGHWAY 129	MC ALPIN	FL	32062	Phase II Funded Census Block	12/31/2015	1	
121219705003077	0336	210336	30.094143	-82.931396	8994 196TH ST	MC ALPIN	FL	32062	Phase II Funded Census Block	12/31/2015	1	
121219705003077	0336	210336	30.090398	-82.928927	19699 89TH RD	MC ALPIN	FL	32062	Phase II Funded Census Block	12/31/2015	1	
121219705003077	0336	210336	30.090674	-82.928928	19691 89TH RD	MC ALPIN	FL	32062	Phase II Funded Census Block	12/31/2015	1	
121219705003077	0336	210336	30.091442	-82.928942	19659 89TH RD	MC ALPIN	FL	32062	Phase II Funded Census Block	12/31/2015	1	
121219705003077	0336	210336	30.088771	-82.928908	19839 89TH RD	MC ALPIN	FL	32062	Phase II Funded Census Block	12/31/2015	1	
121219705003077	0336	210336	30.089120	-82.928908	19809 89TH RD	MC ALPIN	FL	32062	Phase II Funded Census Block	12/31/2015	1	
121219705003077	0336	210336	30.089167	-82.928908	19805 89TH RD	MC ALPIN	FL	32062	Phase II Funded Census Block	12/31/2015	1	
121219705003077	0336	210336	30.086929	-82.929197	8913 200TH ST	O BRIEN	FL	32071	Phase II Funded Census Block	12/31/2015	1	
121219705003078	0336	210336	30.101472	-82.928974	19212 89TH RD	MC ALPIN	FL	32062	Phase II Funded Census Block	12/31/2015	1	
121219705003078	0336	210336	30.101481	-82.929109	19208 89TH RD	MC ALPIN	FL	32062	Phase II Funded Census Block	12/31/2015	1	
121219705003078	0336	210336	30.101498	-82.930231	19222 89TH RD	MC ALPIN	FL	32062	Phase II Funded Census Block	12/31/2015	1	
121219705003078	0336	210336	30.101499	-82.930088	19216 89TH RD	MC ALPIN	FL	32062	Phase II Funded Census Block	12/31/2015	1	
121219705003078	0336	210336	30.101593	-82.928686	19088 89TH RD	MC ALPIN	FL	32062	Phase II Funded Census Block	12/31/2015	1	
121219705003078	0336	210336	30.104653	-82.928839	19018 89TH RD	MC ALPIN	FL	32062	Phase II Funded Census Block	12/31/2015	1	
121219705003085	0336	210336	30.121702	-82.912000	18048 81ST RD	MC ALPIN	FL	32062	Phase II Funded Census Block	12/31/2015	1	
121219705003085	0336	210336	30.110162	-82.912239	18669 81ST RD	MC ALPIN	FL	32062	Phase II Funded Census Block	12/31/2015	1	
121219705003085	0336	210336	30.110944	-82.912359	18685 81ST RD	MC ALPIN	FL	32062	Phase II Funded Census Block	12/31/2015	1	
121219705003086	0336	210336	30.121618	-82.902778	18094 77TH PL	MC ALPIN	FL	32062	Phase II Funded Census Block	12/31/2015	1	
121219705003086	0336	210336	30.121846	-82.902674	18080 77TH PL	MC ALPIN	FL	32062	Phase II Funded Census Block	12/31/2015	1	
121219705003086	0336	210336	30.122485	-82.902395	18028 77TH PL	MC ALPIN	FL	32062	Phase II Funded Census Block	12/31/2015	1	
121219705003086	0336	210336	30.121954	-82.902966	18055 77TH PL	MC ALPIN	FL	32062	Phase II Funded Census Block	12/31/2015	1	
121219705003086	0336	210336	30.122595	-82.902685	18029 77TH PL	MC ALPIN	FL	32062	Phase II Funded Census Block	12/31/2015	1	
121219705003086	0336	210336	30.123574	-82.906184	7758 180TH ST	MC ALPIN	FL	32062	Phase II Funded Census Block	12/31/2015	1	
121219705003086	0336	210336	30.123577	-82.905908	7710 180TH ST	MC ALPIN	FL	32062	Phase II Funded Census Block	12/31/2015	1	
121219705003087	0336	210336	30.122213	-82.899350	7508 180TH ST	MC ALPIN	FL	32062	Phase II Funded Census Block	12/31/2015	1	
121219705003087	0336	210336	30.123050	-82.902030	7536 180TH ST	MC ALPIN	FL	32062	Phase II Funded Census Block	12/31/2015	1	
121219705003087	0336	210336	30.122842	-82.901157	7501 180TH ST	MC ALPIN	FL	32062	Phase II Funded Census Block	12/31/2015	1	
121219705003087	0336	210336	30.123261	-82.902223	7569 180TH ST	MC ALPIN	FL	32062	Phase II Funded Census Block	12/31/2015	1	
121219705003087	0336	210336	30.123731	-82.893682	7591 180TH ST	MC ALPIN	FL	32062	Phase II Funded Census Block	12/31/2015	1	
121219705003087	0336	210336	30.123867	-82.904913	7789 180TH ST	MC ALPIN	FL	32062	Phase II Funded Census Block	12/31/2015	1	
121219705003088	0336	210336	30.122341	-82.899063	4109 180TH ST	MC ALPIN	FL	32062	Phase II Funded Census Block	12/31/2015	3	Geocoding
121219705003088	0336	210336	30.122341	-82.899063	4145 180TH ST	MC ALPIN	FL	32062	Phase II Funded Census Block	12/31/2015	3	Geocoding
121219705003088	0336	210336	30.122341	-82.899063	4791 180TH ST	MC ALPIN	FL	32062	Phase II Funded Census Block	12/31/2015	3	Geocoding
121219705003088	0336	210336	30.124163	-82.844000	4792 180TH ST	MC ALPIN	FL	32062	Phase II Funded Census Block	12/31/2015	1	
121219705003088	0336	210336	30.124173	-82.841879	4789 180TH ST	MC ALPIN	FL	32062	Phase II Funded Census Block	12/31/2015	1	
121219705003088	0336	210336	30.124177	-82.840899	4777 180TH ST	MC ALPIN	FL	32062	Phase II Funded Census Block	12/31/2015	1	
121219705003088	0336	210336	30.124240	-82.837640	4737 180TH ST	MC ALPIN	FL	32062	Phase II Funded Census Block	12/31/2015	1	
121219705003088	0336	210336	30.122386	-82.896196	7311 180TH ST	MC ALPIN	FL	32062	Phase II Funded Census Block	12/31/2015	1	
121219705003088	0336	210336	30.122397	-82.896428	7323 180TH ST	MC ALPIN	FL	32062	Phase II Funded Census Block	12/31/2015	1	
121219705003088	0336	210336	30.122415	-82.896855	7345 180TH ST	MC ALPIN	FL	32062	Phase II Funded Census Block	12/31/2015	1	
121219705003088	0336	210336	30.122440	-82.897513	7387 180TH ST	MC ALPIN	FL	32062	Phase II Funded Census Block	12/31/2015	1	
121219705003093	0336	210336	30.127573	-82.885278	6741 178TH ST	MC ALPIN	FL	32062	Phase II Funded Census Block	12/31/2015	1	
121219705003095	0336	210336	30.119502	-82.903520	18230 77TH PL	MC ALPIN	FL	32062	Phase II Funded Census Block	12/31/2015	1	
121219705003095	0336	210336	30.119798	-82.903703	18204 77TH PL	MC ALPIN	FL	32062	Phase II Funded Census Block	12/31/2015	1	
121219705003095	0336	210336	30.108610	-82.912039	18820 81ST RD	MC ALPIN	FL	32062	Phase II Funded Census Block	12/31/2015	1	
121219705003095	0336	210336	30.116386	-82.908249	7755 182ND PL	MC ALPIN	FL	32062	Phase II Funded Census Block	12/31/2015	1	
1212197050												

Please use this tab to report Geocoded Information for locations newly built to in the prior calendar year (FCC 14-190, Paragraph 125)

15-Digit Census Block Code	NECA assigned operating company code (OCN)	Study Area Code (SAC)	Latitude (to six decimal places)	Longitude (to six decimal places)	Street address	City	State	Zip Code	Phase II-funded block or extremely high-cost census block	Date of deployment	Number of Units	Explanation (if # of units exceeds 1; e.g., a multi-dwelling unit)
121219705003097	0336	210336	30.113912	-82.897189	18490 73RD PL	MC ALPIN	FL	32062	Phase II Funded Census Block	12/31/2015	1	
121219705003097	0336	210336	30.114679	-82.897460	18225 73RD PL	MC ALPIN	FL	32062	Phase II Funded Census Block	12/31/2015	1	
121219705003097	0336	210336	30.117960	-82.900083	18431 75TH PL	MC ALPIN	FL	32062	Phase II Funded Census Block	12/31/2015	1	
121219705003097	0336	210336	30.119185	-82.897553	18251 73RD PL	MC ALPIN	FL	32062	Phase II Funded Census Block	12/31/2015	1	
121219705003097	0336	210336	30.121635	-82.893279	7114 180TH ST	MC ALPIN	FL	32062	Phase II Funded Census Block	12/31/2015	1	
121219705003097	0336	210336	30.112906	-82.890067	18493 69TH DR	MC ALPIN	FL	32062	Phase II Funded Census Block	12/31/2015	1	
121219705003097	0336	210336	30.114732	-82.889907	18425 69TH DR	MC ALPIN	FL	32062	Phase II Funded Census Block	12/31/2015	1	
121219705003097	0336	210336	30.116150	-82.890029	18401 69TH DR	MC ALPIN	FL	32062	Phase II Funded Census Block	12/31/2015	1	
121219705003097	0336	210336	30.114082	-82.897191	18472 73RD PL	MC ALPIN	FL	32062	Phase II Funded Census Block	12/31/2015	1	
121219705003097	0336	210336	30.115022	-82.897211	18450 73RD PL	MC ALPIN	FL	32062	Phase II Funded Census Block	12/31/2015	1	
121219705003097	0336	210336	30.115645	-82.897229	18420 73RD PL	MC ALPIN	FL	32062	Phase II Funded Census Block	12/31/2015	1	
121219705003097	0336	210336	30.115888	-82.897231	18408 73RD PL	MC ALPIN	FL	32062	Phase II Funded Census Block	12/31/2015	1	
121219705003097	0336	210336	30.119354	-82.897242	18240 73RD PL	MC ALPIN	FL	32062	Phase II Funded Census Block	12/31/2015	1	
121219705003097	0336	210336	30.111402	-82.897131	18668 73RD PL	MC ALPIN	FL	32062	Phase II Funded Census Block	12/31/2015	1	
121219705003097	0336	210336	30.112705	-82.897158	18618 73RD PL	MC ALPIN	FL	32062	Phase II Funded Census Block	12/31/2015	1	
121219705003097	0336	210336	30.112583	-82.897420	18451 73RD PL	MC ALPIN	FL	32062	Phase II Funded Census Block	12/31/2015	1	
121219705003097	0336	210336	30.114078	-82.897509	18481 73RD PL	MC ALPIN	FL	32062	Phase II Funded Census Block	12/31/2015	1	
121219705003097	0336	210336	30.114141	-82.897452	18283 73RD PL	MC ALPIN	FL	32062	Phase II Funded Census Block	12/31/2015	1	
121219705003097	0336	210336	30.115530	-82.897543	18433 73RD PL	MC ALPIN	FL	32062	Phase II Funded Census Block	12/31/2015	1	
121219705003097	0336	210336	30.118984	-82.897547	18261 73RD PL	MC ALPIN	FL	32062	Phase II Funded Census Block	12/31/2015	1	
121219705003097	0336	210336	30.119346	-82.897558	18243 73RD PL	MC ALPIN	FL	32062	Phase II Funded Census Block	12/31/2015	1	
121219705003097	0336	210336	30.110386	-82.897399	18671 73RD PL	MC ALPIN	FL	32062	Phase II Funded Census Block	12/31/2015	1	
121219705003097	0336	210336	30.111398	-82.897449	18653 73RD PL	MC ALPIN	FL	32062	Phase II Funded Census Block	12/31/2015	1	
121219705003097	0336	210336	30.112245	-82.897468	18621 73RD PL	MC ALPIN	FL	32062	Phase II Funded Census Block	12/31/2015	1	
121219705003097	0336	210336	30.112433	-82.897471	18605 73RD PL	MC ALPIN	FL	32062	Phase II Funded Census Block	12/31/2015	1	
121219705003097	0336	210336	30.120470	-82.898645	18060 75TH PL	MC ALPIN	FL	32062	Phase II Funded Census Block	12/31/2015	1	
121219705003097	0336	210336	30.117796	-82.900072	18443 75TH PL	MC ALPIN	FL	32062	Phase II Funded Census Block	12/31/2015	1	
121219705003097	0336	210336	30.118548	-82.900337	18279 75TH PL	MC ALPIN	FL	32062	Phase II Funded Census Block	12/31/2015	1	
121219705003097	0336	210336	30.119407	-82.900113	18221 75TH PL	MC ALPIN	FL	32062	Phase II Funded Census Block	12/31/2015	1	
121219705003097	0336	210336	30.120729	-82.898242	18053 75TH PL	MC ALPIN	FL	32062	Phase II Funded Census Block	12/31/2015	1	
121219705003097	0336	210336	30.113844	-82.900380	18603 75TH PL	MC ALPIN	FL	32062	Phase II Funded Census Block	12/31/2015	1	
121219705003097	0336	210336	30.114630	-82.899886	18675 75TH PL	MC ALPIN	FL	32062	Phase II Funded Census Block	12/31/2015	1	
121219705003097	0336	210336	30.107423	-82.901036	7393 188TH PL	MC ALPIN	FL	32062	Phase II Funded Census Block	12/31/2015	1	
121219705003097	0336	210336	30.127311	-82.895579	17679 73RD PL	MC ALPIN	FL	32062	Phase II Funded Census Block	12/31/2015	1	
121219705003097	0336	210336	30.122143	-82.896906	7390 180TH ST	MC ALPIN	FL	32062	Phase II Funded Census Block	12/31/2015	1	
121219705003098	0336	210336	30.122731	-82.895403	18030 73RD RD	MC ALPIN	FL	32062	Phase II Funded Census Block	12/31/2015	1	
121219705003098	0336	210336	30.120733	-82.889074	6930 180TH ST	MC ALPIN	FL	32062	Phase II Funded Census Block	12/31/2015	1	
121219705003098	0336	210336	30.120043	-82.879557	6769 180TH ST	MC ALPIN	FL	32062	Phase II Funded Census Block	12/31/2015	1	
121219705003098	0336	210336	30.120634	-82.888392	6931 180TH ST	MC ALPIN	FL	32062	Phase II Funded Census Block	12/31/2015	1	
121219705003098	0336	210336	30.120780	-82.889043	6929 180TH ST	MC ALPIN	FL	32062	Phase II Funded Census Block	12/31/2015	1	
121219705003098	0336	210336	30.120961	-82.889538	6941 180TH ST	MC ALPIN	FL	32062	Phase II Funded Census Block	12/31/2015	1	
121219705003098	0336	210336	30.121153	-82.889849	6949 180TH ST	MC ALPIN	FL	32062	Phase II Funded Census Block	12/31/2015	1	
121219705003098	0336	210336	30.121224	-82.890085	6975 180TH ST	MC ALPIN	FL	32062	Phase II Funded Census Block	12/31/2015	1	
121219705003098	0336	210336	30.121892	-82.893066	7167 180TH ST	MC ALPIN	FL	32062	Phase II Funded Census Block	12/31/2015	1	
121219705003102	0336	210336	30.120243	-82.879873	6900 180TH ST	MC ALPIN	FL	32062	Phase II Funded Census Block	12/31/2015	1	
121219705003102	0336	210336	30.119450	-82.889711	18296 69TH DR	MC ALPIN	FL	32062	Phase II Funded Census Block	12/31/2015	1	
121219705003102	0336	210336	30.119499	-82.889704	18282 69TH DR	MC ALPIN	FL	32062	Phase II Funded Census Block	12/31/2015	1	
121219705003102	0336	210336	30.117374	-82.889773	18244 69TH DR	MC ALPIN	FL	32062	Phase II Funded Census Block	12/31/2015	1	
121219705003102	0336	210336	30.120240	-82.889726	18216 69TH DR	MC ALPIN	FL	32062	Phase II Funded Census Block	12/31/2015	1	
121219705003102	0336	210336	30.120043	-82.879579	6778 180TH ST	MC ALPIN	FL	32062	Phase II Funded Census Block	12/31/2015	1	
121219705003103	0336	210336	30.107984	-82.890986	6978 192ND ST	MC ALPIN	FL	32062	Phase II Funded Census Block	12/31/2015	1	
121219705003110	0336	210336	30.104124	-82.912348	19037 81ST RD	MC ALPIN	FL	32062	Phase II Funded Census Block	12/31/2015	1	
121219705003110	0336	210336	30.104482	-82.912349	19013 81ST RD	MC ALPIN	FL	32062	Phase II Funded Census Block	12/31/2015	1	
121219705003110	0336	210336	30.107474	-82.912340	18831 81ST RD	MC ALPIN	FL	32062	Phase II Funded Census Block	12/31/2015	1	
121219705004000	0336	210336	30.186064	-82.998461	14456 121ST DR	LIVE OAK	FL	32060	Phase II Funded Census Block	12/31/2015	1	
121219705004000	0336	210336	30.187949	-82.998503	14410 121ST DR	LIVE OAK	FL	32060	Phase II Funded Census Block	12/31/2015	1	
121219705004000	0336	210336	30.180212	-82.987714	14682 117TH RD	MC ALPIN	FL	32062	Phase II Funded Census Block	12/31/2015	1	
121219705004000	0336	210336	30.175309	-82.987761	14850 117TH RD	MC ALPIN	FL	32062	Phase II Funded Census Block	12/31/2015	1	
121219705004000	0336	210336	30.179074	-82.987938	14848 117TH RD	MC ALPIN	FL	32062	Phase II Funded Census Block	12/31/2015	1	
121219705004000	0336	210336	30.175221	-82.987759	14853 117TH RD	MC ALPIN	FL	32062	Phase II Funded Census Block	12/31/2015	1	
121219705004000	0336	210336	30.175572	-82.987766	14841 117TH RD	MC ALPIN	FL	32062	Phase II Funded Census Block	12/31/2015	1	
121219705004000	0336	210336	30.180124	-82.987718	14685 117TH RD	MC ALPIN	FL	32062	Phase II Funded Census Block	12/31/2015	1	
121219705004001	0336	210336	30.191460	-82.998819	14099 121ST DR	LIVE OAK	FL	32060	Phase II Funded Census Block	12/31/2015	1	
121219705004001	0336	210336	30.193500	-82.998819	14053 121ST DR	LIVE OAK	FL	32060	Phase II Funded Census Block	12/31/2015	1	
121219705004002	0336	210336	30.185393	-82.998851	14636 121ST DR	LIVE OAK	FL	32060	Phase II Funded Census Block	12/31/2015	1	
121219705004002	0336	210336	30.182422	-82.998701	14685 121ST DR	LIVE OAK	FL	32060	Phase II Funded Census Block	12/31/2015	1	
121219705004002	0336	210336	30.186853	-82.999944	12378 144TH TER	LIVE OAK	FL	32060	Phase II Funded Census Block	12/31/2015	1	
121219705004002	0336	210336	30.187117	-83.000431	12377 144TH TER	LIVE OAK	FL	32060	Phase II Funded Census Block	12/31/2015	1	
121219705004002	0336	210336	30.187127	-82.999956	12345 144TH TER	LIVE OAK	FL	32060	Phase II Funded Census Block	12/31/2015	1	
121219705004003	0336	210336	30.187026	-82.998809	14447 121ST DR	LIVE OAK	FL	32060	Phase II Funded Census Block	12/31/2015	1	
121219705004004	0336	210336	30.190729	-82.999729	12192 142ND TER	LIVE OAK	FL	32060	Phase II Funded Census Block	12/31/2015	1	
121219705004005	0336	210336	30.185812	-83.030142	14626 137TH RD	LIVE OAK	FL	32060	Phase II Funded Census Block	12/31/2015	1	
121219705004005	0336	210336	30.185851	-83.030142	14622 137TH RD	LIVE OAK	FL	32060	Phase II Funded Census Block	12/31/2015	1	
121219705004005	0336	210336	30.188604	-83.055449	14768 144TH ST	LIVE OAK	FL	32060	Phase II Funded Census Block	12/31/2015	1	
121219705004005	0336	210336	30.188847	-83.056393	14937 144TH ST	LIVE OAK	FL	32060	Phase II Funded Census Block	12/31/2015	1	
121219705004005	0336	210336	30.188898	-83.055867	14917 144TH ST	LIVE OAK	FL	32060	Phase II Funded Census Block	12/31/2015	1	
121219705004005	0336	210336	30.173987	-83.021649	13307 COUNTY ROAD 252	LIVE OAK	FL	32060	Phase II Funded Census Block	12/31/2015	1	
121219705004008	0336	210336	30.172623	-83.063768	15173 N COUNTY ROAD 349	LIVE OAK	FL	32060	Phase II Funded Census Block	12/31/2015	1	
121219705004008	0336	210336	30.173815	-83.021823	13302 COUNTY ROAD 252	LIVE OAK	FL	32060	Phase II Funded Census Block	12/31/2015	1	
121219705004008	0336	210336	30.172063	-83.021420	15414 133RD PL	LIVE OAK	FL	32060	Phase II Funded Census Block	12/31/2015	1	
121219705004008	0336	210336	30.173693	-83.036567	13384 COUNTY ROAD 252	LIVE OAK	FL	32060	Phase II Funded Census Block	12/31/2015	1	
121219705004009	0336											

Please use this tab to report Geocoded Information for locations newly built in the prior calendar year (FCC 14-190, Paragraph 125)

15-Digit Census Block Code	NECA assigned operating company code (OCN)	Study Area Code (SAC)	Latitude (to six decimal places)	Longitude (to six decimal places)	Street address	City	State	Zip Code	Phase II-funded block or extremely high-cost census block	Date of deployment	Number of Units	Explanation (if # of units exceeds 1: e.g., a multi-dwelling unit)
121219705004012	0336	210336	30.158225	-82.996665	11973 160TH TER	MC ALPIN	FL	32062	Phase II Funded Census Block	12/31/2015	1	
121219705004012	0336	210336	30.158405	-82.998544	12163 160TH TER	MC ALPIN	FL	32062	Phase II Funded Census Block	12/31/2015	1	
121219705004012	0336	210336	30.148324	-83.010748	12380 162ND TER	MC ALPIN	FL	32062	Phase II Funded Census Block	12/31/2015	1	
121219705004012	0336	210336	30.148354	-83.002597	12346 162ND TER	MC ALPIN	FL	32062	Phase II Funded Census Block	12/31/2015	1	
121219705004012	0336	210336	30.149080	-83.002275	12140 162ND TER	MC ALPIN	FL	32062	Phase II Funded Census Block	12/31/2015	1	
121219705004012	0336	210336	30.150765	-83.002476	12364 162ND TER	MC ALPIN	FL	32062	Phase II Funded Census Block	12/31/2015	1	
121219705004012	0336	210336	30.153935	-82.994862	12111 162ND TER	MC ALPIN	FL	32062	Phase II Funded Census Block	12/31/2015	1	
121219705004012	0336	210336	30.154089	-82.995471	12125 162ND TER	MC ALPIN	FL	32062	Phase II Funded Census Block	12/31/2015	1	
121219705004014	0336	210336	30.157613	-83.002519	12369 160TH TER	MC ALPIN	FL	32062	Phase II Funded Census Block	12/31/2015	1	
121219705004015	0336	210336	30.157911	-82.996425	11916 160TH TER	MC ALPIN	FL	32062	Phase II Funded Census Block	12/31/2015	1	
121219705004015	0336	210336	30.157856	-82.994380	11737 160TH TER	MC ALPIN	FL	32062	Phase II Funded Census Block	12/31/2015	1	
121219705004015	0336	210336	30.157993	-82.996668	11966 160TH TER	MC ALPIN	FL	32062	Phase II Funded Census Block	12/31/2015	1	
121219705004015	0336	210336	30.157495	-83.001894	12330 160TH TER	MC ALPIN	FL	32062	Phase II Funded Census Block	12/31/2015	1	
121219705004015	0336	210336	30.156979	-83.003169	12398 160TH TER	MC ALPIN	FL	32062	Phase II Funded Census Block	12/31/2015	1	
121219705004015	0336	210336	30.157367	-83.002381	12366 160TH TER	MC ALPIN	FL	32062	Phase II Funded Census Block	12/31/2015	1	
121219705004015	0336	210336	30.148233	-83.003103	12383 162ND TER	MC ALPIN	FL	32062	Phase II Funded Census Block	12/31/2015	1	
121219705004016	0336	210336	30.163992	-83.012698	15692 129TH RD	MC ALPIN	FL	32062	Phase II Funded Census Block	12/31/2015	1	
121219705004016	0336	210336	30.166351	-83.012773	15614 129TH RD	MC ALPIN	FL	32062	Phase II Funded Census Block	12/31/2015	1	
121219705004016	0336	210336	30.161294	-83.012611	15816 129TH RD	MC ALPIN	FL	32062	Phase II Funded Census Block	12/31/2015	1	
121219705004016	0336	210336	30.159272	-83.012561	16016 129TH RD	MC ALPIN	FL	32062	Phase II Funded Census Block	12/31/2015	1	
121219705004018	0336	210336	30.152208	-83.021837	13391 164TH ST	MC ALPIN	FL	32062	Phase II Funded Census Block	12/31/2015	1	
121219705004018	0336	210336	30.152211	-83.021387	13357 164TH ST	MC ALPIN	FL	32062	Phase II Funded Census Block	12/31/2015	1	
121219705004018	0336	210336	30.159447	-83.012564	15894 129TH RD	MC ALPIN	FL	32062	Phase II Funded Census Block	12/31/2015	1	
121219705004018	0336	210336	30.160066	-83.012572	15864 129TH RD	MC ALPIN	FL	32062	Phase II Funded Census Block	12/31/2015	1	
121219705004018	0336	210336	30.160745	-83.012833	15897 129TH RD	MC ALPIN	FL	32062	Phase II Funded Census Block	12/31/2015	1	
121219705004035	0336	210336	30.115068	-83.012604	18417 129TH RD	MC ALPIN	FL	32062	Phase II Funded Census Block	12/31/2015	1	
121219705004036	0336	210336	30.118910	-83.010515	12736 182ND ST	MC ALPIN	FL	32062	Phase II Funded Census Block	12/31/2015	1	
121219705004036	0336	210336	30.108210	-83.012400	18404 129TH RD	MC ALPIN	FL	32062	Phase II Funded Census Block	12/31/2015	1	
121219705004036	0336	210336	30.118882	-83.010948	12750 182ND ST	MC ALPIN	FL	32062	Phase II Funded Census Block	12/31/2015	1	
121219705004037	0336	210336	30.137393	-83.006433	12532 172ND ST	MC ALPIN	FL	32062	Phase II Funded Census Block	12/31/2015	1	
121219705004037	0336	210336	30.137439	-83.008004	12726 172ND ST	MC ALPIN	FL	32062	Phase II Funded Census Block	12/31/2015	1	
121219705004037	0336	210336	30.135771	-83.004116	17293 125TH RD	MC ALPIN	FL	32062	Phase II Funded Census Block	12/31/2015	1	
121219705004037	0336	210336	30.126827	-83.012388	17668 129TH RD	MC ALPIN	FL	32062	Phase II Funded Census Block	12/31/2015	1	
121219705004037	0336	210336	30.128679	-83.012503	17684 129TH RD	MC ALPIN	FL	32062	Phase II Funded Census Block	12/31/2015	1	
121219705004039	0336	210336	30.141053	-83.012436	17048 129TH RD	MC ALPIN	FL	32062	Phase II Funded Census Block	12/31/2015	1	
121219705004040	0336	210336	30.136658	-83.004050	17242 125TH RD	MC ALPIN	FL	32062	Phase II Funded Census Block	12/31/2015	1	
121219705004054	0336	210336	30.158656	-82.959102	16047 US HIGHWAY 129	MC ALPIN	FL	32062	Phase II Funded Census Block	12/31/2015	1	
121219705004054	0336	210336	30.158860	-82.959470	16027 US HIGHWAY 129	MC ALPIN	FL	32062	Phase II Funded Census Block	12/31/2015	1	
121219705004054	0336	210336	30.159000	-82.959138	16023 US HIGHWAY 129	MC ALPIN	FL	32062	Phase II Funded Census Block	12/31/2015	1	
121219705004054	0336	210336	30.150877	-82.952000	16417 99TH LN	MC ALPIN	FL	32062	Phase II Funded Census Block	12/31/2015	1	
121219705004057	0336	210336	30.124507	-82.951026	17843 99TH DR	MC ALPIN	FL	32062	Phase II Funded Census Block	12/31/2015	1	
121219705004057	0336	210336	30.115787	-82.970690	10909 184TH ST	MC ALPIN	FL	32062	Phase II Funded Census Block	12/31/2015	1	
121219705004057	0336	210336	30.115797	-82.971410	10959 184TH ST	MC ALPIN	FL	32062	Phase II Funded Census Block	12/31/2015	1	
121219705004057	0336	210336	30.115807	-82.973348	10987 184TH ST	MC ALPIN	FL	32062	Phase II Funded Census Block	12/31/2015	1	
121219705004057	0336	210336	30.123755	-82.950939	17891 99TH DR	MC ALPIN	FL	32062	Phase II Funded Census Block	12/31/2015	1	
121219705004057	0336	210336	30.124153	-82.950989	17867 99TH DR	MC ALPIN	FL	32062	Phase II Funded Census Block	12/31/2015	1	
121219705004057	0336	210336	30.124586	-82.951039	17831 99TH DR	MC ALPIN	FL	32062	Phase II Funded Census Block	12/31/2015	1	
121219705004057	0336	210336	30.125647	-82.951138	17649 99TH DR	MC ALPIN	FL	32062	Phase II Funded Census Block	12/31/2015	1	
121219705004057	0336	210336	30.115771	-82.966920	10723 184TH ST	MC ALPIN	FL	32062	Phase II Funded Census Block	12/31/2015	1	
121219705004057	0336	210336	30.115777	-82.968252	10791 184TH ST	MC ALPIN	FL	32062	Phase II Funded Census Block	12/31/2015	1	
121219705004058	0336	210336	30.134787	-82.952056	17285 99TH DR	MC ALPIN	FL	32062	Phase II Funded Census Block	12/31/2015	1	
121219705004058	0336	210336	30.137279	-82.954467	17214 99TH LN	MC ALPIN	FL	32062	Phase II Funded Census Block	12/31/2015	1	
121219705004058	0336	210336	30.137575	-82.953960	17099 99TH LN	MC ALPIN	FL	32062	Phase II Funded Census Block	12/31/2015	1	
121219705004058	0336	210336	30.137586	-82.953872	17087 99TH LN	MC ALPIN	FL	32062	Phase II Funded Census Block	12/31/2015	1	
121219705004058	0336	210336	30.137707	-82.952298	17075 99TH DR	MC ALPIN	FL	32062	Phase II Funded Census Block	12/31/2015	1	
121219705004058	0336	210336	30.137710	-82.961222	10308 170TH TER	MC ALPIN	FL	32062	Phase II Funded Census Block	12/31/2015	1	
121219705004058	0336	210336	30.140380	-82.962426	10592 170TH TER	MC ALPIN	FL	32062	Phase II Funded Census Block	12/31/2015	1	
121219705004058	0336	210336	30.140398	-82.962427	10590 170TH TER	MC ALPIN	FL	32062	Phase II Funded Census Block	12/31/2015	1	
121219705004058	0336	210336	30.142511	-82.962630	10584 170TH TER	MC ALPIN	FL	32062	Phase II Funded Census Block	12/31/2015	1	
121219705004058	0336	210336	30.138665	-82.952887	9980 170TH TER	MC ALPIN	FL	32062	Phase II Funded Census Block	12/31/2015	1	
121219705004058	0336	210336	30.144313	-82.962901	10150 170TH TER	MC ALPIN	FL	32062	Phase II Funded Census Block	12/31/2015	1	
121219705004058	0336	210336	30.137418	-82.954952	17250 99TH LN	MC ALPIN	FL	32062	Phase II Funded Census Block	12/31/2015	1	
121219705004058	0336	210336	30.137545	-82.954292	17207 99TH LN	MC ALPIN	FL	32062	Phase II Funded Census Block	12/31/2015	1	
121219705004058	0336	210336	30.133480	-82.952052	17405 99TH DR	MC ALPIN	FL	32062	Phase II Funded Census Block	12/31/2015	1	
121219705004058	0336	210336	30.135509	-82.952248	17276 99TH DR	MC ALPIN	FL	32062	Phase II Funded Census Block	12/31/2015	1	
121219705004058	0336	210336	30.135830	-82.952279	17275 99TH DR	MC ALPIN	FL	32062	Phase II Funded Census Block	12/31/2015	1	
121219705004058	0336	210336	30.137880	-82.952443	17233 99TH DR	MC ALPIN	FL	32062	Phase II Funded Census Block	12/31/2015	1	
121219705004060	0336	210336	30.137934	-82.957676	9983 170TH TER	MC ALPIN	FL	32062	Phase II Funded Census Block	12/31/2015	1	
121219705004060	0336	210336	30.137938	-82.958488	9999 170TH TER	MC ALPIN	FL	32062	Phase II Funded Census Block	12/31/2015	1	
121219705004060	0336	210336	30.137950	-82.957571	9981 170TH TER	MC ALPIN	FL	32062	Phase II Funded Census Block	12/31/2015	1	
121219705004065	0336	210336	30.102870	-82.948468	20001 97TH DR	MC ALPIN	FL	32062	Phase II Funded Census Block	12/31/2015	1	
121219705004065	0336	210336	30.109524	-82.962411	19285 105TH DR	MC ALPIN	FL	32062	Phase II Funded Census Block	12/31/2015	1	
121219705004065	0336	210336	30.096442	-82.947714	18689 97TH DR	MC ALPIN	FL	32062	Phase II Funded Census Block	12/31/2015	1	
121219705004065	0336	210336	30.097791	-82.947912	18899 97TH DR	MC ALPIN	FL	32062	Phase II Funded Census Block	12/31/2015	1	
121219705004065	0336	210336	30.107841	-82.949140	18843 97TH DR	MC ALPIN	FL	32062	Phase II Funded Census Block	12/31/2015	1	
121219705004065	0336	210336	30.075771	-82.947851	9791 206TH ST	O BRIEN	FL	32071	Phase II Funded Census Block	12/31/2015	1	
121219705004065	0336	210336	30.075777	-82.947073	9759 206TH ST	O BRIEN	FL	32071	Phase II Funded Census Block	12/31/2015	1	
121219705004065	0336	210336	30.075867	-82.949212	9793 206TH ST	O BRIEN	FL	32071	Phase II Funded Census Block	12/31/2015	1	
121219705004073	0336	210336	30.147931	-82.952482	16692 99TH LN	MC ALPIN	FL	32062	Phase II Funded Census Block	12/31/2015	1	
121219705004073	0336	210336	30.149510	-82.952238	16610 99TH LN	MC ALPIN	FL	32062	Phase II Funded Census Block	12/31/2015	1	
121219705004073	0336	210336	30.151779	-82.949833	16395 US HIGHWAY 129	MC ALPIN	FL	32062	Phase II Funded Census Block	12/31/2015	1	
1212197												

Please use this tab to report Geocoded Information for locations newly built in the prior calendar year (FCC 14-190, Paragraph 125)

15-Digit Census Block Code	NECA assigned operating company code (OCN)	Study Area Code (SAC)	Latitude (to six decimal places)	Longitude (to six decimal places)	Street address	City	State	Zip Code	Phase II-funded block or extremely high-cost census block	Date of deployment	Number of Units	Explanation (if # of units exceeds 1; e.g., a multi-dwelling unit)
121219705004074	0336	210336	30.090422	-82.992840	19688 119TH DR	MC ALPIN	FL	32062	Phase II Funded Census Block	12/31/2015	1	
121219705004074	0336	210336	30.091709	-82.992819	19654 119TH DR	MC ALPIN	FL	32062	Phase II Funded Census Block	12/31/2015	1	
121219705004074	0336	210336	30.093378	-82.992636	19616 119TH DR	MC ALPIN	FL	32062	Phase II Funded Census Block	12/31/2015	1	
121219705004074	0336	210336	30.096574	-82.995651	19486 121ST RD	MC ALPIN	FL	32062	Phase II Funded Census Block	12/31/2015	1	
121219705004074	0336	210336	30.097103	-82.995756	19418 121ST RD	MC ALPIN	FL	32062	Phase II Funded Census Block	12/31/2015	1	
121219705004074	0336	210336	30.093728	-82.992431	11914 196TH ST	MC ALPIN	FL	32062	Phase II Funded Census Block	12/31/2015	1	
121219705004074	0336	210336	30.099498	-82.967956	10573 192ND TER	O BRIEN	FL	32071	Phase II Funded Census Block	12/31/2015	1	
121219705004074	0336	210336	30.075593	-82.949325	9758 206TH ST	O BRIEN	FL	32071	Phase II Funded Census Block	12/31/2015	1	
121219705004074	0336	210336	30.075593	-82.949038	9788 206TH ST	O BRIEN	FL	32071	Phase II Funded Census Block	12/31/2015	1	
121219705004076	0336	210336	30.075718	-82.983364	11394 206TH ST	O BRIEN	FL	32071	Phase II Funded Census Block	12/31/2015	1	
121219705004076	0336	210336	30.075453	-82.987400	11570 206TH ST	O BRIEN	FL	32071	Phase II Funded Census Block	12/31/2015	1	
121219705004076	0336	210336	30.072220	-82.981952	11357 208TH ST	O BRIEN	FL	32071	Phase II Funded Census Block	12/31/2015	1	
121219705004076	0336	210336	30.072117	-82.984851	11547 208TH ST	O BRIEN	FL	32071	Phase II Funded Census Block	12/31/2015	1	
121219705004076	0336	210336	30.072121	-82.985120	11561 208TH ST	O BRIEN	FL	32071	Phase II Funded Census Block	12/31/2015	1	
121219705004076	0336	210336	30.072267	-82.986156	11593 208TH ST	O BRIEN	FL	32071	Phase II Funded Census Block	12/31/2015	1	
121219705004076	0336	210336	30.072133	-82.987973	11709 208TH ST # B	O BRIEN	FL	32071	Phase II Funded Census Block	12/31/2015	1	
121219705004076	0336	210336	30.072134	-82.988513	11737 208TH ST	O BRIEN	FL	32071	Phase II Funded Census Block	12/31/2015	1	
121219705004076	0336	210336	30.072267	-82.989871	11783 208TH ST	O BRIEN	FL	32071	Phase II Funded Census Block	12/31/2015	1	
121219705004076	0336	210336	30.072267	-82.989676	11771 208TH ST	O BRIEN	FL	32071	Phase II Funded Census Block	12/31/2015	1	
121219705004076	0336	210336	30.072267	-82.989350	11751 208TH ST	O BRIEN	FL	32071	Phase II Funded Census Block	12/31/2015	1	
121219705004076	0336	210336	30.072267	-82.988706	11719 208TH ST	O BRIEN	FL	32071	Phase II Funded Census Block	12/31/2015	1	
121219705004076	0336	210336	30.072267	-82.988491	11709 208TH ST	O BRIEN	FL	32071	Phase II Funded Census Block	12/31/2015	1	
121219705004079	0336	210336	30.075717	-82.983340	11391 206TH ST	O BRIEN	FL	32071	Phase II Funded Census Block	12/31/2015	1	
121219705004092	0336	210336	30.080123	-82.995938	20279 121ST RD	O BRIEN	FL	32071	Phase II Funded Census Block	12/31/2015	1	
121219705004092	0336	210336	30.072168	-83.000598	12381 208TH ST	O BRIEN	FL	32071	Phase II Funded Census Block	12/31/2015	1	
121219705004092	0336	210336	30.071897	-83.010201	12791 208TH ST	O BRIEN	FL	32071	Phase II Funded Census Block	12/31/2015	1	
121219705004098	0336	210336	30.071987	-83.019194	12993 208TH ST	O BRIEN	FL	32071	Phase II Funded Census Block	12/31/2015	1	
121219705004099	0336	210336	30.072247	-82.992981	11945 208TH ST	O BRIEN	FL	32071	Phase II Funded Census Block	12/31/2015	1	
121219705004099	0336	210336	30.072247	-82.992470	11917 208TH ST	O BRIEN	FL	32071	Phase II Funded Census Block	12/31/2015	1	
121219706001000	0336	210336	30.070704	-82.819928	20871 COUNTY ROAD 137	LAKE CITY	FL	32024	Phase II Funded Census Block	12/31/2015	1	
121219706001002	0336	210336	30.073010	-82.846773	20532 49TH DR	LAKE CITY	FL	32024	Phase II Funded Census Block	12/31/2015	1	
121219706001002	0336	210336	30.064480	-82.843856	21077 47TH PATH	LAKE CITY	FL	32024	Phase II Funded Census Block	12/31/2015	1	
121219706001002	0336	210336	30.061052	-82.843836	21419 47TH PATH	LAKE CITY	FL	32024	Phase II Funded Census Block	12/31/2015	1	
121219706001007	0336	210336	30.068167	-82.851218	21003 51ST DR	LAKE CITY	FL	32024	Phase II Funded Census Block	12/31/2015	1	
121219706001007	0336	210336	30.068472	-82.851141	21029 51ST DR	LAKE CITY	FL	32024	Phase II Funded Census Block	12/31/2015	1	
121219706001007	0336	210336	30.062129	-82.851194	21287 51ST DR	LAKE CITY	FL	32024	Phase II Funded Census Block	12/31/2015	1	
121219706001007	0336	210336	30.064505	-82.851105	21221 51ST DR	LAKE CITY	FL	32024	Phase II Funded Census Block	12/31/2015	1	
121219706001007	0336	210336	30.061012	-82.851178	21441 51ST DR	LAKE CITY	FL	32024	Phase II Funded Census Block	12/31/2015	1	
121219706001007	0336	210336	30.061041	-82.851178	21437 51ST DR	LAKE CITY	FL	32024	Phase II Funded Census Block	12/31/2015	1	
121219706001007	0336	210336	30.058797	-82.851833	5187 216TH ST	LAKE CITY	FL	32024	Phase II Funded Census Block	12/31/2015	1	
121219706001007	0336	210336	30.058797	-82.851689	5179 216TH ST	LAKE CITY	FL	32024	Phase II Funded Census Block	12/31/2015	1	
121219706001007	0336	210336	30.058797	-82.851472	5167 216TH ST	LAKE CITY	FL	32024	Phase II Funded Census Block	12/31/2015	1	
121219706001007	0336	210336	30.058633	-82.855379	5377 216TH ST	LAKE CITY	FL	32024	Phase II Funded Census Block	12/31/2015	1	
121219706001007	0336	210336	30.058774	-82.854358	5327 216TH ST	LAKE CITY	FL	32024	Phase II Funded Census Block	12/31/2015	1	
121219706001019	0336	210336	30.043452	-82.838311	22435 45TH DR	LAKE CITY	FL	32024	Phase II Funded Census Block	12/31/2015	1	
121219706001019	0336	210336	30.044138	-82.842837	4763 224TH ST	LAKE CITY	FL	32024	Phase II Funded Census Block	12/31/2015	1	
121219706001019	0336	210336	30.046167	-82.842528	22249 47TH DR	LAKE CITY	FL	32024	Phase II Funded Census Block	12/31/2015	1	
121219706001019	0336	210336	30.053878	-82.842025	21535 47TH DR	LAKE CITY	FL	32024	Phase II Funded Census Block	12/31/2015	1	
121219706001019	0336	210336	30.058783	-82.835872	5300 216TH ST	LAKE CITY	FL	32024	Phase II Funded Census Block	12/31/2015	1	
121219706001019	0336	210336	30.058639	-82.851498	5170 216TH ST	LAKE CITY	FL	32024	Phase II Funded Census Block	12/31/2015	1	
121219706001019	0336	210336	30.058645	-82.850914	5148 216TH ST	LAKE CITY	FL	32024	Phase II Funded Census Block	12/31/2015	1	
121219706001019	0336	210336	30.058797	-82.851851	5188 216TH ST	LAKE CITY	FL	32024	Phase II Funded Census Block	12/31/2015	1	
121219706001019	0336	210336	30.058827	-82.849568	5130 216TH ST	LAKE CITY	FL	32024	Phase II Funded Census Block	12/31/2015	1	
121219706001019	0336	210336	30.047687	-82.849032	5145 224TH ST	LAKE CITY	FL	32024	Phase II Funded Census Block	12/31/2015	1	
121219706001019	0336	210336	30.045500	-82.842638	22259 47TH DR	LAKE CITY	FL	32024	Phase II Funded Census Block	12/31/2015	1	
121219706001019	0336	210336	30.046430	-82.842638	22235 47TH DR	LAKE CITY	FL	32024	Phase II Funded Census Block	12/31/2015	1	
121219706001019	0336	210336	30.048613	-82.842560	22093 47TH DR	LAKE CITY	FL	32024	Phase II Funded Census Block	12/31/2015	1	
121219706001019	0336	210336	30.049140	-82.842668	22059 47TH DR	LAKE CITY	FL	32024	Phase II Funded Census Block	12/31/2015	1	
121219706001019	0336	210336	30.049686	-82.842678	22039 47TH DR	LAKE CITY	FL	32024	Phase II Funded Census Block	12/31/2015	1	
121219706001019	0336	210336	30.049687	-82.842678	22037 47TH DR	LAKE CITY	FL	32024	Phase II Funded Census Block	12/31/2015	1	
121219706001019	0336	210336	30.051195	-82.842698	21889 47TH DR	LAKE CITY	FL	32024	Phase II Funded Census Block	12/31/2015	1	
121219706001019	0336	210336	30.052225	-82.842610	21855 47TH DR	LAKE CITY	FL	32024	Phase II Funded Census Block	12/31/2015	1	
121219706001019	0336	210336	30.053210	-82.842728	21831 47TH DR	LAKE CITY	FL	32024	Phase II Funded Census Block	12/31/2015	1	
121219706001019	0336	210336	30.054310	-82.842738	21819 47TH DR	LAKE CITY	FL	32024	Phase II Funded Census Block	12/31/2015	1	
121219706001019	0336	210336	30.055146	-82.842738	21689 47TH DR	LAKE CITY	FL	32024	Phase II Funded Census Block	12/31/2015	1	
121219706001019	0336	210336	30.055695	-82.842748	21667 47TH DR	LAKE CITY	FL	32024	Phase II Funded Census Block	12/31/2015	1	
121219706001019	0336	210336	30.044080	-82.843519	4790 224TH ST	LAKE CITY	FL	32024	Phase II Funded Census Block	12/31/2015	1	
121219706001019	0336	210336	30.044138	-82.843277	4781 224TH ST	LAKE CITY	FL	32024	Phase II Funded Census Block	12/31/2015	1	
121219706001019	0336	210336	30.044267	-82.842487	4777 224TH ST	LAKE CITY	FL	32024	Phase II Funded Census Block	12/31/2015	1	
121219706001019	0336	210336	30.033206	-82.838308	22883 45TH DR	LAKE CITY	FL	32024	Phase II Funded Census Block	12/31/2015	1	
121219706001019	0336	210336	30.034022	-82.838328	22873 45TH DR	LAKE CITY	FL	32024	Phase II Funded Census Block	12/31/2015	1	
121219706001019	0336	210336	30.035830	-82.838318	22811 45TH DR	LAKE CITY	FL	32024	Phase II Funded Census Block	12/31/2015	1	
121219706001019	0336	210336	30.041090	-82.838398	22495 45TH DR	LAKE CITY	FL	32024	Phase II Funded Census Block	12/31/2015	1	
121219706001019	0336	210336	30.042718	-82.838428	22441 45TH DR	LAKE CITY	FL	32024	Phase II Funded Census Block	12/31/2015	1	
121219706001019	0336	210336	30.042817	-82.838302	22471 45TH DR	LAKE CITY	FL	32024	Phase II Funded Census Block	12/31/2015	1	
121219706001019	0336	210336	30.030182	-82.838288	23077 45TH DR	LAKE CITY	FL	32024	Phase II Funded Census Block	12/31/2015	1	
121219706001019	0336	210336	30.031090	-82.838282	23045 45TH DR	LAKE CITY	FL	32024	Phase II Funded Census Block	12/31/2015	1	
121219706001019	0336	210336	30.031967	-82.838288	23015 45TH DR	LAKE CITY	FL	32024	Phase II Funded Census Block	12/31/2015	1	
121219706001019	0336	210336	30.037082	-82.838318	22691 45TH DR	LAKE CITY	FL	32024	Phase II Funded Census Block	12/31/2015	1	
121219706001019	0336	210336	30.037559	-82.838328	22667 45TH DR	LAKE CITY	FL	32024	Phase II Funded Census Block	12/31/2015	1	
121219706001019	0336	210336	30.039248	-82.838368	22615 45TH DR	LAKE CITY	FL	32024	Phase II Funded Census Block	12/31/2015	1	
121219706001019	0336	210336	30.039									

Please use this tab to report Geocoded Information for locations newly built in the prior calendar year (FCC 14-190, Paragraph 125)

15-Digit Census Block Code	NECA assigned operating company code (OCN)	Study Area Code (SAC)	Latitude (to six decimal places)	Longitude (to six decimal places)	Street address	City	State	Zip Code	Phase II-funded block or extremely high-cost census block	Date of deployment	Number of Units	Explanation (if # of units exceeds 1; e.g., a multi-dwelling unit)
121219706001019	0336	210336	30.041452	-82.842285	22442 47TH DR	LAKE CITY	FL	32024	Phase II Funded Census Block	12/31/2015	1	
121219706001019	0336	210336	30.042235	-82.842496	22485 47TH DR	LAKE CITY	FL	32024	Phase II Funded Census Block	12/31/2015	1	
121219706001019	0336	210336	30.043298	-82.842509	22435 47TH DR	LAKE CITY	FL	32024	Phase II Funded Census Block	12/31/2015	1	
121219706001019	0336	210336	30.039132	-82.842394	22630 47TH DR	LAKE CITY	FL	32024	Phase II Funded Census Block	12/31/2015	1	
121219706001019	0336	210336	30.040633	-82.842588	22616 47TH DR	LAKE CITY	FL	32024	Phase II Funded Census Block	12/31/2015	1	
121219706001019	0336	210336	30.038510	-82.842558	22661 47TH DR	LAKE CITY	FL	32024	Phase II Funded Census Block	12/31/2015	1	
121219706001019	0336	210336	30.039716	-82.842578	22621 47TH DR	LAKE CITY	FL	32024	Phase II Funded Census Block	12/31/2015	1	
121219706001025	0336	210336	30.054263	-82.838358	21818 45TH DR	LAKE CITY	FL	32024	Phase II Funded Census Block	12/31/2015	1	
121219706001025	0336	210336	30.055195	-82.838374	21688 45TH DR	LAKE CITY	FL	32024	Phase II Funded Census Block	12/31/2015	1	
121219706001025	0336	210336	30.053778	-82.838192	21846 45TH DR	LAKE CITY	FL	32024	Phase II Funded Census Block	12/31/2015	1	
121219706001025	0336	210336	30.054349	-82.838360	21806 45TH DR	LAKE CITY	FL	32024	Phase II Funded Census Block	12/31/2015	1	
121219706001025	0336	210336	30.049974	-82.838162	22036 45TH DR	LAKE CITY	FL	32024	Phase II Funded Census Block	12/31/2015	1	
121219706001025	0336	210336	30.050625	-82.838162	22016 45TH DR	LAKE CITY	FL	32024	Phase II Funded Census Block	12/31/2015	1	
121219706001043	0336	210336	30.045945	-82.829884	22286 41ST DR	LAKE CITY	FL	32024	Phase II Funded Census Block	12/31/2015	1	
121219706001043	0336	210336	30.046497	-82.829892	22248 41ST DR # 237	LAKE CITY	FL	32024	Phase II Funded Census Block	12/31/2015	1	
121219706001049	0336	210336	30.048128	-82.813009	3566 220TH PL	LAKE CITY	FL	32024	Phase II Funded Census Block	12/31/2015	1	
121219706001049	0336	210336	30.059065	-82.812443	3354 216TH ST	LAKE CITY	FL	32024	Phase II Funded Census Block	12/31/2015	1	
121219706001049	0336	210336	30.059065	-82.812361	3350 216TH ST	LAKE CITY	FL	32024	Phase II Funded Census Block	12/31/2015	1	
121219706001049	0336	210336	30.044888	-82.814059	3365 224TH ST	LAKE CITY	FL	32024	Phase II Funded Census Block	12/31/2015	1	
121219706001049	0336	210336	30.046163	-82.811266	22203 COUNTY ROAD 137	LAKE CITY	FL	32024	Phase II Funded Census Block	12/31/2015	1	
121219706001049	0336	210336	30.053119	-82.811324	21895 COUNTY ROAD 137	LAKE CITY	FL	32024	Phase II Funded Census Block	12/31/2015	1	
121219706001049	0336	210336	30.053609	-82.811328	21845 COUNTY ROAD 137	LAKE CITY	FL	32024	Phase II Funded Census Block	12/31/2015	1	
121219706001049	0336	210336	30.053825	-82.811331	21841 COUNTY ROAD 137	LAKE CITY	FL	32024	Phase II Funded Census Block	12/31/2015	1	
121219706001049	0336	210336	30.054136	-82.811215	21843 COUNTY ROAD 137	LAKE CITY	FL	32024	Phase II Funded Census Block	12/31/2015	1	
121219706001049	0336	210336	30.054989	-82.811340	21821 COUNTY ROAD 137	LAKE CITY	FL	32024	Phase II Funded Census Block	12/31/2015	1	
121219706001049	0336	210336	30.048145	-82.812837	3542 220TH PL	LAKE CITY	FL	32024	Phase II Funded Census Block	12/31/2015	1	
121219706001049	0336	210336	30.048149	-82.812675	3520 220TH PL	LAKE CITY	FL	32024	Phase II Funded Census Block	12/31/2015	1	
121219706001049	0336	210336	30.049183	-82.817341	3560 220TH PL	LAKE CITY	FL	32024	Phase II Funded Census Block	12/31/2015	1	
121219706001049	0336	210336	30.048127	-82.811731	3386 220TH PL	LAKE CITY	FL	32024	Phase II Funded Census Block	12/31/2015	1	
121219706001049	0336	210336	30.048186	-82.811573	3362 220TH PL	LAKE CITY	FL	32024	Phase II Funded Census Block	12/31/2015	1	
121219706001049	0336	210336	30.048152	-82.811367	3332 220TH PL	LAKE CITY	FL	32024	Phase II Funded Census Block	12/31/2015	1	
121219706001049	0336	210336	30.058963	-82.813174	3358 216TH ST # B	LAKE CITY	FL	32024	Phase II Funded Census Block	12/31/2015	1	
121219706001049	0336	210336	30.058963	-82.813174	3358 216TH ST	LAKE CITY	FL	32024	Phase II Funded Census Block	12/31/2015	2	MDU Geocoding
121219706001049	0336	210336	30.058943	-82.812233	3320 216TH ST	LAKE CITY	FL	32024	Phase II Funded Census Block	12/31/2015	1	
121219706001049	0336	210336	30.058943	-82.811430	3312 216TH ST	LAKE CITY	FL	32024	Phase II Funded Census Block	12/31/2015	1	
121219706001049	0336	210336	30.058945	-82.812584	3328 216TH ST	LAKE CITY	FL	32024	Phase II Funded Census Block	12/31/2015	1	
121219706001049	0336	210336	30.058958	-82.812981	3348 216TH ST	LAKE CITY	FL	32024	Phase II Funded Census Block	12/31/2015	1	
121219706001049	0336	210336	30.058963	-82.813214	3360 216TH ST	LAKE CITY	FL	32024	Phase II Funded Census Block	12/31/2015	1	
121219706001049	0336	210336	30.058963	-82.813135	3356 216TH ST	LAKE CITY	FL	32024	Phase II Funded Census Block	12/31/2015	1	
121219706001049	0336	210336	30.056227	-82.811348	21699 COUNTY ROAD 137	LAKE CITY	FL	32024	Phase II Funded Census Block	12/31/2015	1	
121219706001049	0336	210336	30.050275	-82.811181	22035 COUNTY ROAD 137	LAKE CITY	FL	32024	Phase II Funded Census Block	12/31/2015	1	
121219706001049	0336	210336	30.050711	-82.811307	22071 COUNTY ROAD 137	LAKE CITY	FL	32024	Phase II Funded Census Block	12/31/2015	1	
121219706001053	0336	210336	30.059292	-82.804073	2939 216TH ST	LAKE CITY	FL	32024	Phase II Funded Census Block	12/31/2015	1	
121219706001053	0336	210336	30.059247	-82.808140	3187 216TH ST	LAKE CITY	FL	32024	Phase II Funded Census Block	12/31/2015	1	
121219706001053	0336	210336	30.059257	-82.807386	3125 216TH ST	LAKE CITY	FL	32024	Phase II Funded Census Block	12/31/2015	1	
121219706001053	0336	210336	30.059257	-82.807110	3103 216TH ST	LAKE CITY	FL	32024	Phase II Funded Census Block	12/31/2015	1	
121219706001056	0336	210336	30.043223	-82.801400	2922 224TH ST	LAKE CITY	FL	32024	Phase II Funded Census Block	12/31/2015	1	
121219706001064	0336	210336	30.044554	-82.798005	2589 224TH ST	LAKE CITY	FL	32024	Phase II Funded Census Block	12/31/2015	1	
121219706001064	0336	210336	30.044647	-82.798504	2593 224TH ST	LAKE CITY	FL	32024	Phase II Funded Census Block	12/31/2015	1	
121219706001064	0336	210336	30.044667	-82.797668	2575 224TH ST	LAKE CITY	FL	32024	Phase II Funded Census Block	12/31/2015	1	
121219706001064	0336	210336	30.048701	-82.802362	22080 29TH RD	LAKE CITY	FL	32024	Phase II Funded Census Block	12/31/2015	1	
121219706001064	0336	210336	30.044521	-82.800071	2717 224TH ST	LAKE CITY	FL	32024	Phase II Funded Census Block	12/31/2015	1	
121219706001064	0336	210336	30.044597	-82.801400	2741 224TH ST	LAKE CITY	FL	32024	Phase II Funded Census Block	12/31/2015	1	
121219706001064	0336	210336	30.044597	-82.801032	2735 224TH ST	LAKE CITY	FL	32024	Phase II Funded Census Block	12/31/2015	1	
121219706001064	0336	210336	30.044627	-82.799443	2707 224TH ST	LAKE CITY	FL	32024	Phase II Funded Census Block	12/31/2015	1	
121219706001064	0336	210336	30.048499	-82.802500	22264 29TH RD	LAKE CITY	FL	32024	Phase II Funded Census Block	12/31/2015	1	
121219706001064	0336	210336	30.048886	-82.802500	22202 29TH RD	LAKE CITY	FL	32024	Phase II Funded Census Block	12/31/2015	1	
121219706001069	0336	210336	30.031678	-82.812261	3353 230TH TER	LAKE CITY	FL	32024	Phase II Funded Census Block	12/31/2015	1	
121219706001069	0336	210336	30.031783	-82.813744	3371 230TH TER	LAKE CITY	FL	32024	Phase II Funded Census Block	12/31/2015	1	
121219706001069	0336	210336	30.031454	-82.816599	3562 230TH TER	LAKE CITY	FL	32024	Phase II Funded Census Block	12/31/2015	1	
121219706001069	0336	210336	30.031697	-82.819320	3595 230TH TER	LAKE CITY	FL	32024	Phase II Funded Census Block	12/31/2015	1	
121219706001069	0336	210336	30.034427	-82.820021	22884 STATE ROAD 247	LAKE CITY	FL	32024	Phase II Funded Census Block	12/31/2015	1	
121219706001069	0336	210336	30.034439	-82.819906	22888 STATE ROAD 247	LAKE CITY	FL	32024	Phase II Funded Census Block	12/31/2015	1	
121219706001069	0336	210336	30.034776	-82.819421	22880 STATE ROAD 247	LAKE CITY	FL	32024	Phase II Funded Census Block	12/31/2015	1	
121219706001069	0336	210336	30.035990	-82.818267	22880 STATE ROAD 247	LAKE CITY	FL	32024	Phase II Funded Census Block	12/31/2015	1	
121219706001070	0336	210336	30.031655	-82.815840	3511 230TH TER	LAKE CITY	FL	32024	Phase II Funded Census Block	12/31/2015	1	
121219706001071	0336	210336	30.036938	-82.815564	3516 226TH TER	LAKE CITY	FL	32024	Phase II Funded Census Block	12/31/2015	1	
121219706001071	0336	210336	30.039789	-82.811206	22697 COUNTY ROAD 137	LAKE CITY	FL	32024	Phase II Funded Census Block	12/31/2015	1	
121219706001071	0336	210336	30.036732	-82.811168	22811 COUNTY ROAD 137	LAKE CITY	FL	32024	Phase II Funded Census Block	12/31/2015	1	
121219706001071	0336	210336	30.036447	-82.815223	3505 226TH PL	LAKE CITY	FL	32024	Phase II Funded Census Block	12/31/2015	1	
121219706001071	0336	210336	30.036552	-82.815231	3511 226TH PL	LAKE CITY	FL	32024	Phase II Funded Census Block	12/31/2015	1	
121219706001073	0336	210336	30.031627	-82.812534	3364 230TH TER	LAKE CITY	FL	32024	Phase II Funded Census Block	12/31/2015	1	
121219706001073	0336	210336	30.031463	-82.816226	3534 230TH TER	LAKE CITY	FL	32024	Phase II Funded Census Block	12/31/2015	1	
121219706001073	0336	210336	30.031603	-82.815748	3506 230TH TER	LAKE CITY	FL	32024	Phase II Funded Census Block	12/31/2015	1	
121219706001083	0336	210336	29.995050	-82.835910	25080 45TH RD	O BRIEN	FL	32071	Phase II Funded Census Block	12/31/2015	1	
121219706001083	0336	210336	29.995133	-82.835542	25044 45TH RD	O BRIEN	FL	32071	Phase II Funded Census Block	12/31/2015	1	
121219706001087	0336	210336	30.007476	-82.857180	5563 244TH ST	O BRIEN	FL	32071	Phase II Funded Census Block	12/31/2015	1	
121219706001101	0336	210336	29.997008	-82.865273	24861 57TH PATH	O BRIEN	FL	32071	Phase II Funded Census Block	12/31/2015	1	
121219706001114	0336	210336	29.970602	-82.892709	2333 264TH ST	BRANFORD	FL	32008	Phase II Funded Census Block	12/31/2015	8	Geocoding
121219706001114	0336	210336	29.970602	-82.892709	2347 264TH ST	BRANFORD	FL	32008	Phase II Funded Census Block	12/31/2015	8	Geocoding
121219706001114	0336	210336	29.970602	-82.892709	2327 264TH ST	BRANFORD	FL	32008	Phase II Funded Census Block	12/31/2015	8	Geocoding
12121970600111												

Please use this tab to report Geocoded Information for locations newly built to in the prior calendar year (FCC 14-190, Paragraph 125)

15-Digit Census Block Code	NECA assigned operating company code (OCN)	Study Area Code (SAC)	Latitude (to six decimal places)	Longitude (to six decimal places)	Street address	City	State	Zip Code	Phase II-funded block or extremely high-cost census block	Date of deployment	Number of Units	Explanation (if # of units exceeds 1: e.g., a multi-dwelling unit)
121219706001114	0336	210336	29.970602	-82.892709	2303 264TH ST	BRANFORD	FL	32008	Phase II Funded Census Block	12/31/2015	8	Geocoding
121219706001114	0336	210336	29.970602	-82.892709	2325 264TH ST	BRANFORD	FL	32008	Phase II Funded Census Block	12/31/2015	8	Geocoding
121219706001114	0336	210336	29.970602	-82.892709	2336 264TH ST	BRANFORD	FL	32008	Phase II Funded Census Block	12/31/2015	8	Geocoding
121219706001114	0336	210336	29.954343	-82.891798	21614 71 PL	BRANFORD	FL	32008	Phase II Funded Census Block	12/31/2015	2	Geocoding
121219706001114	0336	210336	29.954343	-82.891798	12869 71 LN	BRANFORD	FL	32008	Phase II Funded Census Block	12/31/2015	2	Geocoding
121219706001114	0336	210336	29.952464	-82.879412	6451 US HIGHWAY 27	BRANFORD	FL	32008	Phase II Funded Census Block	12/31/2015	1	
121219706001114	0336	210336	29.954041	-82.877752	27063 65TH RD	BRANFORD	FL	32008	Phase II Funded Census Block	12/31/2015	1	
121219706001114	0336	210336	29.952664	-82.878047	6519 US HIGHWAY 27	BRANFORD	FL	32008	Phase II Funded Census Block	12/31/2015	1	
121219706001120	0336	210336	29.959045	-82.877340	27016 65TH RD	BRANFORD	FL	32008	Phase II Funded Census Block	12/31/2015	1	
121219706001120	0336	210336	29.966713	-82.869168	26631 61ST RD	BRANFORD	FL	32008	Phase II Funded Census Block	12/31/2015	1	
121219706001120	0336	210336	29.967476	-82.869174	26495 61ST RD	BRANFORD	FL	32008	Phase II Funded Census Block	12/31/2015	1	
121219706001120	0336	210336	29.956221	-82.869068	27093 61ST RD	BRANFORD	FL	32008	Phase II Funded Census Block	12/31/2015	1	
121219706001120	0336	210336	29.962983	-82.869120	26807 61ST RD	BRANFORD	FL	32008	Phase II Funded Census Block	12/31/2015	1	
121219706001120	0336	210336	29.952930	-82.869054	27291 61ST RD	BRANFORD	FL	32008	Phase II Funded Census Block	12/31/2015	1	
121219706001120	0336	210336	29.954472	-82.869062	27257 61ST RD	BRANFORD	FL	32008	Phase II Funded Census Block	12/31/2015	1	
121219706001120	0336	210336	29.955577	-82.869068	27213 61ST RD	BRANFORD	FL	32008	Phase II Funded Census Block	12/31/2015	1	
121219706001120	0336	210336	29.959112	-82.877202	27040 65TH RD	BRANFORD	FL	32008	Phase II Funded Census Block	12/31/2015	1	
121219706001120	0336	210336	29.959200	-82.877202	27026 65TH RD	BRANFORD	FL	32008	Phase II Funded Census Block	12/31/2015	1	
121219706001120	0336	210336	29.959327	-82.877202	27006 65TH RD	BRANFORD	FL	32008	Phase II Funded Census Block	12/31/2015	1	
121219706001120	0336	210336	29.952458	-82.876858	6183 US HIGHWAY 27	BRANFORD	FL	32008	Phase II Funded Census Block	12/31/2015	1	
121219706001120	0336	210336	29.952547	-82.870620	6157 US HIGHWAY 27	BRANFORD	FL	32008	Phase II Funded Census Block	12/31/2015	1	
121219706001120	0336	210336	29.954683	-82.877350	27226 65TH RD	BRANFORD	FL	32008	Phase II Funded Census Block	12/31/2015	1	
121219706001121	0336	210336	29.956820	-82.877182	27090 65TH RD	BRANFORD	FL	32008	Phase II Funded Census Block	12/31/2015	1	
121219706001123	0336	210336	29.961711	-82.860611	24879 COUNTY RD 49	BRANFORD	FL	32008	Phase II Funded Census Block	12/31/2015	36	Business
121219706001123	0336	210336	29.961711	-82.860611	26204 COUNTY ROAD 49	BRANFORD	FL	32008	Phase II Funded Census Block	12/31/2015	36	Business
121219706001123	0336	210336	29.961711	-82.860611	22618 COUNTY RD 49	BRANFORD	FL	32008	Phase II Funded Census Block	12/31/2015	36	Business
121219706001123	0336	210336	29.961711	-82.860611	22694 COUNTY RD 49	BRANFORD	FL	32008	Phase II Funded Census Block	12/31/2015	36	Business
121219706001123	0336	210336	29.961711	-82.860611	24843 COUNTY RD 49	BRANFORD	FL	32008	Phase II Funded Census Block	12/31/2015	36	Business
121219706001123	0336	210336	29.961711	-82.860611	25018 COUNTY RD 49	BRANFORD	FL	32008	Phase II Funded Census Block	12/31/2015	36	Business
121219706001123	0336	210336	29.961711	-82.860611	24016 COUNTY RD 49	BRANFORD	FL	32008	Phase II Funded Census Block	12/31/2015	36	Geocoding
121219706001123	0336	210336	29.961711	-82.860611	24670 COUNTY RD 49	BRANFORD	FL	32008	Phase II Funded Census Block	12/31/2015	36	Geocoding
121219706001123	0336	210336	29.961711	-82.860611	26096 COUNTY RD 49	BRANFORD	FL	32008	Phase II Funded Census Block	12/31/2015	36	Geocoding
121219706001123	0336	210336	29.961711	-82.860611	24241 COUNTY RD 49	BRANFORD	FL	32008	Phase II Funded Census Block	12/31/2015	36	Geocoding
121219706001123	0336	210336	29.961711	-82.860611	24088 COUNTY RD 49	BRANFORD	FL	32008	Phase II Funded Census Block	12/31/2015	36	Geocoding
121219706001123	0336	210336	29.961711	-82.860611	24006 COUNTY RD 49	BRANFORD	FL	32008	Phase II Funded Census Block	12/31/2015	36	Geocoding
121219706001123	0336	210336	29.961711	-82.860611	22681 COUNTY RD 49	BRANFORD	FL	32008	Phase II Funded Census Block	12/31/2015	36	Geocoding
121219706001123	0336	210336	29.961711	-82.860611	26068 COUNTY RD 49	BRANFORD	FL	32008	Phase II Funded Census Block	12/31/2015	36	Geocoding
121219706001123	0336	210336	29.961711	-82.860611	24809 COUNTY RD 49	BRANFORD	FL	32008	Phase II Funded Census Block	12/31/2015	36	Geocoding
121219706001123	0336	210336	29.961711	-82.860611	24454 COUNTY RD 49	BRANFORD	FL	32008	Phase II Funded Census Block	12/31/2015	36	Geocoding
121219706001123	0336	210336	29.961711	-82.860611	25080 COUNTY RD 49	BRANFORD	FL	32008	Phase II Funded Census Block	12/31/2015	36	Geocoding
121219706001123	0336	210336	29.961711	-82.860611	24001 COUNTY RD 49	BRANFORD	FL	32008	Phase II Funded Census Block	12/31/2015	36	Geocoding
121219706001123	0336	210336	29.961711	-82.860611	23021 COUNTY RD 49	BRANFORD	FL	32008	Phase II Funded Census Block	12/31/2015	36	Geocoding
121219706001123	0336	210336	29.961711	-82.860611	24063 COUNTY RD 49	BRANFORD	FL	32008	Phase II Funded Census Block	12/31/2015	36	Geocoding
121219706001123	0336	210336	29.961711	-82.860611	25020 COUNTY RD 49	BRANFORD	FL	32008	Phase II Funded Census Block	12/31/2015	36	Geocoding
121219706001123	0336	210336	29.961711	-82.860611	24273 COUNTY RD 49	BRANFORD	FL	32008	Phase II Funded Census Block	12/31/2015	36	Geocoding
121219706001123	0336	210336	29.961711	-82.860611	24899 COUNTY RD 49	BRANFORD	FL	32008	Phase II Funded Census Block	12/31/2015	36	Geocoding
121219706001123	0336	210336	29.961711	-82.860611	23964 COUNTY RD 49	BRANFORD	FL	32008	Phase II Funded Census Block	12/31/2015	36	Geocoding
121219706001123	0336	210336	29.961711	-82.860611	24285 COUNTY RD 49	BRANFORD	FL	32008	Phase II Funded Census Block	12/31/2015	36	Geocoding
121219706001123	0336	210336	29.961711	-82.860611	24042 COUNTY RD 49	BRANFORD	FL	32008	Phase II Funded Census Block	12/31/2015	36	Geocoding
121219706001123	0336	210336	29.961711	-82.860611	26208 COUNTY ROAD 49	BRANFORD	FL	32008	Phase II Funded Census Block	12/31/2015	36	Geocoding
121219706001123	0336	210336	29.961711	-82.860611	24488 COUNTY RD 49	BRANFORD	FL	32008	Phase II Funded Census Block	12/31/2015	36	Geocoding
121219706001123	0336	210336	29.961711	-82.860611	22691 COUNTY RD 49	BRANFORD	FL	32008	Phase II Funded Census Block	12/31/2015	36	Geocoding
121219706001123	0336	210336	29.961711	-82.860611	24815 COUNTY RD 49	BRANFORD	FL	32008	Phase II Funded Census Block	12/31/2015	36	Geocoding
121219706001123	0336	210336	29.961711	-82.860611	24036 COUNTY RD 49	BRANFORD	FL	32008	Phase II Funded Census Block	12/31/2015	36	Geocoding
121219706001123	0336	210336	29.961711	-82.860611	24472 COUNTY RD 49	BRANFORD	FL	32008	Phase II Funded Census Block	12/31/2015	36	Geocoding
121219706001123	0336	210336	29.961711	-82.860611	25085 COUNTY RD 49	BRANFORD	FL	32008	Phase II Funded Census Block	12/31/2015	36	Geocoding
121219706001123	0336	210336	29.961711	-82.860611	24825 COUNTY RD 49	BRANFORD	FL	32008	Phase II Funded Census Block	12/31/2015	36	Geocoding
121219706001123	0336	210336	29.961711	-82.860611	24040 COUNTY RD 49	BRANFORD	FL	32008	Phase II Funded Census Block	12/31/2015	36	Geocoding
121219706001123	0336	210336	29.961711	-82.860611	26202 COUNTY ROAD 49	BRANFORD	FL	32008	Phase II Funded Census Block	12/31/2015	36	Geocoding
121219706001123	0336	210336	30.013596	-82.860772	24030 COUNTY RD 49	BRANFORD	FL	32008	Phase II Funded Census Block	12/31/2015	1	
121219706001123	0336	210336	29.963774	-82.868818	26690 61ST RD	BRANFORD	FL	32008	Phase II Funded Census Block	12/31/2015	1	
121219706001123	0336	210336	29.972028	-82.860527	26258 COUNTY ROAD 49	BRANFORD	FL	32008	Phase II Funded Census Block	12/31/2015	1	
121219706001123	0336	210336	29.962331	-82.860748	26489 COUNTY ROAD 49	BRANFORD	FL	32008	Phase II Funded Census Block	12/31/2015	1	
121219706001123	0336	210336	29.952527	-82.863967	5983 US HIGHWAY 27	BRANFORD	FL	32008	Phase II Funded Census Block	12/31/2015	1	
121219706001123	0336	210336	29.952537	-82.861455	4911 US HIGHWAY 27	BRANFORD	FL	32008	Phase II Funded Census Block	12/31/2015	1	
121219706001125	0336	210336	29.967140	-82.845943	4945 266TH ST	BRANFORD	FL	32008	Phase II Funded Census Block	12/31/2015	1	
121219706001125	0336	210336	29.967366	-82.848094	5187 266TH ST	BRANFORD	FL	32008	Phase II Funded Census Block	12/31/2015	1	
121219706001125	0336	210336	29.967454	-82.849804	5309 266TH ST	BRANFORD	FL	32008	Phase II Funded Census Block	12/31/2015	1	
121219706001125	0336	210336	29.967457	-82.852722	5511 266TH ST	BRANFORD	FL	32008	Phase II Funded Census Block	12/31/2015	1	
121219706001125	0336	210336	29.967473	-82.850169	5335 266TH ST	BRANFORD	FL	32008	Phase II Funded Census Block	12/31/2015	1	
121219706001125	0336	210336	29.962392	-82.860748	26474 COUNTY ROAD 49	BRANFORD	FL	32008	Phase II Funded Census Block	12/31/2015	1	
121219706001125	0336	210336	29.968356	-82.860642	26474 COUNTY ROAD 49 # 2	BRANFORD	FL	32008	Phase II Funded Census Block	12/31/2015	1	
121219706001125	0336	210336	29.968976	-82.860499	26402 COUNTY ROAD 49	BRANFORD	FL	32008	Phase II Funded Census Block	12/31/2015	1	
121219706001125	0336	210336	29.975552	-82.858437	5504 262ND PL	O BRIEN	FL	32071	Phase II Funded Census Block	12/31/2015	1	
121219706001132	0336	210336	29.964126	-82.827228	26813 41ST RD	BRANFORD	FL	32008	Phase II Funded Census Block	12/31/2015	1	
121219706001132	0336	210336	29.954590	-82.827108	27269 41ST RD	BRANFORD	FL	32008	Phase II Funded Census Block	12/31/2015	1	
121219706001132	0336	210336	29.960282	-82.827169	27047 41ST RD	BRANFORD	FL	32008	Phase II Funded Census Block	12/31/2015	1	
121219706001132	0336	210336	29.953624	-82.835216	27278 45TH RD	BRANFORD	FL	32008	Phase II Funded Census Block	12/31/2015	1	
121219706001132	0336	210336	29.952428	-82.832305	4393 US HIGHWAY 27	BRANFORD	FL	32008	Phase II Funded Census Block	12/31/2015	1	
121219706001133	0336	210336	29.952359	-82.842245	4783 US HIGHWAY 27	BRANFORD</						

Please use this tab to report Geocoded Information for locations newly built to in the prior calendar year (FCC 14-190, Paragraph 125)

15-Digit Census Block Code	NECA assigned operating company code (OCN)	Study Area Code (SAC)	Latitude (to six decimal places)	Longitude (to six decimal places)	Street address	City	State	Zip Code	Phase II-funded block or extremely high-cost census block	Date of deployment	Number of Units	Explanation (if # of units exceeds 1; e.g., a multi-dwelling unit)
121219706001133	0336	210336	29.958719	-82.860392	27206 COUNTY ROAD 49	BRANFORD	FL	32008	Phase II Funded Census Block	12/31/2015	1	
121219706001133	0336	210336	29.952358	-82.841917	4779 US HIGHWAY 27	BRANFORD	FL	32008	Phase II Funded Census Block	12/31/2015	1	
121219706001133	0336	210336	29.952467	-82.845531	4989 US HIGHWAY 27	BRANFORD	FL	32008	Phase II Funded Census Block	12/31/2015	1	
121219706001133	0336	210336	29.952512	-82.856969	5533 US HIGHWAY 27	BRANFORD	FL	32008	Phase II Funded Census Block	12/31/2015	1	
121219706001157	0336	210336	29.973321	-82.781046	1782 262ND PL	O BRIEN	FL	32071	Phase II Funded Census Block	12/31/2015	1	
121219706001157	0336	210336	29.973383	-82.782984	1928 262ND PL	O BRIEN	FL	32071	Phase II Funded Census Block	12/31/2015	1	
121219706001160	0336	210336	29.955445	-82.818660	27092 37TH RD	BRANFORD	FL	32008	Phase II Funded Census Block	12/31/2015	1	
121219706001160	0336	210336	29.955463	-82.818656	27090 37TH RD	BRANFORD	FL	32008	Phase II Funded Census Block	12/31/2015	1	
121219706001160	0336	210336	29.963070	-82.827051	26848 41ST RD	BRANFORD	FL	32008	Phase II Funded Census Block	12/31/2015	1	
121219706001160	0336	210336	29.964516	-82.826912	26856 41ST RD	BRANFORD	FL	32008	Phase II Funded Census Block	12/31/2015	1	
121219706001160	0336	210336	29.965512	-82.826919	26838 41ST RD	BRANFORD	FL	32008	Phase II Funded Census Block	12/31/2015	1	
121219706001160	0336	210336	29.956817	-82.822630	3775 272ND ST	BRANFORD	FL	32008	Phase II Funded Census Block	12/31/2015	1	
121219706001163	0336	210336	29.953162	-82.802981	2929 US HIGHWAY 27	BRANFORD	FL	32008	Phase II Funded Census Block	12/31/2015	1	
121219706001163	0336	210336	29.953196	-82.807373	3129 US HIGHWAY 27	BRANFORD	FL	32008	Phase II Funded Census Block	12/31/2015	1	
121219706001163	0336	210336	29.953170	-82.807146	3119 US HIGHWAY 27	BRANFORD	FL	32008	Phase II Funded Census Block	12/31/2015	1	
121219706001163	0336	210336	29.955923	-82.801882	27220 29TH RD	BRANFORD	FL	32008	Phase II Funded Census Block	12/31/2015	1	
121219706001163	0336	210336	29.955257	-82.801714	27240 29TH RD	BRANFORD	FL	32008	Phase II Funded Census Block	12/31/2015	1	
121219706001163	0336	210336	29.955321	-82.801954	27261 29TH RD	BRANFORD	FL	32008	Phase II Funded Census Block	12/31/2015	1	
121219706001163	0336	210336	29.955502	-82.801951	27249 29TH RD	BRANFORD	FL	32008	Phase II Funded Census Block	12/31/2015	1	
121219706001163	0336	210336	29.956043	-82.802008	27225 29TH RD	BRANFORD	FL	32008	Phase II Funded Census Block	12/31/2015	1	
121219706001163	0336	210336	29.956270	-82.802008	27205 29TH RD	BRANFORD	FL	32008	Phase II Funded Census Block	12/31/2015	1	
121219706001163	0336	210336	29.957696	-82.801652	27200 29TH RD	BRANFORD	FL	32008	Phase II Funded Census Block	12/31/2015	1	
121219706001163	0336	210336	29.953035	-82.808277	3113 US HIGHWAY 27	BRANFORD	FL	32008	Phase II Funded Census Block	12/31/2015	1	
121219706001163	0336	210336	29.953305	-82.787387	2389 US HIGHWAY 27	BRANFORD	FL	32008	Phase II Funded Census Block	12/31/2015	1	
121219706001163	0336	210336	29.953336	-82.787520	2397 US HIGHWAY 27	BRANFORD	FL	32008	Phase II Funded Census Block	12/31/2015	1	
121219706001163	0336	210336	29.953284	-82.798613	2739 US HIGHWAY 27 # 31	BRANFORD	FL	32008	Phase II Funded Census Block	12/31/2015	14	MDU
121219706001163	0336	210336	29.953284	-82.798613	2739 US HIGHWAY 27 # 29	BRANFORD	FL	32008	Phase II Funded Census Block	12/31/2015	14	MDU
121219706001163	0336	210336	29.953284	-82.798613	2739 US HIGHWAY 27 # 37	BRANFORD	FL	32008	Phase II Funded Census Block	12/31/2015	14	MDU
121219706001163	0336	210336	29.953284	-82.798613	2739 US HIGHWAY 27 # 3	BRANFORD	FL	32008	Phase II Funded Census Block	12/31/2015	14	MDU
121219706001163	0336	210336	29.953284	-82.798613	2739 US HIGHWAY 27 # 10	BRANFORD	FL	32008	Phase II Funded Census Block	12/31/2015	14	MDU
121219706001163	0336	210336	29.953284	-82.798613	2739 US HIGHWAY 27 # 14	BRANFORD	FL	32008	Phase II Funded Census Block	12/31/2015	14	MDU
121219706001163	0336	210336	29.953284	-82.798613	2739 US HIGHWAY 27 # 20	BRANFORD	FL	32008	Phase II Funded Census Block	12/31/2015	14	Geocoding
121219706001163	0336	210336	29.953284	-82.798613	2739 US HIGHWAY 27 # 24	BRANFORD	FL	32008	Phase II Funded Census Block	12/31/2015	14	MDU
121219706001163	0336	210336	29.953284	-82.798613	2739 US HIGHWAY 27 # 39	BRANFORD	FL	32008	Phase II Funded Census Block	12/31/2015	14	MDU
121219706001163	0336	210336	29.953284	-82.798613	2739 US HIGHWAY 27 # 30	BRANFORD	FL	32008	Phase II Funded Census Block	12/31/2015	14	MDU
121219706001163	0336	210336	29.953284	-82.798613	2739 US HIGHWAY 27 # 35	BRANFORD	FL	32008	Phase II Funded Census Block	12/31/2015	14	MDU
121219706001163	0336	210336	29.953284	-82.798613	2739 US HIGHWAY 27 # 8	BRANFORD	FL	32008	Phase II Funded Census Block	12/31/2015	14	MDU
121219706001163	0336	210336	29.953284	-82.798613	2739 US HIGHWAY 27 # 18	BRANFORD	FL	32008	Phase II Funded Census Block	12/31/2015	14	MDU
121219706001163	0336	210336	29.953284	-82.798613	2739 US HIGHWAY 27 # 7	BRANFORD	FL	32008	Phase II Funded Census Block	12/31/2015	14	MDU
121219706001163	0336	210336	29.953302	-82.797923	2703 US HIGHWAY 27	BRANFORD	FL	32008	Phase II Funded Census Block	12/31/2015	1	
121219706001163	0336	210336	29.953348	-82.795685	2595 US HIGHWAY 27	BRANFORD	FL	32008	Phase II Funded Census Block	12/31/2015	1	
121219706001163	0336	210336	29.953401	-82.798144	2767 US HIGHWAY 27	BRANFORD	FL	32008	Phase II Funded Census Block	12/31/2015	1	
121219706001163	0336	210336	29.953407	-82.797890	2757 US HIGHWAY 27	BRANFORD	FL	32008	Phase II Funded Census Block	12/31/2015	1	
121219706001163	0336	210336	29.953417	-82.797430	2739 US HIGHWAY 27 # 21	BRANFORD	FL	32008	Phase II Funded Census Block	12/31/2015	1	
121219706001163	0336	210336	29.953197	-82.805868	2995 US HIGHWAY 27	BRANFORD	FL	32008	Phase II Funded Census Block	12/31/2015	1	
121219706001163	0336	210336	29.953211	-82.805189	2971 US HIGHWAY 27	BRANFORD	FL	32008	Phase II Funded Census Block	12/31/2015	1	
121219706001163	0336	210336	29.953260	-82.804077	2953 US HIGHWAY 27	BRANFORD	FL	32008	Phase II Funded Census Block	12/31/2015	1	
121219706001163	0336	210336	29.953267	-82.803457	2943 US HIGHWAY 27	BRANFORD	FL	32008	Phase II Funded Census Block	12/31/2015	1	
121219706001163	0336	210336	29.953267	-82.803210	2939 US HIGHWAY 27	BRANFORD	FL	32008	Phase II Funded Census Block	12/31/2015	1	
121219706001163	0336	210336	29.964258	-82.797098	26883 29TH RD	BRANFORD	FL	32008	Phase II Funded Census Block	12/31/2015	1	
121219706001163	0336	210336	29.957822	-82.801913	27095 29TH RD	BRANFORD	FL	32008	Phase II Funded Census Block	12/31/2015	1	
121219706001163	0336	210336	29.958359	-82.801983	27061 29TH RD	BRANFORD	FL	32008	Phase II Funded Census Block	12/31/2015	1	
121219706001163	0336	210336	29.959006	-82.801968	27045 29TH RD	BRANFORD	FL	32008	Phase II Funded Census Block	12/31/2015	1	
121219706001163	0336	210336	29.959834	-82.801858	27009 29TH RD	BRANFORD	FL	32008	Phase II Funded Census Block	12/31/2015	1	
121219706001163	0336	210336	29.960075	-82.801968	27013 29TH RD	BRANFORD	FL	32008	Phase II Funded Census Block	12/31/2015	1	
121219706001163	0336	210336	29.960135	-82.801968	27011 29TH RD	BRANFORD	FL	32008	Phase II Funded Census Block	12/31/2015	1	
121219706002002	0336	210336	30.086813	-82.920850	8504 200TH ST	MC ALPIN	FL	32062	Phase II Funded Census Block	12/31/2015	1	
121219706002002	0336	210336	30.087097	-82.918578	8742 200TH ST	MC ALPIN	FL	32062	Phase II Funded Census Block	12/31/2015	1	
121219706002002	0336	210336	30.087097	-82.918504	8728 200TH ST	MC ALPIN	FL	32062	Phase II Funded Census Block	12/31/2015	1	
121219706002002	0336	210336	30.087097	-82.917499	8536 200TH ST	MC ALPIN	FL	32062	Phase II Funded Census Block	12/31/2015	1	
121219706002009	0336	210336	30.086765	-82.929737	8918 200TH ST	O BRIEN	FL	32071	Phase II Funded Census Block	12/31/2015	1	
121219706002011	0336	210336	30.071770	-82.962256	10500 208TH ST	O BRIEN	FL	32071	Phase II Funded Census Block	12/31/2015	1	
121219706002011	0336	210336	30.071694	-82.962137	10792 208TH ST	O BRIEN	FL	32071	Phase II Funded Census Block	12/31/2015	1	
121219706002011	0336	210336	30.072091	-82.946721	9741 208TH ST	O BRIEN	FL	32071	Phase II Funded Census Block	12/31/2015	1	
121219706002011	0336	210336	30.072092	-82.947514	9739 208TH ST	O BRIEN	FL	32071	Phase II Funded Census Block	12/31/2015	1	
121219706002011	0336	210336	30.072327	-82.949477	9789 208TH ST	O BRIEN	FL	32071	Phase II Funded Census Block	12/31/2015	1	
121219706002020	0336	210336	30.072224	-82.982330	11379 208TH ST	O BRIEN	FL	32071	Phase II Funded Census Block	12/31/2015	1	
121219706002027	0336	210336	30.046388	-83.012767	22097 129TH PL	O BRIEN	FL	32071	Phase II Funded Census Block	12/31/2015	1	
121219706002027	0336	210336	30.052527	-83.018882	13151 218TH TER	O BRIEN	FL	32071	Phase II Funded Census Block	12/31/2015	1	
121219706002027	0336	210336	30.052520	-83.021610	13331 218TH TER	O BRIEN	FL	32071	Phase II Funded Census Block	12/31/2015	1	
121219706002027	0336	210336	30.051193	-82.989448	12873 117TH DR	O BRIEN	FL	32071	Phase II Funded Census Block	12/31/2015	1	
121219706002027	0336	210336	30.043564	-82.989403	22289 117TH DR	O BRIEN	FL	32071	Phase II Funded Census Block	12/31/2015	1	
121219706002032	0336	210336	30.052262	-83.021033	13192 218TH TER	O BRIEN	FL	32071	Phase II Funded Census Block	12/31/2015	1	
121219706002032	0336	210336	30.052263	-83.020058	13188 218TH TER	O BRIEN	FL	32071	Phase II Funded Census Block	12/31/2015	1	
121219706002032	0336	210336	30.052361	-83.022248	13322 218TH TER	O BRIEN	FL	32071	Phase II Funded Census Block	12/31/2015	1	
121219706002033	0336	210336	30.046461	-83.015091	22205 129TH PL	O BRIEN	FL	32071	Phase II Funded Census Block	12/31/2015	1	
121219706002041	0336	210336	30.071704	-83.046738	14510 208TH ST	O BRIEN	FL	32071	Phase II Funded Census Block	12/31/2015	1	
121219706002044	0336	210336	30.075506	-83.059641	20603 N COUNTY ROAD 349	O BRIEN	FL	32071	Phase II Funded Census Block	12/31/2015	1	
121219706002063	0336	210336	30.054299	-82.896261	21813 CARMEL PL	O BRIEN	FL	32071	Phase II Funded Census Block	12/31/2015	1	
121219706002063	0336	210336	30.056387	-82.897743	2731 N SHEKINAH PL	O BRIEN	FL	32071	Phase II Funded Census Block	12/31/2015	1	
121219706002063	0336	210336										

Please use this tab to report Geocoded Information for locations newly built in the prior calendar year (FCC 14-190, Paragraph 125)

15-Digit Census Block Code	NECA assigned operating company code (OCN)	Study Area Code (SAC)	Latitude (to six decimal places)	Longitude (to six decimal places)	Street address	City	State	Zip Code	Phase II-funded block or extremely high-cost census block	Date of deployment	Number of Units	Explanation (if # of units exceeds 1; e.g., a multi-dwelling unit)
121219706002090	0336	210336	30.009976	-82.974356	24207 111TH RD	O BRIEN	FL	32071	Phase II Funded Census Block	12/31/2015	1	
121219706002093	0336	210336	30.043233	-83.019729	22272 N COUNTY ROAD 349	O BRIEN	FL	32071	Phase II Funded Census Block	12/31/2015	1	
121219706002093	0336	210336	30.044753	-83.022387	22232 N COUNTY ROAD 349	O BRIEN	FL	32071	Phase II Funded Census Block	12/31/2015	1	
121219706002096	0336	210336	29.999637	-82.965062	10597 246TH TRCE	O BRIEN	FL	32071	Phase II Funded Census Block	12/31/2015	1	
121219706002096	0336	210336	29.999641	-82.965997	10657 246TH TRCE	O BRIEN	FL	32071	Phase II Funded Census Block	12/31/2015	1	
121219706002097	0336	210336	30.013613	-82.961533	10760 240TH ST	O BRIEN	FL	32071	Phase II Funded Census Block	12/31/2015	1	
121219706002100	0336	210336	30.007585	-82.919848	24097 85TH RD	O BRIEN	FL	32071	Phase II Funded Census Block	12/31/2015	1	
121219706002100	0336	210336	30.013931	-82.919898	24007 85TH RD	O BRIEN	FL	32071	Phase II Funded Census Block	12/31/2015	1	
121219706002102	0336	210336	30.028280	-82.911798	23253 81ST RD	O BRIEN	FL	32071	Phase II Funded Census Block	12/31/2015	1	
121219706002102	0336	210336	30.018553	-82.911711	23493 81ST RD	O BRIEN	FL	32071	Phase II Funded Census Block	12/31/2015	1	
121219706002103	0336	210336	30.035259	-82.918547	22828 87TH RD	O BRIEN	FL	32071	Phase II Funded Census Block	12/31/2015	1	
121219706002104	0336	210336	30.029035	-82.911201	22892 81ST RD	O BRIEN	FL	32071	Phase II Funded Census Block	12/31/2015	1	
121219706002106	0336	210336	30.029377	-82.877824	6385 232ND ST	O BRIEN	FL	32071	Phase II Funded Census Block	12/31/2015	1	
121219706002106	0336	210336	30.029387	-82.875112	6349 232ND ST	O BRIEN	FL	32071	Phase II Funded Census Block	12/31/2015	1	
121219706002107	0336	210336	30.013227	-82.919552	24080 85TH RD	O BRIEN	FL	32071	Phase II Funded Census Block	12/31/2015	1	
121219706002115	0336	210336	29.992202	-82.924273	8709 252ND ST	O BRIEN	FL	32071	Phase II Funded Census Block	12/31/2015	1	
121219706002126	0336	210336	30.043404	-83.020872	21877 N COUNTY ROAD 349	O BRIEN	FL	32071	Phase II Funded Census Block	12/31/2015	1	
121219706002126	0336	210336	30.051114	-83.029012	21883 N COUNTY ROAD 349	O BRIEN	FL	32071	Phase II Funded Census Block	12/31/2015	1	
121219706002131	0336	210336	30.045176	-83.023065	22261 N COUNTY ROAD 349	O BRIEN	FL	32071	Phase II Funded Census Block	12/31/2015	1	
121219706003000	0336	210336	29.992043	-82.924820	8762 252ND ST	O BRIEN	FL	32071	Phase II Funded Census Block	12/31/2015	1	
121219706003000	0336	210336	29.992327	-82.924561	8998 252ND ST	O BRIEN	FL	32071	Phase II Funded Census Block	12/31/2015	1	
121219706003003	0336	210336	29.965412	-82.936191	1005 3RD AVE	BRANFORD	FL	32008	Phase II Funded Census Block	12/31/2015	1	
121219706003003	0336	210336	29.965536	-82.935574	1009 3RD AVE	BRANFORD	FL	32008	Phase II Funded Census Block	12/31/2015	1	
121219706003003	0336	210336	29.965393	-82.936121	1003 3RD AVE	BRANFORD	FL	32008	Phase II Funded Census Block	12/31/2015	1	
121219706003003	0336	210336	29.992414	-82.936137	25491 93RD DR	O BRIEN	FL	32071	Phase II Funded Census Block	12/31/2015	1	
121219706003019	0336	210336	29.967230	-82.925501	101 HILLCREST CIR	BRANFORD	FL	32008	Phase II Funded Census Block	12/31/2015	1	
121219706003019	0336	210336	29.967485	-82.923938	129 HILLCREST CIR	BRANFORD	FL	32008	Phase II Funded Census Block	12/31/2015	1	
121219706003019	0336	210336	29.967486	-82.925688	102 HILLCREST CIR	BRANFORD	FL	32008	Phase II Funded Census Block	12/31/2015	1	
121219706003019	0336	210336	29.967515	-82.924036	139 HILLCREST CIR	BRANFORD	FL	32008	Phase II Funded Census Block	12/31/2015	1	
121219706003019	0336	210336	29.967581	-82.925372	103 HILLCREST CIR	BRANFORD	FL	32008	Phase II Funded Census Block	12/31/2015	1	
121219706003019	0336	210336	29.967944	-82.926032	107 HILLCREST CIR	BRANFORD	FL	32008	Phase II Funded Census Block	12/31/2015	1	
121219706003019	0336	210336	29.968002	-82.924029	135 HILLCREST CIR	BRANFORD	FL	32008	Phase II Funded Census Block	12/31/2015	1	
121219706003019	0336	210336	29.968297	-82.924037	133 HILLCREST CIR	BRANFORD	FL	32008	Phase II Funded Census Block	12/31/2015	1	
121219706003019	0336	210336	29.968336	-82.925061	125 HILLCREST CIR	BRANFORD	FL	32008	Phase II Funded Census Block	12/31/2015	1	
121219706003019	0336	210336	29.968380	-82.925771	121 HILLCREST CIR	BRANFORD	FL	32008	Phase II Funded Census Block	12/31/2015	1	
121219706003019	0336	210336	29.968389	-82.926072	119 HILLCREST CIR	BRANFORD	FL	32008	Phase II Funded Census Block	12/31/2015	1	
121219706003020	0336	210336	29.967023	-82.927691	1016 NO NAME RD	BRANFORD	FL	32008	Phase II Funded Census Block	12/31/2015	1	
121219706003020	0336	210336	29.967073	-82.927691	1018 NO NAME RD	BRANFORD	FL	32008	Phase II Funded Census Block	12/31/2015	1	
121219706003020	0336	210336	29.967285	-82.927787	1014 NO NAME RD	BRANFORD	FL	32008	Phase II Funded Census Block	12/31/2015	1	
121219706003020	0336	210336	29.967323	-82.927691	1028 NO NAME RD	BRANFORD	FL	32008	Phase II Funded Census Block	12/31/2015	1	
121219706003020	0336	210336	29.967608	-82.927778	1020 NO NAME RD	BRANFORD	FL	32008	Phase II Funded Census Block	12/31/2015	1	
121219706003020	0336	210336	29.967717	-82.927778	1022 NO NAME RD	BRANFORD	FL	32008	Phase II Funded Census Block	12/31/2015	1	
121219706003020	0336	210336	29.967826	-82.927778	1024 NO NAME RD	BRANFORD	FL	32008	Phase II Funded Census Block	12/31/2015	1	
121219706003020	0336	210336	29.967935	-82.927778	1026 NO NAME RD	BRANFORD	FL	32008	Phase II Funded Census Block	12/31/2015	1	
121219706003020	0336	210336	29.968151	-82.927781	1030 NO NAME RD	BRANFORD	FL	32008	Phase II Funded Census Block	12/31/2015	1	
121219706003020	0336	210336	29.966291	-82.928807	103 FEED MILL AVE	BRANFORD	FL	32008	Phase II Funded Census Block	12/31/2015	1	
121219706003020	0336	210336	29.966156	-82.929223	203 FEED MILL AVE	BRANFORD	FL	32008	Phase II Funded Census Block	12/31/2015	1	
121219706003020	0336	210336	29.894761	-82.904210	1013 SUWANNEE AVE	BRANFORD	FL	32008	Phase II Funded Census Block	12/31/2015	2	Business
121219706003020	0336	210336	29.894761	-82.904210	1013 SUWANNEE AVE # 8	BRANFORD	FL	32008	Phase II Funded Census Block	12/31/2015	2	Business
121219706003020	0336	210336	29.965235	-82.931938	1005 SUWANNEE AVE	BRANFORD	FL	32008	Phase II Funded Census Block	12/31/2015	1	
121219706003027	0336	210336	29.955633	-82.915695	8375 US HIGHWAY 27	BRANFORD	FL	32008	Phase II Funded Census Block	12/31/2015	1	
121219706003027	0336	210336	29.956672	-82.917139	27062 83RD PL	BRANFORD	FL	32008	Phase II Funded Census Block	12/31/2015	1	
121219706003027	0336	210336	29.957883	-82.902668	27261 77TH RD	BRANFORD	FL	32008	Phase II Funded Census Block	12/31/2015	1	
121219706003027	0336	210336	29.964833	-82.912233	26644 STATE ROAD 247	BRANFORD	FL	32008	Phase II Funded Census Block	12/31/2015	1	
121219706003027	0336	210336	29.956688	-82.917198	27063 83RD PL	BRANFORD	FL	32008	Phase II Funded Census Block	12/31/2015	1	
121219706003027	0336	210336	29.956724	-82.917185	27061 83RD PL	BRANFORD	FL	32008	Phase II Funded Census Block	12/31/2015	1	
121219706003027	0336	210336	29.956869	-82.917134	27053 83RD PL	BRANFORD	FL	32008	Phase II Funded Census Block	12/31/2015	1	
121219706003027	0336	210336	29.956273	-82.917280	27084 83RD PL	BRANFORD	FL	32008	Phase II Funded Census Block	12/31/2015	1	
121219706003027	0336	210336	29.956636	-82.917152	27064 83RD PL	BRANFORD	FL	32008	Phase II Funded Census Block	12/31/2015	1	
121219706004000	0336	210336	29.945962	-82.792478	26205 23RD PL	BRANFORD	FL	32008	Phase II Funded Census Block	12/31/2015	3	Business
121219706004000	0336	210336	29.945962	-82.792478	26251 23RD PL	BRANFORD	FL	32008	Phase II Funded Census Block	12/31/2015	3	Geocoding
121219706004000	0336	210336	29.945962	-82.792478	26265 23RD PL	BRANFORD	FL	32008	Phase II Funded Census Block	12/31/2015	3	Geocoding
121219706004000	0336	210336	29.915603	-82.835904	4500 RIVER RUN RD	BRANFORD	FL	32008	Phase II Funded Census Block	12/31/2015	1	
121219706004000	0336	210336	29.916222	-82.838406	29016 RIVER RUN RD	BRANFORD	FL	32008	Phase II Funded Census Block	12/31/2015	1	
121219706004000	0336	210336	29.916223	-82.832088	29046 RIVER RUN RD	BRANFORD	FL	32008	Phase II Funded Census Block	12/31/2015	1	
121219706004000	0336	210336	29.922750	-82.832575	4340 290TH TER	BRANFORD	FL	32008	Phase II Funded Census Block	12/31/2015	1	
121219706004000	0336	210336	29.922918	-82.832183	4319 290TH TER	BRANFORD	FL	32008	Phase II Funded Census Block	12/31/2015	1	
121219706004000	0336	210336	29.925778	-82.821715	28686 RIVER RUN RD	BRANFORD	FL	32008	Phase II Funded Census Block	12/31/2015	1	
121219706004000	0336	210336	29.925894	-82.821015	28834 RIVER RUN RD	BRANFORD	FL	32008	Phase II Funded Census Block	12/31/2015	1	
121219706004000	0336	210336	29.926028	-82.821085	28678 RIVER RUN RD	BRANFORD	FL	32008	Phase II Funded Census Block	12/31/2015	1	
121219706004000	0336	210336	29.929993	-82.832511	4384 286TH TER	BRANFORD	FL	32008	Phase II Funded Census Block	12/31/2015	1	
121219706004000	0336	210336	29.932494	-82.819706	3723 284TH TER	BRANFORD	FL	32008	Phase II Funded Census Block	12/31/2015	1	
121219706004000	0336	210336	29.932588	-82.825289	3977 284TH TER	BRANFORD	FL	32008	Phase II Funded Census Block	12/31/2015	1	
121219706004000	0336	210336	29.934712	-82.806980	28490 29TH LOOP	BRANFORD	FL	32008	Phase II Funded Census Block	12/31/2015	1	
121219706004000	0336	210336	29.934909	-82.817014	3515 284TH ST	BRANFORD	FL	32008	Phase II Funded Census Block	12/31/2015	1	
121219706004000	0336	210336	29.938094	-82.800639	28228 RIVER RUN RD	BRANFORD	FL	32008	Phase II Funded Census Block	12/31/2015	1	
121219706004000	0336	210336	29.938131	-82.800417	28220 RIVER RUN RD	BRANFORD	FL	32008	Phase II Funded Census Block	12/31/2015	1	
121219706004000	0336	210336	29.938252	-82.800218	28208 RIVER RUN RD	BRANFORD	FL	32008	Phase II Funded Census Block	12/31/2015	1	
121219706004000	0336	210336	29.940564	-82.797634	28074 RIVER RUN RD	BRANFORD	FL	32008	Phase II Funded Census Block	12/31/2015	1	
121219706004000	0336	210336	29.940862	-82.797040	28044 RIVER RUN RD	BRANFORD	FL	32008	Phase II Funded Census Block	12/31/2015	1	
121219706004000	0336	210336	29.941074	-82.796644	28030 RIVER RUN RD	BRANFORD	FL	32008	Phase II Funded Census Block	12/31/2015	1	
121219706004000	0336	210336	29.942060									

Please use this tab to report Geocoded Information for locations newly built to in the prior calendar year (FCC 14-190, Paragraph 125)

15-Digit Census Block Code	NECA assigned operating company code (OCN)	Study Area Code (SAC)	Latitude (to six decimal places)	Longitude (to six decimal places)	Street address	City	State	Zip Code	Phase II-funded block or extremely high-cost census block	Date of deployment	Number of Units	Explanation (if # of units exceeds 1; e.g., a multi-dwelling unit)
121219706004000	0336	210336	29.952647	-82.797555	27444 27TH PL	BRANFORD	FL	32008	Phase II Funded Census Block	12/31/2015	1	
121219706004000	0336	210336	29.952671	-82.797616	27443 27TH PL	BRANFORD	FL	32008	Phase II Funded Census Block	12/31/2015	1	
121219706004000	0336	210336	29.952846	-82.797617	27429 27TH PL	BRANFORD	FL	32008	Phase II Funded Census Block	12/31/2015	1	
121219706004000	0336	210336	29.933622	-82.804909	28432 29TH LOOP	BRANFORD	FL	32008	Phase II Funded Census Block	12/31/2015	1	
121219706004000	0336	210336	29.949914	-82.801755	27476 29TH PL	BRANFORD	FL	32008	Phase II Funded Census Block	12/31/2015	1	
121219706004000	0336	210336	29.952120	-82.805776	27422 29TH PL	BRANFORD	FL	32008	Phase II Funded Census Block	12/31/2015	1	
121219706004000	0336	210336	29.949713	-82.802152	27477 29TH PL	BRANFORD	FL	32008	Phase II Funded Census Block	12/31/2015	1	
121219706004000	0336	210336	29.952540	-82.805472	27427 29TH PL	BRANFORD	FL	32008	Phase II Funded Census Block	12/31/2015	1	
121219706004000	0336	210336	29.952543	-82.805584	27423 29TH PL	BRANFORD	FL	32008	Phase II Funded Census Block	12/31/2015	1	
121219706004000	0336	210336	29.944633	-82.796711	2575 278TH PL	BRANFORD	FL	32008	Phase II Funded Census Block	12/31/2015	1	
121219706004000	0336	210336	29.927666	-82.832378	4359 288TH ST	BRANFORD	FL	32008	Phase II Funded Census Block	12/31/2015	1	
121219706004000	0336	210336	29.927791	-82.832792	4353 288TH ST	BRANFORD	FL	32008	Phase II Funded Census Block	12/31/2015	1	
121219706004000	0336	210336	29.927797	-82.833580	4373 288TH ST	BRANFORD	FL	32008	Phase II Funded Census Block	12/31/2015	1	
121219706004000	0336	210336	29.927808	-82.831538	4329 288TH ST	BRANFORD	FL	32008	Phase II Funded Census Block	12/31/2015	1	
121219706004000	0336	210336	29.927811	-82.831433	4327 288TH ST	BRANFORD	FL	32008	Phase II Funded Census Block	12/31/2015	1	
121219706004000	0336	210336	29.927817	-82.831200	4321 288TH ST	BRANFORD	FL	32008	Phase II Funded Census Block	12/31/2015	1	
121219706004000	0336	210336	29.938112	-82.800528	28224 RIVER RUN RD	BRANFORD	FL	32008	Phase II Funded Census Block	12/31/2015	1	
121219706004000	0336	210336	29.940119	-82.797867	28094 RIVER RUN RD	BRANFORD	FL	32008	Phase II Funded Census Block	12/31/2015	1	
121219706004000	0336	210336	29.940346	-82.797750	28084 RIVER RUN RD	BRANFORD	FL	32008	Phase II Funded Census Block	12/31/2015	1	
121219706004000	0336	210336	29.940820	-82.797189	28050 RIVER RUN RD	BRANFORD	FL	32008	Phase II Funded Census Block	12/31/2015	1	
121219706004000	0336	210336	29.932141	-82.819842	28414 37TH DR	BRANFORD	FL	32008	Phase II Funded Census Block	12/31/2015	1	
121219706004000	0336	210336	29.924472	-82.830004	28899 41ST DR	BRANFORD	FL	32008	Phase II Funded Census Block	12/31/2015	1	
121219706004000	0336	210336	29.932303	-82.825713	3980 284TH TER	BRANFORD	FL	32008	Phase II Funded Census Block	12/31/2015	1	
121219706004000	0336	210336	29.932275	-82.833307	4384 284TH TER	BRANFORD	FL	32008	Phase II Funded Census Block	12/31/2015	1	
121219706004000	0336	210336	29.932283	-82.832990	4340 284TH TER	BRANFORD	FL	32008	Phase II Funded Census Block	12/31/2015	1	
121219706004000	0336	210336	29.932293	-82.829957	4190 284TH TER	BRANFORD	FL	32008	Phase II Funded Census Block	12/31/2015	1	
121219706004000	0336	210336	29.932293	-82.829027	4144 284TH TER	BRANFORD	FL	32008	Phase II Funded Census Block	12/31/2015	1	
121219706004000	0336	210336	29.932386	-82.833066	4368 284TH TER	BRANFORD	FL	32008	Phase II Funded Census Block	12/31/2015	1	
121219706004000	0336	210336	29.932387	-82.832454	4328 284TH TER	BRANFORD	FL	32008	Phase II Funded Census Block	12/31/2015	1	
121219706004000	0336	210336	29.932401	-82.829031	4158 284TH TER	BRANFORD	FL	32008	Phase II Funded Census Block	12/31/2015	1	
121219706004000	0336	210336	29.932051	-82.834573	3631 284TH TER	BRANFORD	FL	32008	Phase II Funded Census Block	12/31/2015	1	
121219706004000	0336	210336	29.932498	-82.819487	3715 284TH TER	BRANFORD	FL	32008	Phase II Funded Census Block	12/31/2015	1	
121219706004000	0336	210336	29.932467	-82.825689	3993 284TH TER	BRANFORD	FL	32008	Phase II Funded Census Block	12/31/2015	1	
121219706004000	0336	210336	29.932595	-82.825037	3965 284TH TER	BRANFORD	FL	32008	Phase II Funded Census Block	12/31/2015	1	
121219706004000	0336	210336	29.932458	-82.828024	4109 284TH TER	BRANFORD	FL	32008	Phase II Funded Census Block	12/31/2015	1	
121219706004000	0336	210336	29.932567	-82.829640	4185 284TH TER	BRANFORD	FL	32008	Phase II Funded Census Block	12/31/2015	1	
121219706004000	0336	210336	29.932567	-82.829053	4157 284TH TER	BRANFORD	FL	32008	Phase II Funded Census Block	12/31/2015	1	
121219706004000	0336	210336	29.932567	-82.828886	4149 284TH TER	BRANFORD	FL	32008	Phase II Funded Census Block	12/31/2015	1	
121219706004000	0336	210336	29.932574	-82.828345	4123 284TH TER	BRANFORD	FL	32008	Phase II Funded Census Block	12/31/2015	1	
121219706004000	0336	210336	29.929920	-82.828387	4148 286TH TER	BRANFORD	FL	32008	Phase II Funded Census Block	12/31/2015	1	
121219706004000	0336	210336	29.929923	-82.832071	4306 286TH TER	BRANFORD	FL	32008	Phase II Funded Census Block	12/31/2015	1	
121219706004000	0336	210336	29.930004	-82.828220	4140 286TH TER	BRANFORD	FL	32008	Phase II Funded Census Block	12/31/2015	1	
121219706004000	0336	210336	29.930207	-82.826220	3985 286TH TER	BRANFORD	FL	32008	Phase II Funded Census Block	12/31/2015	1	
121219706004000	0336	210336	29.930227	-82.824715	3963 286TH TER	BRANFORD	FL	32008	Phase II Funded Census Block	12/31/2015	1	
121219706004000	0336	210336	29.927562	-82.824752	3968 288TH ST	BRANFORD	FL	32008	Phase II Funded Census Block	12/31/2015	1	
121219706004000	0336	210336	29.927563	-82.824696	3964 288TH ST	BRANFORD	FL	32008	Phase II Funded Census Block	12/31/2015	1	
121219706004000	0336	210336	29.927523	-82.833980	4372 288TH ST	BRANFORD	FL	32008	Phase II Funded Census Block	12/31/2015	1	
121219706004000	0336	210336	29.927616	-82.833588	4330 288TH ST	BRANFORD	FL	32008	Phase II Funded Census Block	12/31/2015	1	
121219706004000	0336	210336	29.927617	-82.831746	4324 288TH ST	BRANFORD	FL	32008	Phase II Funded Census Block	12/31/2015	1	
121219706004000	0336	210336	29.927827	-82.825444	3979 288TH ST	BRANFORD	FL	32008	Phase II Funded Census Block	12/31/2015	1	
121219706004000	0336	210336	29.927827	-82.825311	3965 288TH ST	BRANFORD	FL	32008	Phase II Funded Census Block	12/31/2015	1	
121219706004000	0336	210336	29.927694	-82.828963	4175 288TH ST	BRANFORD	FL	32008	Phase II Funded Census Block	12/31/2015	1	
121219706004000	0336	210336	29.927711	-82.827887	4117 288TH ST	BRANFORD	FL	32008	Phase II Funded Census Block	12/31/2015	1	
121219706004000	0336	210336	29.927822	-82.827890	4151 288TH ST	BRANFORD	FL	32008	Phase II Funded Census Block	12/31/2015	1	
121219706004000	0336	210336	29.927827	-82.826719	4111 288TH ST	BRANFORD	FL	32008	Phase II Funded Census Block	12/31/2015	1	
121219706004000	0336	210336	29.925130	-82.831660	4318 288TH TER	BRANFORD	FL	32008	Phase II Funded Census Block	12/31/2015	1	
121219706004000	0336	210336	29.925296	-82.833168	4389 288TH TER	BRANFORD	FL	32008	Phase II Funded Census Block	12/31/2015	1	
121219706004000	0336	210336	29.925300	-82.832234	4327 288TH TER	BRANFORD	FL	32008	Phase II Funded Census Block	12/31/2015	1	
121219706004000	0336	210336	29.925311	-82.829826	4179 288TH TER	BRANFORD	FL	32008	Phase II Funded Census Block	12/31/2015	1	
121219706004000	0336	210336	29.925316	-82.828368	4113 288TH TER	BRANFORD	FL	32008	Phase II Funded Census Block	12/31/2015	1	
121219706004000	0336	210336	29.925326	-82.825188	3969 288TH TER	BRANFORD	FL	32008	Phase II Funded Census Block	12/31/2015	1	
121219706004000	0336	210336	29.925403	-82.832537	4343 288TH TER	BRANFORD	FL	32008	Phase II Funded Census Block	12/31/2015	1	
121219706004000	0336	210336	29.925417	-82.833712	4375 288TH TER	BRANFORD	FL	32008	Phase II Funded Census Block	12/31/2015	1	
121219706004000	0336	210336	29.925437	-82.827547	4441 288TH TER	BRANFORD	FL	32008	Phase II Funded Census Block	12/31/2015	1	
121219706004000	0336	210336	29.925437	-82.826066	4101 288TH TER	BRANFORD	FL	32008	Phase II Funded Census Block	12/31/2015	1	
121219706004000	0336	210336	29.925457	-82.825138	3959 288TH TER	BRANFORD	FL	32008	Phase II Funded Census Block	12/31/2015	1	
121219706004000	0336	210336	29.922859	-82.832393	4332 290TH TER	BRANFORD	FL	32008	Phase II Funded Census Block	12/31/2015	1	
121219706004000	0336	210336	29.922763	-82.833820	4382 290TH TER	BRANFORD	FL	32008	Phase II Funded Census Block	12/31/2015	1	
121219706004000	0336	210336	29.923027	-82.832683	4335 290TH TER	BRANFORD	FL	32008	Phase II Funded Census Block	12/31/2015	1	
121219706004000	0336	210336	29.923032	-82.834102	4391 290TH TER	BRANFORD	FL	32008	Phase II Funded Census Block	12/31/2015	1	
121219706004000	0336	210336	29.934532	-82.808975	28422 RIVER RUN RD	BRANFORD	FL	32008	Phase II Funded Census Block	12/31/2015	1	
121219706004000	0336	210336	29.916321	-82.838762	28858 RIVER RUN RD	BRANFORD	FL	32008	Phase II Funded Census Block	12/31/2015	1	
121219706004000	0336	210336	29.916352	-82.838870	28810 RIVER RUN RD	BRANFORD	FL	32008	Phase II Funded Census Block	12/31/2015	1	
121219706004000	0336	210336	29.918060	-82.829469	29034 RIVER RUN RD	BRANFORD	FL	32008	Phase II Funded Census Block	12/31/2015	1	
121219706004000	0336	210336	29.918467	-82.828818	29064 RIVER RUN RD	BRANFORD	FL	32008	Phase II Funded Census Block	12/31/2015	1	
121219706004000	0336	210336	29.918549	-82.828687	29070 RIVER RUN RD	BRANFORD	FL	32008	Phase II Funded Census Block	12/31/2015	1	
121219706004000	0336	210336	29.918759	-82.828598	29224 RIVER RUN RD	BRANFORD	FL	32008	Phase II Funded Census Block	12/31/2015	1	
121219706004000	0336	210336	29.921354	-82.825985	29228 RIVER RUN RD	BRANFORD	FL	32008	Phase II Funded Census Block	12/31/2015	1	
121219706004000	0336	210336	29.925447	-82.833371	4357 284TH TER	BRANFORD	FL	32008	Phase II Funded Census Block	12/31/2015	1	
121219706004000	0336	210336	29.932557	-82.832990	4347 284TH TER	BRANFORD	FL	32008	Phase II Funded Census Block	12/31/2015	1	
121219706004000	0336	210336	29.927553	-82.838127	4134 288TH ST	BRANFORD	FL	32008	Phase II Funded Census Block	12/31/2015	1	
121219706004000	0336	210336	29.927553	-82.826590	4100 288TH ST	BRANFORD	FL	32				

Please use this tab to report Geocoded Information for locations newly built to in the prior calendar year (FCC 14-190, Paragraph 125)

15-Digit Census Block Code	NECA assigned operating company code (OCN)	Study Area Code (SAC)	Latitude (to six decimal places)	Longitude (to six decimal places)	Street address	City	State	Zip Code	Phase II-funded block or extremely high-cost census block	Date of deployment	Number of Units	Explanation (if # of units exceeds 1; e.g., a multi-dwelling unit)
121219706004000	0336	210336	29.927656	-82.827923	4118 288TH ST	BRANFORD	FL	32008	Phase II Funded Census Block	12/31/2015	1	
121219706004000	0336	210336	29.921681	-82.853764	29040 53RD DR	BRANFORD	FL	32008	Phase II Funded Census Block	12/31/2015	1	
121219706004000	0336	210336	29.921926	-82.853769	29024 53RD DR	BRANFORD	FL	32008	Phase II Funded Census Block	12/31/2015	1	
121219706004000	0336	210336	29.921773	-82.854082	29009 53RD DR	BRANFORD	FL	32008	Phase II Funded Census Block	12/31/2015	1	
121219706004000	0336	210336	29.939577	-82.823170	3914 280TH ST	BRANFORD	FL	32008	Phase II Funded Census Block	12/31/2015	1	
121219706004000	0336	210336	29.942042	-82.824489	3941 280TH ST	BRANFORD	FL	32008	Phase II Funded Census Block	12/31/2015	1	
121219706004000	0336	210336	29.939473	-82.824808	3948 280TH TER	BRANFORD	FL	32008	Phase II Funded Census Block	12/31/2015	1	
121219706004000	0336	210336	29.939582	-82.822979	3904 280TH TER	BRANFORD	FL	32008	Phase II Funded Census Block	12/31/2015	1	
121219706004000	0336	210336	29.939635	-82.823019	3907 280TH TER	BRANFORD	FL	32008	Phase II Funded Census Block	12/31/2015	1	
121219706004000	0336	210336	29.939746	-82.824206	3935 280TH TER	BRANFORD	FL	32008	Phase II Funded Census Block	12/31/2015	1	
121219706004000	0336	210336	29.939747	-82.823150	3911 280TH TER	BRANFORD	FL	32008	Phase II Funded Census Block	12/31/2015	1	
121219706004000	0336	210336	29.937278	-82.821115	3779 282ND TER	BRANFORD	FL	32008	Phase II Funded Census Block	12/31/2015	1	
121219706004000	0336	210336	29.957292	-82.819779	3709 282ND TER	BRANFORD	FL	32008	Phase II Funded Census Block	12/31/2015	1	
121219706004000	0336	210336	29.937387	-82.822102	3763 282ND TER	BRANFORD	FL	32008	Phase II Funded Census Block	12/31/2015	1	
121219706004000	0336	210336	29.937387	-82.820020	3715 282ND TER	BRANFORD	FL	32008	Phase II Funded Census Block	12/31/2015	1	
121219706004000	0336	210336	29.937373	-82.823431	3929 282ND TER	BRANFORD	FL	32008	Phase II Funded Census Block	12/31/2015	1	
121219706004000	0336	210336	29.934693	-82.813870	3500 284TH ST	BRANFORD	FL	32008	Phase II Funded Census Block	12/31/2015	1	
121219706004000	0336	210336	29.934830	-82.819837	3722 284TH ST	BRANFORD	FL	32008	Phase II Funded Census Block	12/31/2015	1	
121219706004000	0336	210336	29.934856	-82.817027	3514 284TH ST	BRANFORD	FL	32008	Phase II Funded Census Block	12/31/2015	1	
121219706004000	0336	210336	29.934693	-82.825080	3976 284TH ST	BRANFORD	FL	32008	Phase II Funded Census Block	12/31/2015	1	
121219706004000	0336	210336	29.934800	-82.825151	3964 284TH ST	BRANFORD	FL	32008	Phase II Funded Census Block	12/31/2015	1	
121219706004000	0336	210336	29.934680	-82.827604	4132 284TH ST	BRANFORD	FL	32008	Phase II Funded Census Block	12/31/2015	1	
121219706004000	0336	210336	29.934683	-82.828279	4144 284TH ST	BRANFORD	FL	32008	Phase II Funded Census Block	12/31/2015	1	
121219706004000	0336	210336	29.934693	-82.825840	4106 284TH ST	BRANFORD	FL	32008	Phase II Funded Census Block	12/31/2015	1	
121219706004000	0336	210336	29.934793	-82.829695	4174 284TH ST	BRANFORD	FL	32008	Phase II Funded Census Block	12/31/2015	1	
121219706004000	0336	210336	29.934663	-82.829669	4780 284TH ST	BRANFORD	FL	32008	Phase II Funded Census Block	12/31/2015	1	
121219706004000	0336	210336	29.934876	-82.817938	3583 284TH ST	BRANFORD	FL	32008	Phase II Funded Census Block	12/31/2015	1	
121219706004000	0336	210336	29.934957	-82.815379	3557 284TH ST	BRANFORD	FL	32008	Phase II Funded Census Block	12/31/2015	1	
121219706004000	0336	210336	29.927302	-82.853025	5330 288TH ST	BRANFORD	FL	32008	Phase II Funded Census Block	12/31/2015	1	
121219706004000	0336	210336	29.927323	-82.850465	5198 288TH ST	BRANFORD	FL	32008	Phase II Funded Census Block	12/31/2015	1	
121219706004000	0336	210336	29.927444	-82.849890	5160 288TH ST	BRANFORD	FL	32008	Phase II Funded Census Block	12/31/2015	1	
121219706004000	0336	210336	29.927387	-82.853981	5380 288TH ST	BRANFORD	FL	32008	Phase II Funded Census Block	12/31/2015	1	
121219706004000	0336	210336	29.934673	-82.829380	4184 284TH ST	BRANFORD	FL	32008	Phase II Funded Census Block	12/31/2015	1	
121219706004000	0336	210336	29.923926	-82.853765	28894 53RD DR	BRANFORD	FL	32008	Phase II Funded Census Block	12/31/2015	1	
121219706004000	0336	210336	29.924350	-82.853782	28864 53RD DR	BRANFORD	FL	32008	Phase II Funded Census Block	12/31/2015	1	
121219706004000	0336	210336	29.923456	-82.854084	28889 53RD DR	BRANFORD	FL	32008	Phase II Funded Census Block	12/31/2015	1	
121219706004000	0336	210336	29.924350	-82.854098	28823 53RD DR	BRANFORD	FL	32008	Phase II Funded Census Block	12/31/2015	1	
121219706004001	0336	210336	29.949005	-82.801673	27601 29TH PL	BRANFORD	FL	32008	Phase II Funded Census Block	12/31/2015	1	
121219706004002	0336	210336	29.925260	-82.828810	4132 288TH TER	BRANFORD	FL	32008	Phase II Funded Census Block	12/31/2015	1	
121219706004002	0336	210336	29.925273	-82.825055	3962 288TH TER	BRANFORD	FL	32008	Phase II Funded Census Block	12/31/2015	1	
121219706004002	0336	210336	29.925005	-82.829812	28886 41ST DR	BRANFORD	FL	32008	Phase II Funded Census Block	12/31/2015	1	
121219706004002	0336	210336	29.925163	-82.827768	4146 288TH TER	BRANFORD	FL	32008	Phase II Funded Census Block	12/31/2015	1	
121219706004002	0336	210336	29.925163	-82.827030	4104 288TH TER	BRANFORD	FL	32008	Phase II Funded Census Block	12/31/2015	1	
121219706004002	0336	210336	29.925178	-82.825543	3974 288TH TER	BRANFORD	FL	32008	Phase II Funded Census Block	12/31/2015	1	
121219706004002	0336	210336	29.922928	-82.828775	4109 290TH TER	BRANFORD	FL	32008	Phase II Funded Census Block	12/31/2015	1	
121219706004002	0336	210336	29.923070	-82.826461	4135 290TH TER	BRANFORD	FL	32008	Phase II Funded Census Block	12/31/2015	1	
121219706004002	0336	210336	29.923077	-82.826978	4151 290TH TER	BRANFORD	FL	32008	Phase II Funded Census Block	12/31/2015	1	
121219706004002	0336	210336	29.924102	-82.827462	29007 RIVER RUN RD	BRANFORD	FL	32008	Phase II Funded Census Block	12/31/2015	1	
121219706004002	0336	210336	29.922928	-82.829794	4173 290TH TER	BRANFORD	FL	32008	Phase II Funded Census Block	12/31/2015	1	
121219706004003	0336	210336	29.942190	-82.808494	3231 280TH ST # 16	BRANFORD	FL	32008	Phase II Funded Census Block	12/31/2015	1	
121219706004003	0336	210336	29.942198	-82.802306	2911 280TH ST	BRANFORD	FL	32008	Phase II Funded Census Block	12/31/2015	1	
121219706004003	0336	210336	29.942327	-82.803727	2931 280TH ST	BRANFORD	FL	32008	Phase II Funded Census Block	12/31/2015	1	
121219706004003	0336	210336	29.942327	-82.802778	2909 280TH ST	BRANFORD	FL	32008	Phase II Funded Census Block	12/31/2015	1	
121219706004003	0336	210336	29.942407	-82.812010	3351 280TH ST	BRANFORD	FL	32008	Phase II Funded Census Block	12/31/2015	1	
121219706004003	0336	210336	29.942407	-82.811290	3343 280TH ST	BRANFORD	FL	32008	Phase II Funded Census Block	12/31/2015	1	
121219706004003	0336	210336	29.942407	-82.811231	3333 280TH ST	BRANFORD	FL	32008	Phase II Funded Census Block	12/31/2015	1	
121219706004003	0336	210336	29.942307	-82.807927	3143 280TH ST	BRANFORD	FL	32008	Phase II Funded Census Block	12/31/2015	1	
121219706004003	0336	210336	29.942376	-82.809967	3191 280TH ST	BRANFORD	FL	32008	Phase II Funded Census Block	12/31/2015	1	
121219706004005	0336	210336	29.945635	-82.823723	27808 39TH LN	BRANFORD	FL	32008	Phase II Funded Census Block	12/31/2015	1	
121219706004005	0336	210336	29.944930	-82.823562	27690 39TH LN	BRANFORD	FL	32008	Phase II Funded Census Block	12/31/2015	1	
121219706004005	0336	210336	29.944090	-82.826692	27876 41ST RD	BRANFORD	FL	32008	Phase II Funded Census Block	12/31/2015	1	
121219706004005	0336	210336	29.947330	-82.823404	3914 276TH TER	BRANFORD	FL	32008	Phase II Funded Census Block	12/31/2015	1	
121219706004011	0336	210336	29.952343	-82.821256	3790 284TH TER	BRANFORD	FL	32008	Phase II Funded Census Block	12/31/2015	1	
121219706004011	0336	210336	29.952343	-82.821090	3778 284TH TER	BRANFORD	FL	32008	Phase II Funded Census Block	12/31/2015	1	
121219706004011	0336	210336	29.952343	-82.820924	3756 284TH TER	BRANFORD	FL	32008	Phase II Funded Census Block	12/31/2015	1	
121219706004011	0336	210336	29.952432	-82.820632	3756 284TH TER	BRANFORD	FL	32008	Phase II Funded Census Block	12/31/2015	1	
121219706004011	0336	210336	29.952419	-82.824259	3930 284TH TER	BRANFORD	FL	32008	Phase II Funded Census Block	12/31/2015	1	
121219706004011	0336	210336	29.952421	-82.823800	3908 284TH TER	BRANFORD	FL	32008	Phase II Funded Census Block	12/31/2015	1	
121219706004011	0336	210336	29.952620	-82.822555	3912 284TH TER	BRANFORD	FL	32008	Phase II Funded Census Block	12/31/2015	1	
121219706004011	0336	210336	29.930108	-82.820618	3759 286TH TER	BRANFORD	FL	32008	Phase II Funded Census Block	12/31/2015	1	
121219706004011	0336	210336	29.930227	-82.823813	3915 286TH TER	BRANFORD	FL	32008	Phase II Funded Census Block	12/31/2015	1	
121219706004013	0336	210336	29.936679	-82.806360	28275 RIVER RUN RD	BRANFORD	FL	32008	Phase II Funded Census Block	12/31/2015	1	
121219706004013	0336	210336	29.939630	-82.809812	28082 33RD RD	BRANFORD	FL	32008	Phase II Funded Census Block	12/31/2015	1	
121219706004015	0336	210336	29.932373	-82.816662	3596 284TH TER	BRANFORD	FL	32008	Phase II Funded Census Block	12/31/2015	1	
121219706004015	0336	210336	29.932373	-82.815809	3570 284TH TER	BRANFORD	FL	32008	Phase II Funded Census Block	12/31/2015	1	
121219706004015	0336	210336	29.930247	-82.819990	3717 286TH TER	BRANFORD	FL	32008	Phase II Funded Census Block	12/31/2015	1	
121219706004020	0336	210336	29.943935	-82.800354	27883 29TH PL	BRANFORD	FL	32008	Phase II Funded Census Block	12/31/2015	1	
121219706004020	0336	210336	29.944144	-82.796295	27853 25TH PL	BRANFORD	FL	32008	Phase II Funded Census Block	12/31/2015	1	
121219706004023	0336	210336	29.927553	-82.821235	3774 288TH ST	BRANFORD	FL	32008	Phase II Funded Census Block	12/31/2015	1	
121219706004023	0336	210336	29.930043	-82.810654	28643 RIVER RUN RD	BRANFORD	FL	32008	Phase II Funded Census Block	12/31/2015	1	
121219706004023	0336	210336	29.925930	-82.821332	28681 RIVER RUN RD	BRANFORD	FL	32008	Phase II Funded Census Block	12/3		

Please use this tab to report Geocoded Information for locations newly built to in the prior calendar year (FCC 14-190, Paragraph 125)

15-Digit Census Block Code	NECA assigned operating company code (OCN)	Study Area Code (SAC)	Latitude (to six decimal places)	Longitude (to six decimal places)	Street address	City	State	Zip Code	Phase II-funded block or extremely high-cost census block	Date of deployment	Number of Units	Explanation (if # of units exceeds 1; e.g., a multi-dwelling unit)
121219706004025	0336	210336	29.942112	-82.860212	27876 US HIGHWAY 129	BRANFORD	FL	32008	Phase II Funded Census Block	12/31/2015	1	
121219706004025	0336	210336	29.944423	-82.833200	27817 43RD DR	BRANFORD	FL	32008	Phase II Funded Census Block	12/31/2015	1	
121219706004025	0336	210336	29.949754	-82.831189	27483 43RD RD	BRANFORD	FL	32008	Phase II Funded Census Block	12/31/2015	1	
121219706004025	0336	210336	29.951623	-82.837150	4530 274TH PL	BRANFORD	FL	32008	Phase II Funded Census Block	12/31/2015	1	
121219706004025	0336	210336	29.951623	-82.836499	4358 274TH PL	BRANFORD	FL	32008	Phase II Funded Census Block	12/31/2015	1	
121219706004025	0336	210336	29.943857	-82.833328	27865 43RD DR	BRANFORD	FL	32008	Phase II Funded Census Block	12/31/2015	1	
121219706004025	0336	210336	29.947423	-82.835630	4534 276TH TER	BRANFORD	FL	32008	Phase II Funded Census Block	12/31/2015	1	
121219706004025	0336	210336	29.947487	-82.834525	4546 276TH TER	BRANFORD	FL	32008	Phase II Funded Census Block	12/31/2015	1	
121219706004025	0336	210336	29.947487	-82.833573	4394 276TH TER	BRANFORD	FL	32008	Phase II Funded Census Block	12/31/2015	1	
121219706004025	0336	210336	29.947526	-82.836124	4550 276TH TER	BRANFORD	FL	32008	Phase II Funded Census Block	12/31/2015	1	
121219706004025	0336	210336	29.947541	-82.833398	4367 276TH TER	BRANFORD	FL	32008	Phase II Funded Census Block	12/31/2015	1	
121219706004025	0336	210336	29.941757	-82.834348	4370 280TH ST	BRANFORD	FL	32008	Phase II Funded Census Block	12/31/2015	1	
121219706004025	0336	210336	29.941771	-82.832939	4350 280TH ST	BRANFORD	FL	32008	Phase II Funded Census Block	12/31/2015	1	
121219706004025	0336	210336	29.941778	-82.831947	4336 280TH ST	BRANFORD	FL	32008	Phase II Funded Census Block	12/31/2015	1	
121219706004025	0336	210336	29.941803	-82.831070	4192 280TH ST	BRANFORD	FL	32008	Phase II Funded Census Block	12/31/2015	1	
121219706004025	0336	210336	29.941882	-82.832634	4376 280TH ST	BRANFORD	FL	32008	Phase II Funded Census Block	12/31/2015	1	
121219706004025	0336	210336	29.939424	-82.833422	4316 280TH TER	BRANFORD	FL	32008	Phase II Funded Census Block	12/31/2015	1	
121219706004025	0336	210336	29.939430	-82.833620	4322 280TH TER	BRANFORD	FL	32008	Phase II Funded Census Block	12/31/2015	1	
121219706004025	0336	210336	29.939438	-82.834480	4348 280TH ST	BRANFORD	FL	32008	Phase II Funded Census Block	12/31/2015	1	
121219706004025	0336	210336	29.939547	-82.831411	4386 280TH TER	BRANFORD	FL	32008	Phase II Funded Census Block	12/31/2015	1	
121219706004025	0336	210336	29.939547	-82.831352	4376 280TH TER	BRANFORD	FL	32008	Phase II Funded Census Block	12/31/2015	1	
121219706004025	0336	210336	29.939550	-82.830927	4304 280TH TER	BRANFORD	FL	32008	Phase II Funded Census Block	12/31/2015	1	
121219706004025	0336	210336	29.939697	-82.833105	4397 280TH TER	BRANFORD	FL	32008	Phase II Funded Census Block	12/31/2015	1	
121219706004025	0336	210336	29.939697	-82.833033	4377 280TH TER	BRANFORD	FL	32008	Phase II Funded Census Block	12/31/2015	1	
121219706004025	0336	210336	29.939697	-82.833005	4369 280TH TER	BRANFORD	FL	32008	Phase II Funded Census Block	12/31/2015	1	
121219706004025	0336	210336	29.939697	-82.832890	4335 280TH TER	BRANFORD	FL	32008	Phase II Funded Census Block	12/31/2015	1	
121219706004025	0336	210336	29.939707	-82.830392	4305 280TH TER	BRANFORD	FL	32008	Phase II Funded Census Block	12/31/2015	1	
121219706004025	0336	210336	29.937075	-82.832275	4352 282ND TER	BRANFORD	FL	32008	Phase II Funded Census Block	12/31/2015	1	
121219706004025	0336	210336	29.937063	-82.831975	4326 282ND TER	BRANFORD	FL	32008	Phase II Funded Census Block	12/31/2015	1	
121219706004025	0336	210336	29.937155	-82.832741	4344 282ND TER	BRANFORD	FL	32008	Phase II Funded Census Block	12/31/2015	1	
121219706004025	0336	210336	29.937155	-82.832587	4334 282ND TER	BRANFORD	FL	32008	Phase II Funded Census Block	12/31/2015	1	
121219706004025	0336	210336	29.937207	-82.833330	4383 282ND TER	BRANFORD	FL	32008	Phase II Funded Census Block	12/31/2015	1	
121219706004025	0336	210336	29.937208	-82.833206	4375 282ND TER	BRANFORD	FL	32008	Phase II Funded Census Block	12/31/2015	1	
121219706004025	0336	210336	29.937334	-82.833119	4321 282ND TER	BRANFORD	FL	32008	Phase II Funded Census Block	12/31/2015	1	
121219706004025	0336	210336	29.934762	-82.842298	4777 284TH ST	BRANFORD	FL	32008	Phase II Funded Census Block	12/31/2015	1	
121219706004025	0336	210336	29.934792	-82.830267	4194 284TH ST	BRANFORD	FL	32008	Phase II Funded Census Block	12/31/2015	1	
121219706004025	0336	210336	29.939199	-82.860181	28064 US HIGHWAY 129	BRANFORD	FL	32008	Phase II Funded Census Block	12/31/2015	1	
121219706004025	0336	210336	29.939732	-82.860344	28084 US HIGHWAY 129	BRANFORD	FL	32008	Phase II Funded Census Block	12/31/2015	1	
121219706004025	0336	210336	29.940987	-82.860357	28036 US HIGHWAY 129	BRANFORD	FL	32008	Phase II Funded Census Block	12/31/2015	1	
121219706004025	0336	210336	29.941158	-82.860212	28010 US HIGHWAY 129	BRANFORD	FL	32008	Phase II Funded Census Block	12/31/2015	1	
121219706004025	0336	210336	29.951617	-82.844138	4766 274TH PL	BRANFORD	FL	32008	Phase II Funded Census Block	12/31/2015	1	
121219706004025	0336	210336	29.949474	-82.830952	27488 43RD RD	BRANFORD	FL	32008	Phase II Funded Census Block	12/31/2015	1	
121219706004026	0336	210336	29.946118	-82.833172	27694 43RD RD	BRANFORD	FL	32008	Phase II Funded Census Block	12/31/2015	1	
121219706004026	0336	210336	29.944287	-82.831128	27833 43RD RD	BRANFORD	FL	32008	Phase II Funded Census Block	12/31/2015	1	
121219706004026	0336	210336	29.944732	-82.831128	27809 43RD RD	BRANFORD	FL	32008	Phase II Funded Census Block	12/31/2015	1	
121219706004026	0336	210336	29.947041	-82.831148	27685 43RD RD	BRANFORD	FL	32008	Phase II Funded Census Block	12/31/2015	1	
121219706004028	0336	210336	29.952071	-82.860513	22698 US HIGHWAY 129	BRANFORD	FL	32008	Phase II Funded Census Block	12/31/2015	30	Business
121219706004028	0336	210336	29.952071	-82.860513	22698 US HIGHWAY 129	BRANFORD	FL	32008	Phase II Funded Census Block	12/31/2015	30	Business
121219706004028	0336	210336	29.952071	-82.860513	22654 US HIGHWAY 129	BRANFORD	FL	32008	Phase II Funded Census Block	12/31/2015	30	Business
121219706004028	0336	210336	29.952071	-82.860513	24882 US HIGHWAY 129	BRANFORD	FL	32008	Phase II Funded Census Block	12/31/2015	30	Business
121219706004028	0336	210336	29.952071	-82.860513	24812 US HIGHWAY 129	BRANFORD	FL	32008	Phase II Funded Census Block	12/31/2015	30	Business
121219706004028	0336	210336	29.952071	-82.860513	22634 US HIGHWAY 129	BRANFORD	FL	32008	Phase II Funded Census Block	12/31/2015	30	Business
121219706004028	0336	210336	29.952071	-82.860513	22672 US HIGHWAY 129	BRANFORD	FL	32008	Phase II Funded Census Block	12/31/2015	30	Geocoding
121219706004028	0336	210336	29.952071	-82.860513	25224 US HIGHWAY 129	BRANFORD	FL	32008	Phase II Funded Census Block	12/31/2015	30	Geocoding
121219706004028	0336	210336	29.952071	-82.860513	22804 US HIGHWAY 129	BRANFORD	FL	32008	Phase II Funded Census Block	12/31/2015	30	Geocoding
121219706004028	0336	210336	29.952071	-82.860513	24896 US HIGHWAY 129	BRANFORD	FL	32008	Phase II Funded Census Block	12/31/2015	30	Geocoding
121219706004028	0336	210336	29.952071	-82.860513	21686 US HIGHWAY 129	BRANFORD	FL	32008	Phase II Funded Census Block	12/31/2015	30	Geocoding
121219706004028	0336	210336	29.952071	-82.860513	21824 US HIGHWAY 129	BRANFORD	FL	32008	Phase II Funded Census Block	12/31/2015	30	Geocoding
121219706004028	0336	210336	29.952071	-82.860513	21038 US HIGHWAY 129	BRANFORD	FL	32008	Phase II Funded Census Block	12/31/2015	30	Geocoding
121219706004028	0336	210336	29.952071	-82.860513	21692 US HIGHWAY 129	BRANFORD	FL	32008	Phase II Funded Census Block	12/31/2015	30	Geocoding
121219706004028	0336	210336	29.952071	-82.860513	21091 US HIGHWAY 129	BRANFORD	FL	32008	Phase II Funded Census Block	12/31/2015	30	Geocoding
121219706004028	0336	210336	29.952071	-82.860513	25406 US HIGHWAY 129	BRANFORD	FL	32008	Phase II Funded Census Block	12/31/2015	30	Geocoding
121219706004028	0336	210336	29.952071	-82.860513	24290 US HIGHWAY 129	BRANFORD	FL	32008	Phase II Funded Census Block	12/31/2015	30	Geocoding
121219706004028	0336	210336	29.952071	-82.860513	24270 US HIGHWAY 129	BRANFORD	FL	32008	Phase II Funded Census Block	12/31/2015	30	Geocoding
121219706004028	0336	210336	29.952071	-82.860513	25286 US HIGHWAY 129	BRANFORD	FL	32008	Phase II Funded Census Block	12/31/2015	30	Geocoding
121219706004028	0336	210336	29.952071	-82.860513	22494 US HIGHWAY 129	BRANFORD	FL	32008	Phase II Funded Census Block	12/31/2015	30	Geocoding
121219706004028	0336	210336	29.952071	-82.860513	24486 US HIGHWAY 129	BRANFORD	FL	32008	Phase II Funded Census Block	12/31/2015	30	Geocoding
121219706004028	0336	210336	29.952071	-82.860513	25226 US HIGHWAY 129	BRANFORD	FL	32008	Phase II Funded Census Block	12/31/2015	30	Geocoding
121219706004028	0336	210336	29.952071	-82.860513	21493 US HIGHWAY 129	BRANFORD	FL	32008	Phase II Funded Census Block	12/31/2015	30	Geocoding
121219706004028	0336	210336	29.952071	-82.860513	22842 US HIGHWAY 129	BRANFORD	FL	32008	Phase II Funded Census Block	12/31/2015	30	Geocoding
121219706004028	0336	210336	29.952071	-82.860513	24902 US HIGHWAY 129	BRANFORD	FL	32008	Phase II Funded Census Block	12/31/2015	30	Geocoding
121219706004028	0336	210336	29.952071	-82.860513	24224 US HIGHWAY 129	BRANFORD	FL	32008	Phase II Funded Census Block	12/31/2015	30	Geocoding
121219706004028	0336	210336	29.952071	-82.860513	22854 US HIGHWAY 129	BRANFORD	FL	32008	Phase II Funded Census Block	12/31/2015	30	Geocoding
121219706004028	0336	210336	29.952071	-82.860513	24262 US HIGHWAY 129	BRANFORD	FL	32008	Phase II Funded Census Block	12/31/2015	30	Geocoding
121219706004028	0336	210336	29.952071	-82.860513	25244 US HIGHWAY 129	BRANFORD	FL	32008	Phase II Funded Census Block	12/31/2015	30	Geocoding
121219706004028	0336	210336	29.952071	-82.860513	25264 US HIGHWAY 129	BRANFORD	FL	32008	Phase II Funded Census Block	12/31/2015	30	Geocoding
121219706004028	0336	210336	29.943474	-82.868632	27416 61ST RD	BRANFORD	FL	32008	Phase II Funded Census Block	12/31/2015	1	
121219706004028	0336	210336	29.944499	-82.868639	27426 61ST RD	BRANFORD	FL	32008	Phase II Funded Census Block	12/31/2015	1	
121219706004028	0336	210336	29.941763	-82.861183	5719 280TH ST	BRANFORD	FL	32008	Phase II Funded Census Block	12/31/2015	1	
121219706004028	0336	210336	29.941944	-82.861026								

Please use this tab to report Geocoded Information for locations newly built to in the prior calendar year (FCC 14-190, Paragraph 125)

15-Digit Census Block Code	NECA assigned operating company code (OCN)	Study Area Code (SAC)	Latitude (to six decimal places)	Longitude (to six decimal places)	Street address	City	State	Zip Code	Phase II-funded block or extremely high-cost census block	Date of deployment	Number of Units	Explanation (if # of units exceeds 1; e.g., a multi-dwelling unit)
121219706004034	0336	210336	29.934962	-82.877072	30029 65TH PLC	BRANFORD	FL	32008	Phase II Funded Census Block	12/31/2015	1	
121219706004034	0336	210336	29.935188	-82.877082	29885 65TH PLC	BRANFORD	FL	32008	Phase II Funded Census Block	12/31/2015	1	
121219706004034	0336	210336	29.947849	-82.906574	27630 79TH RD	BRANFORD	FL	32008	Phase II Funded Census Block	12/31/2015	1	
121219706004034	0336	210336	29.951405	-82.877480	27431 65TH RD	BRANFORD	FL	32008	Phase II Funded Census Block	12/31/2015	1	
121219706004034	0336	210336	29.950535	-82.906462	27470 79TH RD	BRANFORD	FL	32008	Phase II Funded Census Block	12/31/2015	1	
121219706004034	0336	210336	29.951075	-82.906482	27438 79TH RD	BRANFORD	FL	32008	Phase II Funded Census Block	12/31/2015	1	
121219706004034	0336	210336	29.947832	-82.906432	27632 79TH RD	BRANFORD	FL	32008	Phase II Funded Census Block	12/31/2015	1	
121219706004034	0336	210336	29.948033	-82.906432	27618 79TH RD	BRANFORD	FL	32008	Phase II Funded Census Block	12/31/2015	1	
121219706004034	0336	210336	29.948201	-82.906432	27608 79TH RD	BRANFORD	FL	32008	Phase II Funded Census Block	12/31/2015	1	
121219706004039	0336	210336	29.951421	-82.826388	27433 41ST RD	BRANFORD	FL	32008	Phase II Funded Census Block	12/31/2015	1	
121219706004039	0336	210336	29.950744	-82.830108	4183 274TH ST	BRANFORD	FL	32008	Phase II Funded Census Block	12/31/2015	1	
121219706004039	0336	210336	29.951337	-82.826913	4145 274TH ST	BRANFORD	FL	32008	Phase II Funded Census Block	12/31/2015	1	
121219706004039	0336	210336	29.951345	-82.826461	4115 274TH ST	BRANFORD	FL	32008	Phase II Funded Census Block	12/31/2015	1	
121219706004039	0336	210336	29.950746	-82.831008	27338 43RD RD	BRANFORD	FL	32008	Phase II Funded Census Block	12/31/2015	1	
121219706004040	0336	210336	29.951853	-82.818723	27441 37TH RD	BRANFORD	FL	32008	Phase II Funded Census Block	12/31/2015	1	
121219706004040	0336	210336	29.951981	-82.819020	27425 37TH RD	BRANFORD	FL	32008	Phase II Funded Census Block	12/31/2015	1	
121219706004040	0336	210336	29.951230	-82.825183	3959 274TH ST # 8	BRANFORD	FL	32008	Phase II Funded Census Block	12/31/2015	1	
121219706004040	0336	210336	29.951249	-82.823902	3929 274TH ST	BRANFORD	FL	32008	Phase II Funded Census Block	12/31/2015	1	
121219706004040	0336	210336	29.951255	-82.823560	3921 274TH ST	BRANFORD	FL	32008	Phase II Funded Census Block	12/31/2015	1	
121219706004040	0336	210336	29.951282	-82.820025	3771 274TH ST	BRANFORD	FL	32008	Phase II Funded Census Block	12/31/2015	1	
121219706004040	0336	210336	29.951367	-82.823070	3941 274TH ST	BRANFORD	FL	32008	Phase II Funded Census Block	12/31/2015	1	
121219706004043	0336	210336	29.932924	-82.860329	28407 US HIGHWAY 129	BRANFORD	FL	32008	Phase II Funded Census Block	12/31/2015	1	
121219706004043	0336	210336	29.934474	-82.869844	6124 284TH ST	BRANFORD	FL	32008	Phase II Funded Census Block	12/31/2015	1	
121219706004043	0336	210336	29.934393	-82.868755	5974 284TH ST	BRANFORD	FL	32008	Phase II Funded Census Block	12/31/2015	1	
121219706004043	0336	210336	29.934395	-82.868688	5966 284TH ST	BRANFORD	FL	32008	Phase II Funded Census Block	12/31/2015	1	
121219706004043	0336	210336	29.934493	-82.862370	5740 284TH ST	BRANFORD	FL	32008	Phase II Funded Census Block	12/31/2015	1	
121219706004043	0336	210336	29.934592	-82.862104	5772 284TH ST	BRANFORD	FL	32008	Phase II Funded Census Block	12/31/2015	1	
121219706004043	0336	210336	29.934592	-82.861306	5738 284TH ST	BRANFORD	FL	32008	Phase II Funded Census Block	12/31/2015	1	
121219706004043	0336	210336	29.934593	-82.861869	5762 284TH ST	BRANFORD	FL	32008	Phase II Funded Census Block	12/31/2015	1	
121219706004043	0336	210336	29.934343	-82.872760	6188 284TH ST	BRANFORD	FL	32008	Phase II Funded Census Block	12/31/2015	2	Geocoding
121219706004043	0336	210336	29.934343	-82.872760	6188 284TH ST # 1	BRANFORD	FL	32008	Phase II Funded Census Block	12/31/2015	2	MDU
121219706004043	0336	210336	29.934348	-82.871664	6130 284TH ST	BRANFORD	FL	32008	Phase II Funded Census Block	12/31/2015	1	
121219706004043	0336	210336	29.934349	-82.871513	6122 284TH ST	BRANFORD	FL	32008	Phase II Funded Census Block	12/31/2015	1	
121219706004043	0336	210336	29.919723	-82.876281	6328 290TH ST	BRANFORD	FL	32008	Phase II Funded Census Block	12/31/2015	1	
121219706004044	0336	210336	29.931072	-82.843514	24828 49TH RD	BRANFORD	FL	32008	Phase II Funded Census Block	12/31/2015	12	Business
121219706004044	0336	210336	29.931072	-82.843514	24892 49TH RD	BRANFORD	FL	32008	Phase II Funded Census Block	12/31/2015	12	Geocoding
121219706004044	0336	210336	29.931072	-82.843514	25208 49TH RD	BRANFORD	FL	32008	Phase II Funded Census Block	12/31/2015	12	Geocoding
121219706004044	0336	210336	29.931072	-82.843514	25012 49TH RD	BRANFORD	FL	32008	Phase II Funded Census Block	12/31/2015	12	Geocoding
121219706004044	0336	210336	29.931072	-82.843514	25070 49TH RD	BRANFORD	FL	32008	Phase II Funded Census Block	12/31/2015	12	Geocoding
121219706004044	0336	210336	29.931072	-82.843514	25008 49TH RD	BRANFORD	FL	32008	Phase II Funded Census Block	12/31/2015	12	Geocoding
121219706004044	0336	210336	29.931072	-82.843514	25429 49TH RD	BRANFORD	FL	32008	Phase II Funded Census Block	12/31/2015	12	Geocoding
121219706004044	0336	210336	29.931072	-82.843514	25241 49TH RD	BRANFORD	FL	32008	Phase II Funded Census Block	12/31/2015	12	Geocoding
121219706004044	0336	210336	29.931072	-82.843514	25272 49TH RD	BRANFORD	FL	32008	Phase II Funded Census Block	12/31/2015	12	Geocoding
121219706004044	0336	210336	29.931072	-82.843514	25245 49TH RD	BRANFORD	FL	32008	Phase II Funded Census Block	12/31/2015	12	Geocoding
121219706004044	0336	210336	29.931072	-82.843514	25284 49TH RD	BRANFORD	FL	32008	Phase II Funded Census Block	12/31/2015	12	Geocoding
121219706004044	0336	210336	29.931072	-82.843514	24893 49TH RD	BRANFORD	FL	32008	Phase II Funded Census Block	12/31/2015	12	Geocoding
121219706004044	0336	210336	29.931072	-82.843514	25429 49TH RD	BRANFORD	FL	32008	Phase II Funded Census Block	12/31/2015	12	Geocoding
121219706004044	0336	210336	29.932265	-82.860262	28450 US HIGHWAY 129	BRANFORD	FL	32008	Phase II Funded Census Block	12/31/2015	1	
121219706004044	0336	210336	29.937487	-82.853193	5319 288TH ST	BRANFORD	FL	32008	Phase II Funded Census Block	12/31/2015	1	
121219706004044	0336	210336	29.933198	-82.860125	28460 US HIGHWAY 129	BRANFORD	FL	32008	Phase II Funded Census Block	12/31/2015	1	
121219706004045	0336	210336	29.947657	-82.830080	4183 276TH TER	BRANFORD	FL	32008	Phase II Funded Census Block	12/31/2015	1	
121219706004045	0336	210336	29.947667	-82.827720	4137 276TH TER	BRANFORD	FL	32008	Phase II Funded Census Block	12/31/2015	1	
121219706004045	0336	210336	29.947667	-82.827078	4109 276TH TER	BRANFORD	FL	32008	Phase II Funded Census Block	12/31/2015	1	
121219706004045	0336	210336	29.950357	-82.826952	27487 41ST RD	BRANFORD	FL	32008	Phase II Funded Census Block	12/31/2015	1	
121219706004045	0336	210336	29.950243	-82.826953	27483 41ST RD	BRANFORD	FL	32008	Phase II Funded Census Block	12/31/2015	1	
121219706004045	0336	210336	29.951044	-82.828424	4154 274TH ST	BRANFORD	FL	32008	Phase II Funded Census Block	12/31/2015	1	
121219706004045	0336	210336	29.951053	-82.827810	4132 274TH ST	BRANFORD	FL	32008	Phase II Funded Census Block	12/31/2015	1	
121219706004045	0336	210336	29.951182	-82.827466	4156 274TH ST	BRANFORD	FL	32008	Phase II Funded Census Block	12/31/2015	1	
121219706004046	0336	210336	29.947631	-82.820544	3797 276TH TER	BRANFORD	FL	32008	Phase II Funded Census Block	12/31/2015	1	
121219706004046	0336	210336	29.949950	-82.826728	27494 41ST RD	BRANFORD	FL	32008	Phase II Funded Census Block	12/31/2015	1	
121219706004046	0336	210336	29.950357	-82.826890	27486 41ST RD	BRANFORD	FL	32008	Phase II Funded Census Block	12/31/2015	1	
121219706004046	0336	210336	29.951073	-82.826230	3984 274TH ST	BRANFORD	FL	32008	Phase II Funded Census Block	12/31/2015	1	
121219706004046	0336	210336	29.947578	-82.824505	3961 276TH TER	BRANFORD	FL	32008	Phase II Funded Census Block	12/31/2015	1	
121219706004046	0336	210336	29.947677	-82.826298	3967 276TH TER	BRANFORD	FL	32008	Phase II Funded Census Block	12/31/2015	1	
121219706004046	0336	210336	29.947697	-82.823732	3917 276TH TER	BRANFORD	FL	32008	Phase II Funded Census Block	12/31/2015	1	
121219706004048	0336	210336	29.923361	-82.868276	6166 290TH ST	BRANFORD	FL	32008	Phase II Funded Census Block	12/31/2015	1	
121219706004048	0336	210336	29.922523	-82.876858	6504 290TH ST	BRANFORD	FL	32008	Phase II Funded Census Block	12/31/2015	1	
121219706004048	0336	210336	29.923412	-82.879903	6542 290TH ST	BRANFORD	FL	32008	Phase II Funded Census Block	12/31/2015	1	
121219706004050	0336	210336	29.918812	-82.885348	29485 69TH RD	BRANFORD	FL	32008	Phase II Funded Census Block	12/31/2015	1	
121219706004050	0336	210336	29.919361	-82.885356	29475 69TH RD	BRANFORD	FL	32008	Phase II Funded Census Block	12/31/2015	1	
121219706004052	0336	210336	29.897588	-82.908712	30232 79TH PLA	BRANFORD	FL	32008	Phase II Funded Census Block	12/31/2015	1	
121219706004052	0336	210336	29.900889	-82.912814	30277 81ST LOOP	BRANFORD	FL	32008	Phase II Funded Census Block	12/31/2015	1	
121219706004052	0336	210336	29.901569	-82.911934	30287 81ST LOOP	BRANFORD	FL	32008	Phase II Funded Census Block	12/31/2015	1	
121219706004052	0336	210336	29.902635	-82.911335	30063 81ST PL	BRANFORD	FL	32008	Phase II Funded Census Block	12/31/2015	1	
121219706004052	0336	210336	29.904794	-82.911354	30083 81ST PL	BRANFORD	FL	32008	Phase II Funded Census Block	12/31/2015	1	
121219706004052	0336	210336	29.904894	-82.911408	30071 81ST PL	BRANFORD	FL	32008	Phase II Funded Census Block	12/31/2015	1	
121219706004052	0336	210336	29.905124	-82.907389	30279 81ST LOOP	BRANFORD	FL	32008	Phase II Funded Census Block	12/31/2015	1	
121219706004052	0336	210336	29.906370	-82.912063	29899 81ST PL	BRANFORD	FL	32008	Phase II Funded Census Block	12/31/2015	1	
121219706004052	0336	210336	29.906400	-82.912149	29851 81ST PL	BRANFORD	FL	32008	Phase II Funded Census Block	12/31/2015	1	
121219706004052	0336	210336	29.906812	-82.912106	29850 81ST PL	BRANFORD	FL	32008	Phase II Funded Census Block	12/31/2015	1	
121219706004052	0336	210336	2									

Please use this tab to report Geocoded Information for locations newly built to in the prior calendar year (FCC 14-190, Paragraph 125)

15-Digit Census Block Code	NECA assigned operating company code (OCN)	Study Area Code (SAC)	Latitude (to six decimal places)	Longitude (to six decimal places)	Street address	City	State	Zip Code	Phase II-funded block or extremely high-cost census block	Date of deployment	Number of Units	Explanation (if # of units exceeds 1; e.g., a multi-dwelling unit)
121219706004052	0336	210336	29.900695	-82.913510	30271 81ST LOOP	BRANFORD	FL	32008	Phase II Funded Census Block	12/31/2015	1	
121219706004052	0336	210336	29.901099	-82.912409	30281 81ST LOOP	BRANFORD	FL	32008	Phase II Funded Census Block	12/31/2015	1	
121219706004052	0336	210336	29.901890	-82.911619	30291 81ST LOOP	BRANFORD	FL	32008	Phase II Funded Census Block	12/31/2015	1	
121219706004052	0336	210336	29.902430	-82.911435	30079 81ST PL	BRANFORD	FL	32008	Phase II Funded Census Block	12/31/2015	1	
121219706004052	0336	210336	29.903237	-82.911138	30029 81ST PL	BRANFORD	FL	32008	Phase II Funded Census Block	12/31/2015	1	
121219706004052	0336	210336	29.905293	-82.911623	30023 81ST PL	BRANFORD	FL	32008	Phase II Funded Census Block	12/31/2015	1	
121219706004052	0336	210336	29.905411	-82.911684	30009 81ST PL	BRANFORD	FL	32008	Phase II Funded Census Block	12/31/2015	1	
121219706004052	0336	210336	29.905920	-82.912006	29877 81ST PL	BRANFORD	FL	32008	Phase II Funded Census Block	12/31/2015	1	
121219706004052	0336	210336	29.906460	-82.912085	29889 81ST PL	BRANFORD	FL	32008	Phase II Funded Census Block	12/31/2015	1	
121219706004052	0336	210336	29.923949	-82.909892	28889 81ST RD	BRANFORD	FL	32008	Phase II Funded Census Block	12/31/2015	1	
121219706004052	0336	210336	29.924111	-82.909928	28885 81ST RD	BRANFORD	FL	32008	Phase II Funded Census Block	12/31/2015	1	
121219706004052	0336	210336	29.926000	-82.910486	28831 81ST RD	BRANFORD	FL	32008	Phase II Funded Census Block	12/31/2015	1	
121219706004052	0336	210336	29.951863	-82.917123	8554 274TH ST	BRANFORD	FL	32008	Phase II Funded Census Block	12/31/2015	1	
121219706004052	0336	210336	29.951900	-82.918944	8598 274TH ST	BRANFORD	FL	32008	Phase II Funded Census Block	12/31/2015	1	
121219706004052	0336	210336	29.952022	-82.920993	8564 274TH ST	BRANFORD	FL	32008	Phase II Funded Census Block	12/31/2015	1	
121219706004052	0336	210336	29.952025	-82.921250	8576 274TH ST	BRANFORD	FL	32008	Phase II Funded Census Block	12/31/2015	1	
121219706004052	0336	210336	29.952028	-82.921508	8588 274TH ST	BRANFORD	FL	32008	Phase II Funded Census Block	12/31/2015	1	
121219706004052	0336	210336	29.926086	-82.920390	8561 288TH ST	BRANFORD	FL	32008	Phase II Funded Census Block	12/31/2015	1	
121219706004052	0336	210336	29.926129	-82.919425	8515 288TH ST	BRANFORD	FL	32008	Phase II Funded Census Block	12/31/2015	1	
121219706004052	0336	210336	29.926161	-82.921006	8595 288TH ST	BRANFORD	FL	32008	Phase II Funded Census Block	12/31/2015	1	
121219706004052	0336	210336	29.926230	-82.919464	8587 288TH ST	BRANFORD	FL	32008	Phase II Funded Census Block	12/31/2015	1	
121219706004062	0336	210336	29.923497	-82.897743	7701 290TH ST	BRANFORD	FL	32008	Phase II Funded Census Block	12/31/2015	1	
121219706004063	0336	210336	29.907650	-82.901562	29854 77TH PL	BRANFORD	FL	32008	Phase II Funded Census Block	12/31/2015	1	
121219706004063	0336	210336	29.909963	-82.901860	29813 77TH PL	BRANFORD	FL	32008	Phase II Funded Census Block	12/31/2015	1	
121219706004063	0336	210336	29.910365	-82.901645	29646 77TH PL	BRANFORD	FL	32008	Phase II Funded Census Block	12/31/2015	1	
121219706004063	0336	210336	29.904756	-82.905970	30020 79TH PLACE A	BRANFORD	FL	32008	Phase II Funded Census Block	12/31/2015	1	
121219706004063	0336	210336	29.912260	-82.902520	7758 296TH ST	BRANFORD	FL	32008	Phase II Funded Census Block	12/31/2015	1	
121219706004068	0336	210336	29.901364	-82.879527	30220 65TH PLACE C	BRANFORD	FL	32008	Phase II Funded Census Block	12/31/2015	1	
121219706004069	0336	210336	29.904115	-82.876513	30068 65TH PLACE A	BRANFORD	FL	32008	Phase II Funded Census Block	12/31/2015	1	
121219706004069	0336	210336	29.901004	-82.876688	30208 65TH PLACE A FRNT	BRANFORD	FL	32008	Phase II Funded Census Block	12/31/2015	1	
121219706004069	0336	210336	29.901222	-82.876449	30236 65TH PLACE A	BRANFORD	FL	32008	Phase II Funded Census Block	12/31/2015	1	
121219706004069	0336	210336	29.901574	-82.876461	30208 65TH PLACE A	BRANFORD	FL	32008	Phase II Funded Census Block	12/31/2015	1	
121219706004069	0336	210336	29.906073	-82.876462	30001 65TH PLACE A	BRANFORD	FL	32008	Phase II Funded Census Block	12/31/2015	1	
121219706004069	0336	210336	29.901267	-82.877517	30218 65TH PLACE B	BRANFORD	FL	32008	Phase II Funded Census Block	12/31/2015	1	
121219706004069	0336	210336	29.912475	-82.874860	6342 296TH ST	BRANFORD	FL	32008	Phase II Funded Census Block	12/31/2015	1	
121219706004069	0336	210336	29.905016	-82.876478	30016 65TH PLACE A	BRANFORD	FL	32008	Phase II Funded Census Block	12/31/2015	1	
121219706004085	0336	210336	29.944546	-82.831064	27818 43RD RD	BRANFORD	FL	32008	Phase II Funded Census Block	12/31/2015	1	
121219706004085	0336	210336	29.947385	-82.829379	4158 276TH TER	BRANFORD	FL	32008	Phase II Funded Census Block	12/31/2015	1	
121219706004085	0336	210336	29.947393	-82.827347	4110 276TH TER	BRANFORD	FL	32008	Phase II Funded Census Block	12/31/2015	1	
121259601001008	0336	210336	30.114468	-82.181906	16676 NE 262ND CT	RAIFORD	FL	32083	Phase II Funded Census Block	12/31/2015	1	
121259601001008	0336	210336	30.114790	-82.182061	16786 NE 262 CT	RAIFORD	FL	32083	Phase II Funded Census Block	12/31/2015	1	
121259601001008	0336	210336	30.114855	-82.181846	16717 NE 262ND CT	RAIFORD	FL	32083	Phase II Funded Census Block	12/31/2015	1	
121259601001008	0336	210336	30.115146	-82.181910	16746 NE 262ND CT	RAIFORD	FL	32083	Phase II Funded Census Block	12/31/2015	1	
121259601001008	0336	210336	30.115526	-82.181777	16787 NE 262ND CT	RAIFORD	FL	32083	Phase II Funded Census Block	12/31/2015	1	
121259601001008	0336	210336	30.117250	-82.179865	26364 NE 168TH TER	RAIFORD	FL	32083	Phase II Funded Census Block	12/31/2015	1	
121259601001008	0336	210336	30.117252	-82.179519	26408 NE 168TH TER	RAIFORD	FL	32083	Phase II Funded Census Block	12/31/2015	1	
121259601001008	0336	210336	30.117300	-82.181248	26215 NE 168TH TER	RAIFORD	FL	32083	Phase II Funded Census Block	12/31/2015	1	
121259601001008	0336	210336	30.117301	-82.180546	26267 NE 168TH TER	RAIFORD	FL	32083	Phase II Funded Census Block	12/31/2015	1	
121259601001008	0336	210336	30.117301	-82.180551	26269 NE 168TH TER	RAIFORD	FL	32083	Phase II Funded Census Block	12/31/2015	1	
121259601001008	0336	210336	30.117303	-82.180143	26323 NE 168TH TER	RAIFORD	FL	32083	Phase II Funded Census Block	12/31/2015	1	
121259601001008	0336	210336	30.113757	-82.180530	26319 NE COUNTY ROAD 125	RAIFORD	FL	32083	Phase II Funded Census Block	12/31/2015	1	
121259601001008	0336	210336	30.114310	-82.181531	26245 NE COUNTY ROAD 125	RAIFORD	FL	32083	Phase II Funded Census Block	12/31/2015	1	
121259601001008	0336	210336	30.113493	-82.182392	26177 NE COUNTY ROAD 125	RAIFORD	FL	32083	Phase II Funded Census Block	12/31/2015	1	
121259601001008	0336	210336	30.113790	-82.177551	26481 NE COUNTY ROAD 125	RAIFORD	FL	32083	Phase II Funded Census Block	12/31/2015	1	
121259601001008	0336	210336	30.115310	-82.178558	16770 NE 264TH PL	RAIFORD	FL	32083	Phase II Funded Census Block	12/31/2015	1	
121259601001010	0336	210336	30.120964	-82.187015	17167 NE 262ND AVE	RAIFORD	FL	32083	Phase II Funded Census Block	12/31/2015	1	
121259601001014	0336	210336	30.073134	-82.184872	13783 NE 262ND LOOP	RAIFORD	FL	32083	Phase II Funded Census Block	12/31/2015	1	
121259601001014	0336	210336	30.073152	-82.184871	13785 NE 262ND LOOP	RAIFORD	FL	32083	Phase II Funded Census Block	12/31/2015	1	
121259601001014	0336	210336	30.099713	-82.183128	15654 NE COUNTY ROAD 199	RAIFORD	FL	32083	Phase II Funded Census Block	12/31/2015	1	
121259601001014	0336	210336	30.099898	-82.177680	15595 NE 263RD LN	RAIFORD	FL	32083	Phase II Funded Census Block	12/31/2015	1	
121259601001014	0336	210336	30.094866	-82.184856	26213 NE 153RD WAY	RAIFORD	FL	32083	Phase II Funded Census Block	12/31/2015	1	
121259601001014	0336	210336	30.097759	-82.182794	15540 NE 264TH LN	RAIFORD	FL	32083	Phase II Funded Census Block	12/31/2015	1	
121259601001014	0336	210336	30.095630	-82.181443	15400 NE 264TH LN	RAIFORD	FL	32083	Phase II Funded Census Block	12/31/2015	1	
121259601001014	0336	210336	30.096405	-82.182107	15468 NE 264TH LN	RAIFORD	FL	32083	Phase II Funded Census Block	12/31/2015	1	
121259601001014	0336	210336	30.095637	-82.179346	15320 NE 264TH LN	RAIFORD	FL	32083	Phase II Funded Census Block	12/31/2015	1	
121259601001014	0336	210336	30.095850	-82.179301	15334 NE 264TH LN	RAIFORD	FL	32083	Phase II Funded Census Block	12/31/2015	1	
121259601001014	0336	210336	30.094795	-82.178356	15222 NE 264TH LN	RAIFORD	FL	32083	Phase II Funded Census Block	12/31/2015	1	
121259601001014	0336	210336	30.097730	-82.179410	15582 NE 263RD LN	RAIFORD	FL	32083	Phase II Funded Census Block	12/31/2015	1	
121259601001014	0336	210336	30.098840	-82.178881	15612 NE 263RD LN	RAIFORD	FL	32083	Phase II Funded Census Block	12/31/2015	1	
121259601001023	0336	210336	30.091928	-82.190300	15106 NE COUNTY ROAD 199	RAIFORD	FL	32083	Phase II Funded Census Block	12/31/2015	1	
121259601001023	0336	210336	30.113757	-82.180551	26316 NE COUNTY ROAD 125	RAIFORD	FL	32083	Phase II Funded Census Block	12/31/2015	1	
121259601001023	0336	210336	30.112480	-82.185181	26040 NE COUNTY ROAD 125	RAIFORD	FL	32083	Phase II Funded Census Block	12/31/2015	1	
121259601001023	0336	210336	30.113050	-82.184191	26084 NE COUNTY ROAD 125	RAIFORD	FL	32083	Phase II Funded Census Block	12/31/2015	1	
121259601001023	0336	210336	30.113190	-82.183931	26098 NE COUNTY ROAD 125	RAIFORD	FL	32083	Phase II Funded Census Block	12/31/2015	1	
121259601001023	0336	210336	30.113498	-82.185520	26070 NE COUNTY ROAD 125	RAIFORD	FL	32083	Phase II Funded Census Block	12/31/2015	1	
121259601001023	0336	210336	30.113030	-82.183081	26152 NE COUNTY ROAD 125	RAIFORD	FL	32083	Phase II Funded Census Block	12/31/2015	1	
121259601001023	0336	210336	30.113489	-82.182235	26186 NE COUNTY ROAD 125	RAIFORD	FL	32083	Phase II Funded Census Block	12/31/2015	1	
121259601001023	0336	210336	30.111240	-82.179348	26408 NE 164TH TRL	RAIFORD	FL	32083	Phase II Funded Census Block	12/31/2015	1	
121259601001023	0336	210336	30.090053	-82.194637	15105 NE COUNTY ROAD 199	RAIFORD	FL	32083	Phase II Funded Census Block	12/31/2015	1	
121259601001023	0336	210336	30.091104	-82.193420	15131 NE COUNTY ROAD 199	RAIFORD	FL	32083	Phase II Funded Census Block	12/31/2015	1	
121259601001023	0336	210336	30.088950	-82.184351	15199							

Please use this tab to report Geocoded Information for locations newly built in the prior calendar year (FCC 14-190, Paragraph 125)

15-Digit Census Block Code	NECA assigned operating company code (OCN)	Study Area Code (SAC)	Latitude (to six decimal places)	Longitude (to six decimal places)	Street address	City	State	Zip Code	Phase II-funded block or extremely high-cost census block	Date of deployment	Number of Units	Explanation (if # of units exceeds 1; e.g., a multi-dwelling unit)
121259601001023	0336	210336	30.111507	-82.179675	26379 NE 164TH TRL	RAIFORD	FL	32083	Phase II Funded Census Block	12/31/2015	1	
121259601001023	0336	210336	30.095700	-82.186681	15337 NE 261ST LOOP	RAIFORD	FL	32083	Phase II Funded Census Block	12/31/2015	1	
121259601001023	0336	210336	30.113471	-82.175218	26864 NE COUNTY ROAD 125	RAIFORD	FL	32083	Phase II Funded Census Block	12/31/2015	1	
121259601001023	0336	210336	30.111521	-82.180880	26256 NE 164TH TRL	RAIFORD	FL	32083	Phase II Funded Census Block	12/31/2015	1	
121259601001023	0336	210336	30.111450	-82.185941	25958 NE COUNTY ROAD 125	RAIFORD	FL	32083	Phase II Funded Census Block	12/31/2015	1	
121259601001028	0336	210336	30.070154	-82.204163	24949 NE STATE ROAD 16	RAIFORD	FL	32083	Phase II Funded Census Block	12/31/2015	1	
121259601001028	0336	210336	30.070931	-82.202327	25029 NE 136TH PATH	RAIFORD	FL	32083	Phase II Funded Census Block	12/31/2015	1	
121259601001028	0336	210336	30.070937	-82.200733	25165 NE 136TH PATH	RAIFORD	FL	32083	Phase II Funded Census Block	12/31/2015	1	
121259601001028	0336	210336	30.077537	-82.198158	14113 NE 253RD RUN	RAIFORD	FL	32083	Phase II Funded Census Block	12/31/2015	1	
121259601001028	0336	210336	30.077547	-82.198157	14115 NE 253RD RUN	RAIFORD	FL	32083	Phase II Funded Census Block	12/31/2015	1	
121259601001028	0336	210336	30.072206	-82.200429	13753 NE COUNTY ROAD 199	RAIFORD	FL	32083	Phase II Funded Census Block	12/31/2015	1	
121259601001028	0336	210336	30.072510	-82.200581	13775 NE COUNTY ROAD 199	RAIFORD	FL	32083	Phase II Funded Census Block	12/31/2015	1	
121259601001028	0336	210336	30.071063	-82.202061	25059 NE 136TH PATH	RAIFORD	FL	32083	Phase II Funded Census Block	12/31/2015	1	
121259601001028	0336	210336	30.071067	-82.202096	25095 NE 136TH PATH	RAIFORD	FL	32083	Phase II Funded Census Block	12/31/2015	1	
121259601001028	0336	210336	30.071140	-82.202081	25071 NE 136TH PATH	RAIFORD	FL	32083	Phase II Funded Census Block	12/31/2015	1	
121259601001028	0336	210336	30.071073	-82.200768	25159 NE 136TH PATH	RAIFORD	FL	32083	Phase II Funded Census Block	12/31/2015	1	
121259601001028	0336	210336	30.071220	-82.201161	25125 NE 136TH PATH	RAIFORD	FL	32083	Phase II Funded Census Block	12/31/2015	1	
121259601001028	0336	210336	30.070998	-82.202650	13704 NE 250TH LN	RAIFORD	FL	32083	Phase II Funded Census Block	12/31/2015	1	
121259601001028	0336	210336	30.072440	-82.202381	13768 NE 250TH LN	RAIFORD	FL	32083	Phase II Funded Census Block	12/31/2015	1	
121259601001028	0336	210336	30.069958	-82.220083	23971 NE STATE ROAD 16	RAIFORD	FL	32083	Phase II Funded Census Block	12/31/2015	1	
121259601001028	0336	210336	30.100520	-82.214551	24276 NE 157TH ST	RAIFORD	FL	32083	Phase II Funded Census Block	12/31/2015	1	
121259601001028	0336	210336	30.073040	-82.202381	13795 NE 250TH LN	RAIFORD	FL	32083	Phase II Funded Census Block	12/31/2015	1	
121259601001029	0336	210336	30.070920	-82.200408	13648 NE COUNTY ROAD 199	RAIFORD	FL	32083	Phase II Funded Census Block	12/31/2015	1	
121259601001030	0336	210336	30.070879	-82.201952	25060 NE 136TH PATH	RAIFORD	FL	32083	Phase II Funded Census Block	12/31/2015	1	
121259601001030	0336	210336	30.070880	-82.201530	25096 NE 136TH PATH	RAIFORD	FL	32083	Phase II Funded Census Block	12/31/2015	1	
121259601001030	0336	210336	30.070520	-82.202371	25055 NE STATE ROAD 16	RAIFORD	FL	32083	Phase II Funded Census Block	12/31/2015	1	
121259601001030	0336	210336	30.070670	-82.200571	13649 NE COUNTY ROAD 199	RAIFORD	FL	32083	Phase II Funded Census Block	12/31/2015	1	
121259601001034	0336	210336	30.068418	-82.225498	13450 NE 236TH CT	RAIFORD	FL	32083	Phase II Funded Census Block	12/31/2015	1	
121259601001034	0336	210336	30.069606	-82.220569	13553 NE 239TH PL	RAIFORD	FL	32083	Phase II Funded Census Block	12/31/2015	1	
121259601001034	0336	210336	30.070069	-82.216680	24214 NE SR 16	RAIFORD	FL	32083	Phase II Funded Census Block	12/31/2015	1	
121259601001034	0336	210336	30.069790	-82.202571	25046 NE STATE ROAD 16 # 637	RAIFORD	FL	32083	Phase II Funded Census Block	12/31/2015	2	MDU
121259601001034	0336	210336	30.069790	-82.202571	25046 NE STATE ROAD 16 # 617	RAIFORD	FL	32083	Phase II Funded Census Block	12/31/2015	2	MDU
121259601001034	0336	210336	30.070007	-82.201431	25078 NE STATE ROAD 16	RAIFORD	FL	32083	Phase II Funded Census Block	12/31/2015	1	
121259601001034	0336	210336	30.070111	-82.202191	25062 NE STATE ROAD 16	RAIFORD	FL	32083	Phase II Funded Census Block	12/31/2015	1	
121259601001034	0336	210336	30.070010	-82.203351	24996 NE STATE ROAD 16	RAIFORD	FL	32083	Phase II Funded Census Block	12/31/2015	1	
121259601001034	0336	210336	30.069966	-82.218239	24132 NE STATE ROAD 16	RAIFORD	FL	32083	Phase II Funded Census Block	12/31/2015	1	
121259601001034	0336	210336	30.069973	-82.215674	24092 NE STATE ROAD 16	RAIFORD	FL	32083	Phase II Funded Census Block	12/31/2015	1	
121259601001034	0336	210336	30.070060	-82.218791	24074 NE STATE ROAD 16	RAIFORD	FL	32083	Phase II Funded Census Block	12/31/2015	1	
121259601001034	0336	210336	30.069948	-82.221080	23932 NE STATE ROAD 16	RAIFORD	FL	32083	Phase II Funded Census Block	12/31/2015	1	
121259601001034	0336	210336	30.070047	-82.221371	23916 NE STATE ROAD 16	RAIFORD	FL	32083	Phase II Funded Census Block	12/31/2015	1	
121259601001034	0336	210336	30.068155	-82.219557	13432 NE 240TH CT	RAIFORD	FL	32083	Phase II Funded Census Block	12/31/2015	1	
121259601001034	0336	210336	30.068541	-82.207473	24826 NE 247TH LOOP	RAIFORD	FL	32083	Phase II Funded Census Block	12/31/2015	1	
121259601001034	0336	210336	30.068777	-82.205255	24814 NE 247TH LOOP	RAIFORD	FL	32083	Phase II Funded Census Block	12/31/2015	1	
121259601001034	0336	210336	30.069252	-82.205246	24836 NE 247TH LOOP	RAIFORD	FL	32083	Phase II Funded Census Block	12/31/2015	1	
121259601001034	0336	210336	30.069553	-82.207578	24802 NE 247TH LOOP	RAIFORD	FL	32083	Phase II Funded Census Block	12/31/2015	1	
121259601001034	0336	210336	30.068558	-82.205375	24803 NE 247TH LOOP	RAIFORD	FL	32083	Phase II Funded Census Block	12/31/2015	2	Geocoding
121259601001034	0336	210336	30.068558	-82.205375	24803 NE 247TH LOOP # 640	RAIFORD	FL	32083	Phase II Funded Census Block	12/31/2015	2	MDU
121259601001034	0336	210336	30.068729	-82.206946	24803 NE 247TH LOOP	RAIFORD	FL	32083	Phase II Funded Census Block	12/31/2015	1	
121259601001034	0336	210336	30.068749	-82.207259	24825 NE 247TH LOOP	RAIFORD	FL	32083	Phase II Funded Census Block	12/31/2015	1	
121259601001034	0336	210336	30.069094	-82.207262	24815 NE 247TH LOOP	RAIFORD	FL	32083	Phase II Funded Census Block	12/31/2015	1	
121259601001034	0336	210336	30.064910	-82.227861	13208 NE 233RD LN	RAIFORD	FL	32083	Phase II Funded Census Block	12/31/2015	1	
121259601001034	0336	210336	30.065390	-82.226841	13230 NE 233RD LN	RAIFORD	FL	32083	Phase II Funded Census Block	12/31/2015	1	
121259601001034	0336	210336	30.065420	-82.227801	13256 NE 233RD LN	RAIFORD	FL	32083	Phase II Funded Census Block	12/31/2015	1	
121259601001034	0336	210336	30.065960	-82.227731	13292 NE 233RD LN	RAIFORD	FL	32083	Phase II Funded Census Block	12/31/2015	1	
121259601001034	0336	210336	30.062080	-82.227991	13022 NE 233RD LN	RAIFORD	FL	32083	Phase II Funded Census Block	12/31/2015	1	
121259601001034	0336	210336	30.062370	-82.228021	13044 NE 233RD LN	RAIFORD	FL	32083	Phase II Funded Census Block	12/31/2015	1	
121259601001034	0336	210336	30.063060	-82.228061	13092 NE 233RD LN	RAIFORD	FL	32083	Phase II Funded Census Block	12/31/2015	1	
121259601001034	0336	210336	30.063100	-82.225811	13139 NE 235TH CT	RAIFORD	FL	32083	Phase II Funded Census Block	12/31/2015	1	
121259601001034	0336	210336	30.064083	-82.224241	13135 NE 235TH CT	RAIFORD	FL	32083	Phase II Funded Census Block	12/31/2015	1	
121259601001034	0336	210336	30.064882	-82.224262	13215 NE 235TH CT	RAIFORD	FL	32083	Phase II Funded Census Block	12/31/2015	1	
121259601001034	0336	210336	30.065460	-82.224364	13277 NE 235TH CT	RAIFORD	FL	32083	Phase II Funded Census Block	12/31/2015	1	
121259601001034	0336	210336	30.063683	-82.224231	13095 NE 235TH CT	RAIFORD	FL	32083	Phase II Funded Census Block	12/31/2015	1	
121259601001034	0336	210336	30.067640	-82.220891	13415 NE 239TH PL	RAIFORD	FL	32083	Phase II Funded Census Block	12/31/2015	1	
121259601001034	0336	210336	30.067480	-82.223011	13421 NE 238TH LN	RAIFORD	FL	32083	Phase II Funded Census Block	12/31/2015	1	
121259601001034	0336	210336	30.068946	-82.223091	13505 NE 238TH LN	RAIFORD	FL	32083	Phase II Funded Census Block	12/31/2015	1	
121259601001034	0336	210336	30.067629	-82.220388	13456 NE 239TH PL	RAIFORD	FL	32083	Phase II Funded Census Block	12/31/2015	1	
121259601001034	0336	210336	30.068700	-82.220171	13486 NE 239TH PL	RAIFORD	FL	32083	Phase II Funded Census Block	12/31/2015	1	
121259601001034	0336	210336	30.061450	-82.227881	12980 NE 233RD LN	RAIFORD	FL	32083	Phase II Funded Census Block	12/31/2015	1	
121259601001043	0336	210336	30.068861	-82.198518	13533 NE 253RD LN	RAIFORD	FL	32083	Phase II Funded Census Block	12/31/2015	1	
121259601001043	0336	210336	30.069390	-82.198518	13557 NE 253RD LN	RAIFORD	FL	32083	Phase II Funded Census Block	12/31/2015	1	
121259601001043	0336	210336	30.069854	-82.198518	13583 NE 253RD LN	RAIFORD	FL	32083	Phase II Funded Census Block	12/31/2015	1	
121259601001045	0336	210336	30.068386	-82.197685	13531 NE 254TH LN	RAIFORD	FL	32083	Phase II Funded Census Block	12/31/2015	1	
121259601001059	0336	210336	30.045411	-82.227772	11996 NE 235TH CIR	RAIFORD	FL	32083	Phase II Funded Census Block	12/31/2015	1	
121259601001059	0336	210336	30.046181	-82.228686	11950 S COUNTY ROAD 229	RAIFORD	FL	32083	Phase II Funded Census Block	12/31/2015	1	
121259601001059	0336	210336	30.046214	-82.228710	11952 S COUNTY ROAD 229	RAIFORD	FL	32083	Phase II Funded Census Block	12/31/2015	1	
121259601001059	0336	210336	30.047350	-82.228981	11992 S COUNTY ROAD 229	RAIFORD	FL	32083	Phase II Funded Census Block	12/31/2015	1	
121259601001059	0336	210336	30.048020	-82.229141	12028 S COUNTY ROAD 229	RAIFORD	FL	32083	Phase II Funded Census Block	12/31/2015	1	
121259601001059	0336	210336	30.042826	-82.226432	23701 NE 116TH PATH	RAIFORD	FL	32083	Phase II Funded Census Block	12/31/2015	1	
121259601001059	0336	210336	30.040380	-82.224691	11542 S COUNTY ROAD 229	RAIFORD	FL	32083	Phase II Funded Census Block	12/31/2015	1	
121259601001059	0336	210336	30.042100	-82.225701	11654 S COUNTY ROAD 229	RAIFORD	FL	32083	Phase II Funded Census Block	12/31/2015	1	
121259601001059	0336											

Please use this tab to report Geocoded Information for locations newly built in the prior calendar year (FCC 14-190, Paragraph 125)

15-Digit Census Block Code	NECA assigned operating company code (OCN)	Study Area Code (SAC)	Latitude (to six decimal places)	Longitude (to six decimal places)	Street address	City	State	Zip Code	Phase II-funded block or extremely high-cost census block	Date of deployment	Number of Units	Explanation (if # of units exceeds 1; e.g., a multi-dwelling unit)
121259601001060	0336	210336	30.045638	-82.227950	11973 NE 235TH CIR	RAIFORD	FL	32083	Phase II Funded Census Block	12/31/2015	1	
121259601002001	0336	210336	30.066671	-82.230594	13333 NE STATE ROAD 121	RAIFORD	FL	32083	Phase II Funded Census Block	12/31/2015	1	
121259601002001	0336	210336	30.068368	-82.230621	23348 NE 134TH PATH	RAIFORD	FL	32083	Phase II Funded Census Block	12/31/2015	1	
121259601002001	0336	210336	30.069024	-82.228420	13453 NE 235TH PL	RAIFORD	FL	32083	Phase II Funded Census Block	12/31/2015	1	
121259601002001	0336	210336	30.073332	-82.240190	22941 NE 227TH LOOP	RAIFORD	FL	32083	Phase II Funded Census Block	12/31/2015	1	
121259601002001	0336	210336	30.073419	-82.237456	24294 NE 227TH LOOP	RAIFORD	FL	32083	Phase II Funded Census Block	12/31/2015	1	
121259601002001	0336	210336	30.107399	-82.216829	16571 NE SR 121	RAIFORD	FL	32083	Phase II Funded Census Block	12/31/2015	1	
121259601002001	0336	210336	30.068720	-82.230871	23347 NE 134TH PATH	RAIFORD	FL	32083	Phase II Funded Census Block	12/31/2015	1	
121259601002001	0336	210336	30.076505	-82.239996	22786 NE 140TH WAY # B	RAIFORD	FL	32083	Phase II Funded Census Block	12/31/2015	1	
121259601002001	0336	210336	30.076810	-82.238771	22786 NE 140TH WAY	RAIFORD	FL	32083	Phase II Funded Census Block	12/31/2015	1	
121259601002001	0336	210336	30.089138	-82.243112	14888 NE 148TH PATH	RAIFORD	FL	32083	Phase II Funded Census Block	12/31/2015	1	
121259601002001	0336	210336	30.099120	-82.216811	15591 NE STATE ROAD 121	RAIFORD	FL	32083	Phase II Funded Census Block	12/31/2015	1	
121259601002001	0336	210336	30.100024	-82.216339	15589 NE STATE ROAD 121	RAIFORD	FL	32083	Phase II Funded Census Block	12/31/2015	1	
121259601002001	0336	210336	30.099500	-82.216781	15621 NE STATE ROAD 121	RAIFORD	FL	32083	Phase II Funded Census Block	12/31/2015	1	
121259601002001	0336	210336	30.099710	-82.216751	15633 NE STATE ROAD 121	RAIFORD	FL	32083	Phase II Funded Census Block	12/31/2015	1	
121259601002001	0336	210336	30.100269	-82.216396	15605 NE STATE ROAD 121	RAIFORD	FL	32083	Phase II Funded Census Block	12/31/2015	1	
121259601002001	0336	210336	30.089660	-82.241601	22699 NE 148TH TR	RAIFORD	FL	32083	Phase II Funded Census Block	12/31/2015	1	
121259601002001	0336	210336	30.073169	-82.240731	13894 N COUNTY ROAD 229	RAIFORD	FL	32083	Phase II Funded Census Block	12/31/2015	1	
121259601002001	0336	210336	30.076132	-82.240892	14016 N COUNTY ROAD 229	RAIFORD	FL	32083	Phase II Funded Census Block	12/31/2015	1	
121259601002001	0336	210336	30.075460	-82.240611	13932 N COUNTY ROAD 229	RAIFORD	FL	32083	Phase II Funded Census Block	12/31/2015	1	
121259601002001	0336	210336	30.076016	-82.240745	13966 N COUNTY ROAD 229	RAIFORD	FL	32083	Phase II Funded Census Block	12/31/2015	1	
121259601002001	0336	210336	30.071718	-82.240697	13726 N COUNTY ROAD 229	RAIFORD	FL	32083	Phase II Funded Census Block	12/31/2015	1	
121259601002001	0336	210336	30.073086	-82.238116	19932 NE 227TH LOOP	RAIFORD	FL	32083	Phase II Funded Census Block	12/31/2015	1	
121259601002001	0336	210336	30.073161	-82.239521	16716 NE 227TH LOOP	RAIFORD	FL	32083	Phase II Funded Census Block	12/31/2015	1	
121259601002001	0336	210336	30.067750	-82.229951	13369 NE STATE ROAD 121	RAIFORD	FL	32083	Phase II Funded Census Block	12/31/2015	1	
121259601002001	0336	210336	30.067220	-82.231201	13376 NE 233RD PL	RAIFORD	FL	32083	Phase II Funded Census Block	12/31/2015	1	
121259601002001	0336	210336	30.066770	-82.231781	13333 NE 233RD PL	RAIFORD	FL	32083	Phase II Funded Census Block	12/31/2015	1	
121259601002001	0336	210336	30.066850	-82.231541	13353 NE 233RD PL	RAIFORD	FL	32083	Phase II Funded Census Block	12/31/2015	1	
121259601002001	0336	210336	30.067400	-82.231701	13389 NE 233RD PL	RAIFORD	FL	32083	Phase II Funded Census Block	12/31/2015	1	
121259601002001	0336	210336	30.067700	-82.231071	13422 NE 233RD PL # 383	RAIFORD	FL	32083	Phase II Funded Census Block	12/31/2015	2	MDO
121259601002001	0336	210336	30.067700	-82.231071	13422 NE 233RD PL	RAIFORD	FL	32083	Phase II Funded Census Block	12/31/2015	2	Geocoding
121259601002001	0336	210336	30.067620	-82.232001	13439 NE 233RD PL	RAIFORD	FL	32083	Phase II Funded Census Block	12/31/2015	1	
121259601002001	0336	210336	30.068640	-82.231811	13475 NE 233RD PL	RAIFORD	FL	32083	Phase II Funded Census Block	12/31/2015	1	
121259601002001	0336	210336	30.069550	-82.228434	13493 NE 235TH PL	RAIFORD	FL	32083	Phase II Funded Census Block	12/31/2015	1	
121259601002001	0336	210336	30.071087	-82.228465	13609 NE 235TH PL	RAIFORD	FL	32083	Phase II Funded Census Block	12/31/2015	1	
121259601002001	0336	210336	30.071064	-82.239438	22949 NE 136TH DR	RAIFORD	FL	32083	Phase II Funded Census Block	12/31/2015	1	
121259601002003	0336	210336	30.092537	-82.247528	15117 N COUNTY ROAD 229	RAIFORD	FL	32083	Phase II Funded Census Block	12/31/2015	1	
121259601002005	0336	210336	30.071791	-82.247013	22463 NE 149TH ST	RAIFORD	FL	32083	Phase II Funded Census Block	12/31/2015	1	
121259601002005	0336	210336	30.071960	-82.247961	22535 NE 149TH ST	RAIFORD	FL	32083	Phase II Funded Census Block	12/31/2015	1	
121259601002005	0336	210336	30.076815	-82.243397	22555 NE 140TH DR	RAIFORD	FL	32083	Phase II Funded Census Block	12/31/2015	1	
121259601002005	0336	210336	30.079449	-82.241078	14125 N CR 229	RAIFORD	FL	32083	Phase II Funded Census Block	12/31/2015	1	
121259601002005	0336	210336	30.080940	-82.241095	14515 N COUNTY ROAD 229	RAIFORD	FL	32083	Phase II Funded Census Block	12/31/2015	1	
121259601002005	0336	210336	30.071320	-82.244876	22526 NE 149TH ST	RAIFORD	FL	32083	Phase II Funded Census Block	12/31/2015	1	
121259601002005	0336	210336	30.085180	-82.242797	22569 NE 146TH WAY	RAIFORD	FL	32083	Phase II Funded Census Block	12/31/2015	1	
121259601002005	0336	210336	30.087863	-82.244402	22520 NE 148TH TER	RAIFORD	FL	32083	Phase II Funded Census Block	12/31/2015	1	
121259601002005	0336	210336	30.088137	-82.244563	22501 NE 148TH TER	RAIFORD	FL	32083	Phase II Funded Census Block	12/31/2015	1	
121259601002005	0336	210336	30.087370	-82.244931	22480 NE 148TH TER	RAIFORD	FL	32083	Phase II Funded Census Block	12/31/2015	1	
121259601002005	0336	210336	30.077341	-82.248098	22329 NE 140TH TER	RAIFORD	FL	32083	Phase II Funded Census Block	12/31/2015	1	
121259601002005	0336	210336	30.073967	-82.241059	13821 N COUNTY ROAD 229	RAIFORD	FL	32083	Phase II Funded Census Block	12/31/2015	1	
121259601002005	0336	210336	30.074290	-82.241591	13853 N COUNTY ROAD 229	RAIFORD	FL	32083	Phase II Funded Census Block	12/31/2015	1	
121259601002005	0336	210336	30.074489	-82.240938	13897 N COUNTY ROAD 229	RAIFORD	FL	32083	Phase II Funded Census Block	12/31/2015	1	
121259601002005	0336	210336	30.072076	-82.240890	13765 N COUNTY ROAD 229	RAIFORD	FL	32083	Phase II Funded Census Block	12/31/2015	1	
121259601002005	0336	210336	30.076897	-82.241888	22703 NE 140TH DR	RAIFORD	FL	32083	Phase II Funded Census Block	12/31/2015	1	
121259601002005	0336	210336	30.076816	-82.243377	22557 NE 140TH DR	RAIFORD	FL	32083	Phase II Funded Census Block	12/31/2015	1	
121259601002005	0336	210336	30.077084	-82.248419	22282 NE 140TH TER	RAIFORD	FL	32083	Phase II Funded Census Block	12/31/2015	1	
121259601002005	0336	210336	30.077122	-82.247810	22342 NE 140TH TER	RAIFORD	FL	32083	Phase II Funded Census Block	12/31/2015	1	
121259601002005	0336	210336	30.071769	-82.246892	22477 NE 149TH ST	RAIFORD	FL	32083	Phase II Funded Census Block	12/31/2015	1	
121259601002005	0336	210336	30.071818	-82.247168	22445 NE 149TH ST	RAIFORD	FL	32083	Phase II Funded Census Block	12/31/2015	1	
121259601002005	0336	210336	30.071868	-82.247444	22413 NE 149TH ST	RAIFORD	FL	32083	Phase II Funded Census Block	12/31/2015	1	
121259601002005	0336	210336	30.073171	-82.249142	13758 NE 222ND PL	RAIFORD	FL	32083	Phase II Funded Census Block	12/31/2015	1	
121259601002005	0336	210336	30.073707	-82.249142	13786 NE 222ND PL	RAIFORD	FL	32083	Phase II Funded Census Block	12/31/2015	1	
121259601002005	0336	210336	30.076824	-82.249110	13888 NE 222ND PL	RAIFORD	FL	32083	Phase II Funded Census Block	12/31/2015	1	
121259601002005	0336	210336	30.072530	-82.249871	13719 NE 222ND PL	RAIFORD	FL	32083	Phase II Funded Census Block	12/31/2015	1	
121259601002005	0336	210336	30.076381	-82.249438	13876 NE 222ND PL	RAIFORD	FL	32083	Phase II Funded Census Block	12/31/2015	1	
121259601002005	0336	210336	30.077197	-82.249103	14002 NE 223RD PL	RAIFORD	FL	32083	Phase II Funded Census Block	12/31/2015	1	
121259601002005	0336	210336	30.077810	-82.249041	14062 NE 222ND PL	RAIFORD	FL	32083	Phase II Funded Census Block	12/31/2015	1	
121259601002005	0336	210336	30.078110	-82.249121	14072 NE 222ND PL	RAIFORD	FL	32083	Phase II Funded Census Block	12/31/2015	1	
121259601002005	0336	210336	30.079940	-82.248492	14156 NE 222ND PL	RAIFORD	FL	32083	Phase II Funded Census Block	12/31/2015	1	
121259601002005	0336	210336	30.084521	-82.241053	14565 N COUNTY ROAD 229	RAIFORD	FL	32083	Phase II Funded Census Block	12/31/2015	1	
121259601002005	0336	210336	30.072160	-82.246565	13763 NE 223RD PL	RAIFORD	FL	32083	Phase II Funded Census Block	12/31/2015	1	
121259601002005	0336	210336	30.074200	-82.246851	13741 NE 223RD PL	RAIFORD	FL	32083	Phase II Funded Census Block	12/31/2015	1	
121259601002005	0336	210336	30.072400	-82.250550	22181 NE 149TH ST	RAIFORD	FL	32083	Phase II Funded Census Block	12/31/2015	1	
121259601002005	0336	210336	30.072510	-82.251361	22123 NE 149TH ST	RAIFORD	FL	32083	Phase II Funded Census Block	12/31/2015	1	
121259601002005	0336	210336	30.074868	-82.249454	13931 NE 222ND PL	RAIFORD	FL	32083	Phase II Funded Census Block	12/31/2015	1	
121259601002005	0336	210336	30.075320	-82.249541	13913 NE 222ND PL	RAIFORD	FL	32083	Phase II Funded Census Block	12/31/2015	1	
121259601002005	0336	210336	30.076214	-82.249442	13971 NE 222ND PL	RAIFORD	FL	32083	Phase II Funded Census Block	12/31/2015	1	
121259601002005	0336	210336	30.087662	-82.243371	14653 N COUNTY ROAD 229	RAIFORD	FL	32083	Phase II Funded Census Block	12/31/2015	1	
121259601002005	0336	210336	30.072230	-82.247921	22329 NE 149TH ST	RAIFORD	FL	32083	Phase II Funded Census Block	12/31/2015	1	
121259601002005	0336	210336	30.079788	-82.246553	14258 NE 222ND PL	RAIFORD	FL	32083	Phase II Funded Census Block	12/31/2015	1	
121259601002028	0336	210336	30.064439	-82.234776	13300 NE STATE ROAD 121	RAIFORD	FL	32083	Phase II Funded Census Block	12/31/2015	1	
121259601002028	0336	210336	30.064997	-82.231241	13338 NE STATE ROAD 121	RAIFORD	FL	32083	Phase II Funded Census Block	12/31/2015	1	

Please use this tab to report Geocoded Information for locations newly built in the prior calendar year (FCC 14-190, Paragraph 125)

15-Digit Census Block Code	NECA assigned operating company code (OCN)	Study Area Code (SAC)	Latitude (to six decimal places)	Longitude (to six decimal places)	Street address	City	State	Zip Code	Phase II-funded block or extremely high-cost census block	Date of deployment	Number of Units	Explanation (if # of units exceeds 1; e.g., a multi-dwelling unit)
121259601002029	0336	210336	30.066423	-82.237419	13333 N COUNTY ROAD 229	RAIFORD	FL	32083	Phase II Funded Census Block	12/31/2015	1	
121259601002030	0336	210336	30.068523	-82.240845	13467 N COUNTY ROAD 229	RAIFORD	FL	32083	Phase II Funded Census Block	12/31/2015	1	
121259601002031	0336	210336	30.048191	-82.270196	20990 NE 119TH TRL	LAKE BUTLER	FL	32054	Phase II Funded Census Block	12/31/2015	1	
121259601002031	0336	210336	-82.270568	20992 NE 119TH TRL	LAKE BUTLER	FL	32054	Phase II Funded Census Block	12/31/2015	1		
121259601002031	0336	210336	30.048091	-82.270887	20991 NE 119TH TRL	LAKE BUTLER	FL	32054	Phase II Funded Census Block	12/31/2015	1	
121259601002031	0336	210336	-82.272459	12804 NE 209TH AVE	LAKE BUTLER	FL	32054	Phase II Funded Census Block	12/31/2015	1		
121259601002031	0336	210336	30.058460	-82.272567	12754 NE 209TH AVE	LAKE BUTLER	FL	32054	Phase II Funded Census Block	12/31/2015	1	
121259601002031	0336	210336	-82.272761	12230 NE 209TH AVE	LAKE BUTLER	FL	32054	Phase II Funded Census Block	12/31/2015	1		
121259601002031	0336	210336	30.050088	-82.272665	12138 NE 209TH AVE	LAKE BUTLER	FL	32054	Phase II Funded Census Block	12/31/2015	1	
121259601002031	0336	210336	30.048124	-82.272209	12010 NE 209TH AVE	LAKE BUTLER	FL	32054	Phase II Funded Census Block	12/31/2015	1	
121259601002031	0336	210336	30.048400	-82.272141	12028 NE 209TH AVE	LAKE BUTLER	FL	32054	Phase II Funded Census Block	12/31/2015	1	
121259601002031	0336	210336	30.048960	-82.272251	12068 NE 209TH AVE	LAKE BUTLER	FL	32054	Phase II Funded Census Block	12/31/2015	1	
121259601002031	0336	210336	30.049850	-82.272615	12092 NE 209TH AVE	LAKE BUTLER	FL	32054	Phase II Funded Census Block	12/31/2015	1	
121259601002031	0336	210336	30.059196	-82.253858	12867 NE 220TH PL	RAIFORD	FL	32083	Phase II Funded Census Block	12/31/2015	1	
121259601002031	0336	210336	30.059550	-82.247790	12837 NE 223RD LN	RAIFORD	FL	32083	Phase II Funded Census Block	12/31/2015	1	
121259601002031	0336	210336	30.059890	-82.250051	12848 NE 222ND LN	RAIFORD	FL	32083	Phase II Funded Census Block	12/31/2015	1	
121259601002031	0336	210336	30.071250	-82.243954	22590 NE 149TH ST	RAIFORD	FL	32083	Phase II Funded Census Block	12/31/2015	1	
121259601002031	0336	210336	30.058216	-82.251516	22097 NE 127TH ST	RAIFORD	FL	32083	Phase II Funded Census Block	12/31/2015	1	
121259601002031	0336	210336	30.071285	-82.244532	22550 NE 149TH ST	RAIFORD	FL	32083	Phase II Funded Census Block	12/31/2015	1	
121259601002031	0336	210336	30.057874	-82.253313	22014 NE 127TH ST	RAIFORD	FL	32083	Phase II Funded Census Block	12/31/2015	1	
121259601002031	0336	210336	30.057936	-82.251649	22090 NE 127TH ST	RAIFORD	FL	32083	Phase II Funded Census Block	12/31/2015	1	
121259601002031	0336	210336	30.058118	-82.254238	21957 NE 127TH ST	RAIFORD	FL	32083	Phase II Funded Census Block	12/31/2015	1	
121259601002031	0336	210336	30.058330	-82.256281	21845 NE 127TH ST	RAIFORD	FL	32083	Phase II Funded Census Block	12/31/2015	1	
121259601002031	0336	210336	30.059077	-82.253644	12810 NE 220TH PL	RAIFORD	FL	32083	Phase II Funded Census Block	12/31/2015	1	
121259601002031	0336	210336	30.058550	-82.250031	12758 NE 222ND LN	RAIFORD	FL	32083	Phase II Funded Census Block	12/31/2015	1	
121259601002031	0336	210336	30.060547	-82.249738	12792 NE 222ND LN	RAIFORD	FL	32083	Phase II Funded Census Block	12/31/2015	1	
121259601002031	0336	210336	30.059236	-82.250491	12799 NE 222ND LN	RAIFORD	FL	32083	Phase II Funded Census Block	12/31/2015	1	
121259601002031	0336	210336	30.060114	-82.249598	12765 NE 222ND LN	RAIFORD	FL	32083	Phase II Funded Census Block	12/31/2015	1	
121259601002031	0336	210336	30.059367	-82.250176	12846 NE 222ND LN	RAIFORD	FL	32083	Phase II Funded Census Block	12/31/2015	1	
121259601002031	0336	210336	30.059757	-82.250183	12874 NE 222ND LN	RAIFORD	FL	32083	Phase II Funded Census Block	12/31/2015	1	
121259601002031	0336	210336	30.059550	-82.250096	12827 NE 222ND LN	RAIFORD	FL	32083	Phase II Funded Census Block	12/31/2015	1	
121259601002031	0336	210336	30.060021	-82.250504	12869 NE 222ND LN	RAIFORD	FL	32083	Phase II Funded Census Block	12/31/2015	1	
121259601002031	0336	210336	30.061610	-82.250351	12958 NE 222ND LN	RAIFORD	FL	32083	Phase II Funded Census Block	12/31/2015	1	
121259601002031	0336	210336	30.061029	-82.250521	12959 NE 222ND LN	RAIFORD	FL	32083	Phase II Funded Census Block	12/31/2015	1	
121259601002031	0336	210336	30.059666	-82.248077	12912 NE 223RD LN	RAIFORD	FL	32083	Phase II Funded Census Block	12/31/2015	1	
121259601002031	0336	210336	30.071230	-82.245361	22484 NE 149TH ST	RAIFORD	FL	32083	Phase II Funded Census Block	12/31/2015	1	
121259601002031	0336	210336	30.071845	-82.247314	22428 NE 149TH ST	RAIFORD	FL	32083	Phase II Funded Census Block	12/31/2015	1	
121259601002031	0336	210336	30.071885	-82.247539	22402 NE 149TH ST	RAIFORD	FL	32083	Phase II Funded Census Block	12/31/2015	1	
121259601002031	0336	210336	30.071819	-82.248735	22298 NE 149TH ST	RAIFORD	FL	32083	Phase II Funded Census Block	12/31/2015	1	
121259601002031	0336	210336	30.071910	-82.249811	22212 NE 149TH ST	RAIFORD	FL	32083	Phase II Funded Census Block	12/31/2015	1	
121259601002031	0336	210336	30.071940	-82.249381	22236 NE 149TH ST	RAIFORD	FL	32083	Phase II Funded Census Block	12/31/2015	1	
121259601002031	0336	210336	30.072353	-82.252008	22184 NE 149TH ST	RAIFORD	FL	32083	Phase II Funded Census Block	12/31/2015	1	
121259601002031	0336	210336	30.072555	-82.253389	22156 NE 149TH ST	RAIFORD	FL	32083	Phase II Funded Census Block	12/31/2015	1	
121259601002031	0336	210336	30.059715	-82.248050	12804 NE 223RD LN	RAIFORD	FL	32083	Phase II Funded Census Block	12/31/2015	1	
121259601002031	0336	210336	30.059830	-82.248341	12860 NE 223RD LN	RAIFORD	FL	32083	Phase II Funded Census Block	12/31/2015	1	
121259601002031	0336	210336	30.060968	-82.249332	12899 NE 224TH CT	RAIFORD	FL	32083	Phase II Funded Census Block	12/31/2015	1	
121259601002031	0336	210336	30.058045	-82.251085	12790 NE 221ST CT	RAIFORD	FL	32083	Phase II Funded Census Block	12/31/2015	1	
121259601002031	0336	210336	30.071500	-82.246956	22388 NE 149TH ST	RAIFORD	FL	32083	Phase II Funded Census Block	12/31/2015	1	
121259601002031	0336	210336	30.071691	-82.248023	22334 NE 149TH ST	RAIFORD	FL	32083	Phase II Funded Census Block	12/31/2015	1	
121259601002048	0336	210336	30.064467	-82.236696	13129 N COUNTY ROAD 229	RAIFORD	FL	32083	Phase II Funded Census Block	12/31/2015	1	
121259601002048	0336	210336	30.061181	-82.245648	12956 NE 225TH LN	RAIFORD	FL	32083	Phase II Funded Census Block	12/31/2015	1	
121259601002048	0336	210336	30.062868	-82.238479	13063 NE STATE ROAD 121	RAIFORD	FL	32083	Phase II Funded Census Block	12/31/2015	1	
121259601002048	0336	210336	30.059614	-82.245188	12845 NE STATE ROAD 121	RAIFORD	FL	32083	Phase II Funded Census Block	12/31/2015	1	
121259601002052	0336	210336	30.051150	-82.255271	12370 NE 218TH CT	RAIFORD	FL	32083	Phase II Funded Census Block	12/31/2015	1	
121259601002052	0336	210336	30.051713	-82.255463	12354 NE 218TH CT	RAIFORD	FL	32083	Phase II Funded Census Block	12/31/2015	1	
121259601002052	0336	210336	30.052250	-82.255381	12394 NE 218TH CT	RAIFORD	FL	32083	Phase II Funded Census Block	12/31/2015	1	
121259601002052	0336	210336	30.052613	-82.255412	12404 NE 218TH CT	RAIFORD	FL	32083	Phase II Funded Census Block	12/31/2015	1	
121259601002052	0336	210336	30.052630	-82.255461	12428 NE 218TH CT	RAIFORD	FL	32083	Phase II Funded Census Block	12/31/2015	1	
121259601002052	0336	210336	30.054190	-82.249291	12459 NE 222ND CT	RAIFORD	FL	32083	Phase II Funded Census Block	12/31/2015	1	
121259601002055	0336	210336	30.038391	-82.280492	20415 NE 113TH WAY	LAKE BUTLER	FL	32054	Phase II Funded Census Block	12/31/2015	1	
121259601002055	0336	210336	30.045081	-82.291637	11859 NE STATE ROAD 121	LAKE BUTLER	FL	32054	Phase II Funded Census Block	12/31/2015	1	
121259601002055	0336	210336	30.046049	-82.272789	11902 NE STATE ROAD 121	LAKE BUTLER	FL	32054	Phase II Funded Census Block	12/31/2015	1	
121259601002055	0336	210336	30.046646	-82.271543	11912 NE STATE ROAD 121	LAKE BUTLER	FL	32054	Phase II Funded Census Block	12/31/2015	1	
121259601002055	0336	210336	30.047510	-82.269760	11852 NE STATE ROAD 121	LAKE BUTLER	FL	32054	Phase II Funded Census Block	12/31/2015	1	
121259601002055	0336	210336	30.032700	-82.282461	10968 NE 204TH LN	LAKE BUTLER	FL	32054	Phase II Funded Census Block	12/31/2015	1	
121259601002055	0336	210336	30.032022	-82.280226	10996 NE 204TH LN	LAKE BUTLER	FL	32054	Phase II Funded Census Block	12/31/2015	1	
121259601002055	0336	210336	30.044427	-82.266107	11907 NE COUNTY ROAD 237	LAKE BUTLER	FL	32054	Phase II Funded Census Block	12/31/2015	1	
121259601002055	0336	210336	30.037740	-82.278861	20514 NE 113TH WAY	LAKE BUTLER	FL	32054	Phase II Funded Census Block	12/31/2015	1	
121259601002055	0336	210336	30.038568	-82.278722	20544 NE 113TH WAY	LAKE BUTLER	FL	32054	Phase II Funded Census Block	12/31/2015	1	
121259601002055	0336	210336	30.039814	-82.280667	11363 NE 204TH LN	LAKE BUTLER	FL	32054	Phase II Funded Census Block	12/31/2015	1	
121259601002055	0336	210336	30.042282	-82.280678	11469 NE 204TH LN	LAKE BUTLER	FL	32054	Phase II Funded Census Block	12/31/2015	1	
121259601002055	0336	210336	30.035526	-82.280379	11092 NE 204TH LN	LAKE BUTLER	FL	32054	Phase II Funded Census Block	12/31/2015	1	
121259601002055	0336	210336	30.037770	-82.281711	11269 NE 204TH LN	LAKE BUTLER	FL	32054	Phase II Funded Census Block	12/31/2015	1	
121259601002055	0336	210336	30.040721	-82.280988	11550 NE 204TH LN	LAKE BUTLER	FL	32054	Phase II Funded Census Block	12/31/2015	1	
121259601002055	0336	210336	30.041419	-82.280812	11580 NE 204TH LN	LAKE BUTLER	FL	32054	Phase II Funded Census Block	12/31/2015	1	
121259601002062	0336	210336	29.927480	-82.423481	3509 SW 119TH WAY	LAKE BUTLER	FL	32054	Phase II Funded Census Block	12/31/2015	1	
121259601002062	0336	210336	30.046024	-82.289153	11853 NE 198TH AVE	LAKE BUTLER	FL	32054	Phase II Funded Census Block	12/31/2015	1	
121259601002062	0336	210336	30.061424	-82.298163	12836 NE 198TH AVE	LAKE BUTLER	FL	32054	Phase II Funded Census Block	12/31/2015	1	
121259601002062	0336	210336	30.068429	-82.304468	18986 NE 133RD TRL	LAKE BUTLER	FL	32054	Phase II Funded Census Block	12/31/2015	1	
121259601002062	0336	210336	30.048525	-82.321062	11946 NE COUNTY ROAD 238	LAKE BUTLER	FL	32054	Phase II Funded Census Block	12/31/2015	1	
121259601002062	0336	210336</										

Please use this tab to report Geocoded Information for locations newly built to in the prior calendar year (FCC 14-190, Paragraph 125)

15-Digit Census Block Code	NECA assigned operating company code (OCN)	Study Area Code (SAC)	Latitude (to six decimal places)	Longitude (to six decimal places)	Street address	City	State	Zip Code	Phase II-funded block or extremely high-cost census block	Date of deployment	Number of Units	Explanation (if # of units exceeds 1: e.g., a multi-dwelling unit)
12125960100262	0336	210336	30.047682	-82.294926	11976 NE 195TH LN	LAKE BUTLER	FL	32054	Phase II Funded Census Block	12/31/2015	1	
12125960100262	0336	210336	30.046734	-82.294948	11898 NE 195TH LN	LAKE BUTLER	FL	32054	Phase II Funded Census Block	12/31/2015	1	
12125960100262	0336	210336	30.048872	-82.289208	11989 NE 198TH AVE	LAKE BUTLER	FL	32054	Phase II Funded Census Block	12/31/2015	1	
12125960100262	0336	210336	-82.291755	30.045104	11855 NE STATE ROAD 121	LAKE BUTLER	FL	32054	Phase II Funded Census Block	12/31/2015	1	
12125960100262	0336	210336	-82.292015	30.045163	11851 NE STATE ROAD 121	LAKE BUTLER	FL	32054	Phase II Funded Census Block	12/31/2015	1	
12125960100262	0336	210336	-82.292145	30.045192	11849 NE STATE ROAD 121	LAKE BUTLER	FL	32054	Phase II Funded Census Block	12/31/2015	1	
12125960100262	0336	210336	-82.293341	30.045750	11853 NE STATE ROAD 121	LAKE BUTLER	FL	32054	Phase II Funded Census Block	12/31/2015	1	
12125960100262	0336	210336	-82.292528	30.047009	11799 NE 197TH PL	LAKE BUTLER	FL	32054	Phase II Funded Census Block	12/31/2015	1	
12125960100262	0336	210336	30.046221	-82.294961	11820 NE 197TH PL	LAKE BUTLER	FL	32054	Phase II Funded Census Block	12/31/2015	1	
12125960100262	0336	210336	-82.297291	30.060040	12837 NE 198TH AVE	LAKE BUTLER	FL	32054	Phase II Funded Census Block	12/31/2015	1	
12125960100262	0336	210336	-82.298143	30.061181	12869 NE 198TH AVE	LAKE BUTLER	FL	32054	Phase II Funded Census Block	12/31/2015	1	
12125960100262	0336	210336	-82.292297	30.046623	119730 NE 119TH WAY	LAKE BUTLER	FL	32054	Phase II Funded Census Block	12/31/2015	1	
12125960100263	0336	210336	30.060025	-82.296547	12756 NE 198TH AVE	LAKE BUTLER	FL	32054	Phase II Funded Census Block	12/31/2015	1	
12125960100263	0336	210336	30.060741	-82.297352	12802 NE 198TH AVE	LAKE BUTLER	FL	32054	Phase II Funded Census Block	12/31/2015	1	
121259601002099	0336	210336	30.051987	-82.232409	23235 NE 123RD TER	RAIFORD	FL	32083	Phase II Funded Census Block	12/31/2015	1	
121259601002102	0336	210336	30.045701	-82.274813	20801 NE 118TH ST	LAKE BUTLER	FL	32054	Phase II Funded Census Block	12/31/2015	1	
121259601002102	0336	210336	-82.277226	30.049331	12103 NE 209TH AVE	LAKE BUTLER	FL	32054	Phase II Funded Census Block	12/31/2015	1	
121259601002102	0336	210336	30.059049	-82.272499	12787 NE 209TH AVE	LAKE BUTLER	FL	32054	Phase II Funded Census Block	12/31/2015	1	
121259601002102	0336	210336	-82.275361	30.045830	20721 NE 118TH ST	LAKE BUTLER	FL	32054	Phase II Funded Census Block	12/31/2015	1	
121259601002102	0336	210336	30.044520	-82.277761	20567 NE 118TH ST	LAKE BUTLER	FL	32054	Phase II Funded Census Block	12/31/2015	1	
121259601002102	0336	210336	30.044870	-82.277321	20651 NE 118TH ST	LAKE BUTLER	FL	32054	Phase II Funded Census Block	12/31/2015	1	
121259601002102	0336	210336	30.045443	-82.275615	20681 NE 118TH ST	LAKE BUTLER	FL	32054	Phase II Funded Census Block	12/31/2015	1	
121259601002102	0336	210336	-82.273342	30.049650	20782 NE 121ST WAY	LAKE BUTLER	FL	32054	Phase II Funded Census Block	12/31/2015	1	
121259601002102	0336	210336	30.050404	-82.273965	20783 NE 121ST DR	LAKE BUTLER	FL	32054	Phase II Funded Census Block	12/31/2015	1	
121259601002102	0336	210336	-82.274441	30.050584	20753 NE 121ST DR	LAKE BUTLER	FL	32054	Phase II Funded Census Block	12/31/2015	1	
121259601002102	0336	210336	30.051160	-82.274171	20803 NE 121ST DR	LAKE BUTLER	FL	32054	Phase II Funded Census Block	12/31/2015	1	
121259601002102	0336	210336	30.051110	-82.273391	12221 NE 209TH AVE	LAKE BUTLER	FL	32054	Phase II Funded Census Block	12/31/2015	1	
121259601002102	0336	210336	30.051380	-82.273391	12241 NE 209TH AVE	LAKE BUTLER	FL	32054	Phase II Funded Census Block	12/31/2015	1	
121259601002102	0336	210336	-82.272981	30.049290	12097 NE 209TH AVE	LAKE BUTLER	FL	32054	Phase II Funded Census Block	12/31/2015	1	
121259601002102	0336	210336	-82.272451	30.047290	11959 NE 209TH AVE	LAKE BUTLER	FL	32054	Phase II Funded Census Block	12/31/2015	1	
121259601002102	0336	210336	-82.409540	29.980759	7453 SW 71ST WAY	LAKE BUTLER	FL	32054	Phase II Funded Census Block	12/31/2015	1	
121259602001076	0336	210336	30.042128	-82.387100	13705 W STATE ROAD 100	LAKE BUTLER	FL	32054	Phase II Funded Census Block	12/31/2015	1	
121259602001082	0336	210336	30.093103	-82.449534	10339 NW 148TH WAY	LAKE BUTLER	FL	32054	Phase II Funded Census Block	12/31/2015	1	
121259602001084	0336	210336	-82.452764	30.096696	10030 NW 106TH LOOP	LAKE BUTLER	FL	32054	Phase II Funded Census Block	12/31/2015	1	
121259602001088	0336	210336	30.080290	-82.443271	10573 NW 106TH LOOP	LAKE BUTLER	FL	32054	Phase II Funded Census Block	12/31/2015	1	
121259602001088	0336	210336	-82.444661	30.082110	10530 NW 107TH DR	LAKE BUTLER	FL	32054	Phase II Funded Census Block	12/31/2015	1	
121259602001088	0336	210336	30.082547	-82.444537	10566 NW 107TH DR	LAKE BUTLER	FL	32054	Phase II Funded Census Block	12/31/2015	1	
121259602001091	0336	210336	30.085390	-82.445821	14353 NW 99TH AVE	LAKE BUTLER	FL	32054	Phase II Funded Census Block	12/31/2015	1	
121259602001093	0336	210336	30.088828	-82.450477	10172 NW 106TH LOOP	LAKE BUTLER	FL	32054	Phase II Funded Census Block	12/31/2015	1	
121259602001093	0336	210336	-82.452481	30.091020	10162 NW 106TH LOOP	LAKE BUTLER	FL	32054	Phase II Funded Census Block	12/31/2015	1	
121259602001093	0336	210336	30.092657	-82.451632	10060 NW 148TH TER	LAKE BUTLER	FL	32054	Phase II Funded Census Block	12/31/2015	1	
121259602001095	0336	210336	-82.489222	30.106551	8887 W STATE ROAD 100	LAKE BUTLER	FL	32054	Phase II Funded Census Block	12/31/2015	1	
121259602001095	0336	210336	30.093112	-82.466991	9215 NW 106TH LOOP	LAKE BUTLER	FL	32054	Phase II Funded Census Block	12/31/2015	1	
121259602001095	0336	210336	-82.466992	30.093151	9219 NW 106TH LOOP	LAKE BUTLER	FL	32054	Phase II Funded Census Block	12/31/2015	1	
121259602001095	0336	210336	30.095070	-82.466501	9221 NW 106TH LOOP	LAKE BUTLER	FL	32054	Phase II Funded Census Block	12/31/2015	1	
121259602001095	0336	210336	-82.464995	30.094187	9335 NW 106TH LOOP	LAKE BUTLER	FL	32054	Phase II Funded Census Block	12/31/2015	1	
121259602001095	0336	210336	30.093488	-82.469891	8981 W STATE ROAD 100	LAKE BUTLER	FL	32054	Phase II Funded Census Block	12/31/2015	1	
121259602001099	0336	210336	30.091550	-82.467311	9125 W STATE ROAD 100	LAKE BUTLER	FL	32054	Phase II Funded Census Block	12/31/2015	1	
121259602001099	0336	210336	-82.464677	30.080167	13889 NW 105TH LN	LAKE BUTLER	FL	32054	Phase II Funded Census Block	12/31/2015	1	
121259602001099	0336	210336	30.080593	-82.444112	13901 NW 105TH LN	LAKE BUTLER	FL	32054	Phase II Funded Census Block	12/31/2015	1	
121259602001099	0336	210336	-82.444702	30.080634	13953 NW 105TH LN	LAKE BUTLER	FL	32054	Phase II Funded Census Block	12/31/2015	1	
121259602001099	0336	210336	30.082756	-82.446535	10486 NW 106TH LOOP	LAKE BUTLER	FL	32054	Phase II Funded Census Block	12/31/2015	1	
121259602001099	0336	210336	-82.444245	30.080645	10544 NW 106TH LOOP	LAKE BUTLER	FL	32054	Phase II Funded Census Block	12/31/2015	1	
121259602001103	0336	210336	30.091465	-82.465404	9304 NW 147TH WAY	LAKE BUTLER	FL	32054	Phase II Funded Census Block	12/31/2015	1	
121259602001103	0336	210336	-82.466421	30.091080	9196 NW 106TH LOOP	LAKE BUTLER	FL	32054	Phase II Funded Census Block	12/31/2015	1	
121259602001103	0336	210336	30.091612	-82.466652	9200 NW 106TH LOOP	LAKE BUTLER	FL	32054	Phase II Funded Census Block	12/31/2015	1	
121259602001103	0336	210336	-82.466581	30.093900	9216 NW 106TH LOOP	LAKE BUTLER	FL	32054	Phase II Funded Census Block	12/31/2015	1	
121259602001103	0336	210336	30.091466	-82.465611	9274 NW 147TH WAY	LAKE BUTLER	FL	32054	Phase II Funded Census Block	12/31/2015	1	
121259602001103	0336	210336	-82.465900	30.091468	9232 NW 147TH WAY	LAKE BUTLER	FL	32054	Phase II Funded Census Block	12/31/2015	1	
121259602001103	0336	210336	30.091741	-82.465774	9251 NW 147TH WAY	LAKE BUTLER	FL	32054	Phase II Funded Census Block	12/31/2015	1	
121259602001103	0336	210336	-82.464761	30.093780	9300 NW 106TH LOOP	LAKE BUTLER	FL	32054	Phase II Funded Census Block	12/31/2015	1	
121259602001103	0336	210336	30.090014	-82.464934	14695 NW 93RD CT	LAKE BUTLER	FL	32054	Phase II Funded Census Block	12/31/2015	1	
121259602001104	0336	210336	-82.469112	30.091112	9080 NW 147TH DR	LAKE BUTLER	FL	32054	Phase II Funded Census Block	12/31/2015	1	
121259602001105	0336	210336	30.088555	-82.471351	14635 NW 89TH AVE	LAKE BUTLER	FL	32054	Phase II Funded Census Block	12/31/2015	1	
121259602001105	0336	210336	-82.471311	30.090010	14635 NW 89TH AVE	LAKE BUTLER	FL	32054	Phase II Funded Census Block	12/31/2015	1	
121259602001105	0336	210336	30.090101	-82.471400	14669 NW 89TH AVE	LAKE BUTLER	FL	32054	Phase II Funded Census Block	12/31/2015	1	
121259602001105	0336	210336	-82.471493	30.091286	14695 NW 89TH AVE	LAKE BUTLER	FL	32054	Phase II Funded Census Block	12/31/2015	1	
121259602001105	0336	210336	30.092375	-82.473889	8769 NW 148TH PATH	LAKE BUTLER	FL	32054	Phase II Funded Census Block	12/31/2015	1	
121259602001105	0336	210336	-82.474571	30.091990	8722 NW 148TH PATH	LAKE BUTLER	FL	32054	Phase II Funded Census Block	12/31/2015	1	
121259602001105	0336	210336	-82.472480	30.092524	8884 NW 148TH PATH	LAKE BUTLER	FL	32054	Phase II Funded Census Block	12/31/2015	1	
121259602001107	0336	210336	30.083853	-82.471292	14255 NW 89TH AVE	LAKE BUTLER	FL	32054	Phase II Funded Census Block	12/31/2015	1	
121259602001107	0336	210336	-82.482292	30.076000	13802 NW COUNTY ROAD 239	LAKE BUTLER	FL	32054	Phase II Funded Census Block	12/31/2015	1	
121259602001107	0336	210336	30.082503	-82.471249	14139 NW 89TH AVE	LAKE BUTLER	FL	32054	Phase II Funded Census Block	12/31/2015	1	
121259602001107	0336	210336	-82.471253	30.082619	14149 NW 89TH AVE	LAKE BUTLER	FL	32054	Phase II Funded Census Block	12/31/2015	1	
121259602001107	0336	210336	30.081400	-82.471571	14085 NW 89TH AVE	LAKE BUTLER	FL	32054	Phase II Funded Census Block	12/31/2015	1	
121259602001107	0336	210336	-82.471219	30.081548	14057 NW 89TH AVE	LAKE BUTLER	FL	32054	Phase II Funded Census Block	12/31/2015	1	
121259602001107	0336	210336	30.084447	-82.477801	8632 NW 142ND WAY	LAKE BUTLER	FL	32054	Phase II Funded Census Block	12/31/2015	1	
121259602001107	0336	210336	-82.473941	30.084200	8772 NW 142ND WAY	LAKE BUTLER	FL	32054	Phase II Funded Census Block	12/31/2015	1	
121259602001107	0336	210336	30.084300	-82.474961	8712 NW 142ND WAY	LAKE BUTLER	FL	32054	Phase II Funded Census Block	12/31/2015	1	
121259602001107	0336	210336	-82.473288	30.083714	14243 NW 89TH AVE	LAKE BUTLER	FL	32054	Phase II Funded Census Block	12/31/2015	1	

Please use this tab to report Geocoded Information for locations newly built to in the prior calendar year (FCC 14-190, Paragraph 125)

15-Digit Census Block Code	NECA assigned operating company code (OCN)	Study Area Code (SAC)	Latitude (to six decimal places)	Longitude (to six decimal places)	Street address	City	State	Zip Code	Phase II-funded block or extremely high-cost census block	Date of deployment	Number of Units	Explanation (if # of units exceeds 1; e.g., a multi-dwelling unit)
12125960201109	0336	210336	30.066338	-82.485717	8133 NW 128TH ST	LAKE BUTLER	FL	32054	Phase II Funded Census Block	12/31/2015	1	
12125960201109	0336	210336	30.063870	-82.488881	7819 NW 128TH ST	LAKE BUTLER	FL	32054	Phase II Funded Census Block	12/31/2015	1	
12125960201109	0336	210336	30.067312	-82.485711	7845 NW 128TH ST	LAKE BUTLER	FL	32054	Phase II Funded Census Block	12/31/2015	1	
12125960201110	0336	210336	30.077449	-82.485777	8001 NW 137TH ST	LAKE BUTLER	FL	32054	Phase II Funded Census Block	12/31/2015	1	
12125960201113	0336	210336	30.078900	-82.497591	13859 NW 74TH CT	LAKE BUTLER	FL	32054	Phase II Funded Census Block	12/31/2015	1	
12125960201113	0336	210336	30.078886	-82.494428	13928 NW 75TH LN	LAKE BUTLER	FL	32054	Phase II Funded Census Block	12/31/2015	1	
12125960201113	0336	210336	30.077780	-82.492221	7687 NW 137TH ST	LAKE BUTLER	FL	32054	Phase II Funded Census Block	12/31/2015	1	
12125960201120	0336	210336	30.073710	-82.496641	13527 NW 76TH AVE	LAKE BUTLER	FL	32054	Phase II Funded Census Block	12/31/2015	1	
12125960201122	0336	210336	30.077260	-82.494639	13756 NW 76TH AVE	LAKE BUTLER	FL	32054	Phase II Funded Census Block	12/31/2015	2	Geocoding
12125960201122	0336	210336	30.075043	-82.495700	7504 NW 74TH LOOP	LAKE BUTLER	FL	32054	Phase II Funded Census Block	12/31/2015	1	
12125960201122	0336	210336	30.077260	-82.494639	13756 NW 75TH CIR	LAKE BUTLER	FL	32054	Phase II Funded Census Block	12/31/2015	2	Geocoding
12125960201122	0336	210336	30.077230	-82.494645	13682 NW 76TH AVE	LAKE BUTLER	FL	32054	Phase II Funded Census Block	12/31/2015	1	
12125960201123	0336	210336	30.077920	-82.490061	7815 NW 137TH ST	LAKE BUTLER	FL	32054	Phase II Funded Census Block	12/31/2015	1	
12125960201126	0336	210336	30.079773	-82.446908	10450 W STATE ROAD 100	LAKE BUTLER	FL	32054	Phase II Funded Census Block	12/31/2015	1	
12125960201127	0336	210336	30.076815	-82.446868	10399 W SR 100	LAKE BUTLER	FL	32054	Phase II Funded Census Block	12/31/2015	1	
12125960201148	0336	210336	30.035080	-82.372221	14919 W STATE ROAD 100	LAKE BUTLER	FL	32054	Phase II Funded Census Block	12/31/2015	1	
12125960201175	0336	210336	30.031237	-82.329311	640 NE 9TH TER	LAKE BUTLER	FL	32054	Phase II Funded Census Block	12/31/2015	1	
12125960202000	0336	210336	30.022833	-82.322591	17870 E SR 100	LAKE BUTLER	FL	32054	Phase II Funded Census Block	12/31/2015	1	
12125960202000	0336	210336	30.022843	-82.322613	17868 E SR 100	LAKE BUTLER	FL	32054	Phase II Funded Census Block	12/31/2015	1	
12125960202000	0336	210336	30.022862	-82.322658	17864 E SR 100	LAKE BUTLER	FL	32054	Phase II Funded Census Block	12/31/2015	1	
12125960202003	0336	210336	30.009410	-82.335761	9270 SE 2ND RD	LAKE BUTLER	FL	32054	Phase II Funded Census Block	12/31/2015	1	
12125960202003	0336	210336	30.006608	-82.336162	9518 SE 2ND RD	LAKE BUTLER	FL	32054	Phase II Funded Census Block	12/31/2015	1	
12125960202013	0336	210336	29.984707	-82.339324	7555 SE 169TH LN	LAKE BUTLER	FL	32054	Phase II Funded Census Block	12/31/2015	1	
12125960202013	0336	210336	29.974548	-82.301278	6963 SE COUNTY ROAD 237	LAKE BUTLER	FL	32054	Phase II Funded Census Block	12/31/2015	1	
12125960202013	0336	210336	29.976693	-82.301453	7081 SE COUNTY ROAD 237	LAKE BUTLER	FL	32054	Phase II Funded Census Block	12/31/2015	1	
12125960202013	0336	210336	29.977691	-82.301391	7133 SE COUNTY ROAD 237	LAKE BUTLER	FL	32054	Phase II Funded Census Block	12/31/2015	1	
12125960202019	0336	210336	29.982401	-82.299375	19513 SE 74TH WAY	LAKE BUTLER	FL	32054	Phase II Funded Census Block	12/31/2015	1	
12125960202020	0336	210336	29.980110	-82.296221	7319 SE COUNTY ROAD 237	LAKE BUTLER	FL	32054	Phase II Funded Census Block	12/31/2015	1	
12125960202024	0336	210336	30.004161	-82.286515	20994 E STATE ROAD 100	LAKE BUTLER	FL	32054	Phase II Funded Census Block	12/31/2015	1	
12125960202024	0336	210336	30.004480	-82.287661	20944 E STATE ROAD 100	LAKE BUTLER	FL	32054	Phase II Funded Census Block	12/31/2015	1	
12125960202024	0336	210336	30.004527	-82.287150	20072 E STATE ROAD 100	LAKE BUTLER	FL	32054	Phase II Funded Census Block	12/31/2015	1	
12125960202024	0336	210336	30.005558	-82.289504	20010 E STATE ROAD 100	LAKE BUTLER	FL	32054	Phase II Funded Census Block	12/31/2015	1	
12125960202024	0336	210336	30.003160	-82.284321	20244 E STATE ROAD 100	LAKE BUTLER	FL	32054	Phase II Funded Census Block	12/31/2015	1	
12125960202024	0336	210336	30.003636	-82.285115	20150 E STATE ROAD 100	LAKE BUTLER	FL	32054	Phase II Funded Census Block	12/31/2015	1	
12125960202033	0336	210336	29.993798	-82.286961	19910 SE 82ND PATH	LAKE BUTLER	FL	32054	Phase II Funded Census Block	12/31/2015	1	
12125960202033	0336	210336	29.993852	-82.286965	19909 SE 82ND PATH	LAKE BUTLER	FL	32054	Phase II Funded Census Block	12/31/2015	1	
12125960202033	0336	210336	29.996582	-82.287740	20036 SE 84TH ST	LAKE BUTLER	FL	32054	Phase II Funded Census Block	12/31/2015	1	
12125960202033	0336	210336	30.000196	-82.282038	20379 SE 88TH TRL	LAKE BUTLER	FL	32054	Phase II Funded Census Block	12/31/2015	1	
12125960202033	0336	210336	30.000274	-82.282376	20358 SE 88TH TRL	LAKE BUTLER	FL	32054	Phase II Funded Census Block	12/31/2015	1	
12125960202033	0336	210336	29.976759	-82.287721	20038 SE 84TH ST	LAKE BUTLER	FL	32054	Phase II Funded Census Block	12/31/2015	2	Geocoding
12125960202033	0336	210336	29.993250	-82.288571	19992 SE 82ND PATH	LAKE BUTLER	FL	32054	Phase II Funded Census Block	12/31/2015	1	
12125960202033	0336	210336	29.996759	-82.287721	20038 SE 82ND PATH	LAKE BUTLER	FL	32054	Phase II Funded Census Block	12/31/2015	2	Geocoding
12125960202033	0336	210336	29.993840	-82.286125	20044 SE 82ND PATH	LAKE BUTLER	FL	32054	Phase II Funded Census Block	12/31/2015	1	
12125960202033	0336	210336	29.993755	-82.282159	20392 SE 82ND PATH	LAKE BUTLER	FL	32054	Phase II Funded Census Block	12/31/2015	1	
12125960202033	0336	210336	29.995710	-82.285231	20190 SE 84TH ST	LAKE BUTLER	FL	32054	Phase II Funded Census Block	12/31/2015	1	
12125960202033	0336	210336	29.998400	-82.283371	20297 SE 85TH ST	LAKE BUTLER	FL	32054	Phase II Funded Census Block	12/31/2015	1	
12125960202033	0336	210336	29.995110	-82.280811	20454 SE 88TH TRL	LAKE BUTLER	FL	32054	Phase II Funded Census Block	12/31/2015	1	
12125960202033	0336	210336	30.002102	-82.286089	20424 SE 88TH TRL	LAKE BUTLER	FL	32054	Phase II Funded Census Block	12/31/2015	1	
12125960202033	0336	210336	30.002607	-82.288738	20341 SE 88TH TRL	LAKE BUTLER	FL	32054	Phase II Funded Census Block	12/31/2015	1	
12125960202033	0336	210336	30.002485	-82.289655	20394 SE 88TH TRL	LAKE BUTLER	FL	32054	Phase II Funded Census Block	12/31/2015	1	
12125960202033	0336	210336	30.002607	-82.288247	20356 SE 88TH TRL	LAKE BUTLER	FL	32054	Phase II Funded Census Block	12/31/2015	1	
12125960202033	0336	210336	30.002607	-82.287527	20378 SE 88TH TRL	LAKE BUTLER	FL	32054	Phase II Funded Census Block	12/31/2015	1	
12125960202033	0336	210336	30.000650	-82.281137	8707 SE 204TH PL	LAKE BUTLER	FL	32054	Phase II Funded Census Block	12/31/2015	1	
12125960202033	0336	210336	29.998977	-82.283818	8167 SE 202ND CT	LAKE BUTLER	FL	32054	Phase II Funded Census Block	12/31/2015	1	
12125960202033	0336	210336	29.999828	-82.284140	8678 SE 202ND LN	LAKE BUTLER	FL	32054	Phase II Funded Census Block	12/31/2015	1	
12125960202033	0336	210336	30.000444	-82.284145	8638 SE 202ND LN	LAKE BUTLER	FL	32054	Phase II Funded Census Block	12/31/2015	1	
12125960202033	0336	210336	30.000280	-82.283651	8702 SE 202ND LN	LAKE BUTLER	FL	32054	Phase II Funded Census Block	12/31/2015	1	
12125960202033	0336	210336	29.956279	-82.314756	8384 SE COUNTY ROAD 237	LAKE BUTLER	FL	32054	Phase II Funded Census Block	12/31/2015	1	
12125960202033	0336	210336	29.957269	-82.314430	8342 SE COUNTY ROAD 237	LAKE BUTLER	FL	32054	Phase II Funded Census Block	12/31/2015	1	
12125960202033	0336	210336	29.957526	-82.314275	8322 SE COUNTY ROAD 237	LAKE BUTLER	FL	32054	Phase II Funded Census Block	12/31/2015	1	
12125960202033	0336	210336	30.000516	-82.280859	8704 SE 204TH PL	LAKE BUTLER	FL	32054	Phase II Funded Census Block	12/31/2015	1	
12125960202033	0336	210336	29.992190	-82.286171	8182 SE 201ST LOOP	LAKE BUTLER	FL	32054	Phase II Funded Census Block	12/31/2015	1	
12125960202039	0336	210336	29.998093	-82.288802	19921 SE 85TH ST	LAKE BUTLER	FL	32054	Phase II Funded Census Block	12/31/2015	1	
12125960202039	0336	210336	29.998112	-82.284962	19983 SE 85TH ST	LAKE BUTLER	FL	32054	Phase II Funded Census Block	12/31/2015	1	
12125960202039	0336	210336	29.998940	-82.289887	8580 SE COUNTY ROAD 237	LAKE BUTLER	FL	32054	Phase II Funded Census Block	12/31/2015	1	
12125960202039	0336	210336	29.999215	-82.289889	8610 SE COUNTY ROAD 237	LAKE BUTLER	FL	32054	Phase II Funded Census Block	12/31/2015	1	
12125960202039	0336	210336	29.999416	-82.289890	8632 SE COUNTY ROAD 237	LAKE BUTLER	FL	32054	Phase II Funded Census Block	12/31/2015	1	
12125960202040	0336	210336	29.985025	-82.291964	7653 SE COUNTY ROAD 237	LAKE BUTLER	FL	32054	Phase II Funded Census Block	12/31/2015	1	
12125960202040	0336	210336	29.991767	-82.290524	8079 SE COUNTY ROAD 237	LAKE BUTLER	FL	32054	Phase II Funded Census Block	12/31/2015	1	
12125960202047	0336	210336	29.999808	-82.277427	8685 SE 206TH PL	LAKE BUTLER	FL	32054	Phase II Funded Census Block	12/31/2015	1	
12125960202048	0336	210336	30.000420	-82.278231	20614 E STATE ROAD 100	LAKE BUTLER	FL	32054	Phase II Funded Census Block	12/31/2015	1	
12125960202061	0336	210336	29.951390	-82.346561	16547 SE 53RD ST	LAKE BUTLER	FL	32054	Phase II Funded Census Block	12/31/2015	1	
12125960202061	0336	210336	29.953810	-82.349408	16405 SE 54TH ST	LAKE BUTLER	FL	32054	Phase II Funded Census Block	12/31/2015	1	
12125960202061	0336	210336	29.954170	-82.348281	16467 SE 54TH ST	LAKE BUTLER	FL	32054	Phase II Funded Census Block	12/31/2015	1	
12125960202061	0336	210336	29.953789	-82.347583	16520 SE 54TH ST	LAKE BUTLER	FL	32054	Phase II Funded Census Block	12/31/2015	1	
12125960202061	0336	210336	29.953798	-82.348020	16519 SE 54TH ST	LAKE BUTLER	FL	32054	Phase II Funded Census Block	12/31/2015	1	
12125960202061	0336	210336	29.953812	-82.350003	16377 SE 54TH ST	LAKE BUTLER	FL	32054	Phase II Funded Census Block	12/31/2015	1	
12125960202061	0336	210336	29.969460	-82.352691	6425 SE 161ST LN	LAKE BUTLER	FL	32054	Phase II Funded Census Block	12/31/2015	1	
12125960202061	0336	210336	29.966778	-82.354140	6373 SE 159TH CT	LAKE BUTLER	FL	32054	Phase II Funded Census Block	12/31/2015	1	
12125960202061	0336	210336	29.968970	-82.354751	6488 SE 159TH PL	LAKE BUTLER	FL	32054	Phase II Funded Census Block	12/31/2015	1	
12125960202061	0336	210336	29.952281	-82.347753	16537 SE 53RD ST	LAKE BUTLER	FL					

Please use this tab to report Geocoded Information for locations newly built to in the prior calendar year (FCC 14-190, Paragraph 125)

15-Digit Census Block Code	NECA company operating company code (OCN)	Study Area Code (SAC)	Latitude (to six decimal places)	Longitude (to six decimal places)	Street address	City	State	Zip Code	Phase II-funded block or extremely high-cost census block	Date of deployment	Number of Units	Explanation (if # of units exceeds 1; e.g., a multi-dwelling unit)
12125960200264	0336	210336	29.953533	-82.348430	16428 SE 54TH ST	LAKE BUTLER	FL	32054	Phase II Funded Census Block	12/31/2015	1	
12125960200264	0336	210336	29.952250	-82.348771	16441 SE 53RD ST	LAKE BUTLER	FL	32054	Phase II Funded Census Block	12/31/2015	1	
12125960200265	0336	210336	29.951760	-82.346931	16536 SE 53RD ST	LAKE BUTLER	FL	32054	Phase II Funded Census Block	12/31/2015	1	
12125960200265	0336	210336	29.952018	-82.347600	16548 SE 53RD ST	LAKE BUTLER	FL	32054	Phase II Funded Census Block	12/31/2015	1	
12125960200265	0336	210336	29.951270	-82.347761	5255 SE 165TH LN	LAKE BUTLER	FL	32054	Phase II Funded Census Block	12/31/2015	1	
12125960200265	0336	210336	29.951810	-82.347811	5289 SE 165TH LN	LAKE BUTLER	FL	32054	Phase II Funded Census Block	12/31/2015	1	
12125960200266	0336	210336	29.973414	-82.356532	6722 S COUNTY ROAD 231	LAKE BUTLER	FL	32054	Phase II Funded Census Block	12/31/2015	1	
12125960200268	0336	210336	30.016950	-82.331031	724 SE 6TH AVE	LAKE BUTLER	FL	32054	Phase II Funded Census Block	12/31/2015	1	
12125960200268	0336	210336	30.017625	-82.330938	710 SE 6TH AVE	LAKE BUTLER	FL	32054	Phase II Funded Census Block	12/31/2015	1	
121259602003002	0336	210336	30.032920	-82.318449	10944 NE 181ST CT	LAKE BUTLER	FL	32054	Phase II Funded Census Block	12/31/2015	1	
121259602003002	0336	210336	30.033180	-82.319181	10932 NE 181ST PL	LAKE BUTLER	FL	32054	Phase II Funded Census Block	12/31/2015	1	
121259602003002	0336	210336	30.034234	-82.319145	10994 NE 181ST PL	LAKE BUTLER	FL	32054	Phase II Funded Census Block	12/31/2015	1	
121259602003002	0336	210336	30.030790	-82.318361	10743 NE STATE ROAD 121	LAKE BUTLER	FL	32054	Phase II Funded Census Block	12/31/2015	1	
121259602003002	0336	210336	30.032177	-82.316517	10881 NE STATE ROAD 121	LAKE BUTLER	FL	32054	Phase II Funded Census Block	12/31/2015	1	
121259602003002	0336	210336	30.032967	-82.316348	10897 NE STATE ROAD 121	LAKE BUTLER	FL	32054	Phase II Funded Census Block	12/31/2015	1	
121259602003002	0336	210336	30.032772	-82.315988	10931 NE STATE ROAD 121	LAKE BUTLER	FL	32054	Phase II Funded Census Block	12/31/2015	1	
121259602003007	0336	210336	30.032159	-82.316266	10898 NE STATE ROAD 121	LAKE BUTLER	FL	32054	Phase II Funded Census Block	12/31/2015	1	
121259602003007	0336	210336	30.035783	-82.308090	18738 NE 111TH TER	LAKE BUTLER	FL	32054	Phase II Funded Census Block	12/31/2015	1	
121259602003007	0336	210336	30.033899	-82.315032	10698 NE STATE ROAD 121	LAKE BUTLER	FL	32054	Phase II Funded Census Block	12/31/2015	1	
121259602003007	0336	210336	30.032603	-82.315740	10976 NE STATE ROAD 121	LAKE BUTLER	FL	32054	Phase II Funded Census Block	12/31/2015	1	
121259602003007	0336	210336	30.023953	-82.323434	11250 NE STATE ROAD 121	LAKE BUTLER	FL	32054	Phase II Funded Census Block	12/31/2015	1	
121259602003007	0336	210336	30.030448	-82.318050	10736 NE STATE ROAD 121	LAKE BUTLER	FL	32054	Phase II Funded Census Block	12/31/2015	1	
121259602003007	0336	210336	30.035736	-82.307396	18820 NE 111TH TER	LAKE BUTLER	FL	32054	Phase II Funded Census Block	12/31/2015	1	
121259602003007	0336	210336	30.035787	-82.311628	18575 NE 111TH TER	LAKE BUTLER	FL	32054	Phase II Funded Census Block	12/31/2015	1	
121259602003007	0336	210336	30.035481	-82.312127	18636 NE 111TH TER	LAKE BUTLER	FL	32054	Phase II Funded Census Block	12/31/2015	1	
121259602003007	0336	210336	30.035642	-82.309178	18752 NE 111TH TER	LAKE BUTLER	FL	32054	Phase II Funded Census Block	12/31/2015	1	
121259602003007	0336	210336	30.035969	-82.308193	18739 NE 111TH TER	LAKE BUTLER	FL	32054	Phase II Funded Census Block	12/31/2015	1	
121259602003007	0336	210336	30.036053	-82.306602	18815 NE 111TH TER	LAKE BUTLER	FL	32054	Phase II Funded Census Block	12/31/2015	1	
121259602003007	0336	210336	30.036260	-82.307061	18831 NE 111TH TER	LAKE BUTLER	FL	32054	Phase II Funded Census Block	12/31/2015	1	
121259602003007	0336	210336	30.035922	-82.303885	18954 NE 111TH TER	LAKE BUTLER	FL	32054	Phase II Funded Census Block	12/31/2015	1	
121259602003039	0336	210336	30.023376	-82.335761	305 E MAIN ST	LAKE BUTLER	FL	32054	Phase II Funded Census Block	12/31/2015	1	
121259602003039	0336	210336	30.023374	-82.335821	375 E MAIN ST	LAKE BUTLER	FL	32054	Phase II Funded Census Block	12/31/2015	1	
121259602003039	0336	210336	30.023387	-82.335460	495 E MAIN ST	LAKE BUTLER	FL	32054	Phase II Funded Census Block	12/31/2015	1	
121259602003083	0336	210336	30.019996	-82.329826	665 SE 4TH ST	LAKE BUTLER	FL	32054	Phase II Funded Census Block	12/31/2015	1	
121259602003083	0336	210336	30.020137	-82.329475	376 SE 7TH AVE	LAKE BUTLER	FL	32054	Phase II Funded Census Block	12/31/2015	1	
121259602003083	0336	210336	30.020570	-82.329920	660 SE 3RD ST	LAKE BUTLER	FL	32054	Phase II Funded Census Block	12/31/2015	1	
121259602003083	0336	210336	30.019990	-82.329973	655 SE 4TH ST	LAKE BUTLER	FL	32054	Phase II Funded Census Block	12/31/2015	1	
121259602004000	0336	210336	30.054092	-82.412336	12256 NW 124TH AVE	LAKE BUTLER	FL	32054	Phase II Funded Census Block	12/31/2015	1	
121259602004000	0336	210336	30.053430	-82.412261	12266 NW 124TH AVE	LAKE BUTLER	FL	32054	Phase II Funded Census Block	12/31/2015	1	
121259602004000	0336	210336	30.053720	-82.412781	12262 NW 124TH AVE	LAKE BUTLER	FL	32054	Phase II Funded Census Block	12/31/2015	1	
121259602004007	0336	210336	30.020833	-82.368061	15170 W SR 238	LAKE BUTLER	FL	32054	Phase II Funded Census Block	12/31/2015	1	
121259602004007	0336	210336	30.031625	-82.386446	14034 NW 107TH TRL	LAKE BUTLER	FL	32054	Phase II Funded Census Block	12/31/2015	1	
121259602004007	0336	210336	30.031604	-82.382711	14180 NW 107TH TRL	LAKE BUTLER	FL	32054	Phase II Funded Census Block	12/31/2015	1	
121259602004007	0336	210336	30.033050	-82.379856	14378 NW 107TH TRL	LAKE BUTLER	FL	32054	Phase II Funded Census Block	12/31/2015	1	
121259602004007	0336	210336	30.035575	-82.379824	11108 NW 140TH AVE	LAKE BUTLER	FL	32054	Phase II Funded Census Block	12/31/2015	1	
121259602004007	0336	210336	30.030320	-82.385621	14084 NW 107TH TRL	LAKE BUTLER	FL	32054	Phase II Funded Census Block	12/31/2015	1	
121259602004007	0336	210336	30.035586	-82.379858	14422 NW 107TH TRL	LAKE BUTLER	FL	32054	Phase II Funded Census Block	12/31/2015	1	
121259602004007	0336	210336	30.020957	-82.369339	15021 W STATE ROAD 238	LAKE BUTLER	FL	32054	Phase II Funded Census Block	12/31/2015	1	
121259602004007	0336	210336	30.020918	-82.373759	14837 W STATE ROAD 238	LAKE BUTLER	FL	32054	Phase II Funded Census Block	12/31/2015	1	
121259602004007	0336	210336	30.024126	-82.357834	10317 NW 158TH AVE	LAKE BUTLER	FL	32054	Phase II Funded Census Block	12/31/2015	1	
121259602004007	0336	210336	30.024259	-82.372234	10260 NW 146TH LN	LAKE BUTLER	FL	32054	Phase II Funded Census Block	12/31/2015	1	
121259602004057	0336	210336	30.017708	-82.412802	12591 W STATE ROAD 238	LAKE BUTLER	FL	32054	Phase II Funded Census Block	12/31/2015	1	
121259602004057	0336	210336	30.051522	-82.320712	12615 W STATE ROAD 238	LAKE BUTLER	FL	32054	Phase II Funded Census Block	12/31/2015	1	
121259602004065	0336	210336	29.984837	-82.400458	13385 SW 76TH ST	LAKE BUTLER	FL	32054	Phase II Funded Census Block	12/31/2015	1	
121259602004066	0336	210336	30.001690	-82.375431	14696 SW 85TH TRL	LAKE BUTLER	FL	32054	Phase II Funded Census Block	12/31/2015	1	
121259602004066	0336	210336	30.001753	-82.375868	14636 SW 85TH TRL	LAKE BUTLER	FL	32054	Phase II Funded Census Block	12/31/2015	1	
121259602004066	0336	210336	30.000232	-82.374142	14819 SW 85TH TRL	LAKE BUTLER	FL	32054	Phase II Funded Census Block	12/31/2015	1	
121259602004066	0336	210336	30.000877	-82.374142	14771 SW 85TH TRL	LAKE BUTLER	FL	32054	Phase II Funded Census Block	12/31/2015	1	
121259602004066	0336	210336	30.000984	-82.374142	14763 SW 85TH TRL	LAKE BUTLER	FL	32054	Phase II Funded Census Block	12/31/2015	1	
121259602004066	0336	210336	30.002010	-82.374261	14727 SW 85TH TRL	LAKE BUTLER	FL	32054	Phase II Funded Census Block	12/31/2015	1	
121259602004066	0336	210336	30.000850	-82.375301	14790 SW 85TH TRL	LAKE BUTLER	FL	32054	Phase II Funded Census Block	12/31/2015	1	
121259602004066	0336	210336	30.001720	-82.374641	14714 SW 85TH TRL	LAKE BUTLER	FL	32054	Phase II Funded Census Block	12/31/2015	1	
121259602004066	0336	210336	30.002046	-82.374501	14685 SW 85TH TRL	LAKE BUTLER	FL	32054	Phase II Funded Census Block	12/31/2015	1	
121259602004066	0336	210336	29.999590	-82.376071	14746 SW 84TH PL	LAKE BUTLER	FL	32054	Phase II Funded Census Block	12/31/2015	1	
121259602004066	0336	210336	30.001713	-82.378075	14538 SW 85TH TRL	LAKE BUTLER	FL	32054	Phase II Funded Census Block	12/31/2015	1	
121259602004066	0336	210336	30.001690	-82.371911	14994 SW 86TH WAY	LAKE BUTLER	FL	32054	Phase II Funded Census Block	12/31/2015	1	
121259602004066	0336	210336	30.001792	-82.371546	14995 SW 86TH WAY	LAKE BUTLER	FL	32054	Phase II Funded Census Block	12/31/2015	1	
121259602005001	0336	210336	30.017160	-82.351771	1110 SW 6TH ST	LAKE BUTLER	FL	32054	Phase II Funded Census Block	12/31/2015	1	
121259602005001	0336	210336	30.014191	-82.348404	798 SW 10TH TER	LAKE BUTLER	FL	32054	Phase II Funded Census Block	12/31/2015	1	
121259602005024	0336	210336	30.013790	-82.345551	640 SW 10TH TER	LAKE BUTLER	FL	32054	Phase II Funded Census Block	12/31/2015	1	
121259602005024	0336	210336	30.014090	-82.345531	650 SW 10TH TER	LAKE BUTLER	FL	32054	Phase II Funded Census Block	12/31/2015	1	
121259602005035	0336	210336	29.983204	-82.363663	7613 SW 155TH RD	LAKE BUTLER	FL	32054	Phase II Funded Census Block	12/31/2015	1	
121259602005046	0336	210336	29.976056	-82.363988	15517 SW 68TH WAY	LAKE BUTLER	FL	32054	Phase II Funded Census Block	12/31/2015	1	

Please use this tab to report Geocoded Information for locations newly built to in the prior calendar year (FCC 14-190, Paragraph 125)

15-Digit Census Block Code	NECA assigned operating company code (OCN)	Study Area Code (SAC)	Latitude (to six decimal places)	Longitude (to six decimal places)	Street address	City	State	Zip Code	Phase II-funded block or extremely high-cost census block	Date of deployment	Number of Units	Explanation (if # of units exceeds 1: e.g., a multi-dwelling unit)
12125960200547	0336	210336	29.978850	-82.367416	7009 SW 153RD PL	LAKE BUTLER	FL	32054	Phase II Funded Census Block	12/31/2015	1	
12125960200547	0336	210336	29.975294	-82.365832	15378 SW 68TH ST	LAKE BUTLER	FL	32054	Phase II Funded Census Block	12/31/2015	1	
12125960200547	0336	210336	29.976255	-82.364531	15390 SW 69TH DR	LAKE BUTLER	FL	32054	Phase II Funded Census Block	12/31/2015	1	
12125960200547	0336	210336	29.978033	-82.371010	7058 SW 150TH AVE	LAKE BUTLER	FL	32054	Phase II Funded Census Block	12/31/2015	1	
12125960200547	0336	210336	29.978550	-82.365021	7064 SW 150TH AVE	LAKE BUTLER	FL	32054	Phase II Funded Census Block	12/31/2015	1	
12125960200547	0336	210336	29.975668	-82.364568	6913 SW 154TH LN	LAKE BUTLER	FL	32054	Phase II Funded Census Block	12/31/2015	1	
12125960200547	0336	210336	29.975734	-82.364568	6901 SW 154TH LN	LAKE BUTLER	FL	32054	Phase II Funded Census Block	12/31/2015	1	
12125960200547	0336	210336	29.972654	-82.364505	6759 SW 154TH LN	LAKE BUTLER	FL	32054	Phase II Funded Census Block	12/31/2015	1	
12125960200548	0336	210336	29.967744	-82.357120	6365 S COUNTY ROAD 231	LAKE BUTLER	FL	32054	Phase II Funded Census Block	12/31/2015	1	
12125960200548	0336	210336	29.968384	-82.356986	6479 S CR 231	LAKE BUTLER	FL	32054	Phase II Funded Census Block	12/31/2015	1	
12125960200548	0336	210336	29.967070	-82.358781	6616 SW 157TH CT	LAKE BUTLER	FL	32054	Phase II Funded Census Block	12/31/2015	1	
12125960200548	0336	210336	29.965052	-82.357096	6311 S COUNTY ROAD 231	LAKE BUTLER	FL	32054	Phase II Funded Census Block	12/31/2015	1	
121259603001000	0336	210336	30.054163	-82.412358	12263 NW 124TH AVE	LAKE BUTLER	FL	32054	Phase II Funded Census Block	12/31/2015	1	
121259603001000	0336	210336	30.048328	-82.420796	11817 NW 124TH AVE	LAKE BUTLER	FL	32054	Phase II Funded Census Block	12/31/2015	1	
121259603001035	0336	210336	30.006636	-82.301821	8751 NW 71ST CT	LAKE BUTLER	FL	32054	Phase II Funded Census Block	12/31/2015	1	
121259603001035	0336	210336	30.003431	-82.502578	8961 NW 71ST CT	LAKE BUTLER	FL	32054	Phase II Funded Census Block	12/31/2015	1	
121259603001035	0336	210336	30.002866	-82.502041	7119 W STATE ROAD 238	LAKE BUTLER	FL	32054	Phase II Funded Census Block	12/31/2015	1	
121259603001038	0336	210336	30.020932	-82.467268	9867 NW COUNTY ROAD 239	LAKE BUTLER	FL	32054	Phase II Funded Census Block	12/31/2015	1	
121259603001038	0336	210336	30.020275	-82.467288	9793 NW COUNTY ROAD 239	LAKE BUTLER	FL	32054	Phase II Funded Census Block	12/31/2015	1	
121259603001040	0336	210336	30.022762	-82.467064	10020 NW COUNTY ROAD 239	LAKE BUTLER	FL	32054	Phase II Funded Census Block	12/31/2015	1	
121259603001040	0336	210336	30.010711	-82.467481	9116 NW COUNTY ROAD 239	LAKE BUTLER	FL	32054	Phase II Funded Census Block	12/31/2015	1	
121259603001040	0336	210336	29.967315	-82.471016	9070 NW COUNTY ROAD 239	LAKE BUTLER	FL	32054	Phase II Funded Census Block	12/31/2015	1	
121259603001040	0336	210336	29.967320	-82.470799	9092 NW COUNTY ROAD 239	LAKE BUTLER	FL	32054	Phase II Funded Census Block	12/31/2015	1	
121259603001040	0336	210336	30.018940	-82.465001	9369 NW 97TH TER	LAKE BUTLER	FL	32054	Phase II Funded Census Block	12/31/2015	1	
121259603001040	0336	210336	30.019044	-82.465614	9367 NW 97TH TER	LAKE BUTLER	FL	32054	Phase II Funded Census Block	12/31/2015	1	
121259603001040	0336	210336	30.020110	-82.466411	9285 NW 98TH TRL	LAKE BUTLER	FL	32054	Phase II Funded Census Block	12/31/2015	1	
121259603001040	0336	210336	30.020603	-82.466286	9342 NW 99TH TRL	LAKE BUTLER	FL	32054	Phase II Funded Census Block	12/31/2015	1	
121259603001040	0336	210336	30.020124	-82.466635	9290 NW 98TH TRL	LAKE BUTLER	FL	32054	Phase II Funded Census Block	12/31/2015	1	
121259603001040	0336	210336	30.008134	-82.466720	9321 W STATE ROAD 238	LAKE BUTLER	FL	32054	Phase II Funded Census Block	12/31/2015	1	
121259603001041	0336	210336	29.982361	-82.462421	8975 SW 72ND ST	LAKE BUTLER	FL	32054	Phase II Funded Census Block	12/31/2015	1	
121259603001041	0336	210336	29.983691	-82.460169	7406 SW 96TH RUN	LAKE BUTLER	FL	32054	Phase II Funded Census Block	12/31/2015	1	
121259603001041	0336	210336	30.008203	-82.458969	8995 SW 97TH RD	LAKE BUTLER	FL	32054	Phase II Funded Census Block	12/31/2015	1	
121259603001041	0336	210336	29.983350	-82.459511	8761 SW 72ND ST	LAKE BUTLER	FL	32054	Phase II Funded Census Block	12/31/2015	1	
121259603001041	0336	210336	29.982507	-82.462099	9623 SW 72ND ST	LAKE BUTLER	FL	32054	Phase II Funded Census Block	12/31/2015	1	
121259603001041	0336	210336	29.982560	-82.461183	9683 SW 72ND ST	LAKE BUTLER	FL	32054	Phase II Funded Census Block	12/31/2015	1	
121259603001041	0336	210336	29.982707	-82.458437	9807 SW 72ND ST	LAKE BUTLER	FL	32054	Phase II Funded Census Block	12/31/2015	1	
121259603001041	0336	210336	29.982759	-82.457296	9867 SW 72ND ST	LAKE BUTLER	FL	32054	Phase II Funded Census Block	12/31/2015	1	
121259603001041	0336	210336	29.992547	-82.435562	7851 SW COUNTY ROAD 796	LAKE BUTLER	FL	32054	Phase II Funded Census Block	12/31/2015	1	
121259603001041	0336	210336	29.992638	-82.435425	7855 SW COUNTY ROAD 796	LAKE BUTLER	FL	32054	Phase II Funded Census Block	12/31/2015	1	
121259603001041	0336	210336	30.002399	-82.466352	9365 SW 86TH DR	LAKE BUTLER	FL	32054	Phase II Funded Census Block	12/31/2015	1	
121259603001041	0336	210336	29.985257	-82.454195	7491 SW 101ST CT	LAKE BUTLER	FL	32054	Phase II Funded Census Block	12/31/2015	1	
121259603001041	0336	210336	30.011129	-82.438902	9259 SW 109TH RUN	LAKE BUTLER	FL	32054	Phase II Funded Census Block	12/31/2015	1	
121259603001041	0336	210336	30.011168	-82.438721	9281 SW 109TH RUN	LAKE BUTLER	FL	32054	Phase II Funded Census Block	12/31/2015	1	
121259603001041	0336	210336	29.996701	-82.434979	8905 SW 113TH AVE	LAKE BUTLER	FL	32054	Phase II Funded Census Block	12/31/2015	1	
121259603001041	0336	210336	30.005980	-82.437631	8949 SW 113TH AVE	LAKE BUTLER	FL	32054	Phase II Funded Census Block	12/31/2015	1	
121259603001041	0336	210336	29.999224	-82.435632	9051 SW 113TH AVE	LAKE BUTLER	FL	32054	Phase II Funded Census Block	12/31/2015	1	
121259603001041	0336	210336	30.001888	-82.439153	9217 SW 113TH AVE	LAKE BUTLER	FL	32054	Phase II Funded Census Block	12/31/2015	1	
121259603001041	0336	210336	30.010720	-82.437941	9255 SW 113TH AVE	LAKE BUTLER	FL	32054	Phase II Funded Census Block	12/31/2015	1	
121259603001041	0336	210336	30.035761	-82.325884	10988 W STATE ROAD 238	LAKE BUTLER	FL	32054	Phase II Funded Census Block	12/31/2015	1	
121259603001041	0336	210336	30.011072	-82.441090	10776 W STATE ROAD 238	LAKE BUTLER	FL	32054	Phase II Funded Census Block	12/31/2015	1	
121259603001043	0336	210336	29.993634	-82.428203	8107 SW COUNTY ROAD 796	LAKE BUTLER	FL	32054	Phase II Funded Census Block	12/31/2015	1	
121259603001043	0336	210336	29.993639	-82.427934	8109 SW COUNTY ROAD 796	LAKE BUTLER	FL	32054	Phase II Funded Census Block	12/31/2015	1	
121259603001043	0336	210336	29.995193	-82.434193	8812 SW 113TH AVE	LAKE BUTLER	FL	32054	Phase II Funded Census Block	12/31/2015	1	
121259603001043	0336	210336	29.995383	-82.424767	8239 SW COUNTY ROAD 796A	LAKE BUTLER	FL	32054	Phase II Funded Census Block	12/31/2015	1	
121259603001043	0336	210336	29.993705	-82.430357	8083 SW COUNTY ROAD 796	LAKE BUTLER	FL	32054	Phase II Funded Census Block	12/31/2015	1	
121259603001043	0336	210336	29.993724	-82.429203	8097 SW COUNTY ROAD 796	LAKE BUTLER	FL	32054	Phase II Funded Census Block	12/31/2015	1	
121259603001043	0336	210336	29.993737	-82.428453	8103 SW COUNTY ROAD 796	LAKE BUTLER	FL	32054	Phase II Funded Census Block	12/31/2015	1	
121259603001043	0336	210336	29.993758	-82.427233	8117 SW COUNTY ROAD 796	LAKE BUTLER	FL	32054	Phase II Funded Census Block	12/31/2015	1	
121259603001043	0336	210336	29.993769	-82.426643	8121 SW COUNTY ROAD 796	LAKE BUTLER	FL	32054	Phase II Funded Census Block	12/31/2015	1	
121259603001043	0336	210336	29.997785	-82.426216	11690 SW 83RD DR	LAKE BUTLER	FL	32054	Phase II Funded Census Block	12/31/2015	1	
121259603001043	0336	210336	29.997459	-82.426237	11689 SW 83RD DR	LAKE BUTLER	FL	32054	Phase II Funded Census Block	12/31/2015	1	
121259603001043	0336	210336	29.997189	-82.426031	11714 SW 83RD DR	LAKE BUTLER	FL	32054	Phase II Funded Census Block	12/31/2015	1	
121259603001043	0336	210336	29.997194	-82.425993	11758 SW 83RD DR	LAKE BUTLER	FL	32054	Phase II Funded Census Block	12/31/2015	1	
121259603001043	0336	210336	29.997468	-82.425745	11753 SW 83RD DR	LAKE BUTLER	FL	32054	Phase II Funded Census Block	12/31/2015	1	
121259603001043	0336	210336	29.997200	-82.425151	11802 SW 83RD DR	LAKE BUTLER	FL	32054	Phase II Funded Census Block	12/31/2015	1	
121259603001043	0336	210336	29.997474	-82.425345	11805 SW 83RD DR	LAKE BUTLER	FL	32054	Phase II Funded Census Block	12/31/2015	1	
121259603001043	0336	210336	29.994153	-82.424761	8139 SW COUNTY ROAD 796A	LAKE BUTLER	FL	32054	Phase II Funded Census Block	12/31/2015	1	
121259603001043	0336	210336	29.994085	-82.433121	8116 SW 113TH AVE	LAKE BUTLER	FL	32054	Phase II Funded Census Block	12/31/2015	1	
121259603001043	0336	210336	29.995307	-82.433904	8154 SW 113TH AVE	LAKE BUTLER	FL	32054	Phase II Funded Census Block	12/31/2015	1	
121259603001043	0336	210336	30.000547	-82.435272	8312 SW 113TH AVE	LAKE BUTLER	FL	32054	Phase II Funded Census Block	12/31/2015	1	
121259603001043	0336	210336	29.995250	-82.428981	8236 SW 115TH RUN	LAKE BUTLER	FL	32054	Phase II Funded Census Block	12/31/2015	1	
121259603001043	0336	210336	29.996484	-82.430189	8280 SW 115TH RUN	LAKE BUTLER	FL	32054	Phase II Funded Census Block	12/31/2015	1	
121259603001043	0336	210336	29.996633	-82.430173	8294 SW 115TH RUN	LAKE BUTLER	FL	32054	Phase II Funded Census Block	12/31/2015	1	
121259603001043	0336	210336	29.996152	-82.430542	8247 SW 115TH RUN	LAKE BUTLER	FL	32054	Phase II Funded Census Block	12/31/2015	1	
121259603001043	0336	210336	30.011334	-82.437403	11200 W STATE ROAD 238	LAKE BUTLER	FL	32054	Phase II Funded Census Block	12/31/2015	1	
121259603001043	0336	210336	30.011245	-82.428632	11268 W STATE ROAD 238	LAKE BUTLER	FL	32054	Phase II Funded Census Block	12/31/2015	1	
121259603001043	0336	210336	30.001859	-82.435736	9082 SW 113TH AVE	LAKE BUTLER	FL	32054	Phase II Funded Census Block	12/31/2015	1	
121259603001043	0336	210336	29.997708	-82.424778	8421 SW COUNTY ROAD 796A	LAKE BUTLER	FL	32054	Phase II Funded Census Block	12/31/2015	1	
121259603001043	0336	210336	29.998708	-82.424784	8477 SW COUNTY ROAD 796A	LAKE BUTLER	FL	32054	Phase II Funded Census Block	12/31/2015	1	
121259603001043	0336	210336	30.002130	-82.424810	8659 SW COUNTY ROAD 796A	LAKE BUTLER	FL	32054	Phase II Funded Census Block	12/31/2015	1	
121259603001043	0336	210336	29.994940	-82.424765	8203 SW COUNTY ROAD 796A	LAKE BUTLER	FL	32054	Phase II Funded Census Block	12/31/2015	1	

Please use this tab to report Geocoded Information for locations newly built to in the prior calendar year (FCC 14-190, Paragraph 125)

15-Digit Census Block Code	NECA assigned operating company code (OCN)	Study Area Code (SAC)	Latitude (to six decimal places)	Longitude (to six decimal places)	Street address	City	State	Zip Code	Phase II-funded block or extremely high-cost census block	Date of deployment	Number of Units	Explanation (if # of units exceeds 1: e.g., a multi-dwelling unit)
121259603001044	0336	210336	29.983810	-82.492441	7791 SW 77TH ST	LAKE BUTLER	FL	32054	Phase II Funded Census Block	12/31/2015	1	
121259603001044	0336	210336	29.995931	-82.490344	7741 SW 79TH PATH	LAKE BUTLER	FL	32054	Phase II Funded Census Block	12/31/2015	1	
121259603001044	0336	210336	29.997356	-82.508592	6752 SW 82ND TRL	LAKE BUTLER	FL	32054	Phase II Funded Census Block	12/31/2015	1	
121259603001044	0336	210336	29.997630	-82.508607	6805 SW 82ND TRL	LAKE BUTLER	FL	32054	Phase II Funded Census Block	12/31/2015	1	
121259603001044	0336	210336	29.997632	-82.509243	6751 SW 82ND TRL	LAKE BUTLER	FL	32054	Phase II Funded Census Block	12/31/2015	1	
121259603001044	0336	210336	29.998050	-82.507991	6835 SW 82ND TRL	LAKE BUTLER	FL	32054	Phase II Funded Census Block	12/31/2015	1	
121259603001052	0336	210336	29.975515	-82.533963	5175 SW 47TH LOOP	LAKE BUTLER	FL	32054	Phase II Funded Census Block	12/31/2015	1	
121259603001052	0336	210336	29.971875	-82.533702	5133 SW 47TH LOOP	LAKE BUTLER	FL	32054	Phase II Funded Census Block	12/31/2015	1	
121259603001052	0336	210336	29.973190	-82.532811	5145 SW 47TH LOOP	LAKE BUTLER	FL	32054	Phase II Funded Census Block	12/31/2015	1	
121259603001054	0336	210336	29.969028	-82.533768	5086 SW 47TH LOOP	LAKE BUTLER	FL	32054	Phase II Funded Census Block	12/31/2015	1	
121259603001054	0336	210336	29.970490	-82.535301	5099 SW 63RD UN	LAKE BUTLER	FL	32054	Phase II Funded Census Block	12/31/2015	1	
121259603001054	0336	210336	29.971446	-82.534000	5128 SW 47TH LOOP	LAKE BUTLER	FL	32054	Phase II Funded Census Block	12/31/2015	1	
121259603001054	0336	210336	29.973191	-82.533732	5146 SW 47TH LOOP	LAKE BUTLER	FL	32054	Phase II Funded Census Block	12/31/2015	1	
121259603001054	0336	210336	29.970714	-82.533968	5093 SW 47TH LOOP	LAKE BUTLER	FL	32054	Phase II Funded Census Block	12/31/2015	1	
121259603001066	0336	210336	29.970309	-82.536495	5161 SW 63RD UN	LAKE BUTLER	FL	32054	Phase II Funded Census Block	12/31/2015	1	
121259603001066	0336	210336	29.965399	-82.536656	5978 SW 51ST PL	LAKE BUTLER	FL	32054	Phase II Funded Census Block	12/31/2015	1	
121259603001066	0336	210336	29.966510	-82.537461	6076 SW 51ST PL	LAKE BUTLER	FL	32054	Phase II Funded Census Block	12/31/2015	1	
121259603001066	0336	210336	29.965863	-82.537024	5975 SW 51ST PL	LAKE BUTLER	FL	32054	Phase II Funded Census Block	12/31/2015	1	
121259603001069	0336	210336	29.967130	-82.530823	6148 SW 55TH CT	LAKE BUTLER	FL	32054	Phase II Funded Census Block	12/31/2015	1	
121259603001069	0336	210336	29.966771	-82.531371	5465 SW 61ST ST	LAKE BUTLER	FL	32054	Phase II Funded Census Block	12/31/2015	1	
121259603001069	0336	210336	29.967180	-82.531351	5473 SW 61ST ST	LAKE BUTLER	FL	32054	Phase II Funded Census Block	12/31/2015	1	
121259603001069	0336	210336	29.968109	-82.528988	5631 SW 61ST ST	LAKE BUTLER	FL	32054	Phase II Funded Census Block	12/31/2015	1	
121259603001069	0336	210336	29.968309	-82.528663	5619 SW 61ST ST	LAKE BUTLER	FL	32054	Phase II Funded Census Block	12/31/2015	1	
121259603001069	0336	210336	29.970090	-82.531671	5445 SW 64TH ST	LAKE BUTLER	FL	32054	Phase II Funded Census Block	12/31/2015	1	
121259603001077	0336	210336	29.961508	-82.507914	5331 SW CR 241	LAKE BUTLER	FL	32054	Phase II Funded Census Block	12/31/2015	1	
121259603001077	0336	210336	29.973420	-82.508921	6605 SW COUNTY ROAD 241	LAKE BUTLER	FL	32054	Phase II Funded Census Block	12/31/2015	1	
121259603001077	0336	210336	29.962410	-82.508461	5849 SW COUNTY ROAD 241	LAKE BUTLER	FL	32054	Phase II Funded Census Block	12/31/2015	1	
121259603001077	0336	210336	29.963963	-82.507899	5913 SW COUNTY ROAD 241	LAKE BUTLER	FL	32054	Phase II Funded Census Block	12/31/2015	1	
121259603001077	0336	210336	29.962973	-82.508151	5799 SW COUNTY ROAD 241	LAKE BUTLER	FL	32054	Phase II Funded Census Block	12/31/2015	1	
121259603001085	0336	210336	29.970482	-82.459943	9761 SW 64TH TER	LAKE BUTLER	FL	32054	Phase II Funded Census Block	12/31/2015	1	
121259603001085	0336	210336	29.970525	-82.460185	6550 SW 96TH LN	LAKE BUTLER	FL	32054	Phase II Funded Census Block	12/31/2015	1	
121259603001085	0336	210336	29.971610	-82.457631	6546 SW 96TH LN	LAKE BUTLER	FL	32054	Phase II Funded Census Block	12/31/2015	1	
121259603001085	0336	210336	29.971619	-82.459024	6548 SW 96TH LN	LAKE BUTLER	FL	32054	Phase II Funded Census Block	12/31/2015	1	
121259603001085	0336	210336	29.968669	-82.461135	6439 SW 96TH LN	LAKE BUTLER	FL	32054	Phase II Funded Census Block	12/31/2015	1	
121259603001085	0336	210336	29.967899	-82.461084	9709 SW COUNTY ROAD 239A	LAKE BUTLER	FL	32054	Phase II Funded Census Block	12/31/2015	1	
121259603001085	0336	210336	29.968257	-82.457482	9945 SW COUNTY ROAD 239A	LAKE BUTLER	FL	32054	Phase II Funded Census Block	12/31/2015	1	
121259603001085	0336	210336	29.968075	-82.459430	9817 SW COUNTY ROAD 239A	LAKE BUTLER	FL	32054	Phase II Funded Census Block	12/31/2015	1	
121259603001097	0336	210336	29.957201	-82.512261	5563 SW 66TH PL	LAKE BUTLER	FL	32054	Phase II Funded Census Block	12/31/2015	1	
121259603001097	0336	210336	29.957240	-82.511948	5562 SW 66TH PL	LAKE BUTLER	FL	32054	Phase II Funded Census Block	12/31/2015	1	
121259603001098	0336	210336	29.956600	-82.517031	6395 SW 53RD ST	LAKE BUTLER	FL	32054	Phase II Funded Census Block	12/31/2015	1	
121259603001098	0336	210336	29.957600	-82.516581	5505 SW COUNTY ROAD 791	LAKE BUTLER	FL	32054	Phase II Funded Census Block	12/31/2015	1	
121259603001105	0336	210336	29.950337	-82.527891	5698 W COUNTY ROAD 18	LAKE BUTLER	FL	32054	Phase II Funded Census Block	12/31/2015	1	
121259603001105	0336	210336	29.950330	-82.518688	4989 SW 62ND CT	LAKE BUTLER	FL	32054	Phase II Funded Census Block	12/31/2015	1	
121259603001105	0336	210336	29.948310	-82.507611	4877 SW COUNTY ROAD 241	LAKE BUTLER	FL	32054	Phase II Funded Census Block	12/31/2015	1	
121259603001105	0336	210336	29.948918	-82.507283	4861 SW COUNTY ROAD 241	LAKE BUTLER	FL	32054	Phase II Funded Census Block	12/31/2015	1	
121259603001105	0336	210336	29.949492	-82.507318	4901 SW COUNTY ROAD 241	LAKE BUTLER	FL	32054	Phase II Funded Census Block	12/31/2015	1	
121259603001110	0336	210336	29.946680	-82.457019	4771 SW 99TH LN	LAKE BUTLER	FL	32054	Phase II Funded Census Block	12/31/2015	1	
121259603001110	0336	210336	29.945829	-82.463444	8153 SW 90TH PATH	LAKE BUTLER	FL	32054	Phase II Funded Census Block	12/31/2015	1	
121259603001110	0336	210336	29.959598	-82.465661	5718 SW COUNTY ROAD 239	LAKE BUTLER	FL	32054	Phase II Funded Census Block	12/31/2015	1	
121259603001110	0336	210336	29.965940	-82.463441	9413 SW 60TH DR	LAKE BUTLER	FL	32054	Phase II Funded Census Block	12/31/2015	1	
121259603001110	0336	210336	29.950066	-82.462752	9232 SW 50TH PATH	LAKE BUTLER	FL	32054	Phase II Funded Census Block	12/31/2015	1	
121259603001110	0336	210336	29.950122	-82.463833	8864 SW 50TH PATH	LAKE BUTLER	FL	32054	Phase II Funded Census Block	12/31/2015	1	
121259603001110	0336	210336	29.949845	-82.463782	8863 SW 50TH PATH	LAKE BUTLER	FL	32054	Phase II Funded Census Block	12/31/2015	1	
121259603001110	0336	210336	29.949450	-82.463661	8514 SW 50TH PATH	LAKE BUTLER	FL	32054	Phase II Funded Census Block	12/31/2015	1	
121259603001110	0336	210336	29.950055	-82.462549	7426 SW 50TH PATH	LAKE BUTLER	FL	32054	Phase II Funded Census Block	12/31/2015	1	
121259603001110	0336	210336	29.949832	-82.463511	7455 SW 50TH PATH	LAKE BUTLER	FL	32054	Phase II Funded Census Block	12/31/2015	1	
121259603001110	0336	210336	29.949440	-82.461601	6972 SW 50TH PATH	LAKE BUTLER	FL	32054	Phase II Funded Census Block	12/31/2015	1	
121259603001110	0336	210336	29.950134	-82.464070	6971 SW 50TH PATH	LAKE BUTLER	FL	32054	Phase II Funded Census Block	12/31/2015	1	
121259603001110	0336	210336	29.950290	-82.462851	7883 SW 50TH PATH	LAKE BUTLER	FL	32054	Phase II Funded Census Block	12/31/2015	1	
121259603001110	0336	210336	29.949590	-82.463231	8130 SW 50TH PATH	LAKE BUTLER	FL	32054	Phase II Funded Census Block	12/31/2015	1	
121259603001110	0336	210336	29.949852	-82.463917	8167 SW 50TH PATH	LAKE BUTLER	FL	32054	Phase II Funded Census Block	12/31/2015	2	Geocoding
121259603001110	0336	210336	29.949852	-82.463917	9167 SW 50TH PATH	LAKE BUTLER	FL	32054	Phase II Funded Census Block	12/31/2015	2	Geocoding
121259603001110	0336	210336	29.952000	-82.460991	9596 SW 51ST DR	LAKE BUTLER	FL	32054	Phase II Funded Census Block	12/31/2015	1	
121259603001110	0336	210336	29.953080	-82.461091	9690 SW 52ND WAY	LAKE BUTLER	FL	32054	Phase II Funded Census Block	12/31/2015	1	
121259603001110	0336	210336	29.955524	-82.462034	6096 SW 96TH LN	LAKE BUTLER	FL	32054	Phase II Funded Census Block	12/31/2015	1	
121259603001110	0336	210336	29.966400	-82.463041	6196 SW 95TH CT	LAKE BUTLER	FL	32054	Phase II Funded Census Block	12/31/2015	1	
121259603001110	0336	210336	29.967510	-82.464014	9466 SW COUNTY ROAD 239A	LAKE BUTLER	FL	32054	Phase II Funded Census Block	12/31/2015	1	
121259603001110	0336	210336	29.967543	-82.462874	9518 SW COUNTY ROAD 239A	LAKE BUTLER	FL	32054	Phase II Funded Census Block	12/31/2015	1	
121259603001110	0336	210336	29.948330	-82.458301	4926 SW 99TH LN	LAKE BUTLER	FL	32054	Phase II Funded Census Block	12/31/2015	1	
121259603001110	0336	210336	29.950172	-82.464849	7794 SW 50TH PATH	LAKE BUTLER	FL	32054	Phase II Funded Census Block	12/31/2015	1	
121259603001113	0336	210336	29.945350	-82.466161	9406 W COUNTY ROAD 18	LAKE BUTLER	FL	32054	Phase II Funded Census Block	12/31/2015	1	
121259603001113	0336	210336	29.945592	-82.464533	9594 W COUNTY ROAD 18	LAKE BUTLER	FL	32054	Phase II Funded Census Block	12/31/2015	1	
121259603001114	0336	210336	29.946326	-82.487722	4688 SW 80TH LN	LAKE BUTLER	FL	32054	Phase II Funded Census Block	12/31/2015	1	
121259603001114	0336	210336										

Please use this tab to report Geocoded Information for locations newly built to in the prior calendar year (FCC 14-190, Paragraph 125)

15-Digit Census Block Code	NECA assigned operating company code (OCN)	Study Area Code (SAC)	Latitude (to six decimal places)	Longitude (to six decimal places)	Street address	City	State	Zip Code	Phase II-funded block or extremely high-cost census block	Date of deployment	Number of Units	Explanation (if # of units exceeds 1; e.g., a multi-dwelling unit)
12125960300114	0336	210336	29.938600	-82.471161	4587 SW 91ST CT	LAKE BUTLER	FL	32054	Phase II Funded Census Block	12/31/2015	1	
12125960300114	0336	210336	29.946800	-82.492051	4825 SW 78TH PL	LAKE BUTLER	FL	32054	Phase II Funded Census Block	12/31/2015	1	
12125960300114	0336	210336	29.936273	-82.460025	9712 SW 40TH TRL	LAKE BUTLER	FL	32054	Phase II Funded Census Block	12/31/2015	1	
12125960300114	0336	210336	29.944729	-82.461134	4680 SW 96TH CT	LAKE BUTLER	FL	32054	Phase II Funded Census Block	12/31/2015	1	
12125960300114	0336	210336	29.941520	-82.458334	9804 SW 45TH DR	LAKE BUTLER	FL	32054	Phase II Funded Census Block	12/31/2015	1	
12125960300114	0336	210336	29.945100	-82.461861	4685 SW 96TH CT	LAKE BUTLER	FL	32054	Phase II Funded Census Block	12/31/2015	1	
12125960300114	0336	210336	29.944490	-82.457144	4677 SW 99TH AVE	LAKE BUTLER	FL	32054	Phase II Funded Census Block	12/31/2015	1	
12125960300114	0336	210336	29.946402	-82.460021	4205 SW 99TH AVE	LAKE BUTLER	FL	32054	Phase II Funded Census Block	12/31/2015	1	
12125960300114	0336	210336	29.940562	-82.458153	4383 SW 99TH AVE	LAKE BUTLER	FL	32054	Phase II Funded Census Block	12/31/2015	1	
12125960300114	0336	210336	29.946010	-82.486661	8194 W COUNTY ROAD 18	LAKE BUTLER	FL	32054	Phase II Funded Census Block	12/31/2015	1	
12125960300114	0336	210336	29.945322	-82.484181	8488 W COUNTY ROAD 18	LAKE BUTLER	FL	32054	Phase II Funded Census Block	12/31/2015	1	
12125960300114	0336	210336	29.945841	-82.485634	8420 W COUNTY ROAD 18	LAKE BUTLER	FL	32054	Phase II Funded Census Block	12/31/2015	1	
12125960300114	0336	210336	29.945194	-82.481443	8534 W COUNTY ROAD 18	LAKE BUTLER	FL	32054	Phase II Funded Census Block	12/31/2015	1	
12125960300114	0336	210336	29.943095	-82.457527	4545 SW 99TH CIR	LAKE BUTLER	FL	32054	Phase II Funded Census Block	12/31/2015	1	
121259603001121	0336	210336	29.958276	-82.486656	5587 SW 81ST AVE	LAKE BUTLER	FL	32054	Phase II Funded Census Block	12/31/2015	1	
121259603001121	0336	210336	29.959492	-82.486728	5639 SW 81ST AVE	LAKE BUTLER	FL	32054	Phase II Funded Census Block	12/31/2015	1	
121259603001121	0336	210336	29.960965	-82.488654	5771 SW 81ST AVE	LAKE BUTLER	FL	32054	Phase II Funded Census Block	12/31/2015	1	
121259603001121	0336	210336	29.961259	-82.486881	5797 SW 81ST AVE	LAKE BUTLER	FL	32054	Phase II Funded Census Block	12/31/2015	1	
121259603001124	0336	210336	29.949876	-82.497989	5102 SW 76TH PL	LAKE BUTLER	FL	32054	Phase II Funded Census Block	12/31/2015	1	
121259603001124	0336	210336	29.950260	-82.501281	7289 W COUNTY ROAD 18	LAKE BUTLER	FL	32054	Phase II Funded Census Block	12/31/2015	1	
121259603001124	0336	210336	29.949200	-82.494911	7679 W COUNTY ROAD 18	LAKE BUTLER	FL	32054	Phase II Funded Census Block	12/31/2015	1	
121259603001126	0336	210336	29.950080	-82.500471	7339 W COUNTY ROAD 18	LAKE BUTLER	FL	32054	Phase II Funded Census Block	12/31/2015	1	
121259603001126	0336	210336	29.949052	-82.498666	7457 W COUNTY ROAD 18	LAKE BUTLER	FL	32054	Phase II Funded Census Block	12/31/2015	1	
121259603001127	0336	210336	29.943772	-82.504981	7071 SW 69TH LOOP	LAKE BUTLER	FL	32054	Phase II Funded Census Block	12/31/2015	1	
121259603001127	0336	210336	29.943826	-82.504983	7070 SW 69TH LOOP	LAKE BUTLER	FL	32054	Phase II Funded Census Block	12/31/2015	1	
121259603001127	0336	210336	29.947870	-82.495191	7686 W COUNTY ROAD 18	LAKE BUTLER	FL	32054	Phase II Funded Census Block	12/31/2015	1	
121259603001127	0336	210336	29.943670	-82.505221	7069 SW 69TH LOOP	LAKE BUTLER	FL	32054	Phase II Funded Census Block	12/31/2015	1	
121259603001127	0336	210336	29.943790	-82.504551	7051 SW 69TH LOOP	LAKE BUTLER	FL	32054	Phase II Funded Census Block	12/31/2015	1	
121259603001127	0336	210336	29.944040	-82.504251	7045 SW 69TH LOOP	LAKE BUTLER	FL	32054	Phase II Funded Census Block	12/31/2015	1	
121259603001131	0336	210336	29.937500	-82.458680	4129 SW 99TH AVE	LAKE BUTLER	FL	32054	Phase II Funded Census Block	12/31/2015	1	
121259603001131	0336	210336	29.941477	-82.457650	9941 SW 44TH TER	LAKE BUTLER	FL	32054	Phase II Funded Census Block	12/31/2015	1	
121259603001131	0336	210336	29.943890	-82.456211	4624 SW 99TH AVE # 7A	LAKE BUTLER	FL	32054	Phase II Funded Census Block	12/31/2015	1	
121259603001131	0336	210336	29.943912	-82.456365	4624 SW 99TH AVE # 7	LAKE BUTLER	FL	32054	Phase II Funded Census Block	12/31/2015	1	
121259603001131	0336	210336	29.931089	-82.463950	3996 SW 99TH AVE	LAKE BUTLER	FL	32054	Phase II Funded Census Block	12/31/2015	1	
121259603001131	0336	210336	29.934716	-82.460944	3956 SW 99TH AVE	LAKE BUTLER	FL	32054	Phase II Funded Census Block	12/31/2015	1	
121259603001131	0336	210336	29.936359	-82.459826	3867 SW 99TH AVE	LAKE BUTLER	FL	32054	Phase II Funded Census Block	12/31/2015	1	
121259603001131	0336	210336	29.937060	-82.458311	4170 SW 99TH AVE	LAKE BUTLER	FL	32054	Phase II Funded Census Block	12/31/2015	1	
121259603001131	0336	210336	29.939047	-82.458418	4322 SW 99TH AVE	LAKE BUTLER	FL	32054	Phase II Funded Census Block	12/31/2015	1	
121259603001132	0336	210336	29.955570	-82.467206	9209 SW 54TH WAY	LAKE BUTLER	FL	32054	Phase II Funded Census Block	12/31/2015	1	
121259603001132	0336	210336	29.956100	-82.468821	9283 SW 54TH WAY	LAKE BUTLER	FL	32054	Phase II Funded Census Block	12/31/2015	1	
121259603001132	0336	210336	29.949130	-82.476391	4944 SW 87TH PL	LAKE BUTLER	FL	32054	Phase II Funded Census Block	12/31/2015	1	
121259603001132	0336	210336	29.945395	-82.475586	8881 W COUNTY ROAD 18	LAKE BUTLER	FL	32054	Phase II Funded Census Block	12/31/2015	1	
121259603001132	0336	210336	29.964748	-82.466269	6017 SW COUNTY ROAD 239	LAKE BUTLER	FL	32054	Phase II Funded Census Block	12/31/2015	1	
121259603001132	0336	210336	29.953929	-82.466800	9245 SW 52ND TRL	LAKE BUTLER	FL	32054	Phase II Funded Census Block	12/31/2015	1	
121259603001135	0336	210336	29.959381	-82.484835	8302 SW 56TH TER	LAKE BUTLER	FL	32054	Phase II Funded Census Block	12/31/2015	1	
121259603001135	0336	210336	29.956274	-82.486282	5388 SW 81ST AVE	LAKE BUTLER	FL	32054	Phase II Funded Census Block	12/31/2015	1	
121259603001135	0336	210336	29.956290	-82.485921	5448 SW 81ST AVE	LAKE BUTLER	FL	32054	Phase II Funded Census Block	12/31/2015	1	
121259603002001	0336	210336	29.975921	-82.399196	3479 SW SR 121	LAKE BUTLER	FL	32054	Phase II Funded Census Block	12/31/2015	4	Business
121259603002001	0336	210336	29.975921	-82.399196	3262 SW SR 121	LAKE BUTLER	FL	32054	Phase II Funded Census Block	12/31/2015	4	Geocoding
121259603002001	0336	210336	29.975921	-82.399196	3428 SW SR 121	LAKE BUTLER	FL	32054	Phase II Funded Census Block	12/31/2015	4	Geocoding
121259603002001	0336	210336	29.975921	-82.399196	3143 SW SR 121	LAKE BUTLER	FL	32054	Phase II Funded Census Block	12/31/2015	4	Geocoding
121259603002001	0336	210336	29.972872	-82.402289	6398 SW STATE ROAD 121	LAKE BUTLER	FL	32054	Phase II Funded Census Block	12/31/2015	1	
121259603002001	0336	210336	29.967155	-82.404513	6310 SW COUNTY ROAD 18A	LAKE BUTLER	FL	32054	Phase II Funded Census Block	12/31/2015	1	
121259603002001	0336	210336	29.978878	-82.392031	13746 SW COUNTY ROAD 231A	LAKE BUTLER	FL	32054	Phase II Funded Census Block	12/31/2015	1	
121259603002001	0336	210336	29.975950	-82.389161	14012 SW COUNTY ROAD 231A	LAKE BUTLER	FL	32054	Phase II Funded Census Block	12/31/2015	1	
121259603002003	0336	210336	29.961538	-82.388242	5599 SW CR 18A	LAKE BUTLER	FL	32054	Phase II Funded Census Block	12/31/2015	1	
121259603002003	0336	210336	29.955310	-82.409661	5498 SW STATE ROAD 121	LAKE BUTLER	FL	32054	Phase II Funded Census Block	12/31/2015	1	
121259603002006	0336	210336	29.961556	-82.388183	5598 SW CR 18A	LAKE BUTLER	FL	32054	Phase II Funded Census Block	12/31/2015	1	
121259603002006	0336	210336	29.950460	-82.380771	14593 SW 51ST ST	LAKE BUTLER	FL	32054	Phase II Funded Census Block	12/31/2015	1	
121259603002006	0336	210336	29.950290	-82.385191	5220 SW COUNTY ROAD 18A	LAKE BUTLER	FL	32054	Phase II Funded Census Block	12/31/2015	1	
121259603002006	0336	210336	29.953864	-82.385589	5358 SW COUNTY ROAD 18A	LAKE BUTLER	FL	32054	Phase II Funded Census Block	12/31/2015	1	
121259603002006	0336	210336	29.951702	-82.383193	14389 SW 52ND DR	LAKE BUTLER	FL	32054	Phase II Funded Census Block	12/31/2015	1	
121259603002048	0336	210336	29.937120	-82.448510	4114 SW 102ND AVE	LAKE BUTLER	FL	32054	Phase II Funded Census Block	12/31/2015	1	
121259603002059	0336	210336	29.939340	-82.388531	14064 SW 43RD TER	LAKE BUTLER	FL	32054	Phase II Funded Census Block	12/31/2015	1	
121259603002059	0336	210336	29.942077	-82.390094	4418 SW 139TH CT	LAKE BUTLER	FL	32054	Phase II Funded Census Block	12/31/2015	1	
121259603002059	0336	210336	29.940985	-82.393518	4094 SW 137TH RD	LAKE BUTLER	FL	32054	Phase II Funded Census Block	12/31/2015	1	
121259603002059	0336	210336	29.941273	-82.385907	4375 SW 142ND LN	LAKE BUTLER	FL	32054	Phase II Funded Census Block	12/31/2015	1	
121259603002059	0336	210336	29.939700	-82.388651	14067 SW 43RD TER	LAKE BUTLER	FL	32054	Phase II Funded Census Block	12/31/2015	1	
121259603002059	0336	210336	29.939130	-82.389361	14020 SW 43RD TER	LAKE BUTLER	FL	32054	Phase II Funded Census Block	12/31/2015	1	
121259603002059	0336	210336	29.940845	-82.393556	4462 SW 137TH LN	LAKE BUTLER	FL	32054	Phase II Funded Census Block	12/31/2015	1	
121259603002059	0336	210336	29.941538	-82.388765	4534 SW 140TH PL	LAKE BUTLER	FL	32054	Phase II Funded Census Block	12/31/2015	1	
121259603002059	0336	210336	29.942539	-82.388103	4886 SW COUNTY ROAD 18A	LAKE BUTLER	FL	32054	Phase II Funded Census Block	12/31/2015	1	
121259603002059	0336	210336	29.942400	-82.396161	4646 SW COUNTY ROAD 18A	LAKE BUTLER	FL	32054	Phase II Funded Census Block	12/31/2015	1	
121259603002059	0336	210336	29.936279	-82.387051	4182 SW 141ST PL	LAKE BUTLER	FL	32054	Phase II Funded Census Block	12/31/2015	1	
121259603002065	0336	210336	29.945808	-82.395860	4877 SW 136TH CT	LAKE BUTLER	FL	32054	Phase II Funded Census Block	12/31/2015	1	
121259603002065	0336	210336	29.942807	-82.393516	4737 SW COUNTY ROAD 18A	LAKE BUTLER	FL	32054	Phase II Funded Census Block	12/31/2015	1	
121259603002065	0336	210336	29.945900	-82.389521	14014 SW 48TH TRL	LAKE BUTLER	FL	32054	Phase II Funded Census Block	12/31/2015	1	
121259603002065	0336	210336	29.946948	-82.386688	14152 SW 49TH TRL	LAKE BUTLER	FL	32054	Phase II Funded Census Block	12/31/2015	1	
121259603002065	0336	210336	29.949863	-82.386181	14158 SW 51ST PATH	LAKE BUTLER	FL	32054	Phase II Funded Census Block	12/31/2015	1	
121259603002065	0336	210336	29.949863	-82.386981	14090 SW 51ST PATH	LAKE BUTLER	FL	32054	Phase II Funded Census Block	12/31/2015	1	
121259603002065	0336	210336	29.945406	-82.395828								

Please use this tab to report Geocoded Information for locations newly built to in the prior calendar year (FCC 14-190, Paragraph 125)

15-Digit Census Block Code	NECA assigned operating company code (OCN)	Study Area Code (SAC)	Latitude (to six decimal places)	Longitude (to six decimal places)	Street address	City	State	Zip Code	Phase II-funded block or extremely high-cost census block	Date of deployment	Number of Units	Explanation (if # of units exceeds 1; e.g., a multi-dwelling unit)
121259603002065	0336	210336	29.946857	-82.396121	4879 SW 136TH CT	LAKE BUTLER	FL	32054	Phase II Funded Census Block	12/31/2015	1	
121259603002065	0336	210336	29.946974	-82.396298	4883 SW 136TH CT	LAKE BUTLER	FL	32054	Phase II Funded Census Block	12/31/2015	1	
121259603002065	0336	210336	29.945928	-82.395908	4644 SW 136TH CT	LAKE BUTLER	FL	32054	Phase II Funded Census Block	12/31/2015	1	
121259603002065	0336	210336	29.943252	-82.393630	4641 SW 137TH PL	LAKE BUTLER	FL	32054	Phase II Funded Census Block	12/31/2015	1	
121259603002065	0336	210336	29.943828	-82.393188	4699 SW 137TH PL	LAKE BUTLER	FL	32054	Phase II Funded Census Block	12/31/2015	1	
121259603002065	0336	210336	29.944010	-82.392471	4713 SW 138TH CT	LAKE BUTLER	FL	32054	Phase II Funded Census Block	12/31/2015	1	
121259603002065	0336	210336	29.946148	-82.391350	4851 SW 139TH PL	LAKE BUTLER	FL	32054	Phase II Funded Census Block	12/31/2015	1	
121259603002065	0336	210336	29.942797	-82.394774	4641 SW COUNTY ROAD 18A	LAKE BUTLER	FL	32054	Phase II Funded Census Block	12/31/2015	1	
121259603002065	0336	210336	29.942797	-82.393770	4679 SW COUNTY ROAD 18A	LAKE BUTLER	FL	32054	Phase II Funded Census Block	12/31/2015	1	
121259603002065	0336	210336	29.942800	-82.393693	4699 SW COUNTY ROAD 18A	LAKE BUTLER	FL	32054	Phase II Funded Census Block	12/31/2015	1	
121259603002065	0336	210336	29.945010	-82.385828	5027 SW COUNTY ROAD 18A	LAKE BUTLER	FL	32054	Phase II Funded Census Block	12/31/2015	1	
121259603002065	0336	210336	29.945860	-82.386221	5065 SW COUNTY ROAD 18A	LAKE BUTLER	FL	32054	Phase II Funded Census Block	12/31/2015	1	
121259603002065	0336	210336	29.948417	-82.385852	5127 SW COUNTY ROAD 18A	LAKE BUTLER	FL	32054	Phase II Funded Census Block	12/31/2015	1	
121259603002065	0336	210336	29.948450	-82.386371	5157 SW COUNTY ROAD 18A	LAKE BUTLER	FL	32054	Phase II Funded Census Block	12/31/2015	1	
121259603002065	0336	210336	29.942817	-82.388611	4865 SW COUNTY ROAD 18A	LAKE BUTLER	FL	32054	Phase II Funded Census Block	12/31/2015	1	
121259603002065	0336	210336	29.942807	-82.387369	4905 SW COUNTY ROAD 18A	LAKE BUTLER	FL	32054	Phase II Funded Census Block	12/31/2015	1	
121259603002065	0336	210336	29.944830	-82.390691	4760 SW 139TH PL	LAKE BUTLER	FL	32054	Phase II Funded Census Block	12/31/2015	1	
121259603002067	0336	210336	29.945952	-82.375249	14840 SW 48TH PATH	LAKE BUTLER	FL	32054	Phase II Funded Census Block	12/31/2015	1	
121259603002067	0336	210336	29.946051	-82.375536	14764 SW 48TH PATH	LAKE BUTLER	FL	32054	Phase II Funded Census Block	12/31/2015	1	
121259603002067	0336	210336	29.946380	-82.383921	14322 SW 48TH WAY	LAKE BUTLER	FL	32054	Phase II Funded Census Block	12/31/2015	1	
121259603002067	0336	210336	29.949868	-82.385361	14394 SW 51ST ST	LAKE BUTLER	FL	32054	Phase II Funded Census Block	12/31/2015	1	
121259603002067	0336	210336	29.948004	-82.385531	5092 SW COUNTY ROAD 18A	LAKE BUTLER	FL	32054	Phase II Funded Census Block	12/31/2015	1	
121259603002067	0336	210336	29.947190	-82.384601	5112 SW COUNTY ROAD 18A	LAKE BUTLER	FL	32054	Phase II Funded Census Block	12/31/2015	1	
121259603002067	0336	210336	29.949054	-82.385858	5156 SW COUNTY ROAD 18A	LAKE BUTLER	FL	32054	Phase II Funded Census Block	12/31/2015	1	
121259603002067	0336	210336	29.949293	-82.385544	5132 SW COUNTY ROAD 18A	LAKE BUTLER	FL	32054	Phase II Funded Census Block	12/31/2015	1	
121259603002067	0336	210336	29.950001	-82.385552	5182 SW COUNTY ROAD 18A	LAKE BUTLER	FL	32054	Phase II Funded Census Block	12/31/2015	1	
121259603002068	0336	210336	29.950542	-82.377042	5022 SW 150TH BLVD	LAKE BUTLER	FL	32054	Phase II Funded Census Block	12/31/2015	1	
121259603002068	0336	210336	29.950564	-82.377042	5166 SW 150TH BLVD	LAKE BUTLER	FL	32054	Phase II Funded Census Block	12/31/2015	1	
121259603002070	0336	210336	29.943357	-82.385590	5012 SW COUNTY ROAD 18A	LAKE BUTLER	FL	32054	Phase II Funded Census Block	12/31/2015	1	
121259603002070	0336	210336	29.943975	-82.385512	5030 SW COUNTY ROAD 18A	LAKE BUTLER	FL	32054	Phase II Funded Census Block	12/31/2015	1	

**Please complete the statement below:**

	Year 1	Year 2	Year 3
The total amount of capital funding expended in the previous year in meeting Connect America Phase I deployment obligations is:	\$97,763.68	\$5,356,700.66	

Please use this tab to report census block information indicating where funding was spent.

Census block information (Federal Information Processing Standard (FIPS) code)	Funding spent per census block	NECA assigned operating company code (OCN)	Study Area Code (SAC)	Indicate whether you're reporting Year 1, Year 2, or Year 3 (please report each year separately)
120010018011000	\$6,050.00	0336	210336	Year 2
120010018011013	\$6,600.00	0336	210336	Year 2
120010018011018	\$7,150.00	0336	210336	Year 2
120010018014057	\$12,100.00	0336	210336	Year 2
120010018014067	\$23,100.00	0336	210336	Year 2
120010018015058	\$72,600.00	0336	210336	Year 2
120010018023016	\$12,400.00	0336	210336	Year 2
120010018062092	\$30,250.00	0336	210336	Year 2
120010018062102	\$34,650.00	0336	210336	Year 2
120010018062104	\$34,650.00	0336	210336	Year 2
120010018063062	\$15,400.00	0336	210336	Year 2
120010018063063	\$15,400.00	0336	210336	Year 2
120010018063071	\$32,450.00	0336	210336	Year 2
120010018063074	\$2,750.00	0336	210336	Year 2
120010018063088	\$25,850.00	0336	210336	Year 2
120010018141004	\$7,700.00	0336	210336	Year 2
120010019071007	\$8,800.00	0336	210336	Year 2
120010019071008	\$19,800.00	0336	210336	Year 2
120010019071009	\$1,650.00	0336	210336	Year 2
120010019071012	\$3,300.00	0336	210336	Year 2
120010019071019	\$9,350.00	0336	210336	Year 2
120010019071022	\$5,500.00	0336	210336	Year 2
120010019071023	\$16,500.00	0336	210336	Year 2
120010019071024	\$7,150.00	0336	210336	Year 2
120010019071025	\$4,400.00	0336	210336	Year 2
120010019071055	\$4,400.00	0336	210336	Year 2
120010019071056	\$5,500.00	0336	210336	Year 2
120010019071057	\$1,650.00	0336	210336	Year 2

Please use this tab to report census block information indicating where funding was spent.

Census block information (Federal Information Processing Standard (FIPS) code)	Funding spent per census block	NECA assigned operating company code (OCN)	Study Area Code (SAC)	Indicate whether you're reporting Year 1, Year 2, or Year 3 (please report each year separately)
120010019071060	\$4,400.00	0336	210336	Year 2
120010019071061	\$1,100.00	0336	210336	Year 2
120010019071062	\$2,200.00	0336	210336	Year 2
120010019071063	\$3,850.00	0336	210336	Year 2
120010019071064	\$4,950.00	0336	210336	Year 2
120010019071065	\$5,500.00	0336	210336	Year 2
120010019071066	\$1,100.00	0336	210336	Year 2
120010019072112	\$13,750.00	0336	210336	Year 2
120010019072119	\$2,750.00	0336	210336	Year 2
120010019072120	\$6,600.00	0336	210336	Year 2
120010019072122	\$22,475.00	0336	210336	Year 2
120010019072124	\$1,100.00	0336	210336	Year 2
120010019072125	\$3,100.00	0336	210336	Year 2
120010019081000	\$49,500.00	0336	210336	Year 2
120010019083034	\$37,400.00	0336	210336	Year 2
120010019083045	\$550.00	0336	210336	Year 2
120010019083048	\$8,250.00	0336	210336	Year 2
120010019085052	\$44,175.00	0336	210336	Year 2
120010019085054	\$4,950.00	0336	210336	Year 2
120010020001020	\$29,150.00	0336	210336	Year 2
120010020004000	\$2,750.00	0336	210336	Year 2
120010022011004	\$73,625.00	0336	210336	Year 2
120010022011006	\$22,550.00	0336	210336	Year 2
120010022012003	\$4,650.00	0336	210336	Year 2
120010022012012	\$3,875.00	0336	210336	Year 2
120010022012013	\$17,825.00	0336	210336	Year 2
120070003005021	\$8,525.00	0336	210336	Year 2
120070003005031	\$2,325.00	0336	210336	Year 2

Please use this tab to report census block information indicating where funding was spent.

Census block information (Federal Information Processing Standard (FIPS) code)	Funding spent per census block	NECA assigned operating company code (OCN)	Study Area Code (SAC)	Indicate whether you're reporting Year 1, Year 2, or Year 3 (please report each year separately)
120070003005095	\$7,700.00	0336	210336	Year 2
120070003005097	\$1,650.00	0336	210336	Year 2
120070003005098	\$4,400.00	0336	210336	Year 2
120070003005102	\$30,800.00	0336	210336	Year 2
120070003005104	\$6,050.00	0336	210336	Year 2
120070003005122	\$2,200.00	0336	210336	Year 2
120070003005239	\$6,050.00	0336	210336	Year 2
120070003005244	\$4,400.00	0336	210336	Year 2
120231102023000	\$14,300.00	0336	210336	Year 2
120231102023008	\$28,675.00	0336	210336	Year 2
120231102023063	\$34,100.00	0336	210336	Year 2
120231102023064	\$3,100.00	0336	210336	Year 2
120231102023065	\$6,200.00	0336	210336	Year 2
120231102023066	\$7,750.00	0336	210336	Year 2
120231103001291	\$775.00	0336	210336	Year 2
120231109042005	\$26,950.00	0336	210336	Year 2
120231109042006	\$550.00	0336	210336	Year 2
120231109042009	\$7,700.00	0336	210336	Year 2
120231109042011	\$2,200.00	0336	210336	Year 2
120231109042021	\$28,600.00	0336	210336	Year 2
120231109042023	\$2,200.00	0336	210336	Year 2
120231109042024	\$34,650.00	0336	210336	Year 2
120231109042025	\$2,750.00	0336	210336	Year 2
120231109042027	\$3,300.00	0336	210336	Year 2
120231109042028	\$3,850.00	0336	210336	Year 2
120231109042029	\$2,750.00	0336	210336	Year 2
120231109042030	\$550.00	0336	210336	Year 2
120231109042031	\$92,950.00	0336	210336	Year 2

Please use this tab to report census block information indicating where funding was spent.

Census block information (Federal Information Processing Standard (FIPS) code)	Funding spent per census block	NECA assigned operating company code (OCN)	Study Area Code (SAC)	Indicate whether you're reporting Year 1, Year 2, or Year 3 (please report each year separately)
120231109042032	\$2,750.00	0336	210336	Year 2
120231109042036	\$550.00	0336	210336	Year 2
120231109042040	\$3,300.00	0336	210336	Year 2
120231109042050	\$34,800.00	0336	210336	Year 2
120231109042052	\$4,400.00	0336	210336	Year 2
120231109042053	\$6,600.00	0336	210336	Year 2
120231109042065	\$104,500.00	0336	210336	Year 2
120231109042066	\$550.00	0336	210336	Year 2
120231109042067	\$7,150.00	0336	210336	Year 2
120231109042069	\$16,500.00	0336	210336	Year 2
120479601003003	\$2,200.00	0336	210336	Year 2
120479601003007	\$13,200.00	0336	210336	Year 2
120479601003009	\$7,700.00	0336	210336	Year 2
120479601003010	\$1,100.00	0336	210336	Year 2
120479601003011	\$6,600.00	0336	210336	Year 2
120479601003012	\$12,650.00	0336	210336	Year 2
120479601003013	\$11,000.00	0336	210336	Year 2
120479601003018	\$3,300.00	0336	210336	Year 2
120479601003041	\$14,300.00	0336	210336	Year 2
120479602001000	\$30,225.00	0336	210336	Year 2
120479602001070	\$9,300.00	0336	210336	Year 2
120479602001072	\$7,750.00	0336	210336	Year 2
120479602001075	\$3,100.00	0336	210336	Year 2
120479602001077	\$3,875.00	0336	210336	Year 2
120479602001079	\$1,550.00	0336	210336	Year 2
120479602002065	\$9,900.00	0336	210336	Year 2
120479602002072	\$5,500.00	0336	210336	Year 2
120479602002073	\$40,700.00	0336	210336	Year 2

Please use this tab to report census block information indicating where funding was spent.

Census block information (Federal Information Processing Standard (FIPS) code)	Funding spent per census block	NECA assigned operating company code (OCN)	Study Area Code (SAC)	Indicate whether you're reporting Year 1, Year 2, or Year 3 (please report each year separately)
120479602002079	\$2,200.00	0336	210336	Year 2
120479602002086	\$29,700.00	0336	210336	Year 2
120479602002087	\$1,100.00	0336	210336	Year 2
120479602003019	\$8,800.00	0336	210336	Year 2
120479602003041	\$2,200.00	0336	210336	Year 2
120479602003042	\$3,850.00	0336	210336	Year 2
120479602003043	\$10,850.00	0336	210336	Year 2
120479602003060	\$8,250.00	0336	210336	Year 2
120479602003061	\$22,550.00	0336	210336	Year 2
120479602003065	\$70,950.00	0336	210336	Year 2
120479602003066	\$8,250.00	0336	210336	Year 2
120479602003067	\$550.00	0336	210336	Year 2
120479602003074	\$7,300.00	0336	210336	Year 2
120479602003077	\$15,950.00	0336	210336	Year 2
120479602003082	\$2,200.00	0336	210336	Year 2
120479602003083	\$4,400.00	0336	210336	Year 2
120479602003084	\$7,700.00	0336	210336	Year 2
120479602003085	\$3,300.00	0336	210336	Year 2
120479602003086	\$8,250.00	0336	210336	Year 2
120479602003087	\$6,050.00	0336	210336	Year 2
120479602003100	\$13,750.00	0336	210336	Year 2
120479602003102	\$3,100.00	0336	210336	Year 2
120479602003105	\$1,650.00	0336	210336	Year 2
120479602003106	\$5,500.00	0336	210336	Year 2
120479602003107	\$27,500.00	0336	210336	Year 2
120479602003108	\$1,100.00	0336	210336	Year 2
120479602003109	\$5,500.00	0336	210336	Year 2
120479602003111	\$13,200.00	0336	210336	Year 2

Please use this tab to report census block information indicating where funding was spent.

Census block information (Federal Information Processing Standard (FIPS) code)	Funding spent per census block	NECA assigned operating company code (OCN)	Study Area Code (SAC)	Indicate whether you're reporting Year 1, Year 2, or Year 3 (please report each year separately)
120479602003113	\$1,550.00	0336	210336	Year 2
120479602003114	\$4,650.00	0336	210336	Year 2
120479602003116	\$19,375.00	0336	210336	Year 2
120679601002018	\$23,250.00	0336	210336	Year 2
120679601002057	\$775.00	0336	210336	Year 2
120679601002065	\$6,200.00	0336	210336	Year 2
120679601002066	\$775.00	0336	210336	Year 2
120679601002071	\$8,850.00	0336	210336	Year 2
120679601002099	\$1,550.00	0336	210336	Year 2
120679601002101	\$775.00	0336	210336	Year 2
120679601002103	\$3,100.00	0336	210336	Year 2
120679601002104	\$2,325.00	0336	210336	Year 2
120679601002107	\$24,675.00	0336	210336	Year 2
120679601002110	\$16,275.00	0336	210336	Year 2
120679601002111	\$1,550.00	0336	210336	Year 2
120679601002116	\$3,100.00	0336	210336	Year 2
120679601002121	\$10,400.00	0336	210336	Year 2
120679601002132	\$4,650.00	0336	210336	Year 2
120679601002133	\$3,875.00	0336	210336	Year 2
120679602001002	\$550.00	0336	210336	Year 2
120679602001004	\$5,425.00	0336	210336	Year 2
120679602001013	\$25,850.00	0336	210336	Year 2
120679602001015	\$1,100.00	0336	210336	Year 2
120679602001021	\$2,325.00	0336	210336	Year 2
120679602001022	\$9,900.00	0336	210336	Year 2
120679602001026	\$3,300.00	0336	210336	Year 2
120679602001027	\$18,700.00	0336	210336	Year 2
120679602001034	\$5,500.00	0336	210336	Year 2

Please use this tab to report census block information indicating where funding was spent.

Census block information (Federal Information Processing Standard (FIPS) code)	Funding spent per census block	NECA assigned operating company code (OCN)	Study Area Code (SAC)	Indicate whether you're reporting Year 1, Year 2, or Year 3 (please report each year separately)
120679602001038	\$8,800.00	0336	210336	Year 2
120679602001040	\$12,650.00	0336	210336	Year 2
120679602001042	\$4,400.00	0336	210336	Year 2
120679602001043	\$16,500.00	0336	210336	Year 2
120679602001045	\$3,300.00	0336	210336	Year 2
120679602001050	\$3,300.00	0336	210336	Year 2
120679602001052	\$11,625.00	0336	210336	Year 2
120679602001054	\$18,150.00	0336	210336	Year 2
120679602001088	\$6,050.00	0336	210336	Year 2
120679602001171	\$20,350.00	0336	210336	Year 2
120679602001190	\$3,875.00	0336	210336	Year 2
120679602001191	\$4,650.00	0336	210336	Year 2
120679602001192	\$775.00	0336	210336	Year 2
120679602001201	\$1,100.00	0336	210336	Year 2
120679602001202	\$550.00	0336	210336	Year 2
120679602001229	\$4,400.00	0336	210336	Year 2
120679602001231	\$1,650.00	0336	210336	Year 2
120679602002022	\$13,825.00	0336	210336	Year 2
120679602003046	\$3,100.00	0336	210336	Year 2
120679602003055	\$4,400.00	0336	210336	Year 2
120679602003069	\$3,850.00	0336	210336	Year 2
120679602003144	\$2,200.00	0336	210336	Year 2
120679602003150	\$1,100.00	0336	210336	Year 2
120679602003151	\$14,850.00	0336	210336	Year 2
120679602003157	\$1,550.00	0336	210336	Year 2
120679602003188	\$4,650.00	0336	210336	Year 2
120679602003227	\$6,975.00	0336	210336	Year 2
120679602003460	\$1,650.00	0336	210336	Year 2

Please use this tab to report census block information indicating where funding was spent.

Census block information (Federal Information Processing Standard (FIPS) code)	Funding spent per census block	NECA assigned operating company code (OCN)	Study Area Code (SAC)	Indicate whether you're reporting Year 1, Year 2, or Year 3 (please report each year separately)
120679602003466	\$14,725.00	0336	210336	Year 2
120679602004016	\$2,325.00	0336	210336	Year 2
120890504001043	\$7,150.00	0336	210336	Year 2
120890504001045	\$23,650.00	0336	210336	Year 2
120890504001053	\$23,100.00	0336	210336	Year 2
120890504001055	\$3,850.00	0336	210336	Year 2
120890504001059	\$23,650.00	0336	210336	Year 2
120890504001060	\$10,075.00	0336	210336	Year 2
120890504001070	\$4,400.00	0336	210336	Year 2
120890504001074	\$4,950.00	0336	210336	Year 2
120890504002000	\$2,200.00	0336	210336	Year 2
120890504002008	\$55,000.00	0336	210336	Year 2
120890504002041	\$38,500.00	0336	210336	Year 2
120890504002045	\$37,575.00	0336	210336	Year 2
120890504002047	\$11,625.00	0336	210336	Year 2
120890504002052	\$775.00	0336	210336	Year 2
120890504002062	\$8,525.00	0336	210336	Year 2
120890504002063	\$2,200.00	0336	210336	Year 2
120890504002064	\$1,650.00	0336	210336	Year 2
120890504002068	\$5,500.00	0336	210336	Year 2
120890504002070	\$28,600.00	0336	210336	Year 2
120890504002136	\$10,450.00	0336	210336	Year 2
120890504002144	\$4,650.00	0336	210336	Year 2
120890504004074	\$13,750.00	0336	210336	Year 2
120890504004081	\$7,700.00	0336	210336	Year 2
120890504004082	\$8,250.00	0336	210336	Year 2
120890504004083	\$9,300.00	0336	210336	Year 2
120890504004086	\$550.00	0336	210336	Year 2

Please use this tab to report census block information indicating where funding was spent.

Census block information (Federal Information Processing Standard (FIPS) code)	Funding spent per census block	NECA assigned operating company code (OCN)	Study Area Code (SAC)	Indicate whether you're reporting Year 1, Year 2, or Year 3 (please report each year separately)
120890504004087	\$10,450.00	0336	210336	Year 2
121079502011000	\$33,550.00	0336	210336	Year 2
121079502011036	\$5,500.00	0336	210336	Year 2
121079502011037	\$4,950.00	0336	210336	Year 2
121079502011038	\$1,100.00	0336	210336	Year 2
121079502013001	\$10,075.00	0336	210336	Year 2
121079502013009	\$13,950.00	0336	210336	Year 2
121079502013012	\$3,850.00	0336	210336	Year 2
121079502013014	\$2,425.00	0336	210336	Year 2
121079502013016	\$1,100.00	0336	210336	Year 2
121079502013020	\$2,200.00	0336	210336	Year 2
121079502013024	\$1,550.00	0336	210336	Year 2
121079502013032	\$1,550.00	0336	210336	Year 2
121079502013037	\$1,650.00	0336	210336	Year 2
121079502013039	\$4,650.00	0336	210336	Year 2
121079502013040	\$1,650.00	0336	210336	Year 2
121079502013041	\$2,200.00	0336	210336	Year 2
121079502013044	\$3,875.00	0336	210336	Year 2
121079502013045	\$2,325.00	0336	210336	Year 2
121079502013046	\$1,550.00	0336	210336	Year 2
121079502013048	\$1,100.00	0336	210336	Year 2
121079502013049	\$3,650.00	0336	210336	Year 2
121079502013052	\$1,100.00	0336	210336	Year 2
121079502013058	\$3,300.00	0336	210336	Year 2
121079502013059	\$2,200.00	0336	210336	Year 2
121079502013060	\$3,875.00	0336	210336	Year 2
121079502013062	\$1,100.00	0336	210336	Year 2
121079502013064	\$3,100.00	0336	210336	Year 2

Please use this tab to report census block information indicating where funding was spent.

Census block information (Federal Information Processing Standard (FIPS) code)	Funding spent per census block	NECA assigned operating company code (OCN)	Study Area Code (SAC)	Indicate whether you're reporting Year 1, Year 2, or Year 3 (please report each year separately)
121079502013068	\$3,875.00	0336	210336	Year 2
121079502013073	\$1,650.00	0336	210336	Year 2
121079502013079	\$2,200.00	0336	210336	Year 2
121079502013081	\$1,100.00	0336	210336	Year 2
121079502013082	\$4,425.00	0336	210336	Year 2
121079502013084	\$2,325.00	0336	210336	Year 2
121079502013085	\$2,650.00	0336	210336	Year 2
121079502013090	\$1,100.00	0336	210336	Year 2
121079502013095	\$1,550.00	0336	210336	Year 2
121079502013096	\$2,200.00	0336	210336	Year 2
121079502013099	\$2,200.00	0336	210336	Year 2
121079502013102	\$2,200.00	0336	210336	Year 2
121079502013103	\$1,100.00	0336	210336	Year 2
121079502013104	\$2,200.00	0336	210336	Year 2
121079502013105	\$1,100.00	0336	210336	Year 2
121079502013109	\$1,550.00	0336	210336	Year 2
121079502013110	\$2,325.00	0336	210336	Year 2
121079502013111	\$3,850.00	0336	210336	Year 2
121079502013112	\$2,200.00	0336	210336	Year 2
121079502013113	\$6,600.00	0336	210336	Year 2
121079502013114	\$6,975.00	0336	210336	Year 2
121079502013115	\$1,550.00	0336	210336	Year 2
121079502013116	\$1,650.00	0336	210336	Year 2
121079502013120	\$5,500.00	0336	210336	Year 2
121079502013121	\$2,200.00	0336	210336	Year 2
121079502013122	\$550.00	0336	210336	Year 2
121079502013123	\$1,650.00	0336	210336	Year 2
121079502013124	\$3,300.00	0336	210336	Year 2

Please use this tab to report census block information indicating where funding was spent.

Census block information (Federal Information Processing Standard (FIPS) code)	Funding spent per census block	NECA assigned operating company code (OCN)	Study Area Code (SAC)	Indicate whether you're reporting Year 1, Year 2, or Year 3 (please report each year separately)
121079502013125	\$2,325.00	0336	210336	Year 2
121079502013128	\$3,850.00	0336	210336	Year 2
121079502013129	\$2,750.00	0336	210336	Year 2
121079502013130	\$2,200.00	0336	210336	Year 2
121079502013131	\$1,100.00	0336	210336	Year 2
121079502013132	\$6,200.00	0336	210336	Year 2
121079502013135	\$1,550.00	0336	210336	Year 2
121079502013138	\$2,750.00	0336	210336	Year 2
121079502013140	\$3,300.00	0336	210336	Year 2
121079502013144	\$2,750.00	0336	210336	Year 2
121079502013145	\$1,550.00	0336	210336	Year 2
121079502013151	\$4,650.00	0336	210336	Year 2
121079502013157	\$1,100.00	0336	210336	Year 2
121079502013158	\$4,950.00	0336	210336	Year 2
121079502013159	\$6,050.00	0336	210336	Year 2
121079502013160	\$2,200.00	0336	210336	Year 2
121079502013161	\$1,650.00	0336	210336	Year 2
121079502013162	\$2,200.00	0336	210336	Year 2
121079502013163	\$4,400.00	0336	210336	Year 2
121079502013166	\$1,650.00	0336	210336	Year 2
121079502013168	\$2,200.00	0336	210336	Year 2
121079502013173	\$1,650.00	0336	210336	Year 2
121079502013174	\$2,325.00	0336	210336	Year 2
121079502013180	\$1,650.00	0336	210336	Year 2
121079502013183	\$550.00	0336	210336	Year 2
121079502013187	\$1,550.00	0336	210336	Year 2
121079502013188	\$1,650.00	0336	210336	Year 2
121079502013189	\$3,100.00	0336	210336	Year 2

Please use this tab to report census block information indicating where funding was spent.

Census block information (Federal Information Processing Standard (FIPS) code)	Funding spent per census block	NECA assigned operating company code (OCN)	Study Area Code (SAC)	Indicate whether you're reporting Year 1, Year 2, or Year 3 (please report each year separately)
121079502013191	\$2,200.00	0336	210336	Year 2
121079502013192	\$1,100.00	0336	210336	Year 2
121079502013193	\$2,325.00	0336	210336	Year 2
121079502013195	\$1,650.00	0336	210336	Year 2
121079502013200	\$2,200.00	0336	210336	Year 2
121079502013202	\$3,850.00	0336	210336	Year 2
121079502013204	\$2,325.00	0336	210336	Year 2
121079502013205	\$1,550.00	0336	210336	Year 2
121079502013210	\$3,650.00	0336	210336	Year 2
121079502013211	\$1,100.00	0336	210336	Year 2
121079502013212	\$3,300.00	0336	210336	Year 2
121079502013216	\$775.00	0336	210336	Year 2
121079502013229	\$2,200.00	0336	210336	Year 2
121079502013230	\$3,100.00	0336	210336	Year 2
121079502013232	\$2,200.00	0336	210336	Year 2
121079502013234	\$2,325.00	0336	210336	Year 2
121079502013235	\$2,750.00	0336	210336	Year 2
121079502013241	\$4,400.00	0336	210336	Year 2
121079502013242	\$2,325.00	0336	210336	Year 2
121079502013243	\$2,750.00	0336	210336	Year 2
121079502013244	\$2,200.00	0336	210336	Year 2
121079502013258	\$2,200.00	0336	210336	Year 2
121079502013259	\$3,300.00	0336	210336	Year 2
121079502013260	\$2,200.00	0336	210336	Year 2
121079502013266	\$2,200.00	0336	210336	Year 2
121079502023020	\$60,500.00	0336	210336	Year 2
121079502023021	\$4,950.00	0336	210336	Year 2
121079502023026	\$3,850.00	0336	210336	Year 2

Please use this tab to report census block information indicating where funding was spent.

Census block information (Federal Information Processing Standard (FIPS) code)	Funding spent per census block	NECA assigned operating company code (OCN)	Study Area Code (SAC)	Indicate whether you're reporting Year 1, Year 2, or Year 3 (please report each year separately)
121079502023028	\$2,200.00	0336	210336	Year 2
121079502023030	\$3,850.00	0336	210336	Year 2
121079502023031	\$3,850.00	0336	210336	Year 2
121079502023034	\$1,100.00	0336	210336	Year 2
121219701001000	\$62,700.00	0336	210336	Year 2
121219701001019	\$5,500.00	0336	210336	Year 2
121219701001100	\$1,100.00	0336	210336	Year 2
121219701001101	\$3,850.00	0336	210336	Year 2
121219703011094	\$8,250.00	0336	210336	Year 2
121219703011095	\$6,050.00	0336	210336	Year 2
121219703011096	\$9,350.00	0336	210336	Year 2
121219703011100	\$9,900.00	0336	210336	Year 2
121219703011101	\$3,300.00	0336	210336	Year 2
121219703023022	\$8,800.00	0336	210336	Year 2
121219703023023	\$14,300.00	0336	210336	Year 2
121219703023025	\$13,200.00	0336	210336	Year 2
121219703023032	\$8,800.00	0336	210336	Year 2
121219703023033	\$24,750.00	0336	210336	Year 2
121219703023038	\$17,050.00	0336	210336	Year 2
121219703023042	\$2,200.00	0336	210336	Year 2
121219703023043	\$2,200.00	0336	210336	Year 2
121219703023045	\$13,200.00	0336	210336	Year 2
121219703023053	\$6,600.00	0336	210336	Year 2
121219703023054	\$9,900.00	0336	210336	Year 2
121219703023056	\$14,300.00	0336	210336	Year 2
121219703023058	\$11,000.00	0336	210336	Year 2
121219703023059	\$17,050.00	0336	210336	Year 2
121219703024000	\$8,800.00	0336	210336	Year 2

Please use this tab to report census block information indicating where funding was spent.

Census block information (Federal Information Processing Standard (FIPS) code)	Funding spent per census block	NECA assigned operating company code (OCN)	Study Area Code (SAC)	Indicate whether you're reporting Year 1, Year 2, or Year 3 (please report each year separately)
121219703024002	\$27,900.00	0336	210336	Year 2
121219703024020	\$24,025.00	0336	210336	Year 2
121219703024021	\$19,800.00	0336	210336	Year 2
121219703024022	\$550.00	0336	210336	Year 2
121219703024023	\$12,100.00	0336	210336	Year 2
121219703024024	\$17,050.00	0336	210336	Year 2
121219703024025	\$4,400.00	0336	210336	Year 2
121219703024027	\$8,250.00	0336	210336	Year 2
121219703024028	\$5,500.00	0336	210336	Year 2
121219703024034	\$17,050.00	0336	210336	Year 2
121219703024036	\$8,800.00	0336	210336	Year 2
121219705001009	\$23,250.00	0336	210336	Year 2
121219705001010	\$1,100.00	0336	210336	Year 2
121219705001011	\$2,325.00	0336	210336	Year 2
121219705001013	\$3,850.00	0336	210336	Year 2
121219705001014	\$9,350.00	0336	210336	Year 2
121219705001016	\$5,500.00	0336	210336	Year 2
121219705001018	\$8,800.00	0336	210336	Year 2
121219705001019	\$3,850.00	0336	210336	Year 2
121219705001021	\$1,650.00	0336	210336	Year 2
121219705001024	\$1,100.00	0336	210336	Year 2
121219705001025	\$1,100.00	0336	210336	Year 2
121219705001030	\$550.00	0336	210336	Year 2
121219705001031	\$3,850.00	0336	210336	Year 2
121219705001039	\$3,100.00	0336	210336	Year 2
121219705001040	\$3,850.00	0336	210336	Year 2
121219705001058	\$29,150.00	0336	210336	Year 2
121219705001059	\$13,200.00	0336	210336	Year 2

Please use this tab to report census block information indicating where funding was spent.

Census block information (Federal Information Processing Standard (FIPS) code)	Funding spent per census block	NECA assigned operating company code (OCN)	Study Area Code (SAC)	Indicate whether you're reporting Year 1, Year 2, or Year 3 (please report each year separately)
121219705001060	\$6,600.00	0336	210336	Year 2
121219705001062	\$7,150.00	0336	210336	Year 2
121219705001065	\$12,100.00	0336	210336	Year 2
121219705001067	\$3,875.00	0336	210336	Year 2
121219705001076	\$2,200.00	0336	210336	Year 2
121219705001136	\$3,850.00	0336	210336	Year 2
121219705002002	\$14,300.00	0336	210336	Year 2
121219705002026	\$34,100.00	0336	210336	Year 2
121219705002028	\$26,950.00	0336	210336	Year 2
121219705002046	\$3,300.00	0336	210336	Year 2
121219705002047	\$3,300.00	0336	210336	Year 2
121219705002051	\$5,425.00	0336	210336	Year 2
121219705002053	\$1,550.00	0336	210336	Year 2
121219705002118	\$26,950.00	0336	210336	Year 2
121219705002120	\$6,050.00	0336	210336	Year 2
121219705002123	\$3,850.00	0336	210336	Year 2
121219705002124	\$3,100.00	0336	210336	Year 2
121219705002125	\$5,500.00	0336	210336	Year 2
121219705002126	\$7,150.00	0336	210336	Year 2
121219705002127	\$2,750.00	0336	210336	Year 2
121219705002128	\$11,000.00	0336	210336	Year 2
121219705002132	\$550.00	0336	210336	Year 2
121219705002138	\$13,200.00	0336	210336	Year 2
121219705002140	\$5,500.00	0336	210336	Year 2
121219705002141	\$4,400.00	0336	210336	Year 2
121219705002142	\$4,400.00	0336	210336	Year 2
121219705002144	\$8,800.00	0336	210336	Year 2
121219705002145	\$3,850.00	0336	210336	Year 2

Please use this tab to report census block information indicating where funding was spent.

Census block information (Federal Information Processing Standard (FIPS) code)	Funding spent per census block	NECA assigned operating company code (OCN)	Study Area Code (SAC)	Indicate whether you're reporting Year 1, Year 2, or Year 3 (please report each year separately)
121219705002146	\$2,750.00	0336	210336	Year 2
121219705002147	\$7,150.00	0336	210336	Year 2
121219705002148	\$2,750.00	0336	210336	Year 2
121219705002149	\$2,750.00	0336	210336	Year 2
121219705002150	\$6,600.00	0336	210336	Year 2
121219705002152	\$8,800.00	0336	210336	Year 2
121219705002153	\$550.00	0336	210336	Year 2
121219705003023	\$10,075.00	0336	210336	Year 2
121219705003025	\$39,500.00	0336	210336	Year 2
121219705003045	\$5,425.00	0336	210336	Year 2
121219705003047	\$6,200.00	0336	210336	Year 2
121219705003048	\$2,325.00	0336	210336	Year 2
121219705003049	\$17,050.00	0336	210336	Year 2
121219705004024	\$17,600.00	0336	210336	Year 2
121219705004025	\$4,950.00	0336	210336	Year 2
121219705004032	\$9,900.00	0336	210336	Year 2
121219705004034	\$550.00	0336	210336	Year 2
121219706001000	\$31,900.00	0336	210336	Year 2
121219706001002	\$23,100.00	0336	210336	Year 2
121219706001004	\$2,200.00	0336	210336	Year 2
121219706001006	\$7,150.00	0336	210336	Year 2
121219706001052	\$24,200.00	0336	210336	Year 2
120231109042054	\$2,200.00	0336	210336	Year 1
120231109042055	\$11,000.00	0336	210336	Year 1
120231109042070	\$80,300.00	0336	210336	Year 1
120231109042076	\$23,100.00	0336	210336	Year 1

Please use this tab to report Geocoded Information.

Census block information (Federal Information Processing Standard (FIPS) code)	NECA assigned operating company code (OCN)	Study Area Code (SAC)	Common Language Location Identifier (CLLI) code	Latitude (to six decimal places)	Longitude (to six decimal places)	CAF Phase I - Round 1 or Round 2	Indicating whether you are reporting Year 2 or Year 3 (please report each year separately)
121219706001052	0336	210336	BRFRFLU0	30.073633	-82.80169	Round 2	Year 2
120890504002136	0336	210336	CLHNFLU0	30.621175	-81.981158	Round 2	Year 2
120010018141004	0336	210336	ALCHFLRB	29.764967	-82.411587	Round 2	Year 2
120890504002136	0336	210336	CLHNFLU0	30.621214	-81.981079	Round 2	Year 2
120010018063088	0336	210336	ALCHFLU0	29.741793	-82.557076	Round 2	Year 2
120010022011004	0336	210336	ALCHFLRA	29.721801	-82.573679	Round 2	Year 2
120890504002136	0336	210336	CLHNFLU0	30.621113	-81.981281	Round 2	Year 2
121079502013259	0336	210336	INTRFLU0	29.673503	-81.872512	Round 2	Year 2
121219705001059	0336	210336	WLBFRFLP0	30.26174	-82.85065	Round 2	Year 2
120231109042070	0336	210336	FTWHFLU1	29.96607	-82.736184	Round 2	Year 2
120010018141004	0336	210336	ALCHFLRB	29.765551	-82.411448	Round 2	Year 2
120890504002136	0336	210336	CLHNFLU0	30.619342	-81.984753	Round 2	Year 2
120010022012013	0336	210336	ALCHFLU0	29.71746	-82.550828	Round 2	Year 2
120890504002136	0336	210336	CLHNFLU0	30.619331	-81.984775	Round 2	Year 2
120231109042067	0336	210336	FTWHFLU1	29.953463	-82.710463	Round 2	Year 2
120231109042031	0336	210336	FTWHFLU0	29.965656	-82.678888	Round 2	Year 2
121079502011037	0336	210336	FLRHFLU0	29.689055	-81.874816	Round 2	Year 2
120231109042070	0336	210336	FTWHFLXA	29.934791	-82.729645	Round 2	Year 2
120010019081000	0336	210336	BRKRFLU0	29.854577	-82.335998	Round 2	Year 2
120231109042024	0336	210336	FTWHFLU0	29.963287	-82.691431	Round 2	Year 2
120231109042005	0336	210336	FTWHFLU0	29.992442	-82.704206	Round 2	Year 2
120231109042070	0336	210336	FTWHFLXA	29.934791	-82.729645	Round 2	Year 2
120010019071025	0336	210336	WALDFLU0	29.761573	-82.105748	Round 2	Year 2
120010019081000	0336	210336	BRKRFLU0	29.860468	-82.340993	Round 2	Year 2
120479602003066	0336	210336	JNGSFLU0	30.573927	-83.207768	Round 2	Year 2
120679601002110	0336	210336	MAYOFLP0	30.089204	-83.226916	Round 2	Year 2
120010018063088	0336	210336	ALCHFLU0	29.727517	-82.5584	Round 2	Year 2
120479601003041	0336	210336	JSPRFLU0	30.551558	-83.008391	Round 2	Year 2
120890504002136	0336	210336	CLHNFLU0	30.621528	-81.980462	Round 2	Year 2
121219706001052	0336	210336	BRFRFLU0	30.066634	-82.800376	Round 2	Year 2
120231109042031	0336	210336	FTWHFLU0	29.94055	-82.665202	Round 2	Year 2
120231109042005	0336	210336	FTWHFLU0	29.999726	-82.705948	Round 2	Year 2
120890504002136	0336	210336	CLHNFLU0	30.620541	-81.982391	Round 2	Year 2
120231109042031	0336	210336	FTWHFLU0	29.969561	-82.67013	Round 2	Year 2
121079502013144	0336	210336	INTRFLU0	29.677882	-81.872947	Round 2	Year 2
120890504002136	0336	210336	CLHNFLU0	30.619331	-81.984775	Round 2	Year 2
120010019071008	0336	210336	WALDFLU0	29.760005	-82.105466	Round 2	Year 2
120231109042070	0336	210336	FTWHFLXA	29.934791	-82.729645	Round 2	Year 2
121079502013210	0336	210336	INTRFLP0	29.678206	-81.847894	Round 2	Year 2
120010019083034	0336	210336	ALCHFLU0	29.792796	-82.378665	Round 2	Year 2
120010022012013	0336	210336	ALCHFLU0	29.712747	-82.550738	Round 2	Year 2

Please use this tab to report Geocoded Information.

Census block information (Federal Information Processing Standard (FIPS) code)	NECA assigned operating company code (OCN)	Study Area Code (SAC)	Common Language Location Identifier (CLLI) code	Latitude (to six decimal places)	Longitude (to six decimal places)	CAF Phase I - Round 1 or Round 2	Indicating whether you are reporting Year 2 or Year 3 (please report each year separately)
121219706001052	0336	210336	BRFRFLU0	30.066634	-82.800376	Round 2	Year 2
121219705002118	0336	210336	WLBRFLP0	30.08462	-82.794994	Round 2	Year 2
120010018141004	0336	210336	ALCHFLRB	29.76483	-82.411604	Round 2	Year 2
120479601003041	0336	210336	JSPRFLXA	30.525286	-83.027555	Round 2	Year 2
120890504002136	0336	210336	CLHNFLU0	30.619992	-81.983463	Round 2	Year 2
120010022011004	0336	210336	ALCHFLU0	29.725727	-82.569663	Round 2	Year 2
120231109042070	0336	210336	FTWHFLXA	29.936409	-82.733594	Round 2	Year 2
120010019083034	0336	210336	ALCHFLU0	29.792402	-82.380484	Round 2	Year 2
120231109042031	0336	210336	FTWHFLU0	29.957054	-82.680795	Round 2	Year 2
120010018063088	0336	210336	ALCHFLU0	29.7286	-82.557361	Round 2	Year 2
120890504002041	0336	210336	HLRDFLU0	30.733715	-81.973378	Round 2	Year 2
120010019071007	0336	210336	WALDFLU0	29.76302	-82.106749	Round 2	Year 2
120010018063088	0336	210336	ALCHFLU0	29.727815	-82.557355	Round 2	Year 2
120010022012013	0336	210336	ALCHFLU0	29.712747	-82.550738	Round 2	Year 2
120010019071063	0336	210336	MLRSFLP0	29.71892	-82.137792	Round 2	Year 2
120479601003041	0336	210336	JSPRFLXA	30.525286	-83.027555	Round 2	Year 2
120010019071008	0336	210336	WALDFLU0	29.764534	-82.104837	Round 2	Year 2
120010019071007	0336	210336	WALDFLU0	29.764484	-82.105241	Round 2	Year 2
120890504002136	0336	210336	CLHNFLU0	30.619508	-81.984421	Round 2	Year 2
120231109042005	0336	210336	FTWHFLU0	30.000219	-82.690884	Round 2	Year 2
120010022011004	0336	210336	ALCHFLRA	29.721801	-82.573679	Round 2	Year 2
120010019071023	0336	210336	WALDFLU0	29.756557	-82.116911	Round 2	Year 2
120679601002132	0336	210336	MAYOFLU0	30.11425	-83.256569	Round 2	Year 2
121219706001006	0336	210336	BRFRFLU0	30.065218	-82.847008	Round 2	Year 2
120231109042031	0336	210336	FTWHFLU0	29.97682	-82.671805	Round 2	Year 2
120010019071008	0336	210336	WALDFLU0	29.762298	-82.098416	Round 2	Year 2
120231109042032	0336	210336	FTWHFLU1	29.942973	-82.693475	Round 2	Year 2
120010022011006	0336	210336	ALCHFLU0	29.713007	-82.595953	Round 2	Year 2
120010019071008	0336	210336	WALDFLU0	29.762323	-82.09851	Round 2	Year 2
120231109042070	0336	210336	FTWHFLXA	29.940034	-82.7271	Round 2	Year 2
120010020001020	0336	210336	MLRSFLP0	29.695676	-82.130406	Round 2	Year 2
120010018063071	0336	210336	ALCHFLU0	29.749253	-82.534236	Round 2	Year 2
120890504001045	0336	210336	HLRDFLU1	30.815335	-81.920462	Round 2	Year 2
120010018015058	0336	210336	ALCHFLU3	29.812801	-82.465784	Round 2	Year 2
120010019081000	0336	210336	BRKRFLU0	29.82424	-82.283632	Round 2	Year 2
121219705002118	0336	210336	WLBRFLRA	30.10921	-82.798776	Round 2	Year 2
120479601003041	0336	210336	JSPRFLXA	30.526602	-83.031023	Round 2	Year 2
120010022012013	0336	210336	ALCHFLU0	29.715037	-82.550888	Round 2	Year 2
120231109042005	0336	210336	FTWHFLU0	29.999926	-82.689324	Round 2	Year 2
120010019083034	0336	210336	ALCHFLU0	29.796658	-82.372354	Round 2	Year 2
120231109042070	0336	210336	FTWHFLXA	29.934791	-82.729645	Round 2	Year 2

Please use this tab to report Geocoded Information.

Census block information (Federal Information Processing Standard (FIPS) code)	NECA assigned operating company code (OCN)	Study Area Code (SAC)	Common Language Location Identifier (CLLI) code	Latitude (to six decimal places)	Longitude (to six decimal places)	CAF Phase I - Round 1 or Round 2	Indicating whether you are reporting Year 2 or Year 3 (please report each year separately)
120010019071008	0336	210336	WALDFLU0	29.764095	-82.102836	Round 2	Year 2
120231109042031	0336	210336	FTWHFLU1	29.933696	-82.657943	Round 2	Year 2
120479601003041	0336	210336	JSPRFLXA	30.525286	-83.027555	Round 2	Year 2
120010019071008	0336	210336	WALDFLU0	29.764372	-82.103964	Round 2	Year 2
120890504001045	0336	210336	HLRDFLU0	30.779928	-81.967532	Round 2	Year 2
120231109042031	0336	210336	FTWHFLU0	29.943057	-82.665518	Round 2	Year 2
121079502013045	0336	210336	INTRFLPO	29.700144	-81.850062	Round 2	Year 2
120231109042005	0336	210336	FTWHFLU0	30.000097	-82.696797	Round 2	Year 2
121219705002118	0336	210336	WLBFRFLPO	30.084683	-82.794984	Round 2	Year 2
120010022012013	0336	210336	ALCHFLU0	29.715037	-82.550888	Round 2	Year 2
120890504002041	0336	210336	HLRDFLU0	30.734104	-81.971401	Round 2	Year 2
120010019083034	0336	210336	ALCHFLU0	29.796658	-82.372354	Round 2	Year 2
120010019071008	0336	210336	WALDFLU0	29.76452	-82.104824	Round 2	Year 2
120010019071025	0336	210336	WALDFLU0	29.762539	-82.107265	Round 2	Year 2
120010019071007	0336	210336	WALDFLU0	29.76301	-82.106833	Round 2	Year 2
121079502013151	0336	210336	INTRFLU2	29.681647	-81.87064	Round 2	Year 2
120010019071008	0336	210336	WALDFLU0	29.761485	-82.096824	Round 2	Year 2
121079502013135	0336	210336	FLRHFLU0	29.687907	-81.875577	Round 2	Year 2
120010019072112	0336	210336	WALDFLU0	29.724679	-82.144341	Round 2	Year 2
120010022011004	0336	210336	ALCHFLRA	29.721801	-82.573679	Round 2	Year 2
120010019072112	0336	210336	WALDFLXA	29.77263	-82.171899	Round 2	Year 2
120010019071008	0336	210336	WALDFLU0	29.762027	-82.097564	Round 2	Year 2
120231109042031	0336	210336	FTWHFLU0	29.944579	-82.663369	Round 2	Year 2
121079502013144	0336	210336	INTRFLU0	29.678285	-81.87294	Round 2	Year 2
120231109042070	0336	210336	FTWHFLXA	29.933275	-82.726369	Round 2	Year 2
120679602001038	0336	210336	MAYOFLU0	30.051456	-83.079376	Round 2	Year 2
120679602001038	0336	210336	MAYOFLU0	30.053343	-83.079403	Round 2	Year 2
120890504002136	0336	210336	CLHNFLU0	30.621844	-81.979866	Round 2	Year 2
120010018063088	0336	210336	ALCHFLU0	29.728328	-82.557364	Round 2	Year 2
121219706001052	0336	210336	BRFRFLU0	30.066582	-82.803496	Round 2	Year 2
120010019071008	0336	210336	WALDFLU0	29.759936	-82.092339	Round 2	Year 2
120010019081000	0336	210336	BRKRFLU0	29.833441	-82.309229	Round 2	Year 2
120010018141004	0336	210336	ALCHFLRB	29.76483	-82.411604	Round 2	Year 2
120479601003009	0336	210336	JSPRFLU0	30.60078	-83.014357	Round 2	Year 2
120010022012013	0336	210336	ALCHFLU0	29.719986	-82.550854	Round 2	Year 2
120010019071009	0336	210336	WALDFLU0	29.761557	-82.097398	Round 2	Year 2
120010019071008	0336	210336	WALDFLU0	29.763468	-82.102028	Round 2	Year 2
120231109042031	0336	210336	FTWHFLPO	29.944694	-82.655132	Round 2	Year 2
120231109042067	0336	210336	FTWHFLU1	29.953463	-82.710463	Round 2	Year 2
120890504002136	0336	210336	CLHNFLU0	30.623278	-81.977046	Round 2	Year 2
120010019081000	0336	210336	BRKRFLU0	29.858497	-82.336585	Round 2	Year 2

Please use this tab to report Geocoded Information.

Census block information (Federal Information Processing Standard (FIPS) code)	NECA assigned operating company code (OCN)	Study Area Code (SAC)	Common Language Location Identifier (CLLI) code	Latitude (to six decimal places)	Longitude (to six decimal places)	CAF Phase I - Round 1 or Round 2	Indicating whether you are reporting Year 2 or Year 3 (please report each year separately)
121079502013191	0336	210336	INTRFLU0	29.677797	-81.8597	Round 2	Year 2
120010019071008	0336	210336	WALDFLU0	29.764049	-82.102734	Round 2	Year 2
121079502013135	0336	210336	FLRHFLU0	29.687975	-81.875585	Round 2	Year 2
120010019071025	0336	210336	WALDFLU0	29.761423	-82.105755	Round 2	Year 2
120010019071025	0336	210336	WALDFLU0	29.761131	-82.105768	Round 2	Year 2
120231109042031	0336	210336	FTWHFLP0	29.951585	-82.659896	Round 2	Year 2
121219705002118	0336	210336	WLBRFLP0	30.08456	-82.794997	Round 2	Year 2
120010019071007	0336	210336	WALDFLU0	29.763931	-82.107013	Round 2	Year 2
121219706001052	0336	210336	BRFRFLU0	30.066577	-82.803813	Round 2	Year 2
120010018141004	0336	210336	ALCHFLRB	29.764933	-82.411591	Round 2	Year 2
120890504002136	0336	210336	CLHNFLU0	30.623363	-81.976883	Round 2	Year 2
121079502013151	0336	210336	INTRFLU2	29.681598	-81.870484	Round 2	Year 2
120479602003066	0336	210336	JNGSFLU0	30.573882	-83.207566	Round 2	Year 2
120010019081000	0336	210336	BRKRFLU0	29.860455	-82.341142	Round 2	Year 2
120010019071019	0336	210336	WALDFLU0	29.759381	-82.092026	Round 2	Year 2
120010022011004	0336	210336	ALCHFLU0	29.724343	-82.569579	Round 2	Year 2
121079502013243	0336	210336	INTRFLU0	29.670025	-81.861428	Round 2	Year 2
121219705002118	0336	210336	WLBRFLP0	30.084645	-82.79499	Round 2	Year 2
120479601003041	0336	210336	JSPRFLXA	30.526602	-83.031023	Round 2	Year 2
120010019071019	0336	210336	WALDFLU0	29.759523	-82.091614	Round 2	Year 2
120010018063088	0336	210336	ALCHFLU0	29.728162	-82.557366	Round 2	Year 2
120010020001020	0336	210336	MLRSFLU0	29.700796	-82.101143	Round 2	Year 2
120231109042031	0336	210336	FTWHFLP0	29.951593	-82.65954	Round 2	Year 2
120010018063088	0336	210336	ALCHFLU0	29.741793	-82.557076	Round 2	Year 2
120010019071019	0336	210336	WALDFLU0	29.755374	-82.096409	Round 2	Year 2
121219705002118	0336	210336	WLBRFLRA	30.117368	-82.801977	Round 2	Year 2
120679602001038	0336	210336	MAYOFLU0	30.048053	-83.079368	Round 2	Year 2
120010019071008	0336	210336	WALDFLU0	29.762	-82.097507	Round 2	Year 2
120010019071007	0336	210336	WALDFLU0	29.763258	-82.106972	Round 2	Year 2
120010019071019	0336	210336	WALDFLU0	29.755023	-82.096835	Round 2	Year 2
120010019071019	0336	210336	WALDFLU0	29.759381	-82.092026	Round 2	Year 2
120010019071008	0336	210336	WALDFLU0	29.761571	-82.105432	Round 2	Year 2
120010018063063	0336	210336	ALCHFLU0	29.760402	-82.514471	Round 2	Year 2
121219705001059	0336	210336	WLBRFLP0	30.260841	-82.853702	Round 2	Year 2
120679601002110	0336	210336	MAYOFLXA	30.086849	-83.224155	Round 2	Year 2
121219705002118	0336	210336	WLBRFLRA	30.117358	-82.802341	Round 2	Year 2
120010019071008	0336	210336	WALDFLU0	29.762282	-82.098354	Round 2	Year 2
120010019071008	0336	210336	WALDFLU0	29.764656	-82.103885	Round 2	Year 2
120679601002110	0336	210336	MAYOFLXA	30.087313	-83.224672	Round 2	Year 2
120479601003041	0336	210336	JSPRFLXA	30.525286	-83.027555	Round 2	Year 2
121219705002118	0336	210336	WLBRFLRA	30.117374	-82.801734	Round 2	Year 2

Please use this tab to report Geocoded Information.

Census block information (Federal Information Processing Standard (FIPS) code)	NECA assigned operating company code (OCN)	Study Area Code (SAC)	Common Language Location Identifier (CLLI) code	Latitude (to six decimal places)	Longitude (to six decimal places)	CAF Phase I - Round 1 or Round 2	Indicating whether you are reporting Year 2 or Year 3 (please report each year separately)
121219705002118	0336	210336	WLBRFLRA	30.109516	-82.798769	Round 2	Year 2
120010019071008	0336	210336	WALDFLU0	29.764594	-82.10378	Round 2	Year 2
120679602001038	0336	210336	MAYOFLU0	30.049747	-83.079374	Round 2	Year 2
121219705002118	0336	210336	WLBRFLRA	30.10921	-82.798776	Round 2	Year 2
120010019071025	0336	210336	WALDFLU0	29.762994	-82.107279	Round 2	Year 2
121219705002118	0336	210336	WLBRFLRA	30.117383	-82.801375	Round 2	Year 2
120010020001020	0336	210336	MLRSFLU0	29.700796	-82.101143	Round 2	Year 2
121219705002118	0336	210336	WLBRFLPO	30.08437	-82.794984	Round 2	Year 2
120010019071007	0336	210336	WALDFLU0	29.764186	-82.104973	Round 2	Year 2
121219705002118	0336	210336	WLBRFLPO	30.082374	-82.794936	Round 2	Year 2
120010019071007	0336	210336	WALDFLU0	29.764482	-82.105238	Round 2	Year 2
120010019071008	0336	210336	WALDFLU0	29.761624	-82.097226	Round 2	Year 2
120010020001020	0336	210336	MLRSFLU0	29.696754	-82.10932	Round 2	Year 2
120010019071008	0336	210336	WALDFLU0	29.76227	-82.098307	Round 2	Year 2
120010018011013	0336	210336	ALCHFLU0	29.823448	-82.471921	Round 2	Year 2
120010019071007	0336	210336	WALDFLU0	29.764186	-82.104973	Round 2	Year 2
120479601003041	0336	210336	JSPRFLP1	30.541709	-83.019463	Round 2	Year 2
120010018011013	0336	210336	ALCHFLU3	29.814777	-82.493899	Round 2	Year 2
120010019071019	0336	210336	WALDFLU0	29.759518	-82.091632	Round 2	Year 2
120479601003041	0336	210336	JSPRFLP1	30.54122	-83.019961	Round 2	Year 2
121219705002118	0336	210336	WLBRFLRA	30.117374	-82.801734	Round 2	Year 2
120231109042070	0336	210336	FTWHFLXA	29.937354	-82.734113	Round 2	Year 2
120890504002136	0336	210336	CLHNFLU0	30.622987	-81.977609	Round 2	Year 2
120231109042005	0336	210336	FTWHFLU0	29.999732	-82.689783	Round 2	Year 2
121079502013049	0336	210336	FLRHFLU0	29.701147	-81.853388	Round 2	Year 2
120010018141004	0336	210336	ALCHFLRB	29.764899	-82.411596	Round 2	Year 2
120010018063063	0336	210336	ALCHFLU0	29.756497	-82.518157	Round 2	Year 2
120010022012013	0336	210336	ALCHFLU0	29.717316	-82.550838	Round 2	Year 2
120010022011004	0336	210336	ALCHFLRA	29.721801	-82.573679	Round 2	Year 2
121079502011037	0336	210336	FLRHFLU0	29.687967	-81.876289	Round 2	Year 2
120010019071019	0336	210336	WALDFLU0	29.756286	-82.09636	Round 2	Year 2
121079502013174	0336	210336	INTRFLU2	29.681373	-81.869641	Round 2	Year 2
120890504001070	0336	210336	HLRDFLU1	30.746773	-81.920705	Round 2	Year 2
120010019071019	0336	210336	WALDFLU0	29.759442	-82.091843	Round 2	Year 2
120231109042070	0336	210336	FTWHFLXA	29.936266	-82.733407	Round 2	Year 2
120890504002144	0336	210336	HLRDFLU0	30.653989	-81.94354	Round 2	Year 2
120010022012013	0336	210336	ALCHFLU0	29.717482	-82.550828	Round 2	Year 2
120010018141004	0336	210336	ALCHFLRB	29.76483	-82.411604	Round 2	Year 2
120231109042070	0336	210336	FTWHFLXA	29.940015	-82.727685	Round 2	Year 2
120890504002136	0336	210336	CLHNFLU0	30.623407	-81.976797	Round 2	Year 2
120010019071019	0336	210336	WALDFLU0	29.755141	-82.096724	Round 2	Year 2

Please use this tab to report Geocoded Information.

Census block information (Federal Information Processing Standard (FIPS) code)	NECA assigned operating company code (OCN)	Study Area Code (SAC)	Common Language Location Identifier (CLLI) code	Latitude (to six decimal places)	Longitude (to six decimal places)	CAF Phase I - Round 1 or Round 2	Indicating whether you are reporting Year 2 or Year 3 (please report each year separately)
121079502013258	0336	210336	INTRFLU0	29.674373	-81.874935	Round 2	Year 2
120890504002136	0336	210336	CLHNFLU0	30.621653	-81.980251	Round 2	Year 2
121079502011037	0336	210336	FLRHFLU0	29.689343	-81.874379	Round 2	Year 2
120231109042070	0336	210336	FTWHFLU1	29.953865	-82.750926	Round 2	Year 2
120231109042070	0336	210336	FTWHFLXA	29.939596	-82.737763	Round 2	Year 2
120010018063088	0336	210336	ALCHFLU0	29.741793	-82.557106	Round 2	Year 2
120479601003041	0336	210336	JSPRFLXA	30.527	-83.032094	Round 2	Year 2
120010019081000	0336	210336	BRKRFLU0	29.833441	-82.309229	Round 2	Year 2
120010018063088	0336	210336	ALCHFLU0	29.727389	-82.557278	Round 2	Year 2
120010018141004	0336	210336	ALCHFLRB	29.765305	-82.411532	Round 2	Year 2
120231109042005	0336	210336	FTWHFLU0	29.99244	-82.704274	Round 2	Year 2
120231109042031	0336	210336	FTWHFLU0	29.93369	-82.657997	Round 2	Year 2
121219705002118	0336	210336	WLBFRFLP0	30.083771	-82.794997	Round 2	Year 2
120010018063088	0336	210336	ALCHFLU0	29.728733	-82.55736	Round 2	Year 2
121219703023059	0336	210336	LRVLFLU0	30.199077	-83.131964	Round 2	Year 2
120679601002110	0336	210336	MAYOFLXA	30.087313	-83.224672	Round 2	Year 2
120679601002110	0336	210336	MAYOFLXA	30.086849	-83.224155	Round 2	Year 2
120010018063071	0336	210336	ALCHFLU0	29.749253	-82.534236	Round 2	Year 2
120231109042005	0336	210336	FTWHFLU0	29.999216	-82.698057	Round 2	Year 2
120010019081000	0336	210336	BRKRFLU0	29.831475	-82.304701	Round 2	Year 2
121219706001052	0336	210336	BRFRFLU0	30.073633	-82.80169	Round 2	Year 2
120010018063088	0336	210336	ALCHFLU0	29.727978	-82.557368	Round 2	Year 2
120890504002136	0336	210336	CLHNFLU0	30.623407	-81.976797	Round 2	Year 2
120010019072112	0336	210336	WALDFLU0	29.723259	-82.143683	Round 2	Year 2
120010022011006	0336	210336	ALCHFLU0	29.713007	-82.596641	Round 2	Year 2
120231109042005	0336	210336	FTWHFLU0	29.999538	-82.69955	Round 2	Year 2
120231109042031	0336	210336	FTWHFLU0	29.939012	-82.666104	Round 2	Year 2
120010018141004	0336	210336	ALCHFLRB	29.764933	-82.411591	Round 2	Year 2
120010019072112	0336	210336	WALDFLU0	29.723259	-82.143683	Round 2	Year 2
120010019071008	0336	210336	WALDFLU0	29.76208	-82.09768	Round 2	Year 2
121219705002118	0336	210336	WLBFRFLP0	30.082399	-82.794936	Round 2	Year 2
120231109042005	0336	210336	FTWHFLU0	29.998263	-82.688282	Round 2	Year 2
120231109042031	0336	210336	FTWHFLU2	29.93322	-82.662283	Round 2	Year 2
120010019071019	0336	210336	WALDFLU0	29.756043	-82.096373	Round 2	Year 2
120010019071007	0336	210336	WALDFLU0	29.763931	-82.107013	Round 2	Year 2
120010019071019	0336	210336	WALDFLU0	29.75937	-82.092079	Round 2	Year 2
120010020001020	0336	210336	MLRSFLU0	29.695655	-82.104816	Round 2	Year 2
120679601002110	0336	210336	MAYOFLXA	30.086849	-83.224155	Round 2	Year 2
120010019071008	0336	210336	WALDFLU0	29.76484	-82.105259	Round 2	Year 2
120010018141004	0336	210336	ALCHFLRB	29.764899	-82.411596	Round 2	Year 2
120231109042070	0336	210336	FTWHFLXA	29.934791	-82.729645	Round 2	Year 2

Please use this tab to report Geocoded Information.

Census block information (Federal Information Processing Standard (FIPS) code)	NECA assigned operating company code (OCN)	Study Area Code (SAC)	Common Language Location Identifier (CLLI) code	Latitude (to six decimal places)	Longitude (to six decimal places)	CAF Phase I - Round 1 or Round 2	Indicating whether you are reporting Year 2 or Year 3 (please report each year separately)
121079502013191	0336	210336	INTRFLU2	29.68143	-81.858994	Round 2	Year 2
120231109042067	0336	210336	FTWHFLU1	29.954225	-82.712269	Round 2	Year 2
120010019071025	0336	210336	WALDFLU0	29.761423	-82.105755	Round 2	Year 2
121219705002118	0336	210336	WLBRFLP0	30.082224	-82.794932	Round 2	Year 2
120010019072112	0336	210336	WALDFLU0	29.727331	-82.14557	Round 2	Year 2
121219705002118	0336	210336	WLBRFLRA	30.117341	-82.802947	Round 2	Year 2
121219705002118	0336	210336	WLBRFLRA	30.117358	-82.802341	Round 2	Year 2
121219706001052	0336	210336	BRFRFLU0	30.066632	-82.800466	Round 2	Year 2
120010022011004	0336	210336	ALCHFLU0	29.724343	-82.569579	Round 2	Year 2
120010022011006	0336	210336	ALCHFLU0	29.713015	-82.594643	Round 2	Year 2
120010019071008	0336	210336	WALDFLU0	29.760048	-82.105464	Round 2	Year 2
120231109042031	0336	210336	FTWHFLU0	29.965656	-82.678888	Round 2	Year 2
120479601003041	0336	210336	JSPRFLXA	30.526602	-83.031023	Round 2	Year 2
120890504002144	0336	210336	HLRDFLU0	30.65399	-81.943431	Round 2	Year 2
121219705002026	0336	210336	WLBRFLU0	30.182601	-82.900523	Round 2	Year 2
121219705002118	0336	210336	WLBRFLRA	30.117494	-82.795925	Round 2	Year 2
121219705002125	0336	210336	WLBRFLU0	30.090721	-82.818637	Round 2	Year 2
120010019071007	0336	210336	WALDFLU0	29.76301	-82.106833	Round 2	Year 2
120010019071019	0336	210336	WALDFLU0	29.7558	-82.096386	Round 2	Year 2
120010019071008	0336	210336	WALDFLU0	29.761571	-82.105432	Round 2	Year 2
120231109042070	0336	210336	FTWHFLXA	29.936409	-82.733594	Round 2	Year 2
120231109042070	0336	210336	FTWHFLXA	29.936409	-82.733594	Round 2	Year 2
121219705001059	0336	210336	WLBRFLP0	30.25952	-82.854047	Round 2	Year 2
121219703023059	0336	210336	LRVFLU0	30.199077	-83.131557	Round 2	Year 2
120679602001038	0336	210336	MAYOFLU0	30.050157	-83.079368	Round 2	Year 2
121079502013144	0336	210336	INTRFLU0	29.678365	-81.872939	Round 2	Year 2
120010019071019	0336	210336	WALDFLU0	29.756529	-82.096345	Round 2	Year 2
120010019071007	0336	210336	WALDFLU0	29.764216	-82.104985	Round 2	Year 2
120010020001020	0336	210336	MLRSFLP0	29.692187	-82.128853	Round 2	Year 2
120231109042031	0336	210336	FTWHFLU0	29.941451	-82.665212	Round 2	Year 2
120231109042005	0336	210336	FTWHFLU0	29.98946	-82.707958	Round 2	Year 2
120479601003041	0336	210336	JSPRFLXA	30.525286	-83.027555	Round 2	Year 2
120231109042070	0336	210336	FTWHFLXA	29.94653	-82.72652	Round 2	Year 2
120231109042024	0336	210336	FTWHFLU0	29.978445	-82.690565	Round 2	Year 2
120010018063062	0336	210336	ALCHFLU3	29.742025	-82.506382	Round 2	Year 2
121079502013168	0336	210336	INTRFLU2	29.678784	-81.862733	Round 2	Year 2
121219705002153	0336	210336	WLBRFLU0	30.08063	-82.816948	Round 2	Year 2
120010018063088	0336	210336	ALCHFLU0	29.727517	-82.5584	Round 2	Year 2
120010020001020	0336	210336	MLRSFLU0	29.695363	-82.104431	Round 2	Year 2
120231109042076	0336	210336	FTWHFLU1	29.96326	-82.726941	Round 2	Year 2
121079502013230	0336	210336	INTRFLU0	29.674098	-81.855818	Round 2	Year 2

Please use this tab to report Geocoded Information.

Census block information (Federal Information Processing Standard (FIPS) code)	NECA assigned operating company code (OCN)	Study Area Code (SAC)	Common Language Location Identifier (CLLI) code	Latitude (to six decimal places)	Longitude (to six decimal places)	CAF Phase I - Round 1 or Round 2	Indicating whether you are reporting Year 2 or Year 3 (please report each year separately)
121219705002127	0336	210336	WLBRFLU0	30.087913	-82.8078	Round 2	Year 2
120890504001045	0336	210336	HLRDFLU0	30.784328	-81.968637	Round 2	Year 2
120010019083048	0336	210336	ALCHFLU0	29.78323	-82.364181	Round 2	Year 2
120010018063062	0336	210336	ALCHFLU3	29.74174	-82.513276	Round 2	Year 2
120890504002062	0336	210336	HLRDFLRA	30.718179	-82.017829	Round 2	Year 2
120010022011004	0336	210336	ALCHFLU0	29.727243	-82.557426	Round 2	Year 2
120010019071007	0336	210336	WALDFLU0	29.76302	-82.106947	Round 2	Year 2
120010019071008	0336	210336	WALDFLU0	29.759936	-82.092339	Round 2	Year 2
121219705002118	0336	210336	WLBRFLRA	30.117374	-82.801734	Round 2	Year 2
120070003005031	0336	210336	BRKRFLU0	29.95356	-82.273801	Round 2	Year 2
120010019071023	0336	210336	WALDFLU0	29.74863	-82.105676	Round 2	Year 2
121079502013173	0336	210336	INTRFLU2	29.67823	-81.868221	Round 2	Year 2
120010019071023	0336	210336	WALDFLPO	29.75346	-82.117891	Round 2	Year 2
120890504001045	0336	210336	HLRDFLU0	30.784328	-81.968637	Round 2	Year 2
120231109042070	0336	210336	FTWHFLU1	29.95849	-82.736421	Round 2	Year 2
120010018011013	0336	210336	ALCHFLU0	29.825678	-82.469628	Round 2	Year 2
120010022011006	0336	210336	ALCHFLU0	29.71318	-82.594491	Round 2	Year 2
120231102023000	0336	210336	WHSPFLU0	30.31411	-82.711041	Round 2	Year 2
120231109042031	0336	210336	FTWHFLU0	29.975458	-82.664811	Round 2	Year 2
121219705001059	0336	210336	WLBRFLPO	30.264897	-82.850637	Round 2	Year 2
120010018063071	0336	210336	ALCHFLU3	29.746104	-82.525308	Round 2	Year 2
120479601003041	0336	210336	JSPRFLP1	30.53836	-83.024616	Round 2	Year 2
120231109042053	0336	210336	FTWHFLU1	29.96027	-82.723461	Round 2	Year 2
121079502013183	0336	210336	INTRFLU0	29.675499	-81.86323	Round 2	Year 2
120890504002008	0336	210336	HLRDFLU0	30.751936	-81.986038	Round 2	Year 2
121219705002118	0336	210336	WLBRFLRA	30.117358	-82.802341	Round 2	Year 2
121219705001059	0336	210336	WLBRFLPO	30.25954	-82.85403	Round 2	Year 2
120010020001020	0336	210336	MLRSFLU0	29.695654	-82.104797	Round 2	Year 2
120010019071019	0336	210336	WALDFLU0	29.757059	-82.096525	Round 2	Year 2
120010019071023	0336	210336	WALDFLU0	29.756557	-82.116911	Round 2	Year 2
120010018063062	0336	210336	ALCHFLU0	29.74756	-82.493395	Round 2	Year 2
120010018063062	0336	210336	ALCHFLU0	29.752967	-82.514248	Round 2	Year 2
120010018063071	0336	210336	ALCHFLU3	29.74576	-82.524983	Round 2	Year 2
120010022011004	0336	210336	ALCHFLU0	29.713047	-82.56974	Round 2	Year 2
120010019071061	0336	210336	WALDFLU0	29.72183	-82.135071	Round 2	Year 2
120010019072112	0336	210336	WALDFLXA	29.77263	-82.171821	Round 2	Year 2
120231109042069	0336	210336	FTWHFLXA	29.949649	-82.726206	Round 2	Year 2
121219705002026	0336	210336	WLBRFLPO	30.176096	-82.894467	Round 2	Year 2
120010020001020	0336	210336	MLRSFLPO	29.692187	-82.128853	Round 2	Year 2
120010019072122	0336	210336	WALDFLU0	29.737266	-82.146248	Round 2	Year 2
121219705002118	0336	210336	WLBRFLRA	30.117341	-82.802947	Round 2	Year 2

Please use this tab to report Geocoded Information.

Census block information (Federal Information Processing Standard (FIPS) code)	NECA assigned operating company code (OCN)	Study Area Code (SAC)	Common Language Location Identifier (CLLI) code	Latitude (to six decimal places)	Longitude (to six decimal places)	CAF Phase I - Round 1 or Round 2	Indicating whether you are reporting Year 2 or Year 3 (please report each year separately)
120010018063071	0336	210336	ALCHFLU3	29.741766	-82.516374	Round 2	Year 2
120010022011004	0336	210336	ALCHFLU0	29.7273	-82.566225	Round 2	Year 2
120231109042031	0336	210336	FTWHFLU0	29.965843	-82.67363	Round 2	Year 2
120231109042070	0336	210336	FTWHFLU1	29.96556	-82.737581	Round 2	Year 2
121219705002125	0336	210336	WLBFLU0	30.090587	-82.818252	Round 2	Year 2
121079502013012	0336	210336	FLRHFLU0	29.70691	-81.859251	Round 2	Year 2
120010018141004	0336	210336	ALCHFLRB	29.762794	-82.418534	Round 2	Year 2
120890504002136	0336	210336	CLHNFLU0	30.619331	-81.984775	Round 2	Year 2
120890504002041	0336	210336	HLRDFLU0	30.73576	-81.975265	Round 2	Year 2
120010018015058	0336	210336	ALCHFLU0	29.828922	-82.463839	Round 2	Year 2
121219703024034	0336	210336	LRVFLU0	30.180633	-83.203497	Round 2	Year 2
121079502013205	0336	210336	INTRFLPO	29.68345	-81.848031	Round 2	Year 2
120890504002008	0336	210336	HLRDFLU0	30.751953	-81.98783	Round 2	Year 2
120010022012013	0336	210336	ALCHFLU0	29.712797	-82.553886	Round 2	Year 2
120010022011006	0336	210336	ALCHFLU0	29.713067	-82.582599	Round 2	Year 2
120010018063071	0336	210336	ALCHFLU0	29.756254	-82.525095	Round 2	Year 2
120010019071008	0336	210336	WALDFLU0	29.759655	-82.092073	Round 2	Year 2
120231109042024	0336	210336	FTWHFLU0	29.970118	-82.683118	Round 2	Year 2
120010019083034	0336	210336	ALCHFLU0	29.79058	-82.368741	Round 2	Year 2
120890504004074	0336	210336	HLRDFLPO	30.644836	-81.910046	Round 2	Year 2
120010019083034	0336	210336	ALCHFLU0	29.795815	-82.372346	Round 2	Year 2
120479601003041	0336	210336	JSPRFLP1	30.53944	-83.028391	Round 2	Year 2
120010018063063	0336	210336	ALCHFLU0	29.756453	-82.513127	Round 2	Year 2
120890504002008	0336	210336	HLRDFLU0	30.751854	-81.988674	Round 2	Year 2
120679602001038	0336	210336	MAYOFLXA	30.050165	-83.08541	Round 2	Year 2
120231109042076	0336	210336	FTWHFLU1	29.96404	-82.727061	Round 2	Year 2
120010018063071	0336	210336	ALCHFLU0	29.754209	-82.530519	Round 2	Year 2
121219705001059	0336	210336	WLBFLPO	30.265895	-82.852976	Round 2	Year 2
120231109042070	0336	210336	FTWHFLXA	29.941277	-82.740157	Round 2	Year 2
120231109042031	0336	210336	FTWHFLPO	29.951483	-82.66397	Round 2	Year 2
120010019081000	0336	210336	BRKRFLU0	29.79998	-82.285731	Round 2	Year 2
120890504002008	0336	210336	HLRDFLU0	30.7371	-81.991471	Round 2	Year 2
121079502013012	0336	210336	FLRHFLU0	29.704079	-81.859523	Round 2	Year 2
120231109042031	0336	210336	FTWHFLPO	29.951753	-82.664725	Round 2	Year 2
120010019072112	0336	210336	WALDFLU0	29.713732	-82.153358	Round 2	Year 2
120679602001038	0336	210336	MAYOFLU0	30.053333	-83.083835	Round 2	Year 2
121219705002026	0336	210336	WLBFLU0	30.188343	-82.876569	Round 2	Year 2
120231109042031	0336	210336	FTWHFLU2	29.93412	-82.660011	Round 2	Year 2
121219705002118	0336	210336	WLBFLU0	30.08867	-82.804839	Round 2	Year 2
120010022011006	0336	210336	ALCHFLU0	29.713037	-82.589095	Round 2	Year 2
120231109042069	0336	210336	FTWHFLXA	29.94034	-82.713632	Round 2	Year 2

Please use this tab to report Geocoded Information.

Census block information (Federal Information Processing Standard (FIPS) code)	NECA assigned operating company code (OCN)	Study Area Code (SAC)	Common Language Location Identifier (CLLI) code	Latitude (to six decimal places)	Longitude (to six decimal places)	CAF Phase I - Round 1 or Round 2	Indicating whether you are reporting Year 2 or Year 3 (please report each year separately)
120010019083034	0336	210336	ALCHFLU0	29.792387	-82.380524	Round 2	Year 2
120010018015058	0336	210336	ALCHFLU3	29.818564	-82.464952	Round 2	Year 2
120010018023016	0336	210336	ALCHFLU0	29.787111	-82.379704	Round 2	Year 2
120010019071064	0336	210336	WALDFLU0	29.71964	-82.138261	Round 2	Year 2
120010018063088	0336	210336	ALCHFLU0	29.7338	-82.581982	Round 2	Year 2
120231109042070	0336	210336	FTWHFLXA	29.94073	-82.730111	Round 2	Year 2
120010019072112	0336	210336	WALDFLXA	29.772624	-82.169605	Round 2	Year 2
120890504002008	0336	210336	HLRDFLU0	30.757006	-81.98297	Round 2	Year 2
120010018063071	0336	210336	ALCHFLU0	29.75593	-82.518231	Round 2	Year 2
121079502013138	0336	210336	INTRFLU0	29.684504	-81.876471	Round 2	Year 2
120231109042005	0336	210336	FTWHFLU0	29.98931	-82.689571	Round 2	Year 2
121079502013241	0336	210336	INTRFLU0	29.666147	-81.860371	Round 2	Year 2
120010019072112	0336	210336	WALDFLU0	29.722363	-82.146591	Round 2	Year 2
120890504002144	0336	210336	HLRDFLU0	30.653723	-81.9466	Round 2	Year 2
121079502013195	0336	210336	INTRFLU2	29.68342	-81.856411	Round 2	Year 2
120010019083034	0336	210336	ALCHFLU0	29.796699	-82.372669	Round 2	Year 2
121079502013116	0336	210336	FLRHFLU0	29.68713	-81.864481	Round 2	Year 2
120231109042070	0336	210336	FTWHFLU1	29.95385	-82.750661	Round 2	Year 2
121079502013160	0336	210336	INTRFLU2	29.683659	-81.859562	Round 2	Year 2
121219703023059	0336	210336	LRVFLXA	30.202106	-83.131093	Round 2	Year 2
121079502013210	0336	210336	INTRFLPO	29.678372	-81.84857	Round 2	Year 2
121079502013120	0336	210336	FLRHFLU0	29.689588	-81.868327	Round 2	Year 2
120231109042070	0336	210336	FTWHFLXA	29.939759	-82.727104	Round 2	Year 2
120890504002008	0336	210336	HLRDFLU0	30.75745	-81.983481	Round 2	Year 2
121219705002118	0336	210336	WLBRFLU0	30.094203	-82.816877	Round 2	Year 2
121079502013144	0336	210336	INTRFLU0	29.679038	-81.873853	Round 2	Year 2
120231109042031	0336	210336	FTWHFLU0	29.96953	-82.677821	Round 2	Year 2
120890504002041	0336	210336	HLRDFLU0	30.755522	-81.97613	Round 2	Year 2
120231109042024	0336	210336	FTWHFLU0	29.963476	-82.688775	Round 2	Year 2
120010018063062	0336	210336	ALCHFLU3	29.74395	-82.514072	Round 2	Year 2
120231109042031	0336	210336	FTWHFLU1	29.942212	-82.692041	Round 2	Year 2
120010019085054	0336	210336	BRKRFLU0	29.780531	-82.283148	Round 2	Year 2
120010020001020	0336	210336	MLRSFLU0	29.70058	-82.110511	Round 2	Year 2
120231109042069	0336	210336	FTWHFLU1	29.957608	-82.721462	Round 2	Year 2
120231109042070	0336	210336	FTWHFLU2	29.94548	-82.744511	Round 2	Year 2
120231109042005	0336	210336	FTWHFLU0	29.989978	-82.703858	Round 2	Year 2
121219705002026	0336	210336	WLBRFLU0	30.177149	-82.870505	Round 2	Year 2
120010019071064	0336	210336	WALDFLU0	29.719785	-82.139328	Round 2	Year 2
120010019083034	0336	210336	ALCHFLU0	29.792754	-82.378048	Round 2	Year 2
120231109042031	0336	210336	FTWHFLU0	29.96991	-82.671341	Round 2	Year 2
120231109042031	0336	210336	FTWHFLU0	29.948106	-82.66281	Round 2	Year 2

Please use this tab to report Geocoded Information.

Census block information (Federal Information Processing Standard (FIPS) code)	NECA assigned operating company code (OCN)	Study Area Code (SAC)	Common Language Location Identifier (CLLI) code	Latitude (to six decimal places)	Longitude (to six decimal places)	CAF Phase I - Round 1 or Round 2	Indicating whether you are reporting Year 2 or Year 3 (please report each year separately)
120231109042031	0336	210336	FTWHFLU0	29.944592	-82.663243	Round 2	Year 2
121079502013130	0336	210336	INTRFLU2	29.685917	-81.873738	Round 2	Year 2
120231109042031	0336	210336	FTWHFLU0	29.93789	-82.660081	Round 2	Year 2
120231109042070	0336	210336	FTWHFLU1	29.953756	-82.746302	Round 2	Year 2
120231109042024	0336	210336	FTWHFLU0	29.96377	-82.685281	Round 2	Year 2
120010018015058	0336	210336	ALCHFLU0	29.842042	-82.458811	Round 2	Year 2
120231109042031	0336	210336	FTWHFLU0	29.959069	-82.674331	Round 2	Year 2
120231109042024	0336	210336	FTWHFLU0	29.972956	-82.683086	Round 2	Year 2
121219705002026	0336	210336	WLBFLU0	30.176985	-82.878853	Round 2	Year 2
120010022011004	0336	210336	ALCHFLU0	29.724186	-82.560458	Round 2	Year 2
120010019072122	0336	210336	WALDFLU0	29.74484	-82.148081	Round 2	Year 2
120231109042031	0336	210336	FTWHFLU0	29.96518	-82.669001	Round 2	Year 2
120890504002062	0336	210336	HLRDFLRA	30.717409	-82.009463	Round 2	Year 2
121079502011037	0336	210336	FLRHFLU0	29.69003	-81.873891	Round 2	Year 2
121079502013158	0336	210336	INTRFLU2	29.683128	-81.860855	Round 2	Year 2
121219705002026	0336	210336	WLBFLU0	30.176703	-82.878376	Round 2	Year 2
120010018015058	0336	210336	ALCHFLU0	29.84987	-82.456801	Round 2	Year 2
121219706001052	0336	210336	BRFRFLU0	30.066445	-82.808407	Round 2	Year 2
120890504002008	0336	210336	HLRDFLU0	30.757466	-81.982819	Round 2	Year 2
120231109042031	0336	210336	FTWHFLU0	29.940508	-82.665202	Round 2	Year 2
120890504004074	0336	210336	HLRDFLPO	30.6422	-81.903611	Round 2	Year 2
120010018015058	0336	210336	ALCHFLPO	29.858463	-82.439849	Round 2	Year 2
120010022011004	0336	210336	ALCHFLU0	29.727299	-82.571597	Round 2	Year 2
121079502013159	0336	210336	INTRFLU2	29.685723	-81.860234	Round 2	Year 2
120010019071023	0336	210336	WALDFLU0	29.759557	-82.109358	Round 2	Year 2
120010019083034	0336	210336	ALCHFLU0	29.792234	-82.380937	Round 2	Year 2
120010018015058	0336	210336	ALCHFLPO	29.8585	-82.442567	Round 2	Year 2
120010019083048	0336	210336	ALCHFLU0	29.78457	-82.372871	Round 2	Year 2
121079502013159	0336	210336	INTRFLU2	29.682608	-81.859878	Round 2	Year 2
120890504002008	0336	210336	HLRDFLU0	30.750351	-81.995605	Round 2	Year 2
120231109042067	0336	210336	FTWHFLU0	29.940957	-82.661422	Round 2	Year 2
121219705001013	0336	210336	WLBFLU1	30.294224	-82.799126	Round 2	Year 2
121219703023059	0336	210336	LRVFLU0	30.199077	-83.131557	Round 2	Year 2
120231109042031	0336	210336	FTWHFLU0	29.953689	-82.687786	Round 2	Year 2
120010022011004	0336	210336	ALCHFLU0	29.725727	-82.569663	Round 2	Year 2
121219706001052	0336	210336	WLBFLPO	30.073825	-82.796052	Round 2	Year 2
120890504002068	0336	210336	HLRDFLRA	30.717661	-82.009272	Round 2	Year 2
120231109042031	0336	210336	FTWHFLU0	29.97145	-82.672681	Round 2	Year 2
120231109042025	0336	210336	FTWHFLU0	29.967718	-82.688657	Round 2	Year 2
121079502013161	0336	210336	INTRFLU2	29.68402	-81.858411	Round 2	Year 2
120231109042069	0336	210336	FTWHFLXA	29.937863	-82.71384	Round 2	Year 2

Please use this tab to report Geocoded Information.

Census block information (Federal Information Processing Standard (FIPS) code)	NECA assigned operating company code (OCN)	Study Area Code (SAC)	Common Language Location Identifier (CLLI) code	Latitude (to six decimal places)	Longitude (to six decimal places)	CAF Phase I - Round 1 or Round 2	Indicating whether you are reporting Year 2 or Year 3 (please report each year separately)
120679601002110	0336	210336	MAYOFLPO	30.08914	-83.223808	Round 2	Year 2
120231109042024	0336	210336	FTWHFLU0	29.963181	-82.690925	Round 2	Year 2
121219705002026	0336	210336	WLBRFLU0	30.165456	-82.878598	Round 2	Year 2
120890504002041	0336	210336	HLRDFLU0	30.750356	-81.982072	Round 2	Year 2
120010018063088	0336	210336	ALCHFLU0	29.734163	-82.581982	Round 2	Year 2
120010019072112	0336	210336	WALDFLU0	29.715701	-82.150421	Round 2	Year 2
120231109042070	0336	210336	FTWHFLU0	29.937287	-82.726677	Round 2	Year 2
121079502013073	0336	210336	FLRHFLU0	29.689496	-81.847809	Round 2	Year 2
120010022011004	0336	210336	ALCHFLU0	29.713047	-82.567459	Round 2	Year 2
120010018063074	0336	210336	ALCHFLU3	29.74963	-82.507609	Round 2	Year 2
120231109042005	0336	210336	FTWHFLU0	29.997928	-82.688598	Round 2	Year 2
120231109042031	0336	210336	FTWHFLPO	29.944553	-82.65543	Round 2	Year 2
121219706001052	0336	210336	BRFRFLU0	30.066228	-82.811878	Round 2	Year 2
120231102023063	0336	210336	WHSPFLU0	30.294097	-82.707869	Round 2	Year 2
120890504002041	0336	210336	HLRDFLU1	30.728667	-81.970688	Round 2	Year 2
120231109042031	0336	210336	FTWHFLPO	29.9518	-82.662747	Round 2	Year 2
120231109042031	0336	210336	FTWHFLU0	29.96867	-82.674741	Round 2	Year 2
121079502013041	0336	210336	FLRHFLU0	29.700178	-81.846388	Round 2	Year 2
120231109042024	0336	210336	FTWHFLU0	29.950529	-82.690925	Round 2	Year 2
121219705001014	0336	210336	WLBRFLU1	30.305533	-82.819861	Round 2	Year 2
120231109042024	0336	210336	FTWHFLU1	29.985073	-82.706569	Round 2	Year 2
121219705002026	0336	210336	WLBRFLPO	30.172978	-82.893188	Round 2	Year 2
121219703023059	0336	210336	LRVLFLU0	30.199067	-83.133719	Round 2	Year 2
120231102023066	0336	210336	WHSPFLU0	30.29643	-82.707821	Round 2	Year 2
120479601003007	0336	210336	JNGSFLPO	30.59657	-83.040281	Round 2	Year 2
120010018015058	0336	210336	ALCHFLU3	29.81769	-82.466921	Round 2	Year 2
121079502023028	0336	210336	FLRHFLU0	29.736234	-81.849559	Round 2	Year 2
120231109042031	0336	210336	FTWHFLPO	29.951774	-82.663406	Round 2	Year 2
120010022011004	0336	210336	ALCHFLU0	29.72428	-82.560458	Round 2	Year 2
121219705002140	0336	210336	WLBRFLU0	30.084299	-82.819801	Round 2	Year 2
120890504004081	0336	210336	HLRDFLU0	30.64382	-81.947792	Round 2	Year 2
120010022011004	0336	210336	ALCHFLU0	29.726196	-82.560111	Round 2	Year 2
120010022011004	0336	210336	ALCHFLU0	29.72116	-82.573662	Round 2	Year 2
120231109042070	0336	210336	FTWHFLU1	29.95401	-82.740281	Round 2	Year 2
120231109042076	0336	210336	FTWHFLU1	29.970157	-82.735677	Round 2	Year 2
121079502013121	0336	210336	FLRHFLU0	29.689847	-81.86876	Round 2	Year 2
121079502013230	0336	210336	INTRFLU0	29.674008	-81.856485	Round 2	Year 2
120231109042070	0336	210336	FTWHFLU2	29.94273	-82.738271	Round 2	Year 2
120010022011004	0336	210336	ALCHFLU0	29.712757	-82.558459	Round 2	Year 2
120010019072122	0336	210336	WALDFLU0	29.74145	-82.148081	Round 2	Year 2
121219705002118	0336	210336	WLBRFLU0	30.088574	-82.804836	Round 2	Year 2

Please use this tab to report Geocoded Information.

Census block information (Federal Information Processing Standard (FIPS) code)	NECA assigned operating company code (OCN)	Study Area Code (SAC)	Common Language Location Identifier (CLLI) code	Latitude (to six decimal places)	Longitude (to six decimal places)	CAF Phase I - Round 1 or Round 2	Indicating whether you are reporting Year 2 or Year 3 (please report each year separately)
120890504001045	0336	210336	HLRDFLU0	30.784328	-81.968637	Round 2	Year 2
120231109042031	0336	210336	FTWHFLU0	29.947953	-82.660835	Round 2	Year 2
121079502013241	0336	210336	INTRFLU0	29.666537	-81.860392	Round 2	Year 2
121079502013120	0336	210336	INTRFLU0	29.687646	-81.868583	Round 2	Year 2
120231109042070	0336	210336	FTWHFLXA	29.934442	-82.730451	Round 2	Year 2
120890504002041	0336	210336	HLRDFLU0	30.750376	-81.97752	Round 2	Year 2
120890504002008	0336	210336	HLRDFLU0	30.75537	-81.984771	Round 2	Year 2
120231103001291	0336	210336	WHSPFLU0	30.315842	-82.700491	Round 2	Year 2
120231109042070	0336	210336	FTWHFLXA	29.939725	-82.728257	Round 2	Year 2
120890504001074	0336	210336	HLRDFLU1	30.747009	-81.92107	Round 2	Year 2
120890504002041	0336	210336	HLRDFLU0	30.755609	-81.9833	Round 2	Year 2
120890504002008	0336	210336	HLRDFLU0	30.7491	-81.997611	Round 2	Year 2
120231109042011	0336	210336	FTWHFLU0	29.988001	-82.681202	Round 2	Year 2
121219705001011	0336	210336	WLBFLU1	30.297836	-82.797456	Round 2	Year 2
120231109042076	0336	210336	FTWHFLU1	29.965698	-82.727197	Round 2	Year 2
120010018063062	0336	210336	ALCHFLU3	29.74421	-82.506372	Round 2	Year 2
120679602001038	0336	210336	MAYOFLPO	30.04833	-83.082945	Round 2	Year 2
120231109042031	0336	210336	FTWHFLU0	29.938032	-82.651021	Round 2	Year 2
120231109042070	0336	210336	FTWHFLXA	29.93656	-82.727611	Round 2	Year 2
120231102023066	0336	210336	WHSPFLU0	30.29442	-82.706675	Round 2	Year 2
120010022011004	0336	210336	ALCHFLU0	29.72428	-82.560142	Round 2	Year 2
121079502013243	0336	210336	INTRFLU0	29.67048	-81.860841	Round 2	Year 2
121079502013049	0336	210336	FLRHFLU0	29.70318	-81.853911	Round 2	Year 2
121079502013159	0336	210336	INTRFLU2	29.68502	-81.860715	Round 2	Year 2
120890504002041	0336	210336	HLRDFLU0	30.744074	-81.979354	Round 2	Year 2
120010018015058	0336	210336	ALCHFLU0	29.82716	-82.456511	Round 2	Year 2
120010022011004	0336	210336	ALCHFLU0	29.725456	-82.56949	Round 2	Year 2
121079502013260	0336	210336	INTRFLU0	29.67252	-81.873201	Round 2	Year 2
120010022011006	0336	210336	ALCHFLU0	29.713187	-82.573971	Round 2	Year 2
120231109042053	0336	210336	FTWHFLU1	29.959913	-82.725764	Round 2	Year 2
121079502013049	0336	210336	FLRHFLU0	29.701386	-81.853388	Round 2	Year 2
121219705002120	0336	210336	WLBFLU0	30.083107	-82.807748	Round 2	Year 2
120231109042024	0336	210336	FTWHFLU1	29.984977	-82.707192	Round 2	Year 2
120231109042005	0336	210336	FTWHFLU0	29.996273	-82.69702	Round 2	Year 2
121079502013163	0336	210336	INTRFLU2	29.685817	-81.857609	Round 2	Year 2
120231109042067	0336	210336	FTWHFLU1	29.941257	-82.701364	Round 2	Year 2
121219705001076	0336	210336	WLBFLPO	30.261094	-82.842368	Round 2	Year 2
120231109042070	0336	210336	FTWHFLXA	29.94984	-82.727281	Round 2	Year 2
120890504004074	0336	210336	HLRDFLPO	30.647113	-81.914142	Round 2	Year 2
121219703024034	0336	210336	LRVFLU0	30.18347	-83.198129	Round 2	Year 2
120231109042031	0336	210336	FTWHFLU0	29.94896	-82.661181	Round 2	Year 2

Please use this tab to report Geocoded Information.

Census block information (Federal Information Processing Standard (FIPS) code)	NECA assigned operating company code (OCN)	Study Area Code (SAC)	Common Language Location Identifier (CLLI) code	Latitude (to six decimal places)	Longitude (to six decimal places)	CAF Phase I - Round 1 or Round 2	Indicating whether you are reporting Year 2 or Year 3 (please report each year separately)
120890504002041	0336	210336	HLRDFLU0	30.742165	-81.97841	Round 2	Year 2
120890504002008	0336	210336	HLRDFLU0	30.735779	-81.990478	Round 2	Year 2
120010018063071	0336	210336	ALCHFLU0	29.755199	-82.529492	Round 2	Year 2
121079502013260	0336	210336	INTRFLU0	29.672643	-81.872295	Round 2	Year 2
121219705002118	0336	210336	WLBFRFLP0	30.08447	-82.794988	Round 2	Year 2
120010019081000	0336	210336	BRKRFLU0	29.860453	-82.34128	Round 2	Year 2
121219705002120	0336	210336	WLBFRFLU0	30.079399	-82.805918	Round 2	Year 2
120890504004074	0336	210336	HLRDFLPO	30.643767	-81.903182	Round 2	Year 2
120231109042031	0336	210336	FTWHFLU0	29.93795	-82.661371	Round 2	Year 2
120010019071022	0336	210336	WALDFLU0	29.75958	-82.097991	Round 2	Year 2
120890504002041	0336	210336	HLRDFLU0	30.756646	-81.983088	Round 2	Year 2
120010019083034	0336	210336	ALCHFLU0	29.792673	-82.377464	Round 2	Year 2
120231109042031	0336	210336	FTWHFLU0	29.970465	-82.682831	Round 2	Year 2
121079502013060	0336	210336	FLRHFLU0	29.695883	-81.85532	Round 2	Year 2
121079502013205	0336	210336	INTRFLPO	29.683991	-81.847974	Round 2	Year 2
120890504001045	0336	210336	HLRDFLU0	30.780495	-81.967175	Round 2	Year 2
120010019081000	0336	210336	BRKRFLPO	29.853617	-82.315045	Round 2	Year 2
120010018015058	0336	210336	ALCHFLU3	29.8132	-82.465891	Round 2	Year 2
120231109042069	0336	210336	FTWHFLXA	29.945704	-82.726202	Round 2	Year 2
121219705002140	0336	210336	WLBFRFLU0	30.084882	-82.816978	Round 2	Year 2
120231109042031	0336	210336	FTWHFLU0	29.973061	-82.683102	Round 2	Year 2
120010018063063	0336	210336	ALCHFLU0	29.756477	-82.514406	Round 2	Year 2
121219706001052	0336	210336	BRFRFLU0	30.066351	-82.812497	Round 2	Year 2
120010022011004	0336	210336	ALCHFLU0	29.855048	-82.413347	Round 2	Year 2
120890504002008	0336	210336	HLRDFLU0	30.74938	-81.986971	Round 2	Year 2
120010018063062	0336	210336	ALCHFLU3	29.74847	-82.501921	Round 2	Year 2
120231109042024	0336	210336	FTWHFLU0	29.968226	-82.688035	Round 2	Year 2
120890504004081	0336	210336	HLRDFLU0	30.644271	-81.947472	Round 2	Year 2
120231109042031	0336	210336	FTWHFLU0	29.969807	-82.671045	Round 2	Year 2
121219706001052	0336	210336	BRFRFLU0	30.066329	-82.814089	Round 2	Year 2
121079502013266	0336	210336	INTRFLU0	29.66817	-81.868301	Round 2	Year 2
121219705002149	0336	210336	WLBFRFLU0	30.0845	-82.807983	Round 2	Year 2
121219705001059	0336	210336	WLBFRFLP0	30.261755	-82.847612	Round 2	Year 2
120010018063088	0336	210336	ALCHFLU0	29.732013	-82.581863	Round 2	Year 2
120010018063071	0336	210336	ALCHFLU0	29.756223	-82.517903	Round 2	Year 2
120890504001045	0336	210336	HLRDFLU0	30.784328	-81.968637	Round 2	Year 2
121079502013180	0336	210336	INTRFLU2	29.67863	-81.865492	Round 2	Year 2
120010020001020	0336	210336	MLRSFLU0	29.71261	-82.118161	Round 2	Year 2
120890504002008	0336	210336	HLRDFLU0	30.736124	-81.990361	Round 2	Year 2
120231102023064	0336	210336	WHSPFLU0	30.296796	-82.709021	Round 2	Year 2
121219706001052	0336	210336	BRFRFLU0	30.066315	-82.809975	Round 2	Year 2

Please use this tab to report Geocoded Information.

Census block information (Federal Information Processing Standard (FIPS) code)	NECA assigned operating company code (OCN)	Study Area Code (SAC)	Common Language Location Identifier (CLLI) code	Latitude (to six decimal places)	Longitude (to six decimal places)	CAF Phase I - Round 1 or Round 2	Indicating whether you are reporting Year 2 or Year 3 (please report each year separately)
120010022012013	0336	210336	ALCHFLU0	29.71944	-82.551471	Round 2	Year 2
120231109042070	0336	210336	FTWHFLXA	29.936	-82.726447	Round 2	Year 2
120231109042031	0336	210336	FTWHFLU0	29.97632	-82.682241	Round 2	Year 2
120010019071060	0336	210336	WALDFLU0	29.720055	-82.139422	Round 2	Year 2
120231109042031	0336	210336	FTWHFLU0	29.97452	-82.682321	Round 2	Year 2
120231102023008	0336	210336	WHSPFLU0	30.31446	-82.714371	Round 2	Year 2
120010022011004	0336	210336	ALCHFLU0	29.727295	-82.567187	Round 2	Year 2
120010019081000	0336	210336	BRKRFLU0	29.859353	-82.339975	Round 2	Year 2
120231109042070	0336	210336	FTWHFLU1	29.954567	-82.750121	Round 2	Year 2
120010018015058	0336	210336	ALCHFLU0	29.84462	-82.453881	Round 2	Year 2
120010018015058	0336	210336	ALCHFLU3	29.81753	-82.466891	Round 2	Year 2
120890504001045	0336	210336	HLRDFLU0	30.779928	-81.967532	Round 2	Year 2
121079502013116	0336	210336	FLRHFLU0	29.687832	-81.863829	Round 2	Year 2
120231109042024	0336	210336	FTWHFLU1	29.96074	-82.706851	Round 2	Year 2
120231109042070	0336	210336	FTWHFLXA	29.941748	-82.729412	Round 2	Year 2
121079502013266	0336	210336	INTRFLU0	29.6682	-81.867781	Round 2	Year 2
120231109042031	0336	210336	FTWHFLU0	29.946812	-82.661413	Round 2	Year 2
120890504002041	0336	210336	HLRDFLU0	30.756236	-81.983222	Round 2	Year 2
120679602003460	0336	210336	MAYOFLU0	29.917771	-83.266871	Round 2	Year 2
121079502013129	0336	210336	FLRHFLU0	29.68914	-81.869401	Round 2	Year 2
120890504002008	0336	210336	HLRDFLU0	30.755399	-81.983854	Round 2	Year 2
120231109042024	0336	210336	FTWHFLU1	29.95607	-82.711171	Round 2	Year 2
120231109042031	0336	210336	FTWHFLU0	29.97156	-82.668511	Round 2	Year 2
121219703024034	0336	210336	LRVLFLU0	30.187687	-83.211551	Round 2	Year 2
120231109042031	0336	210336	FTWHFLU0	29.957054	-82.680795	Round 2	Year 2
120010019072122	0336	210336	WALDFLU0	29.73068	-82.144451	Round 2	Year 2
120010018015058	0336	210336	ALCHFLU0	29.827946	-82.464895	Round 2	Year 2
120479601003009	0336	210336	JNGSFLU0	30.60078	-83.014357	Round 2	Year 2
120890504002008	0336	210336	HLRDFLU0	30.738185	-81.989661	Round 2	Year 2
121079502013073	0336	210336	FLRHFLU0	29.689683	-81.847677	Round 2	Year 2
120010018015058	0336	210336	ALCHFLU3	29.82038	-82.456871	Round 2	Year 2
120231109042031	0336	210336	FTWHFLU0	29.96938	-82.678649	Round 2	Year 2
120231109042005	0336	210336	FTWHFLU0	29.99769	-82.698761	Round 2	Year 2
120010019071064	0336	210336	WALDFLU0	29.719013	-82.138825	Round 2	Year 2
120479602003082	0336	210336	JNGSFLU0	30.573789	-83.207292	Round 2	Year 2
120010018063071	0336	210336	ALCHFLU0	29.748226	-82.51448	Round 2	Year 2
121079502013166	0336	210336	INTRFLU2	29.68301	-81.861941	Round 2	Year 2
120231109042031	0336	210336	FTWHFLU0	29.94886	-82.665421	Round 2	Year 2
120010018063088	0336	210336	ALCHFLU0	29.727543	-82.581877	Round 2	Year 2
121079502013244	0336	210336	INTRFLU0	29.670647	-81.862422	Round 2	Year 2
121079502013158	0336	210336	INTRFLU2	29.682234	-81.861545	Round 2	Year 2

Please use this tab to report Geocoded Information.

Census block information (Federal Information Processing Standard (FIPS) code)	NECA assigned operating company code (OCN)	Study Area Code (SAC)	Common Language Location Identifier (CLLI) code	Latitude (to six decimal places)	Longitude (to six decimal places)	CAF Phase I - Round 1 or Round 2	Indicating whether you are reporting Year 2 or Year 3 (please report each year separately)
120010018141004	0336	210336	ALCHFLRB	29.765192	-82.411554	Round 2	Year 2
121219705001013	0336	210336	WLBFLU1	30.293563	-82.799606	Round 2	Year 2
120010019071060	0336	210336	WALDFLU0	29.723868	-82.140949	Round 2	Year 2
120010018063063	0336	210336	ALCHFLU0	29.756493	-82.517185	Round 2	Year 2
120010022012013	0336	210336	ALCHFLU0	29.717397	-82.553763	Round 2	Year 2
121079502013068	0336	210336	FLRHFLU0	29.693651	-81.850007	Round 2	Year 2
120010018063088	0336	210336	ALCHFLU0	29.730234	-82.558156	Round 2	Year 2
120010018015058	0336	210336	ALCHFLU3	29.811607	-82.468713	Round 2	Year 2
120231102023008	0336	210336	WHSPFLU0	30.315837	-82.70509	Round 2	Year 2
121079502013260	0336	210336	INTRFLU0	29.672643	-81.872375	Round 2	Year 2
120231109042031	0336	210336	FTWHFLU0	29.97665	-82.680758	Round 2	Year 2
120231109042053	0336	210336	FTWHFLU1	29.96373	-82.726422	Round 2	Year 2
120010022012012	0336	210336	ALCHFLU0	29.71233	-82.553191	Round 2	Year 2
121219705002125	0336	210336	WLBFLU0	30.093705	-82.819772	Round 2	Year 2
120010018063063	0336	210336	ALCHFLXA	29.760064	-82.510375	Round 2	Year 2
120010019071022	0336	210336	WALDFLU0	29.758847	-82.098245	Round 2	Year 2
120010018063074	0336	210336	ALCHFLU3	29.7507	-82.507431	Round 2	Year 2
121219705001014	0336	210336	WLBFLU1	30.302681	-82.818429	Round 2	Year 2
120231109042076	0336	210336	FTWHFLU1	29.97594	-82.732476	Round 2	Year 2
121219705001025	0336	210336	WLBFLU1	30.29441	-82.798881	Round 2	Year 2
121079502013259	0336	210336	INTRFLU0	29.67334	-81.873681	Round 2	Year 2
120010019083034	0336	210336	ALCHFLU0	29.792777	-82.378716	Round 2	Year 2
120010018015058	0336	210336	ALCHFLU0	29.830386	-82.462667	Round 2	Year 2
121219703024034	0336	210336	LRVFLU0	30.187603	-83.209488	Round 2	Year 2
120010018063071	0336	210336	ALCHFLU0	29.756277	-82.527414	Round 2	Year 2
121079502013212	0336	210336	INTRFLPO	29.67699	-81.849401	Round 2	Year 2
120890504004087	0336	210336	HLRDFLXA	30.686109	-81.929135	Round 2	Year 2
120890504002041	0336	210336	HLRDFLU0	30.749102	-81.981864	Round 2	Year 2
120010018063063	0336	210336	ALCHFLU0	29.756483	-82.515435	Round 2	Year 2
120231109042070	0336	210336	FTWHFLU1	29.964739	-82.733993	Round 2	Year 2
120231109042070	0336	210336	FTWHFLXA	29.934791	-82.729645	Round 2	Year 2
120231102023008	0336	210336	WHSPFLU0	30.31446	-82.714371	Round 2	Year 2
120890504002008	0336	210336	HLRDFLU0	30.734308	-81.993048	Round 2	Year 2
120231109042067	0336	210336	FTWHFLXA	29.939101	-82.713605	Round 2	Year 2
120231109042024	0336	210336	FTWHFLU0	29.974824	-82.68957	Round 2	Year 2
120890504002008	0336	210336	HLRDFLU0	30.75168	-81.986401	Round 2	Year 2
120890504001074	0336	210336	HLRDFLU1	30.75133	-81.922179	Round 2	Year 2
120010018063074	0336	210336	ALCHFLU3	29.750764	-82.508172	Round 2	Year 2
120231109042031	0336	210336	FTWHFLU0	29.966052	-82.676074	Round 2	Year 2
121219705002026	0336	210336	WLBFLU0	30.182618	-82.872549	Round 2	Year 2
120010018015058	0336	210336	ALCHFLU3	29.812779	-82.465774	Round 2	Year 2

Please use this tab to report Geocoded Information.

Census block information (Federal Information Processing Standard (FIPS) code)	NECA assigned operating company code (OCN)	Study Area Code (SAC)	Common Language Location Identifier (CLLI) code	Latitude (to six decimal places)	Longitude (to six decimal places)	CAF Phase I - Round 1 or Round 2	Indicating whether you are reporting Year 2 or Year 3 (please report each year separately)
120010018063062	0336	210336	ALCHFLU3	29.741736	-82.51283	Round 2	Year 2
121219705002140	0336	210336	WLBRFLU0	30.082638	-82.819649	Round 2	Year 2
120479601003041	0336	210336	JSPRFLU1	30.52707	-83.031141	Round 2	Year 2
120010019083048	0336	210336	ALCHFLU0	29.792254	-82.380882	Round 2	Year 2
120010018011013	0336	210336	ALCHFLU3	29.814777	-82.493899	Round 2	Year 2
120890504002062	0336	210336	HLRDFLRA	30.72092	-82.00965	Round 2	Year 2
121079502011037	0336	210336	FLRHFLU0	29.689344	-81.874378	Round 2	Year 2
120231109042067	0336	210336	FTWHFLU1	29.946317	-82.698493	Round 2	Year 2
121219705002026	0336	210336	WLBRFLP0	30.173005	-82.892574	Round 2	Year 2
120010022011004	0336	210336	ALCHFLU0	29.725737	-82.569159	Round 2	Year 2
120890504002008	0336	210336	HLRDFLU0	30.75114	-81.987621	Round 2	Year 2
121079502013188	0336	210336	INTRFLU0	29.67515	-81.861221	Round 2	Year 2
121079502013120	0336	210336	FLRHFLU0	29.686693	-81.86857	Round 2	Year 2
121079502013204	0336	210336	INTRFLP0	29.68381	-81.850019	Round 2	Year 2
121079502013060	0336	210336	FLRHFLU0	29.69265	-81.855276	Round 2	Year 2
120479601003041	0336	210336	JSPRFLP1	30.54014	-83.025201	Round 2	Year 2
121079502013079	0336	210336	FLRHFLU0	29.693046	-81.852981	Round 2	Year 2
120010019071019	0336	210336	WALDFLU0	29.758568	-82.099987	Round 2	Year 2
120231109042070	0336	210336	FTWHFLXA	29.94206	-82.726511	Round 2	Year 2
120231109042031	0336	210336	FTWHFLU0	29.96875	-82.671611	Round 2	Year 2
121219705002142	0336	210336	WLBRFLU0	30.087473	-82.816702	Round 2	Year 2
120231102023008	0336	210336	WHSPFLU0	30.31383	-82.713481	Round 2	Year 2
120231102023008	0336	210336	WHSPFLU0	30.31609	-82.707981	Round 2	Year 2
120231102023064	0336	210336	WHSPFLU0	30.29648	-82.709301	Round 2	Year 2
121079502013174	0336	210336	INTRFLU2	29.678337	-81.869471	Round 2	Year 2
120010019071012	0336	210336	WALDFLU0	29.760006	-82.101016	Round 2	Year 2
120890504002008	0336	210336	HLRDFLU0	30.75256	-82.001031	Round 2	Year 2
120231109042031	0336	210336	FTWHFLU0	29.97647	-82.670341	Round 2	Year 2
120231102023065	0336	210336	WHSPFLU0	30.29452	-82.708081	Round 2	Year 2
120010018015058	0336	210336	ALCHFLU3	29.811753	-82.472698	Round 2	Year 2
121219705001013	0336	210336	WLBRFLU1	30.293486	-82.80125	Round 2	Year 2
121219705002118	0336	210336	WLBRFLU0	30.094313	-82.806142	Round 2	Year 2
120010020001020	0336	210336	MLRSFLU0	29.698239	-82.104123	Round 2	Year 2
120890504004081	0336	210336	HLRDFLU0	30.642785	-81.941368	Round 2	Year 2
120890504004074	0336	210336	HLRDFLPO	30.64436	-81.914681	Round 2	Year 2
120231109042076	0336	210336	FTWHFLU1	29.975857	-82.730973	Round 2	Year 2
121079502013129	0336	210336	FLRHFLU0	29.68661	-81.868885	Round 2	Year 2
120010019072122	0336	210336	WALDFLU0	29.73624	-82.143051	Round 2	Year 2
120010022011004	0336	210336	ALCHFLU0	29.725462	-82.569193	Round 2	Year 2
120010018063063	0336	210336	ALCHFLU0	29.756429	-82.510585	Round 2	Year 2
120231109042005	0336	210336	FTWHFLU0	29.99338	-82.708521	Round 2	Year 2

Please use this tab to report Geocoded Information.

Census block information (Federal Information Processing Standard (FIPS) code)	NECA assigned operating company code (OCN)	Study Area Code (SAC)	Common Language Location Identifier (CLLI) code	Latitude (to six decimal places)	Longitude (to six decimal places)	CAF Phase I - Round 1 or Round 2	Indicating whether you are reporting Year 2 or Year 3 (please report each year separately)
121079502013079	0336	210336	FLRHFLU0	29.693286	-81.852986	Round 2	Year 2
120231109042031	0336	210336	FTWHFLU0	29.966047	-82.677024	Round 2	Year 2
120890504001045	0336	210336	HLRDFLU1	30.79635	-81.936861	Round 2	Year 2
120010018063071	0336	210336	ALCHFLU3	29.746934	-82.525014	Round 2	Year 2
120010019071060	0336	210336	WALDFLU0	29.72133	-82.138741	Round 2	Year 2
121079502013202	0336	210336	INTRFLP0	29.68058	-81.850011	Round 2	Year 2
120010018015058	0336	210336	ALCHFLU3	29.81753	-82.466891	Round 2	Year 2
120010018015058	0336	210336	ALCHFLU0	29.827924	-82.46513	Round 2	Year 2
120010018063071	0336	210336	ALCHFLU3	29.745748	-82.524983	Round 2	Year 2
121219705001059	0336	210336	WLBFRFLP0	30.265844	-82.853076	Round 2	Year 2
120010019083034	0336	210336	ALCHFLU0	29.796664	-82.37267	Round 2	Year 2
120231102023008	0336	210336	WHSPFLU0	30.31415	-82.714531	Round 2	Year 2
120890504002041	0336	210336	HLRDFLU0	30.752778	-81.981903	Round 2	Year 2
120010018015058	0336	210336	ALCHFLP0	29.856726	-82.438815	Round 2	Year 2
120010019071023	0336	210336	WALDFLU0	29.748253	-82.103606	Round 2	Year 2
120010019071060	0336	210336	WALDFLU0	29.720023	-82.140168	Round 2	Year 2
121219705001059	0336	210336	WLBFRFLP0	30.265838	-82.85301	Round 2	Year 2
120231109042031	0336	210336	FTWHFLU0	29.961121	-82.674348	Round 2	Year 2
120231109042070	0336	210336	FTWHFLXA	29.937153	-82.727977	Round 2	Year 2
120231102023066	0336	210336	WHSPFLU0	30.296404	-82.708243	Round 2	Year 2
120010019071023	0336	210336	WALDFLU0	29.759614	-82.105767	Round 2	Year 2
120231102023065	0336	210336	WHSPFLU0	30.29587	-82.708551	Round 2	Year 2
120231109042024	0336	210336	FTWHFLU0	29.976006	-82.690438	Round 2	Year 2
121079502013024	0336	210336	FLRHFLU0	29.70366	-81.862081	Round 2	Year 2
120679602003460	0336	210336	MAYOFLU0	29.919307	-83.268375	Round 2	Year 2
120231102023000	0336	210336	WHSPFLU0	30.31318	-82.712481	Round 2	Year 2
120231109042031	0336	210336	FTWHFLU0	29.96871	-82.673181	Round 2	Year 2
120010018015058	0336	210336	ALCHFLU0	29.8227	-82.469461	Round 2	Year 2
121079502013159	0336	210336	INTRFLU2	29.681901	-81.860532	Round 2	Year 2
121079502013151	0336	210336	INTRFLU2	29.68298	-81.870291	Round 2	Year 2
120890504001045	0336	210336	HLRDFLU0	30.784328	-81.968637	Round 2	Year 2
121079502013266	0336	210336	INTRFLU0	29.66777	-81.867831	Round 2	Year 2
121219706001052	0336	210336	BRFRFLU0	30.066466	-82.806006	Round 2	Year 2
120010022011004	0336	210336	ALCHFLU0	29.712757	-82.558459	Round 2	Year 2
120010018015058	0336	210336	ALCHFLU0	29.823757	-82.47154	Round 2	Year 2
120010018015058	0336	210336	ALCHFLU0	29.843721	-82.452064	Round 2	Year 2
121079502013120	0336	210336	FLRHFLU0	29.689593	-81.868184	Round 2	Year 2
120010022011006	0336	210336	ALCHFLU0	29.713654	-82.590783	Round 2	Year 2
120010018015058	0336	210336	ALCHFLU3	29.81784	-82.457391	Round 2	Year 2
120231109042069	0336	210336	FTWHFLXA	29.95669	-82.725101	Round 2	Year 2
121219703023059	0336	210336	LRVFLXA	30.202403	-83.134919	Round 2	Year 2

Please use this tab to report Geocoded Information.

Census block information (Federal Information Processing Standard (FIPS) code)	NECA assigned operating company code (OCN)	Study Area Code (SAC)	Common Language Location Identifier (CLLI) code	Latitude (to six decimal places)	Longitude (to six decimal places)	CAF Phase I - Round 1 or Round 2	Indicating whether you are reporting Year 2 or Year 3 (please report each year separately)
120890504004082	0336	210336	HLRDFLU0	30.64258	-81.934061	Round 2	Year 2
120010022012013	0336	210336	ALCHFLU0	29.71367	-82.551311	Round 2	Year 2
121219705001014	0336	210336	WLBRFLU1	30.305729	-82.807208	Round 2	Year 2
120231109042076	0336	210336	FTWHFLU1	29.971123	-82.741524	Round 2	Year 2
121219706001052	0336	210336	WLBRFLP0	30.073701	-82.803876	Round 2	Year 2
120010022012013	0336	210336	ALCHFLU0	29.71323	-82.556161	Round 2	Year 2
120231109042070	0336	210336	FTWHFLXA	29.937274	-82.729377	Round 2	Year 2
120231109042070	0336	210336	FTWHFLXA	29.943362	-82.726385	Round 2	Year 2
120010020001020	0336	210336	MLRSFLU0	29.70602	-82.108721	Round 2	Year 2
121219705002118	0336	210336	WLBRFLU0	30.094377	-82.81184	Round 2	Year 2
120890504004074	0336	210336	HLRDFLP0	30.642372	-81.903016	Round 2	Year 2
120231109042053	0336	210336	FTWHFLU1	29.962966	-82.721523	Round 2	Year 2
120231109042032	0336	210336	FTWHFLU1	29.933245	-82.666328	Round 2	Year 2
120890504002068	0336	210336	HLRDFLRA	30.718949	-82.009284	Round 2	Year 2
120231109042070	0336	210336	FTWHFLU2	29.940104	-82.738619	Round 2	Year 2
120010018015058	0336	210336	ALCHFLU3	29.81177	-82.466981	Round 2	Year 2
120010019071023	0336	210336	WALDFLU0	29.748423	-82.103859	Round 2	Year 2
120010018015058	0336	210336	ALCHFLU3	29.814172	-82.466616	Round 2	Year 2
121079502013212	0336	210336	INTRFLP0	29.67651	-81.849041	Round 2	Year 2
120890504002008	0336	210336	HLRDFLU0	30.75141	-81.993401	Round 2	Year 2
120010022011004	0336	210336	ALCHFLU0	29.725235	-82.556952	Round 2	Year 2
120010018063063	0336	210336	ALCHFLU0	29.759698	-82.51448	Round 2	Year 2
120231109042070	0336	210336	FTWHFLU2	29.94548	-82.744511	Round 2	Year 2
120010018063071	0336	210336	ALCHFLU3	29.745702	-82.524981	Round 2	Year 2
120231109042031	0336	210336	FTWHFLU0	29.965622	-82.679027	Round 2	Year 2
121079502013160	0336	210336	INTRFLU2	29.681915	-81.858862	Round 2	Year 2
120010019071060	0336	210336	WALDFLU0	29.720117	-82.137965	Round 2	Year 2
120231109042069	0336	210336	FTWHFLXA	29.952522	-82.726383	Round 2	Year 2
120010018011018	0336	210336	ALCHFLU0	29.826947	-82.466921	Round 2	Year 2
121079502013259	0336	210336	INTRFLU0	29.673503	-81.871988	Round 2	Year 2
120890504004074	0336	210336	HLRDFLP0	30.646644	-81.911596	Round 2	Year 2
120479601003041	0336	210336	JSPRFLP1	30.538373	-83.024903	Round 2	Year 2
120010019072112	0336	210336	WALDFLU0	29.721754	-82.147516	Round 2	Year 2
120890504004082	0336	210336	HLRDFLU0	30.64299	-81.937951	Round 2	Year 2
121219706001006	0336	210336	BRFRFLU0	30.066283	-82.846868	Round 2	Year 2
120231109042031	0336	210336	FTWHFLU0	29.97148	-82.671641	Round 2	Year 2
120010018063071	0336	210336	ALCHFLU0	29.741807	-82.514351	Round 2	Year 2
121079502013191	0336	210336	INTRFLU2	29.681433	-81.858721	Round 2	Year 2
121079502013158	0336	210336	INTRFLU2	29.682426	-81.860848	Round 2	Year 2
120231109042031	0336	210336	FTWHFLU0	29.938538	-82.659125	Round 2	Year 2
120231109042076	0336	210336	FTWHFLU1	29.975829	-82.732377	Round 2	Year 2

Please use this tab to report Geocoded Information.

Census block information (Federal Information Processing Standard (FIPS) code)	NECA assigned operating company code (OCN)	Study Area Code (SAC)	Common Language Location Identifier (CLLI) code	Latitude (to six decimal places)	Longitude (to six decimal places)	CAF Phase I - Round 1 or Round 2	Indicating whether you are reporting Year 2 or Year 3 (please report each year separately)
121219705002120	0336	210336	WLBRFLU0	30.079847	-82.804946	Round 2	Year 2
120890504002008	0336	210336	HLRDFLU0	30.755327	-81.983877	Round 2	Year 2
120010018015058	0336	210336	ALCHFLU3	29.813487	-82.463778	Round 2	Year 2
120010020001020	0336	210336	MLRSFLU0	29.702671	-82.109116	Round 2	Year 2
120890504002041	0336	210336	HLRDFLU0	30.745583	-81.978268	Round 2	Year 2
120010018015058	0336	210336	ALCHFLU3	29.817444	-82.458871	Round 2	Year 2
120890504002008	0336	210336	HLRDFLU0	30.756241	-81.983563	Round 2	Year 2
120010019081000	0336	210336	BRKRFLU0	29.860875	-82.340723	Round 2	Year 2
121219705002149	0336	210336	WLBRFLU0	30.082354	-82.810692	Round 2	Year 2
121219703023059	0336	210336	LRVFLXA	30.202541	-83.131691	Round 2	Year 2
120010019071023	0336	210336	WALDFLU0	29.748472	-82.103776	Round 2	Year 2
121079502013202	0336	210336	INTRFLPO	29.67917	-81.849981	Round 2	Year 2
120231109042024	0336	210336	FTWHFLU0	29.96374	-82.684051	Round 2	Year 2
121219705003048	0336	210336	WLBRFLPO	30.15503	-82.897774	Round 2	Year 2
120890504001045	0336	210336	HLRDFLU0	30.784328	-81.968637	Round 2	Year 2
121079502013212	0336	210336	INTRFLPO	29.674385	-81.848843	Round 2	Year 2
121219706001052	0336	210336	BRFRFLU0	30.066213	-82.813606	Round 2	Year 2
120010018063071	0336	210336	ALCHFLU0	29.756254	-82.522189	Round 2	Year 2
120010022011006	0336	210336	ALCHFLU0	29.713067	-82.585387	Round 2	Year 2
120010022011004	0336	210336	ALCHFLU0	29.72662	-82.557391	Round 2	Year 2
120010018063071	0336	210336	ALCHFLU0	29.753099	-82.531656	Round 2	Year 2
121079502013041	0336	210336	FLRHFLU0	29.69815	-81.846861	Round 2	Year 2
120010018023016	0336	210336	ALCHFLU0	29.786788	-82.381186	Round 2	Year 2
120479602003066	0336	210336	JNGSFLU0	30.573797	-83.207312	Round 2	Year 2
121219706001052	0336	210336	WLBRFLPO	30.073775	-82.795029	Round 2	Year 2
120010018015058	0336	210336	ALCHFLU0	29.84309	-82.457501	Round 2	Year 2
121219705002138	0336	210336	WLBRFLU0	30.089768	-82.819866	Round 2	Year 2
120010022011004	0336	210336	ALCHFLU0	29.725755	-82.569004	Round 2	Year 2
120010022011004	0336	210336	ALCHFLU0	29.72396	-82.560142	Round 2	Year 2
120890504001045	0336	210336	HLRDFLU1	30.793094	-81.937525	Round 2	Year 2
120231109042024	0336	210336	FTWHFLU0	29.97373	-82.687801	Round 2	Year 2
120890504002041	0336	210336	HLRDFLU0	30.75022	-81.982427	Round 2	Year 2
121219705002026	0336	210336	WLBRFLPO	30.172927	-82.890813	Round 2	Year 2
120890504002008	0336	210336	HLRDFLU0	30.738185	-81.989661	Round 2	Year 2
120231109042031	0336	210336	FTWHFLU0	29.93805	-82.662451	Round 2	Year 2
120010019071023	0336	210336	WALDFLU0	29.759613	-82.10578	Round 2	Year 2
121219705002138	0336	210336	WLBRFLU0	30.081471	-82.819958	Round 2	Year 2
120231109042070	0336	210336	FTWHFLXA	29.941566	-82.729412	Round 2	Year 2
121079502013060	0336	210336	FLRHFLU0	29.693296	-81.855293	Round 2	Year 2
120231109042005	0336	210336	FTWHFLU0	29.98922	-82.681931	Round 2	Year 2
121219705002046	0336	210336	WLBRFLU0	30.173489	-82.870201	Round 2	Year 2

Please use this tab to report Geocoded Information.

Census block information (Federal Information Processing Standard (FIPS) code)	NECA assigned operating company code (OCN)	Study Area Code (SAC)	Common Language Location Identifier (CLLI) code	Latitude (to six decimal places)	Longitude (to six decimal places)	CAF Phase I - Round 1 or Round 2	Indicating whether you are reporting Year 2 or Year 3 (please report each year separately)
121219705001059	0336	210336	WLBRFLP0	30.258416	-82.854903	Round 2	Year 2
120010018015058	0336	210336	ALCHFLU0	29.849561	-82.457315	Round 2	Year 2
121219705002026	0336	210336	WLBRFLP0	30.176138	-82.895624	Round 2	Year 2
120010018015058	0336	210336	ALCHFLU3	29.820889	-82.46551	Round 2	Year 2
120231109042005	0336	210336	FTWHFLU0	29.9947	-82.686631	Round 2	Year 2
121079502013168	0336	210336	INTRFLU2	29.678783	-81.862544	Round 2	Year 2
121219703023059	0336	210336	LRVLFLU0	30.20183	-83.139141	Round 2	Year 2
120010018015058	0336	210336	ALCHFLU3	29.81794	-82.464681	Round 2	Year 2
121079502013210	0336	210336	INTRFLP0	29.67938	-81.848431	Round 2	Year 2
121219705002125	0336	210336	WLBRFLRA	30.093417	-82.816999	Round 2	Year 2
120231109042028	0336	210336	FTWHFLU0	29.96511	-82.689501	Round 2	Year 2
120231109042070	0336	210336	FTWHFLU1	29.954567	-82.750121	Round 2	Year 2
121219705001059	0336	210336	WLBRFLP0	30.25952	-82.854047	Round 2	Year 2
120231109042070	0336	210336	FTWHFLU1	29.953767	-82.74877	Round 2	Year 2
121079502013079	0336	210336	FLRHFLU0	29.69295	-81.852921	Round 2	Year 2
120679601002110	0336	210336	MAYOFLP0	30.088105	-83.225626	Round 2	Year 2
120231109042031	0336	210336	FTWHFLU0	29.96497	-82.677471	Round 2	Year 2
121219705001076	0336	210336	WLBRFLP0	30.261271	-82.84513	Round 2	Year 2
120231109042069	0336	210336	FTWHFLXA	29.939916	-82.726172	Round 2	Year 2
120010019071023	0336	210336	WALDFLU0	29.756557	-82.116911	Round 2	Year 2
120010018015058	0336	210336	ALCHFLU3	29.813863	-82.466386	Round 2	Year 2
120010022011004	0336	210336	ALCHFLU0	29.727283	-82.564648	Round 2	Year 2
121219705002138	0336	210336	WLBRFLU0	30.089345	-82.819722	Round 2	Year 2
121079502013241	0336	210336	INTRFLU0	29.66871	-81.860201	Round 2	Year 2
120010022011004	0336	210336	ALCHFLU0	29.722944	-82.56942	Round 2	Year 2
120010022012013	0336	210336	ALCHFLU0	29.712847	-82.556936	Round 2	Year 2
120231109042005	0336	210336	FTWHFLU0	29.988017	-82.682893	Round 2	Year 2
120010019071022	0336	210336	WALDFLU0	29.759755	-82.099231	Round 2	Year 2
120890504002008	0336	210336	HLRDFLU0	30.75348	-82.000521	Round 2	Year 2
120231102023063	0336	210336	WHSPFLU0	30.29407	-82.708877	Round 2	Year 2
120231109042070	0336	210336	FTWHFLXA	29.944407	-82.726501	Round 2	Year 2
120231109042024	0336	210336	FTWHFLU0	29.968452	-82.684724	Round 2	Year 2
120231109042070	0336	210336	FTWHFLXA	29.940845	-82.726498	Round 2	Year 2
120010018063071	0336	210336	ALCHFLU0	29.75449	-82.521991	Round 2	Year 2
120231109042031	0336	210336	FTWHFLU0	29.96001	-82.680341	Round 2	Year 2
120231109042031	0336	210336	FTWHFLU0	29.94698	-82.665521	Round 2	Year 2
120231109042070	0336	210336	FTWHFLU1	29.953967	-82.743168	Round 2	Year 2
120010018011018	0336	210336	ALCHFLU0	29.82725	-82.466391	Round 2	Year 2
120010019072125	0336	210336	WALDFLU0	29.726109	-82.141435	Round 2	Year 2
120010018015058	0336	210336	ALCHFLP0	29.856056	-82.441437	Round 2	Year 2
121079502013259	0336	210336	INTRFLU0	29.673501	-81.872538	Round 2	Year 2

Please use this tab to report Geocoded Information.

Census block information (Federal Information Processing Standard (FIPS) code)	NECA assigned operating company code (OCN)	Study Area Code (SAC)	Common Language Location Identifier (CLLI) code	Latitude (to six decimal places)	Longitude (to six decimal places)	CAF Phase I - Round 1 or Round 2	Indicating whether you are reporting Year 2 or Year 3 (please report each year separately)
120231109042076	0336	210336	FTWHFLU1	29.96601	-82.728981	Round 2	Year 2
121219705002026	0336	210336	WLBRFLP0	30.172992	-82.892867	Round 2	Year 2
121079502023028	0336	210336	FLRHFLU0	29.73862	-81.848731	Round 2	Year 2
120010018015058	0336	210336	ALCHFLP0	29.858473	-82.43834	Round 2	Year 2
121219705002046	0336	210336	WLBRFLU0	30.179102	-82.870307	Round 2	Year 2
120890504002041	0336	210336	HLRDFLU0	30.750315	-81.982501	Round 2	Year 2
120890504002041	0336	210336	HLRDFLU0	30.745583	-81.977779	Round 2	Year 2
121079502013162	0336	210336	INTRFLU2	29.68454	-81.857371	Round 2	Year 2
120890504001045	0336	210336	HLRDFLU0	30.784328	-81.968637	Round 2	Year 2
121079502013049	0336	210336	FLRHFLU0	29.701343	-81.853266	Round 2	Year 2
120890504002041	0336	210336	HLRDFLU0	30.741188	-81.977458	Round 2	Year 2
120890504002008	0336	210336	HLRDFLU0	30.735049	-81.995639	Round 2	Year 2
120010019071022	0336	210336	WALDFLU0	29.759741	-82.098391	Round 2	Year 2
120010019072122	0336	210336	WALDFLU0	29.730035	-82.143278	Round 2	Year 2
120010019081000	0336	210336	BRKRFLU0	29.831557	-82.299153	Round 2	Year 2
120010018015058	0336	210336	ALCHFLU3	29.815555	-82.456615	Round 2	Year 2
120010022011004	0336	210336	ALCHFLU0	29.720459	-82.569609	Round 2	Year 2
120010018011018	0336	210336	ALCHFLU0	29.826448	-82.467979	Round 2	Year 2
121079502013105	0336	210336	FLRHFLU0	29.68816	-81.855511	Round 2	Year 2
120010020001020	0336	210336	MLRSFLU0	29.705336	-82.09916	Round 2	Year 2
120890504004081	0336	210336	HLRDFLU0	30.642498	-81.938175	Round 2	Year 2
121079502013120	0336	210336	INTRFLU0	29.687488	-81.86858	Round 2	Year 2
120679601002110	0336	210336	MAYOFLP0	30.086641	-83.224002	Round 2	Year 2
120010022011004	0336	210336	ALCHFLU0	29.72127	-82.557701	Round 2	Year 2
120231109042070	0336	210336	FTWHFLU1	29.953975	-82.742526	Round 2	Year 2
120010018063062	0336	210336	ALCHFLU3	29.74438	-82.509631	Round 2	Year 2
120890504002041	0336	210336	HLRDFLU0	30.755567	-81.983146	Round 2	Year 2
121219705002118	0336	210336	WLBRFLU0	30.085052	-82.804792	Round 2	Year 2
121079502013210	0336	210336	INTRFLP0	29.678922	-81.847903	Round 2	Year 2
120231109042070	0336	210336	FTWHFLU1	29.95647	-82.739471	Round 2	Year 2
120890504004081	0336	210336	HLRDFLU0	30.6428	-81.942127	Round 2	Year 2
120890504002008	0336	210336	HLRDFLU0	30.75058	-81.992601	Round 2	Year 2
120231109042070	0336	210336	FTWHFLU1	29.954526	-82.75014	Round 2	Year 2
120479601003041	0336	210336	JSPRFLU0	30.555855	-83.006158	Round 2	Year 2
121219703024034	0336	210336	LRVLFLU0	30.186824	-83.214769	Round 2	Year 2
121079502013163	0336	210336	INTRFLU2	29.685929	-81.856923	Round 2	Year 2
121219705002149	0336	210336	WLBRFLU0	30.084803	-82.807988	Round 2	Year 2
120231109042031	0336	210336	FTWHFLU0	29.97135	-82.677001	Round 2	Year 2
120010018015058	0336	210336	ALCHFLU0	29.8246	-82.470656	Round 2	Year 2
120010018063071	0336	210336	ALCHFLU0	29.756254	-82.522172	Round 2	Year 2
120679602001202	0336	210336	MAYOFLU0	30.037702	-83.054512	Round 2	Year 2

Please use this tab to report Geocoded Information.

Census block information (Federal Information Processing Standard (FIPS) code)	NECA assigned operating company code (OCN)	Study Area Code (SAC)	Common Language Location Identifier (CLLI) code	Latitude (to six decimal places)	Longitude (to six decimal places)	CAF Phase I - Round 1 or Round 2	Indicating whether you are reporting Year 2 or Year 3 (please report each year separately)
121219703024034	0336	210336	LRVFLU0	30.183528	-83.21233	Round 2	Year 2
121219705002118	0336	210336	WLBRFLU0	30.083257	-82.804772	Round 2	Year 2
120890504002041	0336	210336	HLRDFLU0	30.7323	-81.973514	Round 2	Year 2
120010022011004	0336	210336	ALCHFLU0	29.72281	-82.559411	Round 2	Year 2
121079502013046	0336	210336	FLRHFLU0	29.70117	-81.850871	Round 2	Year 2
121079502013241	0336	210336	INTRFLU0	29.66637	-81.859821	Round 2	Year 2
120010018015058	0336	210336	ALCHFLPO	29.85576	-82.439851	Round 2	Year 2
120231109042069	0336	210336	FTWHFLXA	29.937863	-82.71384	Round 2	Year 2
121219703024034	0336	210336	LRVFLU0	30.18149	-83.198119	Round 2	Year 2
121219705002026	0336	210336	WLBRFLU0	30.177899	-82.870496	Round 2	Year 2
121079502013260	0336	210336	INTRFLU0	29.67215	-81.872321	Round 2	Year 2
120010022011004	0336	210336	ALCHFLU0	29.725728	-82.56964	Round 2	Year 2
120010018063088	0336	210336	ALCHFLU0	29.731615	-82.581809	Round 2	Year 2
121219706001004	0336	210336	WLBRFLU0	30.087656	-82.851181	Round 2	Year 2
121219705002026	0336	210336	WLBRFLU0	30.189313	-82.894326	Round 2	Year 2
120479601003007	0336	210336	JNGSFLPO	30.5962	-83.042108	Round 2	Year 2
120010019081000	0336	210336	BRKRFLU0	29.85988	-82.342811	Round 2	Year 2
120231109042031	0336	210336	FTWHFLU0	29.9402	-82.665518	Round 2	Year 2
120890504002008	0336	210336	HLRDFLU0	30.750588	-81.993919	Round 2	Year 2
121219705002118	0336	210336	WLBRFLU0	30.083449	-82.804929	Round 2	Year 2
120231109042005	0336	210336	FTWHFLU0	29.99459	-82.689851	Round 2	Year 2
120010018015058	0336	210336	ALCHFLU3	29.819504	-82.465425	Round 2	Year 2
121079502013162	0336	210336	INTRFLU2	29.682452	-81.856869	Round 2	Year 2
121219705001059	0336	210336	WLBRFLPO	30.264894	-82.850796	Round 2	Year 2
120010019071063	0336	210336	WALDFLU0	29.7196	-82.136418	Round 2	Year 2
121219703024034	0336	210336	LRVFLU0	30.183715	-83.207915	Round 2	Year 2
120010019071023	0336	210336	WALDFLU0	29.7588	-82.112141	Round 2	Year 2
120231109042031	0336	210336	FTWHFLU0	29.94081	-82.664941	Round 2	Year 2
120231109042005	0336	210336	FTWHFLU0	29.992155	-82.705647	Round 2	Year 2
120890504002008	0336	210336	HLRDFLU0	30.734308	-81.993048	Round 2	Year 2
120010018063062	0336	210336	ALCHFLU3	29.744134	-82.506372	Round 2	Year 2
121079502013145	0336	210336	INTRFLU0	29.682718	-81.873021	Round 2	Year 2
120010022011006	0336	210336	ALCHFLU0	29.716579	-82.57395	Round 2	Year 2
120890504004074	0336	210336	HLRDFLPO	30.643983	-81.908934	Round 2	Year 2
120010018063063	0336	210336	ALCHFLU0	29.756451	-82.512855	Round 2	Year 2
121219705002138	0336	210336	WLBRFLU0	30.090122	-82.819871	Round 2	Year 2
120010019081000	0336	210336	BRKRFLU0	29.86041	-82.341841	Round 2	Year 2
121219705002026	0336	210336	WLBRFLU0	30.165744	-82.875602	Round 2	Year 2
120890504002008	0336	210336	HLRDFLU0	30.756241	-81.983563	Round 2	Year 2
120010019071063	0336	210336	WALDFLU0	29.71975	-82.137321	Round 2	Year 2
120231109042024	0336	210336	FTWHFLU0	29.96256	-82.684191	Round 2	Year 2

Please use this tab to report Geocoded Information.

Census block information (Federal Information Processing Standard (FIPS) code)	NECA assigned operating company code (OCN)	Study Area Code (SAC)	Common Language Location Identifier (CLLI) code	Latitude (to six decimal places)	Longitude (to six decimal places)	CAF Phase I - Round 1 or Round 2	Indicating whether you are reporting Year 2 or Year 3 (please report each year separately)
120010019081000	0336	210336	BRKRFLU0	29.828133	-82.30504	Round 2	Year 2
120010020001020	0336	210336	MLRSFLU0	29.703805	-82.099449	Round 2	Year 2
120890504002068	0336	210336	HLRDFLRA	30.720856	-82.009472	Round 2	Year 2
120890504001045	0336	210336	HLRDFLU0	30.784328	-81.968637	Round 2	Year 2
120010018063071	0336	210336	ALCHFLU0	29.754224	-82.514576	Round 2	Year 2
121219705001059	0336	210336	WLBRFLP0	30.264894	-82.850785	Round 2	Year 2
120890504002068	0336	210336	HLRDFLRA	30.71672	-82.009221	Round 2	Year 2
120010019071060	0336	210336	WALDFLU0	29.723853	-82.139798	Round 2	Year 2
120890504004082	0336	210336	HLRDFLU0	30.643057	-81.941217	Round 2	Year 2
120890504002008	0336	210336	HLRDFLU0	30.73878	-81.990191	Round 2	Year 2
121079502013212	0336	210336	INTRFLP0	29.67518	-81.849361	Round 2	Year 2
120010018063063	0336	210336	ALCHFLU0	29.756704	-82.514431	Round 2	Year 2
121079502013188	0336	210336	INTRFLU0	29.67538	-81.861301	Round 2	Year 2
121219705002026	0336	210336	WLBRFLP0	30.178461	-82.891178	Round 2	Year 2
120231109042076	0336	210336	FTWHFLU1	29.970923	-82.737427	Round 2	Year 2
120010019081000	0336	210336	BRKRFLU0	29.82556	-82.287371	Round 2	Year 2
120010019081000	0336	210336	BRKRFLP0	29.85365	-82.314564	Round 2	Year 2
120231109042076	0336	210336	FTWHFLU1	29.970517	-82.737028	Round 2	Year 2
120479602003082	0336	210336	JNGSFLU0	30.571859	-83.208279	Round 2	Year 2
120231102023000	0336	210336	WHSPFLU0	30.31445	-82.710751	Round 2	Year 2
120890504002068	0336	210336	HLRDFLRA	30.71957	-82.007691	Round 2	Year 2
120231109042023	0336	210336	FTWHFLU0	29.976954	-82.672822	Round 2	Year 2
120010018015058	0336	210336	ALCHFLU3	29.812735	-82.46608	Round 2	Year 2
120890504004074	0336	210336	HLRDFLP0	30.646298	-81.910389	Round 2	Year 2
120010018015058	0336	210336	ALCHFLU3	29.813868	-82.463048	Round 2	Year 2
121219705001059	0336	210336	WLBRFLP0	30.264894	-82.850775	Round 2	Year 2
120010020001020	0336	210336	MLRSFLU0	29.701119	-82.109254	Round 2	Year 2
121079502013163	0336	210336	INTRFLU2	29.68656	-81.857521	Round 2	Year 2
120231109042031	0336	210336	FTWHFLU1	29.933077	-82.664326	Round 2	Year 2
121219705002026	0336	210336	WLBRFLU0	30.177931	-82.870377	Round 2	Year 2
120231109042031	0336	210336	FTWHFLU0	29.97133	-82.678231	Round 2	Year 2
121219705002026	0336	210336	WLBRFLP0	30.173067	-82.8898	Round 2	Year 2
120010018011013	0336	210336	ALCHFLU0	29.812647	-82.472588	Round 2	Year 2
120010019072122	0336	210336	WALDFLU0	29.730342	-82.141541	Round 2	Year 2
120231109042076	0336	210336	FTWHFLU1	29.970638	-82.726728	Round 2	Year 2
120890504002008	0336	210336	HLRDFLU0	30.75123	-82.002491	Round 2	Year 2
120010019081000	0336	210336	BRKRFLU0	29.82628	-82.286378	Round 2	Year 2
120010022012003	0336	210336	ALCHFLU0	29.71539	-82.542871	Round 2	Year 2
120679601002110	0336	210336	MAYOFLP0	30.088746	-83.226371	Round 2	Year 2
120231109042067	0336	210336	FTWHFLXA	29.940471	-82.713446	Round 2	Year 2
120890504002041	0336	210336	HLRDFLU0	30.754945	-81.983675	Round 2	Year 2

Please use this tab to report Geocoded Information.

Census block information (Federal Information Processing Standard (FIPS) code)	NECA assigned operating company code (OCN)	Study Area Code (SAC)	Common Language Location Identifier (CLLI) code	Latitude (to six decimal places)	Longitude (to six decimal places)	CAF Phase I - Round 1 or Round 2	Indicating whether you are reporting Year 2 or Year 3 (please report each year separately)
120890504002041	0336	210336	HLRDFLU0	30.750106	-81.981757	Round 2	Year 2
120010022011004	0336	210336	ALCHFLU0	29.727053	-82.560098	Round 2	Year 2
120010019083034	0336	210336	ALCHFLU0	29.79833	-82.372442	Round 2	Year 2
120890504002041	0336	210336	HLRDFLU0	30.740614	-81.977648	Round 2	Year 2
120231109042031	0336	210336	FTWHFLU0	29.94733	-82.660241	Round 2	Year 2
120890504002041	0336	210336	HLRDFLU0	30.74734	-81.978271	Round 2	Year 2
120890504001045	0336	210336	HLRDFLU0	30.784328	-81.968637	Round 2	Year 2
120890504004081	0336	210336	HLRDFLU0	30.643093	-81.943882	Round 2	Year 2
120010018015058	0336	210336	ALCHFLU0	29.826055	-82.468165	Round 2	Year 2
120890504004087	0336	210336	HLRDFLXA	30.628968	-81.967352	Round 2	Year 2
120231109042070	0336	210336	FTWHFLU1	29.96369	-82.732671	Round 2	Year 2
121079502013162	0336	210336	INTRFLU2	29.6818	-81.857381	Round 2	Year 2
120231109042070	0336	210336	FTWHFLU2	29.945518	-82.744366	Round 2	Year 2
120010022011004	0336	210336	ALCHFLU0	29.727278	-82.5619	Round 2	Year 2
120231109042031	0336	210336	FTWHFLU0	29.939045	-82.666057	Round 2	Year 2
120010019083034	0336	210336	ALCHFLU0	29.79264	-82.379076	Round 2	Year 2
120010022011004	0336	210336	ALCHFLU0	29.71966	-82.566381	Round 2	Year 2
121079502013112	0336	210336	FLRHFLU0	29.68721	-81.860541	Round 2	Year 2
120010019085054	0336	210336	BRKRFLU0	29.78729	-82.282861	Round 2	Year 2
120231109042005	0336	210336	FTWHFLU0	29.989948	-82.703858	Round 2	Year 2
120890504002008	0336	210336	HLRDFLU0	30.74924	-81.998324	Round 2	Year 2
120679601002132	0336	210336	MAYOFLPO	30.114703	-83.238889	Round 2	Year 2
120231109042076	0336	210336	FTWHFLU1	29.97069	-82.739461	Round 2	Year 2
121079502013187	0336	210336	INTRFLU0	29.67561	-81.862411	Round 2	Year 2
121079502013079	0336	210336	FLRHFLU0	29.693127	-81.852982	Round 2	Year 2
121219705002120	0336	210336	WLBFLU0	30.081352	-82.807712	Round 2	Year 2
120231109042024	0336	210336	FTWHFLU0	29.982053	-82.698969	Round 2	Year 2
121219705001014	0336	210336	WLBFLU1	30.301953	-82.817878	Round 2	Year 2
120231109042023	0336	210336	FTWHFLU0	29.977047	-82.673547	Round 2	Year 2
120890504002041	0336	210336	HLRDFLU0	30.750061	-81.982306	Round 2	Year 2
121219705001025	0336	210336	WLBFLU1	30.297419	-82.796743	Round 2	Year 2
121219705002026	0336	210336	WLBFLPO	30.173624	-82.896502	Round 2	Year 2
120890504001045	0336	210336	HLRDFLU0	30.784328	-81.968637	Round 2	Year 2
120010019085054	0336	210336	BRKRFLU0	29.780199	-82.282283	Round 2	Year 2
121079502013168	0336	210336	INTRFLU2	29.6797	-81.863381	Round 2	Year 2
120010018015058	0336	210336	ALCHFLU3	29.811004	-82.472588	Round 2	Year 2
120890504001074	0336	210336	HLRDFLU1	30.747757	-81.921177	Round 2	Year 2
121219705002118	0336	210336	WLBFLU0	30.094305	-82.819922	Round 2	Year 2
121219705002026	0336	210336	WLBFLU0	30.176998	-82.876727	Round 2	Year 2
121219706001052	0336	210336	WLBFLPO	30.073583	-82.80728	Round 2	Year 2
120010018063074	0336	210336	ALCHFLU3	29.75351	-82.507291	Round 2	Year 2

Please use this tab to report Geocoded Information.

Census block information (Federal Information Processing Standard (FIPS) code)	NECA assigned operating company code (OCN)	Study Area Code (SAC)	Common Language Location Identifier (CLLI) code	Latitude (to six decimal places)	Longitude (to six decimal places)	CAF Phase I - Round 1 or Round 2	Indicating whether you are reporting Year 2 or Year 3 (please report each year separately)
120231109042070	0336	210336	FTWHFLXA	29.93817	-82.734481	Round 2	Year 2
120231109042070	0336	210336	FTWHFLXA	29.940015	-82.727685	Round 2	Year 2
120231109042005	0336	210336	FTWHFLU0	29.999926	-82.689324	Round 2	Year 2
121079502013166	0336	210336	INTRFLU2	29.684107	-81.861878	Round 2	Year 2
121219706001004	0336	210336	WLBRFLU0	30.087633	-82.853366	Round 2	Year 2
120010020001020	0336	210336	MLRSFLP0	29.68151	-82.116221	Round 2	Year 2
120231109042031	0336	210336	FTWHFLU0	29.948096	-82.663073	Round 2	Year 2
120231109042040	0336	210336	FTWHFLU0	29.96532	-82.685151	Round 2	Year 2
120010019072122	0336	210336	WALDFLU0	29.72712	-82.143981	Round 2	Year 2
120010019071062	0336	210336	WALDFLU0	29.72335	-82.135802	Round 2	Year 2
120010019083048	0336	210336	ALCHFLU0	29.792522	-82.379388	Round 2	Year 2
120010018063063	0336	210336	ALCHFLU0	29.759355	-82.514484	Round 2	Year 2
120890504002008	0336	210336	HLRDFLU0	30.755508	-81.983819	Round 2	Year 2
120231109042031	0336	210336	FTWHFLU0	29.947987	-82.665137	Round 2	Year 2
121079502013151	0336	210336	INTRFLU2	29.68298	-81.869821	Round 2	Year 2
121219705002138	0336	210336	WLBRFLU0	30.085052	-82.819464	Round 2	Year 2
120010019081000	0336	210336	BRKRFLU0	29.800594	-82.284089	Round 2	Year 2
120679602001038	0336	210336	MAYOFLU0	30.049409	-83.084173	Round 2	Year 2
120010018015058	0336	210336	ALCHFLU3	29.820364	-82.444346	Round 2	Year 2
120231109042031	0336	210336	FTWHFLU0	29.93801	-82.651771	Round 2	Year 2
120010019081000	0336	210336	BRKRFLU0	29.856162	-82.328716	Round 2	Year 2
121079502013012	0336	210336	FLRHFLU0	29.706	-81.859501	Round 2	Year 2
121079502013180	0336	210336	INTRFLU2	29.67855	-81.864315	Round 2	Year 2
121219705002026	0336	210336	WLBRFLU0	30.181189	-82.872565	Round 2	Year 2
120010018063063	0336	210336	ALCHFLU0	29.756513	-82.51045	Round 2	Year 2
120010022011004	0336	210336	ALCHFLU0	29.724038	-82.560142	Round 2	Year 2
120679602001038	0336	210336	MAYOFLU0	30.048053	-83.079368	Round 2	Year 2
120010022011006	0336	210336	ALCHFLU0	29.727293	-82.5989	Round 2	Year 2
120890504002008	0336	210336	HLRDFLU0	30.74799	-82.001061	Round 2	Year 2
120890504002008	0336	210336	HLRDFLU0	30.7492	-81.992451	Round 2	Year 2
120890504004074	0336	210336	HLRDFLP0	30.647462	-81.918729	Round 2	Year 2
120231109042070	0336	210336	FTWHFLXA	29.937392	-82.734816	Round 2	Year 2
120231109042070	0336	210336	FTWHFLXA	29.937397	-82.72952	Round 2	Year 2
120890504001074	0336	210336	HLRDFLU1	30.749054	-81.92133	Round 2	Year 2
120231102023008	0336	210336	WHSPFLU0	30.315674	-82.709444	Round 2	Year 2
120010018063062	0336	210336	ALCHFLU3	29.743507	-82.506375	Round 2	Year 2
121219703024034	0336	210336	LRVFLU0	30.18759	-83.212519	Round 2	Year 2
120010019072122	0336	210336	WALDFLU0	29.72849	-82.144701	Round 2	Year 2
120231109042076	0336	210336	FTWHFLU1	29.97048	-82.728801	Round 2	Year 2
120479602002087	0336	210336	JNGSFLP0	30.55139	-83.061292	Round 2	Year 2
121219705002026	0336	210336	WLBRFLP0	30.173146	-82.88674	Round 2	Year 2

Please use this tab to report Geocoded Information.

Census block information (Federal Information Processing Standard (FIPS) code)	NECA assigned operating company code (OCN)	Study Area Code (SAC)	Common Language Location Identifier (CLLI) code	Latitude (to six decimal places)	Longitude (to six decimal places)	CAF Phase I - Round 1 or Round 2	Indicating whether you are reporting Year 2 or Year 3 (please report each year separately)
120010018063088	0336	210336	ALCHFLU0	29.728074	-82.581746	Round 2	Year 2
120231109042070	0336	210336	FTWHFLXA	29.938984	-82.736965	Round 2	Year 2
120010020001020	0336	210336	MLRSFLU0	29.701014	-82.100014	Round 2	Year 2
120010019085054	0336	210336	BRKRFLU0	29.780601	-82.284193	Round 2	Year 2
120231109042053	0336	210336	FTWHFLU1	29.966101	-82.726508	Round 2	Year 2
120231109042070	0336	210336	FTWHFLU1	29.96419	-82.733591	Round 2	Year 2
121219705002142	0336	210336	WLBFLU0	30.089604	-82.816875	Round 2	Year 2
121079502013204	0336	210336	INTRFLPO	29.683401	-81.849713	Round 2	Year 2
120010018063088	0336	210336	ALCHFLU0	29.73891	-82.581841	Round 2	Year 2
120679601002110	0336	210336	MAYOFLPO	30.088877	-83.226526	Round 2	Year 2
121079502013138	0336	210336	INTRFLU0	29.684588	-81.876673	Round 2	Year 2
120231109042031	0336	210336	FTWHFLU0	29.976666	-82.678492	Round 2	Year 2
120010019071012	0336	210336	WALDFLU0	29.760001	-82.1011	Round 2	Year 2
120010022011004	0336	210336	ALCHFLU0	29.712762	-82.559101	Round 2	Year 2
121079502013103	0336	210336	INTRFLPO	29.68253	-81.854121	Round 2	Year 2
120231109042024	0336	210336	FTWHFLU0	29.978363	-82.682957	Round 2	Year 2
120010018063063	0336	210336	ALCHFLXA	29.76196	-82.511151	Round 2	Year 2
120231109042070	0336	210336	FTWHFLU1	29.954567	-82.750121	Round 2	Year 2
120010019071022	0336	210336	WALDFLU0	29.759823	-82.101578	Round 2	Year 2
120010019071064	0336	210336	WALDFLU0	29.719783	-82.139373	Round 2	Year 2
120231109042031	0336	210336	FTWHFLU0	29.976844	-82.670968	Round 2	Year 2
121219705002118	0336	210336	WLBFLU0	30.094202	-82.81718	Round 2	Year 2
120479601003041	0336	210336	JSPRFLP1	30.538473	-83.027252	Round 2	Year 2
121079502013120	0336	210336	FLRHFLU0	29.686614	-81.868569	Round 2	Year 2
120010019072119	0336	210336	WALDFLU0	29.713521	-82.153144	Round 2	Year 2
120890504001045	0336	210336	HLRDFLU0	30.784328	-81.968637	Round 2	Year 2
120010018015058	0336	210336	ALCHFLU0	29.82593	-82.468435	Round 2	Year 2
120890504002041	0336	210336	HLRDFLU0	30.749652	-81.982147	Round 2	Year 2
120890504002008	0336	210336	HLRDFLU0	30.75045	-81.995743	Round 2	Year 2
120231109042031	0336	210336	FTWHFLU0	29.962367	-82.68371	Round 2	Year 2
120010022011006	0336	210336	ALCHFLU0	29.713259	-82.573972	Round 2	Year 2
121219703024034	0336	210336	LRVFLU0	30.187586	-83.213451	Round 2	Year 2
120010019072112	0336	210336	WALDFLU0	29.71624	-82.148754	Round 2	Year 2
121079502013202	0336	210336	INTRFLPO	29.678891	-81.850555	Round 2	Year 2
121219705002138	0336	210336	WLBFLU0	30.08892	-82.819722	Round 2	Year 2
120010019081000	0336	210336	BRKRFLU0	29.831429	-82.309222	Round 2	Year 2
120231109042067	0336	210336	FTWHFLU1	29.952918	-82.709158	Round 2	Year 2
121219705002026	0336	210336	WLBFLPO	30.177761	-82.89041	Round 2	Year 2
120010019081000	0336	210336	BRKRFLU0	29.8311	-82.302231	Round 2	Year 2
120231102023008	0336	210336	WHSPFLU0	30.315478	-82.715297	Round 2	Year 2
120010018063071	0336	210336	ALCHFLU0	29.752888	-82.531855	Round 2	Year 2

Please use this tab to report Geocoded Information.

Census block information (Federal Information Processing Standard (FIPS) code)	NECA assigned operating company code (OCN)	Study Area Code (SAC)	Common Language Location Identifier (CLLI) code	Latitude (to six decimal places)	Longitude (to six decimal places)	CAF Phase I - Round 1 or Round 2	Indicating whether you are reporting Year 2 or Year 3 (please report each year separately)
120231102023008	0336	210336	WHSPFLU0	30.31446	-82.714371	Round 2	Year 2
120231109042070	0336	210336	FTWHFLU2	29.939625	-82.737802	Round 2	Year 2
120231109042070	0336	210336	FTWHFLU2	29.942724	-82.737742	Round 2	Year 2
120479601003007	0336	210336	JNGSFLP0	30.596311	-83.041901	Round 2	Year 2
120231109042070	0336	210336	FTWHFLU2	29.94269	-82.738051	Round 2	Year 2
120890504004081	0336	210336	HLRDFLU0	30.642118	-81.937116	Round 2	Year 2
120010022011004	0336	210336	ALCHFLU0	29.72404	-82.560142	Round 2	Year 2
120010018015058	0336	210336	ALCHFLU0	29.846309	-82.457215	Round 2	Year 2
120890504002041	0336	210336	HLRDFLU0	30.752782	-81.982982	Round 2	Year 2
121219705002138	0336	210336	WLBRFLU0	30.087786	-82.817018	Round 2	Year 2
120890504002041	0336	210336	HLRDFLU0	30.755518	-81.97645	Round 2	Year 2
121079502013180	0336	210336	INTRFLU2	29.678747	-81.864545	Round 2	Year 2
120010019071023	0336	210336	WALDFLU0	29.748733	-82.107029	Round 2	Year 2
121219705002140	0336	210336	WLBRFLU0	30.083095	-82.816985	Round 2	Year 2
120010022011004	0336	210336	ALCHFLU0	29.72526	-82.559961	Round 2	Year 2
121219705001059	0336	210336	WLBRFLP0	30.265848	-82.853004	Round 2	Year 2
120010018015058	0336	210336	ALCHFLP0	29.85808	-82.441311	Round 2	Year 2
121219705001059	0336	210336	WLBRFLP0	30.265834	-82.853012	Round 2	Year 2
121079502013073	0336	210336	FLRHFLU0	29.68967	-81.847491	Round 2	Year 2
120890504002008	0336	210336	HLRDFLU0	30.75138	-81.99926	Round 2	Year 2
120890504004081	0336	210336	HLRDFLU0	30.643295	-81.94425	Round 2	Year 2
120231109042005	0336	210336	FTWHFLU0	29.992983	-82.699448	Round 2	Year 2
120231109042070	0336	210336	FTWHFLU1	29.959724	-82.747453	Round 2	Year 2
121219705002046	0336	210336	WLBRFLU0	30.16999	-82.870262	Round 2	Year 2
120010019081000	0336	210336	BRKRFLU0	29.82556	-82.285121	Round 2	Year 2
121219703024034	0336	210336	LRVLFLU0	30.180635	-83.202169	Round 2	Year 2
121219705002138	0336	210336	WLBRFLU0	30.08852	-82.819712	Round 2	Year 2
121079502011037	0336	210336	FLRHFLU0	29.688556	-81.875333	Round 2	Year 2
121219705001059	0336	210336	WLBRFLP0	30.26583	-82.853014	Round 2	Year 2
121219705002026	0336	210336	WLBRFLP0	30.17698	-82.878502	Round 2	Year 2
120479601003007	0336	210336	JNGSFLP0	30.596334	-83.03985	Round 2	Year 2
120231109042031	0336	210336	FTWHFLU0	29.94384	-82.660471	Round 2	Year 2
120231109042031	0336	210336	FTWHFLU0	29.969676	-82.677014	Round 2	Year 2
120010022011004	0336	210336	ALCHFLU0	29.725258	-82.569803	Round 2	Year 2
120890504002041	0336	210336	HLRDFLU0	30.749503	-81.982082	Round 2	Year 2
120231109042028	0336	210336	FTWHFLU0	29.966623	-82.691788	Round 2	Year 2
120010019071012	0336	210336	WALDFLU0	29.760009	-82.099726	Round 2	Year 2
120890504002008	0336	210336	HLRDFLU0	30.74534	-81.990941	Round 2	Year 2
121079502013120	0336	210336	INTRFLU2	29.686	-81.868001	Round 2	Year 2
120890504002008	0336	210336	HLRDFLU0	30.73586	-81.991311	Round 2	Year 2
120010018063071	0336	210336	ALCHFLU0	29.75347	-82.517961	Round 2	Year 2

Please use this tab to report Geocoded Information.

Census block information (Federal Information Processing Standard (FIPS) code)	NECA assigned operating company code (OCN)	Study Area Code (SAC)	Common Language Location Identifier (CLLI) code	Latitude (to six decimal places)	Longitude (to six decimal places)	CAF Phase I - Round 1 or Round 2	Indicating whether you are reporting Year 2 or Year 3 (please report each year separately)
121219705002046	0336	210336	WLBRFLU0	30.17316	-82.870201	Round 2	Year 2
120231109042024	0336	210336	FTWHFLU0	29.947483	-82.694717	Round 2	Year 2
120231109042028	0336	210336	FTWHFLU0	29.96396	-82.690841	Round 2	Year 2
120479602002087	0336	210336	JNGSFLPO	30.55143	-83.063181	Round 2	Year 2
120890504001045	0336	210336	HLRDFLU0	30.784328	-81.968637	Round 2	Year 2
120010019081000	0336	210336	BRKRFLU0	29.800555	-82.285384	Round 2	Year 2
120010019071023	0336	210336	WALDFLU0	29.764101	-82.116932	Round 2	Year 2
120231109042031	0336	210336	FTWHFLU0	29.93969	-82.656911	Round 2	Year 2
120010018063071	0336	210336	ALCHFLU0	29.756263	-82.522979	Round 2	Year 2
121079502013159	0336	210336	INTRFLU2	29.683225	-81.859878	Round 2	Year 2
121219705002026	0336	210336	WLBRFLU0	30.188409	-82.876733	Round 2	Year 2
121219705002026	0336	210336	WLBRFLPO	30.171827	-82.885041	Round 2	Year 2
120231109042040	0336	210336	FTWHFLU0	29.967786	-82.685802	Round 2	Year 2
120231102023008	0336	210336	WHSPFLU0	30.315749	-82.709093	Round 2	Year 2
120231109042024	0336	210336	FTWHFLU1	29.9862	-82.706201	Round 2	Year 2
120231109042070	0336	210336	FTWHFLXA	29.941303	-82.729406	Round 2	Year 2
121219706001052	0336	210336	BRFRFLU0	30.073673	-82.79822	Round 2	Year 2
121219705002026	0336	210336	WLBRFLU0	30.189493	-82.891281	Round 2	Year 2
120890504002062	0336	210336	HLRDFLRA	30.722649	-82.009302	Round 2	Year 2
120010018015058	0336	210336	ALCHFLU0	29.846588	-82.456485	Round 2	Year 2
120479601003007	0336	210336	JNGSFLU0	30.59863	-83.032549	Round 2	Year 2
120231109042031	0336	210336	FTWHFLU0	29.933869	-82.649344	Round 2	Year 2
121219706001052	0336	210336	BRFRFLU0	30.073579	-82.816624	Round 2	Year 2
120010019071007	0336	210336	WALDFLU0	29.76301	-82.106833	Round 2	Year 2
120890504002008	0336	210336	HLRDFLU0	30.749734	-81.985639	Round 2	Year 2
120231109042005	0336	210336	FTWHFLU0	29.98976	-82.706731	Round 2	Year 2
120479601003007	0336	210336	JNGSFLPO	30.596199	-83.053482	Round 2	Year 2
120890504002008	0336	210336	HLRDFLU0	30.74992	-81.998311	Round 2	Year 2
120010019083034	0336	210336	ALCHFLU0	29.798496	-82.372442	Round 2	Year 2
120010022012013	0336	210336	ALCHFLU0	29.712812	-82.555269	Round 2	Year 2
120010018063088	0336	210336	ALCHFLU0	29.741893	-82.58099	Round 2	Year 2
120890504002008	0336	210336	HLRDFLU0	30.75269	-81.985241	Round 2	Year 2
120010022011004	0336	210336	ALCHFLU0	29.721963	-82.569378	Round 2	Year 2
120890504002041	0336	210336	HLRDFLU0	30.743981	-81.978954	Round 2	Year 2
121079502013024	0336	210336	FLRHFLU0	29.703187	-81.862595	Round 2	Year 2
120010020001020	0336	210336	MLRSFLU0	29.70212	-82.100401	Round 2	Year 2
120890504002068	0336	210336	HLRDFLRA	30.720264	-82.009313	Round 2	Year 2
120231109042070	0336	210336	FTWHFLXA	29.93974	-82.727713	Round 2	Year 2
120231102023063	0336	210336	WHSPFLU0	30.294103	-82.70743	Round 2	Year 2
120231109042031	0336	210336	FTWHFLU0	29.934661	-82.645762	Round 2	Year 2
120010022011004	0336	210336	ALCHFLU0	29.720073	-82.565829	Round 2	Year 2

Please use this tab to report Geocoded Information.

Census block information (Federal Information Processing Standard (FIPS) code)	NECA assigned operating company code (OCN)	Study Area Code (SAC)	Common Language Location Identifier (CLLI) code	Latitude (to six decimal places)	Longitude (to six decimal places)	CAF Phase I - Round 1 or Round 2	Indicating whether you are reporting Year 2 or Year 3 (please report each year separately)
120010018015058	0336	210336	ALCHFLU0	29.829421	-82.463387	Round 2	Year 2
120231109042076	0336	210336	FTWHFLU1	29.965169	-82.728288	Round 2	Year 2
120010019083048	0336	210336	ALCHFLU0	29.79265	-82.379051	Round 2	Year 2
120890504002062	0336	210336	HLRDFLRA	30.716566	-82.009233	Round 2	Year 2
120231109042031	0336	210336	FTWHFLU0	29.937301	-82.647155	Round 2	Year 2
120010018015058	0336	210336	ALCHFLU0	29.831443	-82.462012	Round 2	Year 2
120231109042031	0336	210336	FTWHFLU2	29.933546	-82.659259	Round 2	Year 2
120231109042024	0336	210336	FTWHFLU0	29.969695	-82.683079	Round 2	Year 2
121219706001006	0336	210336	BRFRFLU0	30.066571	-82.84693	Round 2	Year 2
120010022011004	0336	210336	ALCHFLU0	29.723366	-82.560466	Round 2	Year 2
121079502013151	0336	210336	INTRFLU2	29.68211	-81.870291	Round 2	Year 2
120010018063063	0336	210336	ALCHFLXA	29.760392	-82.514471	Round 2	Year 2
121219705002141	0336	210336	WLBFRFLU0	30.082936	-82.816808	Round 2	Year 2
120231109042053	0336	210336	FTWHFLU1	29.963127	-82.726342	Round 2	Year 2
120010019085052	0336	210336	BRKRFLU0	29.765137	-82.279469	Round 2	Year 2
121079502013188	0336	210336	INTRFLU0	29.67623	-81.860971	Round 2	Year 2
120231109042031	0336	210336	FTWHFLU2	29.933599	-82.658826	Round 2	Year 2
120231102023065	0336	210336	WHSPFLU0	30.29509	-82.708251	Round 2	Year 2
121219703024034	0336	210336	LRVLFU0	30.184188	-83.198138	Round 2	Year 2
120010019083048	0336	210336	ALCHFLU0	29.78209	-82.372831	Round 2	Year 2
121079502013163	0336	210336	INTRFLU2	29.686118	-81.857603	Round 2	Year 2
120890504004081	0336	210336	HLRDFLU0	30.63947	-81.939001	Round 2	Year 2
120231109042067	0336	210336	FTWHFLU0	29.943059	-82.704343	Round 2	Year 2
120479601003009	0336	210336	JNGSFLU0	30.59938	-83.015741	Round 2	Year 2
120010019083048	0336	210336	ALCHFLU0	29.79251	-82.379418	Round 2	Year 2
120231102023008	0336	210336	WHSPFLU0	30.31661	-82.716671	Round 2	Year 2
120231109042024	0336	210336	FTWHFLU0	29.987153	-82.707122	Round 2	Year 2
120231102023066	0336	210336	WHSPFLU0	30.29447	-82.707421	Round 2	Year 2
121219703024034	0336	210336	LRVLFU0	30.180628	-83.202744	Round 2	Year 2
120231109042031	0336	210336	FTWHFLU0	29.96685	-82.674731	Round 2	Year 2
120231109042031	0336	210336	FTWHFLU0	29.94343	-82.662641	Round 2	Year 2
120010022011004	0336	210336	ALCHFLU0	29.720066	-82.563856	Round 2	Year 2
120890504001045	0336	210336	HLRDFLU0	30.781347	-81.941615	Round 2	Year 2
120231109042024	0336	210336	FTWHFLU0	29.94949	-82.691997	Round 2	Year 2
121079502013012	0336	210336	FLRHFLU0	29.70454	-81.859301	Round 2	Year 2
120231109042005	0336	210336	FTWHFLU0	29.999348	-82.688277	Round 2	Year 2
120679601002111	0336	210336	MAYOFLPO	30.092949	-83.228581	Round 2	Year 2
120479601003041	0336	210336	JSPRFLU0	30.557536	-83.006209	Round 2	Year 2
120010020001020	0336	210336	MLRSFLU0	29.696232	-82.104706	Round 2	Year 2
121219705002138	0336	210336	WLBFRFLU0	30.089986	-82.817049	Round 2	Year 2
120010018063062	0336	210336	ALCHFLU3	29.741647	-82.501928	Round 2	Year 2

Please use this tab to report Geocoded Information.

Census block information (Federal Information Processing Standard (FIPS) code)	NECA assigned operating company code (OCN)	Study Area Code (SAC)	Common Language Location Identifier (CLLI) code	Latitude (to six decimal places)	Longitude (to six decimal places)	CAF Phase I - Round 1 or Round 2	Indicating whether you are reporting Year 2 or Year 3 (please report each year separately)
120479601003007	0336	210336	JNGSFLU0	30.596417	-83.031472	Round 2	Year 2
120010018063071	0336	210336	ALCHFLU3	29.746278	-82.524997	Round 2	Year 2
121079502013045	0336	210336	FLRHFLU0	29.70211	-81.849911	Round 2	Year 2
121079502013012	0336	210336	FLRHFLU0	29.704297	-81.859556	Round 2	Year 2
120010018011018	0336	210336	ALCHFLU0	29.825542	-82.469862	Round 2	Year 2
120231102023008	0336	210336	WHSPFLU0	30.31446	-82.714371	Round 2	Year 2
120231109042076	0336	210336	FTWHFLU1	29.96676	-82.726708	Round 2	Year 2
121219705002141	0336	210336	WLBRFLU0	30.083859	-82.816662	Round 2	Year 2
120890504001045	0336	210336	HLRDFLU0	30.784328	-81.968637	Round 2	Year 2
121079502013266	0336	210336	INTRFLU0	29.66696	-81.868251	Round 2	Year 2
120010019083034	0336	210336	ALCHFLU0	29.792515	-82.379407	Round 2	Year 2
121219706001052	0336	210336	BRFRFLU0	30.073673	-82.808198	Round 2	Year 2
120890504002008	0336	210336	HLRDFLU0	30.750575	-81.994996	Round 2	Year 2
120679602001038	0336	210336	MAYOFLU0	30.053332	-83.085718	Round 2	Year 2
120010022011006	0336	210336	ALCHFLU0	29.713027	-82.590597	Round 2	Year 2
120010019083048	0336	210336	ALCHFLU0	29.78452	-82.366451	Round 2	Year 2
120010019083034	0336	210336	ALCHFLU0	29.79225	-82.380893	Round 2	Year 2
120231109042067	0336	210336	FTWHFLU1	29.95166	-82.706496	Round 2	Year 2
121219703023059	0336	210336	LRVFLXA	30.202413	-83.133096	Round 2	Year 2
120010022011004	0336	210336	ALCHFLU0	29.720345	-82.564335	Round 2	Year 2
121079502013081	0336	210336	FLRHFLU0	29.690044	-81.851046	Round 2	Year 2
120010018015058	0336	210336	ALCHFLU3	29.81367	-82.464851	Round 2	Year 2
120231102023065	0336	210336	WHSPFLU0	30.296368	-82.708812	Round 2	Year 2
120010019071061	0336	210336	WALDFLU0	29.72075	-82.135991	Round 2	Year 2
120010018015058	0336	210336	ALCHFLU3	29.81795	-82.465061	Round 2	Year 2
121219705002026	0336	210336	WLBRFLU0	30.180657	-82.875249	Round 2	Year 2
121219705002046	0336	210336	WLBRFLU0	30.179221	-82.870181	Round 2	Year 2
120890504002041	0336	210336	HLRDFLU0	30.749194	-81.981915	Round 2	Year 2
121079502013243	0336	210336	INTRFLU0	29.670741	-81.861411	Round 2	Year 2
121219705001014	0336	210336	WLBRFLU1	30.304583	-82.81935	Round 2	Year 2
121219705001014	0336	210336	WLBRFLU1	30.30229	-82.818074	Round 2	Year 2
120231109042076	0336	210336	FTWHFLU1	29.96966	-82.740931	Round 2	Year 2
120231109042070	0336	210336	FTWHFLXA	29.937123	-82.729196	Round 2	Year 2
120231109042070	0336	210336	FTWHFLXA	29.946968	-82.726524	Round 2	Year 2
120231109042070	0336	210336	FTWHFLXA	29.93295	-82.726351	Round 2	Year 2
120231109042053	0336	210336	FTWHFLU1	29.96351	-82.721527	Round 2	Year 2
121079502013138	0336	210336	INTRFLU0	29.685096	-81.876198	Round 2	Year 2
120010018063071	0336	210336	ALCHFLU0	29.751811	-82.532671	Round 2	Year 2
120231109042024	0336	210336	FTWHFLU1	29.978038	-82.709759	Round 2	Year 2
121079502013130	0336	210336	INTRFLU2	29.685683	-81.869165	Round 2	Year 2
121079502013158	0336	210336	INTRFLU2	29.681901	-81.860848	Round 2	Year 2

Please use this tab to report Geocoded Information.

Census block information (Federal Information Processing Standard (FIPS) code)	NECA assigned operating company code (OCN)	Study Area Code (SAC)	Common Language Location Identifier (CLLI) code	Latitude (to six decimal places)	Longitude (to six decimal places)	CAF Phase I - Round 1 or Round 2	Indicating whether you are reporting Year 2 or Year 3 (please report each year separately)
121219706001004	0336	210336	WLBFLU0	30.08767	-82.850455	Round 2	Year 2
120231109042031	0336	210336	FTWHFLU0	29.959862	-82.670026	Round 2	Year 2
120231109042031	0336	210336	FTWHFLU0	29.969413	-82.676272	Round 2	Year 2
120890504002041	0336	210336	HLRDFLU0	30.73431	-81.969511	Round 2	Year 2
120231109042011	0336	210336	FTWHFLU0	29.98978	-82.679411	Round 2	Year 2
121219705002026	0336	210336	WLBFLP0	30.176155	-82.895547	Round 2	Year 2
120231109042005	0336	210336	FTWHFLU0	29.988137	-82.699008	Round 2	Year 2
120231109042024	0336	210336	FTWHFLU0	29.977662	-82.690152	Round 2	Year 2
121219703024034	0336	210336	LRVFLU0	30.180691	-83.214621	Round 2	Year 2
120890504002008	0336	210336	HLRDFLU0	30.738854	-81.990463	Round 2	Year 2
120231109042069	0336	210336	FTWHFLXA	29.9519	-82.724271	Round 2	Year 2
120231109042070	0336	210336	FTWHFLXA	29.9413	-82.729151	Round 2	Year 2
120010018015058	0336	210336	ALCHFLU3	29.813907	-82.466302	Round 2	Year 2
120010022011004	0336	210336	ALCHFLU0	29.72682	-82.572471	Round 2	Year 2
121219705001013	0336	210336	WLBFLU1	30.293653	-82.799946	Round 2	Year 2
121219706001052	0336	210336	BRFRFLU0	30.066225	-82.812256	Round 2	Year 2
120890504002041	0336	210336	HLRDFLU0	30.754813	-81.983718	Round 2	Year 2
120010022011004	0336	210336	ALCHFLU0	29.854853	-82.423083	Round 2	Year 2
120231109042070	0336	210336	FTWHFLXA	29.93796	-82.731481	Round 2	Year 2
120010019072122	0336	210336	WALDFLU0	29.7451	-82.147171	Round 2	Year 2
120231102023008	0336	210336	WHSPFLU0	30.31446	-82.714371	Round 2	Year 2
120010019072112	0336	210336	WALDFLU0	29.722296	-82.146431	Round 2	Year 2
121079502013112	0336	210336	FLRHFLU0	29.689218	-81.859874	Round 2	Year 2
121079502013060	0336	210336	INTRFLP0	29.69265	-81.855276	Round 2	Year 2
120010018015058	0336	210336	ALCHFLU3	29.82127	-82.470461	Round 2	Year 2
121079502013244	0336	210336	INTRFLU0	29.67169	-81.861881	Round 2	Year 2
120010018063088	0336	210336	ALCHFLU0	29.731359	-82.581774	Round 2	Year 2
120010022011004	0336	210336	ALCHFLU0	29.720338	-82.563613	Round 2	Year 2
120010019083048	0336	210336	ALCHFLU0	29.792416	-82.380447	Round 2	Year 2
120231109042076	0336	210336	FTWHFLU1	29.960774	-82.727231	Round 2	Year 2
120010018015058	0336	210336	ALCHFLU0	29.826719	-82.466745	Round 2	Year 2
121219706001052	0336	210336	BRFRFLU0	30.073643	-82.80074	Round 2	Year 2
120010018063062	0336	210336	ALCHFLU0	29.741777	-82.514035	Round 2	Year 2
120231109042070	0336	210336	FTWHFLXA	29.93564	-82.726991	Round 2	Year 2
120231109042024	0336	210336	FTWHFLU1	29.97452	-82.700175	Round 2	Year 2
120890504001070	0336	210336	HLRDFLU0	30.741682	-81.869729	Round 2	Year 2
120010022012013	0336	210336	ALCHFLU0	29.719352	-82.552473	Round 2	Year 2
120010019072112	0336	210336	WALDFLU0	29.72289	-82.146021	Round 2	Year 2
120231109042031	0336	210336	FTWHFLU0	29.9714	-82.674761	Round 2	Year 2
120231109042024	0336	210336	FTWHFLU1	29.974716	-82.706341	Round 2	Year 2
120010018063074	0336	210336	ALCHFLU3	29.750149	-82.507712	Round 2	Year 2

Please use this tab to report Geocoded Information.

Census block information (Federal Information Processing Standard (FIPS) code)	NECA assigned operating company code (OCN)	Study Area Code (SAC)	Common Language Location Identifier (CLLI) code	Latitude (to six decimal places)	Longitude (to six decimal places)	CAF Phase I - Round 1 or Round 2	Indicating whether you are reporting Year 2 or Year 3 (please report each year separately)
121219705002118	0336	210336	WLBRFLU0	30.094467	-82.804242	Round 2	Year 2
121219705002138	0336	210336	WLBRFLU0	30.08891	-82.816929	Round 2	Year 2
120231109042005	0336	210336	FTWHFLU0	29.99245	-82.700441	Round 2	Year 2
120231109042031	0336	210336	FTWHFLU0	29.967	-82.669011	Round 2	Year 2
120010018015058	0336	210336	ALCHFLU3	29.84112	-82.442571	Round 2	Year 2
120231109042031	0336	210336	FTWHFLU0	29.94316	-82.650181	Round 2	Year 2
120010019072112	0336	210336	WALDFLU0	29.71496	-82.151901	Round 2	Year 2
120010019071060	0336	210336	WALDFLU0	29.723883	-82.137542	Round 2	Year 2
121219706001052	0336	210336	BRFRFLU0	30.066336	-82.813107	Round 2	Year 2
120010019072125	0336	210336	WALDFLU0	29.72394	-82.142321	Round 2	Year 2
120010018015058	0336	210336	ALCHFLU3	29.819655	-82.465751	Round 2	Year 2
120231109042024	0336	210336	FTWHFLU0	29.987162	-82.705642	Round 2	Year 2
121219705002118	0336	210336	WLBRFLU0	30.094325	-82.818076	Round 2	Year 2
121219705002026	0336	210336	WLBRFLU0	30.180393	-82.876227	Round 2	Year 2
120231109042069	0336	210336	FTWHFLU1	29.959662	-82.725896	Round 2	Year 2
120231109042024	0336	210336	FTWHFLU0	29.98665	-82.682091	Round 2	Year 2
120231109042069	0336	210336	FTWHFLU1	29.955601	-82.715933	Round 2	Year 2
120010018063063	0336	210336	ALCHFLU0	29.756441	-82.511721	Round 2	Year 2
120010018015058	0336	210336	ALCHFLU3	29.84092	-82.441226	Round 2	Year 2
121079502013159	0336	210336	INTRFLU2	29.68463	-81.860471	Round 2	Year 2
120479602003067	0336	210336	JNGSFLU0	30.573621	-83.205222	Round 2	Year 2
120010019083048	0336	210336	ALCHFLU0	29.792508	-82.379425	Round 2	Year 2
121219706001052	0336	210336	BRFRFLU0	30.066757	-82.794586	Round 2	Year 2
121219705002026	0336	210336	WLBRFLU0	30.180737	-82.872706	Round 2	Year 2
121219703023059	0336	210336	LRVFLXA	30.202413	-83.133593	Round 2	Year 2
120010022011006	0336	210336	ALCHFLU0	29.717182	-82.589301	Round 2	Year 2
120231102023063	0336	210336	WHSPFLU0	30.29737	-82.709271	Round 2	Year 2
121219705002127	0336	210336	WLBRFLU0	30.086947	-82.805128	Round 2	Year 2
120479601003018	0336	210336	JNGSFLU0	30.596295	-83.017574	Round 2	Year 2
120890504004074	0336	210336	HLRDFLPO	30.643712	-81.908258	Round 2	Year 2
121219705002118	0336	210336	WLBRFLU0	30.088343	-82.804832	Round 2	Year 2
120231109042070	0336	210336	FTWHFLXA	29.955187	-82.727122	Round 2	Year 2
120010018063071	0336	210336	ALCHFLU0	29.741941	-82.525195	Round 2	Year 2
120010019083034	0336	210336	ALCHFLU0	29.79434	-82.375141	Round 2	Year 2
120890504002008	0336	210336	HLRDFLU0	30.749543	-81.998946	Round 2	Year 2
120231109042031	0336	210336	FTWHFLPO	29.951483	-82.664382	Round 2	Year 2
120010022011006	0336	210336	ALCHFLU0	29.71967	-82.574891	Round 2	Year 2
120010019071023	0336	210336	WALDFLU0	29.759534	-82.110274	Round 2	Year 2
121219703023059	0336	210336	LRVFLXA	30.202417	-83.131851	Round 2	Year 2
120231109042011	0336	210336	FTWHFLU0	29.998383	-82.67679	Round 2	Year 2
121079502013193	0336	210336	INTRFLU2	29.67996	-81.857361	Round 2	Year 2

Please use this tab to report Geocoded Information.

Census block information (Federal Information Processing Standard (FIPS) code)	NECA assigned operating company code (OCN)	Study Area Code (SAC)	Common Language Location Identifier (CLLI) code	Latitude (to six decimal places)	Longitude (to six decimal places)	CAF Phase I - Round 1 or Round 2	Indicating whether you are reporting Year 2 or Year 3 (please report each year separately)
121079502013120	0336	210336	FLRHFLU0	29.688091	-81.867903	Round 2	Year 2
120679601002132	0336	210336	MAYOFLP0	30.111408	-83.236569	Round 2	Year 2
120010019071063	0336	210336	WALDFLU0	29.719435	-82.137797	Round 2	Year 2
120010019072122	0336	210336	WALDFLU0	29.74303	-82.148301	Round 2	Year 2
120010018015058	0336	210336	ALCHFLU3	29.815668	-82.455534	Round 2	Year 2
120010022011006	0336	210336	ALCHFLU0	29.713067	-82.577238	Round 2	Year 2
120890504002041	0336	210336	HLRDFLU0	30.75779	-81.982251	Round 2	Year 2
121079502013105	0336	210336	FLRHFLU0	29.68918	-81.855091	Round 2	Year 2
120010019072112	0336	210336	WALDFLU0	29.715724	-82.150352	Round 2	Year 2
121219705003048	0336	210336	WLBRFLP0	30.159063	-82.899079	Round 2	Year 2
120231109042031	0336	210336	FTWHFLU0	29.965903	-82.671434	Round 2	Year 2
120010022011006	0336	210336	ALCHFLU0	29.713038	-82.588413	Round 2	Year 2
120010019072122	0336	210336	WALDFLU0	29.72935	-82.143091	Round 2	Year 2
120231109042024	0336	210336	FTWHFLU0	29.96007	-82.685971	Round 2	Year 2
120010018063088	0336	210336	ALCHFLU0	29.727583	-82.572122	Round 2	Year 2
120010018063071	0336	210336	ALCHFLU0	29.75622	-82.517291	Round 2	Year 2
120479601003009	0336	210336	JSPRFLXA	30.603796	-83.016503	Round 2	Year 2
120231102023066	0336	210336	WHSPFLU0	30.29591	-82.707611	Round 2	Year 2
120479601003041	0336	210336	JSPRFLU0	30.555777	-83.006156	Round 2	Year 2
121219703023059	0336	210336	LRVFLXA	30.201204	-83.13109	Round 2	Year 2
121079502013163	0336	210336	INTRFLU2	29.686085	-81.856925	Round 2	Year 2
120010018141004	0336	210336	ALCHFLRB	29.763877	-82.411817	Round 2	Year 2
120010018023016	0336	210336	ALCHFLU0	29.787032	-82.382129	Round 2	Year 2
120010022011004	0336	210336	ALCHFLU0	29.720064	-82.563616	Round 2	Year 2
121219705002140	0336	210336	WLBRFLU0	30.083512	-82.819974	Round 2	Year 2
121219705001010	0336	210336	WLBRFLU1	30.298023	-82.796723	Round 2	Year 2
120231109042070	0336	210336	FTWHFLU2	29.945041	-82.739187	Round 2	Year 2
120010022011004	0336	210336	ALCHFLU0	29.713027	-82.565428	Round 2	Year 2
121079502013121	0336	210336	FLRHFLU0	29.68984	-81.870481	Round 2	Year 2
120010018063071	0336	210336	ALCHFLU3	29.74233	-82.518951	Round 2	Year 2
121219705002026	0336	210336	WLBRFLP0	30.173016	-82.892014	Round 2	Year 2
120231109042031	0336	210336	FTWHFLU0	29.933958	-82.650914	Round 2	Year 2
120231109042031	0336	210336	FTWHFLU0	29.97173	-82.680911	Round 2	Year 2
120010019081000	0336	210336	BRKRFLU0	29.831531	-82.300877	Round 2	Year 2
120010022011004	0336	210336	ALCHFLU0	29.726175	-82.573693	Round 2	Year 2
120231109042036	0336	210336	FTWHFLU0	29.976723	-82.67583	Round 2	Year 2
120890504002041	0336	210336	HLRDFLU0	30.75678	-81.977611	Round 2	Year 2
121079502013112	0336	210336	FLRHFLU0	29.68725	-81.860001	Round 2	Year 2
120010018063071	0336	210336	ALCHFLU3	29.74472	-82.524962	Round 2	Year 2
120231109042031	0336	210336	FTWHFLU2	29.933549	-82.659235	Round 2	Year 2
120231102023065	0336	210336	WHSPFLU0	30.294328	-82.709863	Round 2	Year 2

Please use this tab to report Geocoded Information.

Census block information (Federal Information Processing Standard (FIPS) code)	NECA assigned operating company code (OCN)	Study Area Code (SAC)	Common Language Location Identifier (CLLI) code	Latitude (to six decimal places)	Longitude (to six decimal places)	CAF Phase I - Round 1 or Round 2	Indicating whether you are reporting Year 2 or Year 3 (please report each year separately)
120890504004082	0336	210336	HLRDFLU0	30.641014	-81.933323	Round 2	Year 2
120010018063071	0336	210336	ALCHFLU0	29.7499	-82.527791	Round 2	Year 2
120010018063071	0336	210336	ALCHFLU3	29.744658	-82.52496	Round 2	Year 2
120231109042070	0336	210336	FTWHFLXA	29.951768	-82.72651	Round 2	Year 2
120231109042024	0336	210336	FTWHFLU1	29.974514	-82.70183	Round 2	Year 2
121219703024034	0336	210336	LRVFLU0	30.180633	-83.203381	Round 2	Year 2
121219703024034	0336	210336	LRVFLU0	30.180646	-83.199177	Round 2	Year 2
120010022011006	0336	210336	ALCHFLU0	29.713022	-82.573969	Round 2	Year 2
121219703023059	0336	210336	LRVFLU0	30.199067	-83.133905	Round 2	Year 2
120679601002110	0336	210336	MAYOFLP0	30.08649	-83.223811	Round 2	Year 2
121079502013163	0336	210336	INTRFLU2	29.68605	-81.857501	Round 2	Year 2
120010018063071	0336	210336	ALCHFLU3	29.74365	-82.525971	Round 2	Year 2
121219705002141	0336	210336	WLBFLU0	30.080836	-82.816632	Round 2	Year 2
120231109042069	0336	210336	FTWHFLXA	29.952034	-82.726204	Round 2	Year 2
120010018063071	0336	210336	ALCHFLU3	29.747429	-82.525027	Round 2	Year 2
121219705002127	0336	210336	WLBFLU0	30.08702	-82.805035	Round 2	Year 2
120890504002144	0336	210336	HLRDFLU0	30.653991	-81.943267	Round 2	Year 2
121219705002026	0336	210336	WLBFLP0	30.173067	-82.88985	Round 2	Year 2
120231109042076	0336	210336	FTWHFLU1	29.965707	-82.726845	Round 2	Year 2
120010022011006	0336	210336	ALCHFLU0	29.718245	-82.588232	Round 2	Year 2
121219705001013	0336	210336	WLBFLU1	30.294661	-82.799066	Round 2	Year 2
120010020001020	0336	210336	MLRSFLU0	29.70485	-82.099991	Round 2	Year 2
121219705001014	0336	210336	WLBFLU1	30.303947	-82.818981	Round 2	Year 2
120010018063071	0336	210336	ALCHFLU3	29.746347	-82.524998	Round 2	Year 2
120231109042070	0336	210336	FTWHFLU2	29.94439	-82.741939	Round 2	Year 2
120010018063063	0336	210336	ALCHFLU0	29.759048	-82.514172	Round 2	Year 2
121219705002118	0336	210336	WLBFLP0	30.083796	-82.794998	Round 2	Year 2
120231109042070	0336	210336	FTWHFLXA	29.937593	-82.734816	Round 2	Year 2
120890504004074	0336	210336	HLRDFLP0	30.643818	-81.909612	Round 2	Year 2
120231109042069	0336	210336	FTWHFLU1	29.957636	-82.721529	Round 2	Year 2
121079502013191	0336	210336	INTRFLU2	29.681552	-81.859552	Round 2	Year 2
120231109042031	0336	210336	FTWHFLU2	29.933277	-82.666584	Round 2	Year 2
121219705001059	0336	210336	WLBFLP0	30.264618	-82.849495	Round 2	Year 2
120010018015058	0336	210336	ALCHFLU0	29.839657	-82.459292	Round 2	Year 2
120231102023008	0336	210336	WHSPFLU0	30.31458	-82.712341	Round 2	Year 2
120010018015058	0336	210336	ALCHFLU0	29.826742	-82.466702	Round 2	Year 2
120890504002008	0336	210336	HLRDFLU0	30.73525	-81.994201	Round 2	Year 2
121079502013158	0336	210336	INTRFLU2	29.68299	-81.860981	Round 2	Year 2
120231109042076	0336	210336	FTWHFLU1	29.965393	-82.727462	Round 2	Year 2
120010018063062	0336	210336	ALCHFLU3	29.741732	-82.512286	Round 2	Year 2
120010019071023	0336	210336	WALDFLP0	29.75428	-82.119801	Round 2	Year 2

Please use this tab to report Geocoded Information.

Census block information (Federal Information Processing Standard (FIPS) code)	NECA assigned operating company code (OCN)	Study Area Code (SAC)	Common Language Location Identifier (CLLI) code	Latitude (to six decimal places)	Longitude (to six decimal places)	CAF Phase I - Round 1 or Round 2	Indicating whether you are reporting Year 2 or Year 3 (please report each year separately)
121219705002138	0336	210336	WLBRFLU0	30.087878	-82.81702	Round 2	Year 2
120890504002041	0336	210336	HLRDFLU0	30.745577	-81.978725	Round 2	Year 2
120010018063063	0336	210336	ALCHFLU0	29.756656	-82.510427	Round 2	Year 2
120010022011004	0336	210336	ALCHFLU0	29.72279	-82.557721	Round 2	Year 2
120010018011018	0336	210336	ALCHFLU0	29.836958	-82.459995	Round 2	Year 2
120890504004087	0336	210336	CLHNFLU0	30.61979	-81.974769	Round 2	Year 2
121079502013158	0336	210336	INTRFLU2	29.68426	-81.861471	Round 2	Year 2
120010018023016	0336	210336	ALCHFLU0	29.790242	-82.382078	Round 2	Year 2
120010018015058	0336	210336	ALCHFLU0	29.8469	-82.454341	Round 2	Year 2
120010018063088	0336	210336	ALCHFLU0	29.741893	-82.580408	Round 2	Year 2
120479601003041	0336	210336	JSPRFLU1	30.50193	-82.939243	Round 2	Year 2
121219705002141	0336	210336	WLBRFLU0	30.084448	-82.814018	Round 2	Year 2
120890504004082	0336	210336	HLRDFLU0	30.641274	-81.933878	Round 2	Year 2
121219705001014	0336	210336	WLBRFLU1	30.307164	-82.807349	Round 2	Year 2
120010018015058	0336	210336	ALCHFLU3	29.857909	-82.438273	Round 2	Year 2
120231102023064	0336	210336	WHSPFLU0	30.29688	-82.709061	Round 2	Year 2
120231109042031	0336	210336	FTWHFLU0	29.962477	-82.673222	Round 2	Year 2
121219705002026	0336	210336	WLBRFLP0	30.173046	-82.887301	Round 2	Year 2
121079502013109	0336	210336	FLRHFLU0	29.690366	-81.8582	Round 2	Year 2
120010018011018	0336	210336	ALCHFLU0	29.838535	-82.459835	Round 2	Year 2
120231109042070	0336	210336	FTWHFLU1	29.962049	-82.746293	Round 2	Year 2
120231109042024	0336	210336	FTWHFLU2	29.933222	-82.662263	Round 2	Year 2
120010019071064	0336	210336	WALDFLU0	29.719812	-82.138678	Round 2	Year 2
120010020001020	0336	210336	MLRSFLU0	29.70104	-82.100601	Round 2	Year 2
120231109042031	0336	210336	FTWHFLU0	29.97142	-82.673721	Round 2	Year 2
121219705002026	0336	210336	WLBRFLU0	30.177891	-82.870378	Round 2	Year 2
120010019071023	0336	210336	WALDFLU0	29.754768	-82.11695	Round 2	Year 2
121219706001052	0336	210336	BRFRFLU0	30.066329	-82.808932	Round 2	Year 2
121219706001052	0336	210336	BRFRFLU0	30.066223	-82.812526	Round 2	Year 2
120231109042070	0336	210336	FTWHFLXA	29.936258	-82.733397	Round 2	Year 2
121079502013192	0336	210336	INTRFLU2	29.68034	-81.857981	Round 2	Year 2
120010018015058	0336	210336	ALCHFLU0	29.84631	-82.456928	Round 2	Year 2
120231109042069	0336	210336	FTWHFLXA	29.945922	-82.713598	Round 2	Year 2
121219705002120	0336	210336	WLBRFLU0	30.081019	-82.805071	Round 2	Year 2
120010019083034	0336	210336	ALCHFLU0	29.792785	-82.378694	Round 2	Year 2
121219705002142	0336	210336	WLBRFLU0	30.086558	-82.814035	Round 2	Year 2
120010018015058	0336	210336	ALCHFLP0	29.856385	-82.44187	Round 2	Year 2
120010018063071	0336	210336	ALCHFLU0	29.752957	-82.526858	Round 2	Year 2
120890504002008	0336	210336	HLRDFLU0	30.756066	-81.98329	Round 2	Year 2
120231109042024	0336	210336	FTWHFLU1	29.947769	-82.700153	Round 2	Year 2
120231109042070	0336	210336	FTWHFLU1	29.96264	-82.733041	Round 2	Year 2

Please use this tab to report Geocoded Information.

Census block information (Federal Information Processing Standard (FIPS) code)	NECA assigned operating company code (OCN)	Study Area Code (SAC)	Common Language Location Identifier (CLLI) code	Latitude (to six decimal places)	Longitude (to six decimal places)	CAF Phase I - Round 1 or Round 2	Indicating whether you are reporting Year 2 or Year 3 (please report each year separately)
120231102023008	0336	210336	WHSPFLU0	30.31446	-82.714371	Round 2	Year 2
120890504001045	0336	210336	HLRDFLU1	30.81252	-81.920895	Round 2	Year 2
120010019071012	0336	210336	WALDFLU0	29.760014	-82.100334	Round 2	Year 2
121219705002026	0336	210336	WLBFLP0	30.176765	-82.89255	Round 2	Year 2
121219705002138	0336	210336	WLBFLU0	30.089517	-82.819724	Round 2	Year 2
120231109042031	0336	210336	FTWHFLU0	29.96223	-82.683552	Round 2	Year 2
120010020001020	0336	210336	MLRSFLU0	29.70548	-82.108111	Round 2	Year 2
120010019071063	0336	210336	WALDFLU0	29.719846	-82.137864	Round 2	Year 2
120890504001045	0336	210336	HLRDFLU0	30.779928	-81.967532	Round 2	Year 2
120479601003041	0336	210336	JSPRFLP1	30.538366	-83.023389	Round 2	Year 2
120010018015058	0336	210336	ALCHFLU0	29.843434	-82.455484	Round 2	Year 2
120010022011004	0336	210336	ALCHFLU0	29.72416	-82.570771	Round 2	Year 2
120010020001020	0336	210336	MLRSFLU0	29.680564	-82.104016	Round 2	Year 2
120231109042031	0336	210336	FTWHFLU0	29.962049	-82.68356	Round 2	Year 2
120890504002008	0336	210336	HLRDFLU0	30.756308	-81.98353	Round 2	Year 2
120010020001020	0336	210336	MLRSFLU0	29.70031	-82.109329	Round 2	Year 2
120010018063062	0336	210336	ALCHFLU3	29.74355	-82.513201	Round 2	Year 2
120010018015058	0336	210336	ALCHFLU0	29.82793	-82.464915	Round 2	Year 2
120890504001070	0336	210336	HLRDFLU1	30.746975	-81.920743	Round 2	Year 2
120231109042076	0336	210336	FTWHFLU1	29.963669	-82.726738	Round 2	Year 2
121219705002026	0336	210336	WLBFLP0	30.176838	-82.892498	Round 2	Year 2
120231109042031	0336	210336	FTWHFLU2	29.93428	-82.666021	Round 2	Year 2
120231109042053	0336	210336	FTWHFLU1	29.965543	-82.726392	Round 2	Year 2
120010020001020	0336	210336	MLRSFLU0	29.708589	-82.098632	Round 2	Year 2
121219703023059	0336	210336	LRVLFLU0	30.201827	-83.139141	Round 2	Year 2
121219705002026	0336	210336	WLBFLU0	30.17678	-82.878533	Round 2	Year 2
120010019071062	0336	210336	WALDFLU0	29.71702	-82.135842	Round 2	Year 2
121079502013049	0336	210336	INTRFLP0	29.701267	-81.853265	Round 2	Year 2
120231109042070	0336	210336	FTWHFLU2	29.939914	-82.738182	Round 2	Year 2
120010018011013	0336	210336	ALCHFLU3	29.814777	-82.493934	Round 2	Year 2
120479602003066	0336	210336	JNGSFLU0	30.57387	-83.207529	Round 2	Year 2
121079502013195	0336	210336	INTRFLU2	29.6846	-81.856501	Round 2	Year 2
121079502013202	0336	210336	INTRFLP0	29.67917	-81.849981	Round 2	Year 2
121079502013159	0336	210336	INTRFLU2	29.68391	-81.860031	Round 2	Year 2
120231109042005	0336	210336	FTWHFLU0	29.99186	-82.702641	Round 2	Year 2
120231109042076	0336	210336	FTWHFLU1	29.970913	-82.737045	Round 2	Year 2
120479601003009	0336	210336	JSPRFLXA	30.603965	-83.016631	Round 2	Year 2
120231102023008	0336	210336	WHSPFLU0	30.314342	-82.711982	Round 2	Year 2
121219705002026	0336	210336	WLBFLP0	30.173077	-82.889136	Round 2	Year 2
121219705002026	0336	210336	WLBFLU0	30.166034	-82.874504	Round 2	Year 2
120010022011006	0336	210336	ALCHFLU0	29.71369	-82.584301	Round 2	Year 2

Please use this tab to report Geocoded Information.

Census block information (Federal Information Processing Standard (FIPS) code)	NECA assigned operating company code (OCN)	Study Area Code (SAC)	Common Language Location Identifier (CLLI) code	Latitude (to six decimal places)	Longitude (to six decimal places)	CAF Phase I - Round 1 or Round 2	Indicating whether you are reporting Year 2 or Year 3 (please report each year separately)
120479601003007	0336	210336	JNGSFLU0	30.59835	-83.033001	Round 2	Year 2
121219705002026	0336	210336	WLBRFLP0	30.172663	-82.896039	Round 2	Year 2
120231109042025	0336	210336	FTWHFLU0	29.967193	-82.686099	Round 2	Year 2
120231109042070	0336	210336	FTWHFLXA	29.95548	-82.727531	Round 2	Year 2
120010022011004	0336	210336	ALCHFLU0	29.727293	-82.562891	Round 2	Year 2
121219705002026	0336	210336	WLBRFLP0	30.175878	-82.896177	Round 2	Year 2
121219705002026	0336	210336	WLBRFLU0	30.168329	-82.870942	Round 2	Year 2
121219703023059	0336	210336	LRVFLU0	30.201903	-83.139288	Round 2	Year 2
120010018015058	0336	210336	ALCHFLU3	29.81797	-82.4553	Round 2	Year 2
120010019071007	0336	210336	WALDFLU0	29.76302	-82.106749	Round 2	Year 2
121219705002125	0336	210336	WLBRFLU0	30.144596	-82.816337	Round 2	Year 2
120231109042040	0336	210336	FTWHFLU0	29.96796	-82.683791	Round 2	Year 2
121219705002120	0336	210336	WLBRFLU0	30.082783	-82.807742	Round 2	Year 2
121079502013012	0336	210336	FLRHFLU0	29.70536	-81.858811	Round 2	Year 2
121219706001052	0336	210336	BRFRFLU0	30.066334	-82.814294	Round 2	Year 2
120010018015058	0336	210336	ALCHFLU3	29.8208	-82.459111	Round 2	Year 2
120010019071062	0336	210336	WALDFLU0	29.721386	-82.136025	Round 2	Year 2
120010019072124	0336	210336	WALDFLU0	29.723142	-82.143237	Round 2	Year 2
120010020001020	0336	210336	MLRSFLU0	29.7049	-82.108081	Round 2	Year 2
120010018063088	0336	210336	ALCHFLU0	29.727587	-82.569737	Round 2	Year 2
121079502013241	0336	210336	INTRFLU0	29.66678	-81.860393	Round 2	Year 2
120890504001045	0336	210336	HLRDFLU0	30.784328	-81.968637	Round 2	Year 2
120010019083034	0336	210336	ALCHFLU0	29.79587	-82.372349	Round 2	Year 2
120231109042031	0336	210336	FTWHFLU0	29.93972	-82.651941	Round 2	Year 2
120890504001045	0336	210336	HLRDFLU0	30.784328	-81.968637	Round 2	Year 2
120890504002062	0336	210336	HLRDFLRA	30.72224	-82.012061	Round 2	Year 2
120231109042070	0336	210336	FTWHFLXA	29.946504	-82.726519	Round 2	Year 2
121219705002138	0336	210336	WLBRFLU0	30.08174	-82.819958	Round 2	Year 2
121079502013129	0336	210336	FLRHFLU0	29.685877	-81.868848	Round 2	Year 2
120010019083034	0336	210336	ALCHFLU0	29.792732	-82.375958	Round 2	Year 2
120231109042070	0336	210336	FTWHFLXA	29.937231	-82.72893	Round 2	Year 2
120231109042031	0336	210336	FTWHFLU0	29.969418	-82.675871	Round 2	Year 2
121219705002125	0336	210336	WLBRFLU0	30.094148	-82.817115	Round 2	Year 2
120890504002041	0336	210336	HLRDFLU0	30.750352	-81.982123	Round 2	Year 2
120479602003066	0336	210336	JNGSFLU0	30.570366	-83.212434	Round 2	Year 2
120010022011004	0336	210336	ALCHFLU0	29.720057	-82.563571	Round 2	Year 2
120231109042070	0336	210336	FTWHFLXA	29.93789	-82.734851	Round 2	Year 2
120231109042070	0336	210336	FTWHFLU2	29.944425	-82.741993	Round 2	Year 2
120231109042031	0336	210336	FTWHFLU0	29.941207	-82.665376	Round 2	Year 2
120010018015058	0336	210336	ALCHFLU0	29.828048	-82.464767	Round 2	Year 2
120010020001020	0336	210336	MLRSFLU0	29.709216	-82.108396	Round 2	Year 2

Please use this tab to report Geocoded Information.

Census block information (Federal Information Processing Standard (FIPS) code)	NECA assigned operating company code (OCN)	Study Area Code (SAC)	Common Language Location Identifier (CLLI) code	Latitude (to six decimal places)	Longitude (to six decimal places)	CAF Phase I - Round 1 or Round 2	Indicating whether you are reporting Year 2 or Year 3 (please report each year separately)
120890504002008	0336	210336	HLRDFLU0	30.752237	-81.988621	Round 2	Year 2
120010019071022	0336	210336	WALDFLU0	29.75858	-82.100481	Round 2	Year 2
120010019072112	0336	210336	WALDFLU0	29.715645	-82.150594	Round 2	Year 2
120231109042031	0336	210336	FTWHFLU0	29.939012	-82.666104	Round 2	Year 2
120010018063063	0336	210336	ALCHFLU0	29.756482	-82.515294	Round 2	Year 2
120231109042070	0336	210336	FTWHFLXA	29.94181	-82.730131	Round 2	Year 2
120231109042031	0336	210336	FTWHFLU0	29.938353	-82.653787	Round 2	Year 2
120231109042031	0336	210336	FTWHFLU0	29.959042	-82.67433	Round 2	Year 2
120231109042076	0336	210336	FTWHFLU1	29.962867	-82.726658	Round 2	Year 2
121079502013012	0336	210336	FLRHFLU0	29.70467	-81.858911	Round 2	Year 2
120010018023016	0336	210336	ALCHFLU0	29.7907	-82.381621	Round 2	Year 2
120231109042031	0336	210336	FTWHFLU0	29.95604	-82.671011	Round 2	Year 2
120010018063063	0336	210336	ALCHFLU0	29.756954	-82.514211	Round 2	Year 2
120231102023008	0336	210336	WHSPFLU0	30.31537	-82.716303	Round 2	Year 2
121079502013258	0336	210336	INTRFLU0	29.67403	-81.875181	Round 2	Year 2
121219706001006	0336	210336	BRFRFLU0	30.069188	-82.847028	Round 2	Year 2
120010019072122	0336	210336	WALDFLU0	29.74075	-82.142421	Round 2	Year 2
120231102023008	0336	210336	WHSPFLU0	30.31446	-82.714371	Round 2	Year 2
120890504002041	0336	210336	HLRDFLU0	30.74694	-81.980581	Round 2	Year 2
121219705002127	0336	210336	WLBFLU0	30.08947	-82.807812	Round 2	Year 2
120679601002132	0336	210336	MAYOFLPO	30.113934	-83.236589	Round 2	Year 2
120010020001020	0336	210336	MLRSFLU0	29.678423	-82.103575	Round 2	Year 2
120231109042024	0336	210336	FTWHFLU0	29.984563	-82.687807	Round 2	Year 2
121079502013244	0336	210336	INTRFLU0	29.67049	-81.862422	Round 2	Year 2
120010018063088	0336	210336	ALCHFLU0	29.728304	-82.557364	Round 2	Year 2
120010019081000	0336	210336	BRKRFLU0	29.8229	-82.289221	Round 2	Year 2
120010019083048	0336	210336	ALCHFLU0	29.792397	-82.380499	Round 2	Year 2
120010018063063	0336	210336	ALCHFLU0	29.756488	-82.51632	Round 2	Year 2
120010018015058	0336	210336	ALCHFLU3	29.813973	-82.466493	Round 2	Year 2
120231109042005	0336	210336	FTWHFLU0	29.99341	-82.704881	Round 2	Year 2
120231109042070	0336	210336	FTWHFLU1	29.961697	-82.746466	Round 2	Year 2
121219705001014	0336	210336	WLBFLU1	30.30482	-82.819487	Round 2	Year 2
121219705001014	0336	210336	WLBFLU1	30.308975	-82.820486	Round 2	Year 2
120010018015058	0336	210336	ALCHFLU0	29.843572	-82.45238	Round 2	Year 2
120890504002008	0336	210336	HLRDFLU0	30.74762	-81.990971	Round 2	Year 2
120010019081000	0336	210336	BRKRFLU0	29.831562	-82.298885	Round 2	Year 2
120679602003460	0336	210336	MAYOFLU0	29.923604	-83.272107	Round 2	Year 2
120479601003041	0336	210336	JSPRFLU0	30.558125	-83.00623	Round 2	Year 2
120231109042070	0336	210336	FTWHFLU2	29.942024	-82.738358	Round 2	Year 2
121079502013159	0336	210336	INTRFLU2	29.68484	-81.860411	Round 2	Year 2
120231109042076	0336	210336	FTWHFLU1	29.970909	-82.738885	Round 2	Year 2

Please use this tab to report Geocoded Information.

Census block information (Federal Information Processing Standard (FIPS) code)	NECA assigned operating company code (OCN)	Study Area Code (SAC)	Common Language Location Identifier (CLLI) code	Latitude (to six decimal places)	Longitude (to six decimal places)	CAF Phase I - Round 1 or Round 2	Indicating whether you are reporting Year 2 or Year 3 (please report each year separately)
120231109042031	0336	210336	FTWHFLU0	29.969371	-82.679121	Round 2	Year 2
121219705002118	0336	210336	WLBRFLU0	30.086944	-82.804812	Round 2	Year 2
121079502013202	0336	210336	INTRFLP0	29.678183	-81.849874	Round 2	Year 2
120010019083048	0336	210336	ALCHFLU0	29.792453	-82.380023	Round 2	Year 2
120010019083048	0336	210336	ALCHFLU0	29.79239	-82.379748	Round 2	Year 2
120231109042031	0336	210336	FTWHFLU0	29.95593	-82.675171	Round 2	Year 2
120010018063071	0336	210336	ALCHFLU3	29.7461	-82.526041	Round 2	Year 2
121219705002026	0336	210336	WLBRFLP0	30.175855	-82.895625	Round 2	Year 2
121079502013159	0336	210336	INTRFLU2	29.68531	-81.860431	Round 2	Year 2
120231109042031	0336	210336	FTWHFLU0	29.962487	-82.672844	Round 2	Year 2
120010018015058	0336	210336	ALCHFLU3	29.820896	-82.465827	Round 2	Year 2
120231109042024	0336	210336	FTWHFLU0	29.978756	-82.698719	Round 2	Year 2
121219703024034	0336	210336	LRVFLU0	30.183062	-83.198008	Round 2	Year 2
120231109042031	0336	210336	FTWHFLU0	29.977014	-82.67512	Round 2	Year 2
121219705002142	0336	210336	WLBRFLU0	30.086026	-82.814028	Round 2	Year 2
120479601003007	0336	210336	JNGSFLU0	30.597116	-83.043833	Round 2	Year 2
120010018063088	0336	210336	ALCHFLU0	29.727555	-82.562035	Round 2	Year 2
120679601002110	0336	210336	MAYOFLP0	30.092983	-83.224532	Round 2	Year 2
121219703023059	0336	210336	LRVFLU0	30.199067	-83.136394	Round 2	Year 2
121079502013163	0336	210336	INTRFLU2	29.685538	-81.856918	Round 2	Year 2
120890504001070	0336	210336	HLRDFLU0	30.742079	-81.86876	Round 2	Year 2
120231109042031	0336	210336	FTWHFLU1	29.933274	-82.666565	Round 2	Year 2
120010022011004	0336	210336	ALCHFLU0	29.72728	-82.562042	Round 2	Year 2
120010022012013	0336	210336	ALCHFLU0	29.718365	-82.553085	Round 2	Year 2
121219705002118	0336	210336	WLBRFLRA	30.117383	-82.801375	Round 2	Year 2
121219706001052	0336	210336	BRFRFLU0	30.072308	-82.819532	Round 2	Year 2
121219703023059	0336	210336	LRVFLXA	30.202413	-83.132681	Round 2	Year 2
120231109042024	0336	210336	FTWHFLU1	29.975135	-82.707798	Round 2	Year 2
120010022011004	0336	210336	ALCHFLU0	29.854849	-82.415874	Round 2	Year 2
121079502013041	0336	210336	FLRHFLU0	29.6988	-81.846941	Round 2	Year 2
121079502013112	0336	210336	FLRHFLU0	29.686491	-81.860591	Round 2	Year 2
120010022011006	0336	210336	ALCHFLRA	29.718486	-82.573988	Round 2	Year 2
120890504002062	0336	210336	HLRDFLRA	30.726123	-82.018188	Round 2	Year 2
121079502013120	0336	210336	FLRHFLU0	29.687872	-81.8679	Round 2	Year 2
120010020001020	0336	210336	MLRSFLU0	29.70737	-82.109801	Round 2	Year 2
120010019083034	0336	210336	ALCHFLU0	29.792531	-82.379362	Round 2	Year 2
120010019083048	0336	210336	ALCHFLU0	29.792413	-82.380454	Round 2	Year 2
120010018015058	0336	210336	ALCHFLU0	29.84344	-82.45514	Round 2	Year 2
120010018015058	0336	210336	ALCHFLU0	29.84631	-82.457024	Round 2	Year 2
120010019071022	0336	210336	WALDFLU0	29.758591	-82.101081	Round 2	Year 2
120010018015058	0336	210336	ALCHFLP0	29.856468	-82.438827	Round 2	Year 2

Please use this tab to report Geocoded Information.

Census block information (Federal Information Processing Standard (FIPS) code)	NECA assigned operating company code (OCN)	Study Area Code (SAC)	Common Language Location Identifier (CLLI) code	Latitude (to six decimal places)	Longitude (to six decimal places)	CAF Phase I - Round 1 or Round 2	Indicating whether you are reporting Year 2 or Year 3 (please report each year separately)
120231109042031	0336	210336	FTWHFLU0	29.93721	-82.656571	Round 2	Year 2
120010018015058	0336	210336	ALCHFLU0	29.846327	-82.455756	Round 2	Year 2
120231109042053	0336	210336	FTWHFLU1	29.9604	-82.724161	Round 2	Year 2
120890504002041	0336	210336	HLRDFLU0	30.738336	-81.976528	Round 2	Year 2
120231102023063	0336	210336	WHSPFLU0	30.29725	-82.709531	Round 2	Year 2
120010018015058	0336	210336	ALCHFLU0	29.83548	-82.460218	Round 2	Year 2
121219705001014	0336	210336	WLBRFLU1	30.306798	-82.807012	Round 2	Year 2
120010019071064	0336	210336	WALDFLU0	29.719007	-82.138937	Round 2	Year 2
121219705002125	0336	210336	WLBRFLU0	30.09288	-82.819901	Round 2	Year 2
121219705001011	0336	210336	WLBRFLU1	30.297836	-82.797436	Round 2	Year 2
120010022011004	0336	210336	ALCHFLU0	29.725734	-82.569317	Round 2	Year 2
120231109042070	0336	210336	FTWHFLU2	29.943924	-82.743451	Round 2	Year 2
120231109042069	0336	210336	FTWHFLU1	29.957941	-82.722141	Round 2	Year 2
120010018015058	0336	210336	ALCHFLU3	29.844242	-82.440726	Round 2	Year 2
120010022011004	0336	210336	ALCHFLU0	29.722988	-82.573702	Round 2	Year 2
120231109042024	0336	210336	FTWHFLU0	29.963449	-82.690768	Round 2	Year 2
121219705002138	0336	210336	WLBRFLU0	30.087001	-82.819834	Round 2	Year 2
120010019071066	0336	210336	WALDFLU0	29.71753	-82.138311	Round 2	Year 2
120010022011004	0336	210336	ALCHFLU0	29.72607	-82.560631	Round 2	Year 2
121219705003048	0336	210336	WLBRFLP0	30.159022	-82.901805	Round 2	Year 2
120010019085054	0336	210336	BRKRFLU0	29.780471	-82.282242	Round 2	Year 2
121079502013158	0336	210336	INTRFLU2	29.68525	-81.861051	Round 2	Year 2
121079502013230	0336	210336	INTRFLU0	29.673917	-81.855568	Round 2	Year 2
120010018063062	0336	210336	ALCHFLU3	29.741687	-82.506579	Round 2	Year 2
121079502013145	0336	210336	INTRFLU0	29.681554	-81.872887	Round 2	Year 2
120231109042031	0336	210336	FTWHFLU0	29.966174	-82.671718	Round 2	Year 2
120010018015058	0336	210336	ALCHFLU3	29.812735	-82.465754	Round 2	Year 2
120010019085054	0336	210336	BRKRFLU0	29.78764	-82.286621	Round 2	Year 2
120231109042076	0336	210336	FTWHFLU1	29.9628	-82.727051	Round 2	Year 2
120890504002008	0336	210336	HLRDFLU0	30.751606	-81.993124	Round 2	Year 2
120010018015058	0336	210336	ALCHFLU3	29.812894	-82.465487	Round 2	Year 2
121219706001052	0336	210336	BRFRFLU0	30.068138	-82.819472	Round 2	Year 2
121219705002125	0336	210336	WLBRFLRA	30.14277	-82.816017	Round 2	Year 2
120890504002008	0336	210336	HLRDFLU0	30.755375	-81.983862	Round 2	Year 2
120231109042031	0336	210336	FTWHFLP0	29.951807	-82.662515	Round 2	Year 2
120231109042076	0336	210336	FTWHFLU1	29.9707	-82.738751	Round 2	Year 2
120890504002041	0336	210336	HLRDFLU0	30.737277	-81.971031	Round 2	Year 2
120231109042031	0336	210336	FTWHFLU0	29.938627	-82.65484	Round 2	Year 2
121219705002026	0336	210336	WLBRFLU0	30.180389	-82.875933	Round 2	Year 2
120010018063071	0336	210336	ALCHFLU0	29.754587	-82.527223	Round 2	Year 2
121219705002026	0336	210336	WLBRFLP0	30.172803	-82.889124	Round 2	Year 2

Please use this tab to report Geocoded Information.

Census block information (Federal Information Processing Standard (FIPS) code)	NECA assigned operating company code (OCN)	Study Area Code (SAC)	Common Language Location Identifier (CLLI) code	Latitude (to six decimal places)	Longitude (to six decimal places)	CAF Phase I - Round 1 or Round 2	Indicating whether you are reporting Year 2 or Year 3 (please report each year separately)
121219706001052	0336	210336	WLBRFLP0	30.073673	-82.79822	Round 2	Year 2
121219705002026	0336	210336	WLBRFLP0	30.172653	-82.894965	Round 2	Year 2
120010018015058	0336	210336	ALCHFLU0	29.825655	-82.469031	Round 2	Year 2
120890504001045	0336	210336	HLRDFLU0	30.784328	-81.968637	Round 2	Year 2
120010018063088	0336	210336	ALCHFLU0	29.727607	-82.578001	Round 2	Year 2
120890504001074	0336	210336	HLRDFLU1	30.748103	-81.921096	Round 2	Year 2
120890504001045	0336	210336	HLRDFLU0	30.784328	-81.968637	Round 2	Year 2
120231109042070	0336	210336	FTWHFLXA	29.939865	-82.727358	Round 2	Year 2
120890504001070	0336	210336	HLRDFLU0	30.738976	-81.87287	Round 2	Year 2
120231109042005	0336	210336	FTWHFLU0	29.996719	-82.697797	Round 2	Year 2
120231109042031	0336	210336	FTWHFLU0	29.947022	-82.661173	Round 2	Year 2
120231109042031	0336	210336	FTWHFLU0	29.951555	-82.66125	Round 2	Year 2
120010018063071	0336	210336	ALCHFLU0	29.756254	-82.522155	Round 2	Year 2
121219705001059	0336	210336	WLBRFLP0	30.258484	-82.854833	Round 2	Year 2
120231109042028	0336	210336	FTWHFLU0	29.963287	-82.691431	Round 2	Year 2
120890504002008	0336	210336	HLRDFLU0	30.7368	-81.993371	Round 2	Year 2
120010022011004	0336	210336	ALCHFLU0	29.720063	-82.563575	Round 2	Year 2
120890504002062	0336	210336	HLRDFLRA	30.720037	-82.009619	Round 2	Year 2
120010019081000	0336	210336	BRKRFLP0	29.853213	-82.313941	Round 2	Year 2
120890504001045	0336	210336	HLRDFLU0	30.784328	-81.968637	Round 2	Year 2
120231102023063	0336	210336	WHSPFLU0	30.296661	-82.708773	Round 2	Year 2
120231109042031	0336	210336	FTWHFLU0	29.937263	-82.649442	Round 2	Year 2
120231109042069	0336	210336	FTWHFLXA	29.94822	-82.725831	Round 2	Year 2
120010018015058	0336	210336	ALCHFLU3	29.813437	-82.465833	Round 2	Year 2
120010019085054	0336	210336	BRKRFLU0	29.787997	-82.282846	Round 2	Year 2
120010019085054	0336	210336	BRKRFLU0	29.78902	-82.286601	Round 2	Year 2
120010019071012	0336	210336	WALDFLU0	29.7599	-82.101054	Round 2	Year 2
120231109042031	0336	210336	FTWHFLU0	29.938363	-82.652517	Round 2	Year 2
120890504002008	0336	210336	HLRDFLU0	30.753388	-81.999246	Round 2	Year 2
120010020001020	0336	210336	WALDFLXA	29.716853	-82.136533	Round 2	Year 2
120231102023066	0336	210336	WHSPFLU0	30.29647	-82.708885	Round 2	Year 2
120010018015058	0336	210336	ALCHFLU0	29.82672	-82.466744	Round 2	Year 2
120010018015058	0336	210336	ALCHFLU3	29.813005	-82.465523	Round 2	Year 2
120010022011006	0336	210336	ALCHFLU0	29.72561	-82.581771	Round 2	Year 2
120010018063071	0336	210336	ALCHFLU3	29.741798	-82.520165	Round 2	Year 2
120010018063071	0336	210336	ALCHFLU3	29.742926	-82.51437	Round 2	Year 2
120010019083045	0336	210336	ALCHFLU0	29.78325	-82.363151	Round 2	Year 2
120010020001020	0336	210336	MLRSFLU0	29.71259	-82.119311	Round 2	Year 2
120010019071023	0336	210336	WALDFLU0	29.759614	-82.105774	Round 2	Year 2
120010018015058	0336	210336	ALCHFLU0	29.829348	-82.463448	Round 2	Year 2
121219703024034	0336	210336	LRVFLU0	30.18584	-83.214813	Round 2	Year 2

Please use this tab to report Geocoded Information.

Census block information (Federal Information Processing Standard (FIPS) code)	NECA assigned operating company code (OCN)	Study Area Code (SAC)	Common Language Location Identifier (CLLI) code	Latitude (to six decimal places)	Longitude (to six decimal places)	CAF Phase I - Round 1 or Round 2	Indicating whether you are reporting Year 2 or Year 3 (please report each year separately)
120890504001045	0336	210336	HLRDFLU0	30.784328	-81.968637	Round 2	Year 2
121219705002138	0336	210336	WLBRFLU0	30.088523	-82.819712	Round 2	Year 2
120010022011004	0336	210336	ALCHFLU0	29.727243	-82.55712	Round 2	Year 2
120890504004087	0336	210336	CLHNFLU0	30.619818	-81.973782	Round 2	Year 2
120231109042031	0336	210336	FTWHFLU0	29.965649	-82.680179	Round 2	Year 2
120231109042070	0336	210336	FTWHFLXA	29.943876	-82.726489	Round 2	Year 2
121219703023059	0336	210336	LRVLFLU0	30.199067	-83.133645	Round 2	Year 2
120231109042069	0336	210336	FTWHFLXA	29.937863	-82.71384	Round 2	Year 2
121079502013068	0336	210336	FLRHFLU0	29.69388	-81.849931	Round 2	Year 2
121219706001052	0336	210336	BRFRFLU0	30.068621	-82.819642	Round 2	Year 2
121219703024034	0336	210336	LVOKFLPO	30.180501	-83.208891	Round 2	Year 2
120010018015058	0336	210336	ALCHFLU0	29.82992	-82.462992	Round 2	Year 2
120010018063071	0336	210336	ALCHFLU0	29.75247	-82.527168	Round 2	Year 2
120890504004087	0336	210336	CLHNFLU0	30.620614	-81.979736	Round 2	Year 2
120010019083034	0336	210336	ALCHFLU0	29.79212	-82.376361	Round 2	Year 2
120890504002136	0336	210336	CLHNFLU0	30.62118	-81.984031	Round 2	Year 2
120231102023063	0336	210336	WHSPFLU0	30.29718	-82.709901	Round 2	Year 2
120231109042028	0336	210336	FTWHFLU0	29.967936	-82.691582	Round 2	Year 2
120231102023008	0336	210336	WHSPFLU0	30.31455	-82.715221	Round 2	Year 2
120010018015058	0336	210336	ALCHFLPO	29.85808	-82.442671	Round 2	Year 2
120010019071063	0336	210336	WALDFLU0	29.71892	-82.137792	Round 2	Year 2
120010022011004	0336	210336	ALCHFLU0	29.713047	-82.569025	Round 2	Year 2
121079502013174	0336	210336	INTRFLU2	29.678576	-81.869477	Round 2	Year 2
120890504002041	0336	210336	HLRDFLU0	30.746943	-81.980801	Round 2	Year 2
120890504001045	0336	210336	HLRDFLU0	30.784328	-81.968637	Round 2	Year 2
120890504004081	0336	210336	HLRDFLU0	30.642777	-81.94086	Round 2	Year 2
121219703023059	0336	210336	LRVLFLU0	30.199067	-83.133533	Round 2	Year 2
120010018015058	0336	210336	ALCHFLU0	29.857046	-82.455241	Round 2	Year 2
120010019081000	0336	210336	BRKRFLPO	29.85531	-82.315401	Round 2	Year 2
120010019072125	0336	210336	WALDFLU0	29.72401	-82.141691	Round 2	Year 2
120010018015058	0336	210336	ALCHFLU0	29.828536	-82.464393	Round 2	Year 2
121219703024034	0336	210336	LRVLFLU0	30.187621	-83.207559	Round 2	Year 2
121219703024034	0336	210336	LRVLFLU0	30.183237	-83.214775	Round 2	Year 2
120010022011004	0336	210336	ALCHFLU0	29.713047	-82.5678	Round 2	Year 2
121219705002125	0336	210336	WLBRFLU0	30.093757	-82.819772	Round 2	Year 2
120010018063071	0336	210336	ALCHFLU0	29.75611	-82.527961	Round 2	Year 2
120231109042031	0336	210336	FTWHFLU0	29.933822	-82.650404	Round 2	Year 2
120231102023000	0336	210336	WHSPFLU0	30.31465	-82.707631	Round 2	Year 2
120231109042031	0336	210336	FTWHFLU0	29.93969	-82.662831	Round 2	Year 2
121219705002138	0336	210336	WLBRFLU0	30.086432	-82.816903	Round 2	Year 2
120231109042024	0336	210336	FTWHFLU1	29.976665	-82.709752	Round 2	Year 2

Please use this tab to report Geocoded Information.

Census block information (Federal Information Processing Standard (FIPS) code)	NECA assigned operating company code (OCN)	Study Area Code (SAC)	Common Language Location Identifier (CLLI) code	Latitude (to six decimal places)	Longitude (to six decimal places)	CAF Phase I - Round 1 or Round 2	Indicating whether you are reporting Year 2 or Year 3 (please report each year separately)
121219705002120	0336	210336	WLBRFLU0	30.080374	-82.807721	Round 2	Year 2
120231109042070	0336	210336	FTWHFLXA	29.939937	-82.726772	Round 2	Year 2
120010022011006	0336	210336	ALCHFLU0	29.717248	-82.588446	Round 2	Year 2
121219705002138	0336	210336	WLBRFLU0	30.082275	-82.819961	Round 2	Year 2
121079502013068	0336	210336	FLRHFLU0	29.692626	-81.849308	Round 2	Year 2
120679601002110	0336	210336	MAYOFLP0	30.09295	-83.223868	Round 2	Year 2
120010022012013	0336	210336	ALCHFLU0	29.715311	-82.555289	Round 2	Year 2
121219705002026	0336	210336	WLBRFLP0	30.175065	-82.897186	Round 2	Year 2
120010018015058	0336	210336	ALCHFLU3	29.823203	-82.471706	Round 2	Year 2
120010019072122	0336	210336	WALDFLU0	29.74347	-82.145821	Round 2	Year 2
120479601003009	0336	210336	JSPRFLXA	30.603999	-83.016657	Round 2	Year 2
120231109042031	0336	210336	FTWHFLU0	29.96336	-82.668981	Round 2	Year 2
120231109042031	0336	210336	FTWHFLU0	29.969533	-82.671035	Round 2	Year 2
120890504002008	0336	210336	HLRDFLU0	30.735042	-81.99562	Round 2	Year 2
120231109042011	0336	210336	FTWHFLU0	30.000441	-82.676813	Round 2	Year 2
120679601002110	0336	210336	MAYOFLP0	30.091147	-83.223703	Round 2	Year 2
120231109042031	0336	210336	FTWHFLU0	29.965807	-82.675063	Round 2	Year 2
121219705002026	0336	210336	WLBRFLP0	30.171769	-82.885041	Round 2	Year 2
121219706001052	0336	210336	WLBRFLP0	30.073742	-82.800995	Round 2	Year 2
120010019072122	0336	210336	WALDFLU0	29.74001	-82.145771	Round 2	Year 2
121219705001059	0336	210336	WLBRFLP0	30.264897	-82.850565	Round 2	Year 2
120479601003009	0336	210336	JNGSFLU0	30.601436	-83.014845	Round 2	Year 2
120890504004082	0336	210336	HLRDFLU0	30.641755	-81.935204	Round 2	Year 2
120010018063071	0336	210336	ALCHFLU3	29.747368	-82.525342	Round 2	Year 2
120890504004082	0336	210336	HLRDFLU0	30.644587	-81.946254	Round 2	Year 2
121079502013041	0336	210336	FLRHFLU0	29.696774	-81.847029	Round 2	Year 2
120231109042031	0336	210336	FTWHFLU0	29.976723	-82.675822	Round 2	Year 2
120231109042031	0336	210336	FTWHFLP0	29.95057	-82.667311	Round 2	Year 2
120010019071066	0336	210336	WALDFLU0	29.717694	-82.139627	Round 2	Year 2
120010022012013	0336	210336	ALCHFLU0	29.712782	-82.552186	Round 2	Year 2
120231109042031	0336	210336	FTWHFLU0	29.937123	-82.64903	Round 2	Year 2
120890504001045	0336	210336	HLRDFLU0	30.784328	-81.968637	Round 2	Year 2
120231109042031	0336	210336	FTWHFLU0	29.959672	-82.683704	Round 2	Year 2
120231109042024	0336	210336	FTWHFLU0	29.96879	-82.686631	Round 2	Year 2
120010018015058	0336	210336	ALCHFLP0	29.85808	-82.439791	Round 2	Year 2
120010022011004	0336	210336	ALCHFLU0	29.724487	-82.569768	Round 2	Year 2
120231109042031	0336	210336	FTWHFLU0	29.97265	-82.681051	Round 2	Year 2
121219705002141	0336	210336	WLBRFLU0	30.08311	-82.816667	Round 2	Year 2
120890504002041	0336	210336	HLRDFLU0	30.74778	-81.980801	Round 2	Year 2
120010019081000	0336	210336	BRKRFLU0	29.842324	-82.308183	Round 2	Year 2
121079502013173	0336	210336	INTRFLU2	29.68062	-81.868341	Round 2	Year 2

Please use this tab to report Geocoded Information.

Census block information (Federal Information Processing Standard (FIPS) code)	NECA assigned operating company code (OCN)	Study Area Code (SAC)	Common Language Location Identifier (CLLI) code	Latitude (to six decimal places)	Longitude (to six decimal places)	CAF Phase I - Round 1 or Round 2	Indicating whether you are reporting Year 2 or Year 3 (please report each year separately)
120890504002041	0336	210336	HLRDFLU0	30.739508	-81.977107	Round 2	Year 2
120010020001020	0336	210336	MLRSFLU0	29.701313	-82.109236	Round 2	Year 2
120010018015058	0336	210336	ALCHFLU0	29.825897	-82.468507	Round 2	Year 2
120010022011004	0336	210336	ALCHFLU0	29.85483	-82.418859	Round 2	Year 2
120231102023000	0336	210336	WHSPFLU0	30.31365	-82.711771	Round 2	Year 2
120010019071023	0336	210336	WALDFLU0	29.75918	-82.112471	Round 2	Year 2
120010019081000	0336	210336	BRKRFLU0	29.854925	-82.329406	Round 2	Year 2
120231109042031	0336	210336	FTWHFLU0	29.97508	-82.672261	Round 2	Year 2
120010018063062	0336	210336	ALCHFLU3	29.741719	-82.510578	Round 2	Year 2
120010020001020	0336	210336	MLRSFLU0	29.706586	-82.109102	Round 2	Year 2
120010020001020	0336	210336	MLRSFLU0	29.70343	-82.108011	Round 2	Year 2
120010022011004	0336	210336	ALCHFLU0	29.727293	-82.570852	Round 2	Year 2
121079502013120	0336	210336	FLRHFLU0	29.68821	-81.868041	Round 2	Year 2
120231109042031	0336	210336	FTWHFLU0	29.962134	-82.683556	Round 2	Year 2
120231109042069	0336	210336	FTWHFLXA	29.9537	-82.725321	Round 2	Year 2
120010022011006	0336	210336	ALCHFLU0	29.713077	-82.581639	Round 2	Year 2
121219706001052	0336	210336	BRFRFLU0	30.071107	-82.816213	Round 2	Year 2
120890504002008	0336	210336	HLRDFLU0	30.755484	-81.983827	Round 2	Year 2
120010019081000	0336	210336	BRKRFLU0	29.82364	-82.287351	Round 2	Year 2
120010018063062	0336	210336	ALCHFLU3	29.741943	-82.506702	Round 2	Year 2
121079502013241	0336	210336	INTRFLU0	29.666067	-81.860367	Round 2	Year 2
120890504002008	0336	210336	HLRDFLU0	30.755435	-81.983842	Round 2	Year 2
121219705002140	0336	210336	WLBFLU0	30.082235	-82.819643	Round 2	Year 2
120010019072122	0336	210336	WALDFLU0	29.73998	-82.147851	Round 2	Year 2
120890504004082	0336	210336	HLRDFLU0	30.64164	-81.933711	Round 2	Year 2
120679601002132	0336	210336	MAYOFLP0	30.104341	-83.244827	Round 2	Year 2
120890504002041	0336	210336	HLRDFLU0	30.75914	-81.981061	Round 2	Year 2
120679602001038	0336	210336	MAYOFLU0	30.051235	-83.086976	Round 2	Year 2
121079502013160	0336	210336	INTRFLU2	29.6828	-81.859031	Round 2	Year 2
120890504004082	0336	210336	HLRDFLU0	30.642817	-81.938241	Round 2	Year 2
120231109042076	0336	210336	FTWHFLU1	29.961338	-82.726475	Round 2	Year 2
121079502013166	0336	210336	INTRFLU2	29.681791	-81.862562	Round 2	Year 2
120010019081000	0336	210336	BRKRFLU0	29.831507	-82.302422	Round 2	Year 2
120010018015058	0336	210336	ALCHFLU3	29.83941	-82.442561	Round 2	Year 2
120231109042025	0336	210336	FTWHFLU0	29.964728	-82.688701	Round 2	Year 2
120231109042040	0336	210336	FTWHFLU0	29.966255	-82.682989	Round 2	Year 2
120231102023008	0336	210336	WHSPFLU0	30.31537	-82.710651	Round 2	Year 2
120010019071022	0336	210336	WALDFLU0	29.7596	-82.101001	Round 2	Year 2
120231109042024	0336	210336	FTWHFLU1	29.974876	-82.697615	Round 2	Year 2
120010019071019	0336	210336	WALDFLU0	29.759743	-82.097002	Round 2	Year 2
120231102023008	0336	210336	WHSPFLU0	30.314911	-82.715755	Round 2	Year 2

Please use this tab to report Geocoded Information.

Census block information (Federal Information Processing Standard (FIPS) code)	NECA assigned operating company code (OCN)	Study Area Code (SAC)	Common Language Location Identifier (CLLI) code	Latitude (to six decimal places)	Longitude (to six decimal places)	CAF Phase I - Round 1 or Round 2	Indicating whether you are reporting Year 2 or Year 3 (please report each year separately)
120010022011006	0336	210336	ALCHFLU0	29.715336	-82.57397	Round 2	Year 2
120679601002110	0336	210336	MAYOFLP0	30.089204	-83.226916	Round 2	Year 2
120479602003066	0336	210336	JNGSFLU0	30.573884	-83.207573	Round 2	Year 2
120231109042024	0336	210336	FTWHFLU1	29.974432	-82.706981	Round 2	Year 2
120231109042031	0336	210336	FTWHFLP0	29.951567	-82.660642	Round 2	Year 2
121219705002026	0336	210336	WLBFRFLP0	30.173228	-82.896313	Round 2	Year 2
120010018063088	0336	210336	ALCHFLU0	29.72985	-82.561041	Round 2	Year 2
121219705002118	0336	210336	WLBFRFLU0	30.086554	-82.804967	Round 2	Year 2
120890504002041	0336	210336	HLRDFLU0	30.75009	-81.981949	Round 2	Year 2
120010022011004	0336	210336	ALCHFLU0	29.724918	-82.560132	Round 2	Year 2
121079502013187	0336	210336	INTRFLU0	29.673816	-81.86174	Round 2	Year 2
120890504002008	0336	210336	HLRDFLU0	30.751439	-81.993567	Round 2	Year 2
121219705001014	0336	210336	WLBFRFLU1	30.308885	-82.807044	Round 2	Year 2
120890504002041	0336	210336	HLRDFLU0	30.748362	-81.980804	Round 2	Year 2
120010022012013	0336	210336	ALCHFLU0	29.719411	-82.552586	Round 2	Year 2
120890504002008	0336	210336	HLRDFLU0	30.751663	-81.992291	Round 2	Year 2
120890504002008	0336	210336	HLRDFLU0	30.73867	-81.995271	Round 2	Year 2
120010019085052	0336	210336	BRKRFLU0	29.776844	-82.284661	Round 2	Year 2
120231109042076	0336	210336	FTWHFLU1	29.96128	-82.727331	Round 2	Year 2
120010018063071	0336	210336	ALCHFLU0	29.747927	-82.514473	Round 2	Year 2
120479601003018	0336	210336	JNGSFLU0	30.59541	-83.012191	Round 2	Year 2
120010019083034	0336	210336	ALCHFLU0	29.79505	-82.373551	Round 2	Year 2
120010018015058	0336	210336	ALCHFLU3	29.812706	-82.465952	Round 2	Year 2
120231109042031	0336	210336	FTWHFLU0	29.97623	-82.670621	Round 2	Year 2
120010018015058	0336	210336	ALCHFLU3	29.823792	-82.471355	Round 2	Year 2
120010018015058	0336	210336	ALCHFLU3	29.82012	-82.465191	Round 2	Year 2
120479602003066	0336	210336	JNGSFLU0	30.573686	-83.207071	Round 2	Year 2
120890504002041	0336	210336	HLRDFLU0	30.750383	-81.981738	Round 2	Year 2
120231109042070	0336	210336	FTWHFLXA	29.94002	-82.727528	Round 2	Year 2
120231109042070	0336	210336	FTWHFLU2	29.94221	-82.737331	Round 2	Year 2
120231109042031	0336	210336	FTWHFLP0	29.951423	-82.666904	Round 2	Year 2
121219705002138	0336	210336	WLBFRFLU0	30.087467	-82.817018	Round 2	Year 2
120231102023063	0336	210336	WHSPFLU0	30.294067	-82.709109	Round 2	Year 2
120890504001045	0336	210336	HLRDFLU0	30.784328	-81.968637	Round 2	Year 2
120010019081000	0336	210336	BRKRFLU0	29.8566	-82.32177	Round 2	Year 2
121219705002142	0336	210336	WLBFRFLU0	30.088881	-82.814049	Round 2	Year 2
120479601003007	0336	210336	JNGSFLU0	30.59953	-83.031591	Round 2	Year 2
121079502013230	0336	210336	INTRFLP0	29.675052	-81.855823	Round 2	Year 2
120010019071007	0336	210336	WALDFLU0	29.763258	-82.106972	Round 2	Year 2
120231109042024	0336	210336	FTWHFLU0	29.984783	-82.679463	Round 2	Year 2
120890504002008	0336	210336	HLRDFLU0	30.751974	-81.989255	Round 2	Year 2

Please use this tab to report Geocoded Information.

Census block information (Federal Information Processing Standard (FIPS) code)	NECA assigned operating company code (OCN)	Study Area Code (SAC)	Common Language Location Identifier (CLLI) code	Latitude (to six decimal places)	Longitude (to six decimal places)	CAF Phase I - Round 1 or Round 2	Indicating whether you are reporting Year 2 or Year 3 (please report each year separately)
121219703023059	0336	210336	LRVFLU0	30.199077	-83.131964	Round 2	Year 2
121219705001076	0336	210336	WLBRFLP0	30.261297	-82.844977	Round 2	Year 2
120010018015058	0336	210336	ALCHFLU0	29.828922	-82.463839	Round 2	Year 2
120231109042024	0336	210336	FTWHFLU1	29.949367	-82.702528	Round 2	Year 2
121079502013192	0336	210336	INTRFLU2	29.678625	-81.858522	Round 2	Year 2
120010018015058	0336	210336	ALCHFLU0	29.8391	-82.444771	Round 2	Year 2
120010019083034	0336	210336	ALCHFLU0	29.797505	-82.372381	Round 2	Year 2
121079502013121	0336	210336	FLRHFLU0	29.69002	-81.870171	Round 2	Year 2
120231109042031	0336	210336	FTWHFLU0	29.950764	-82.690268	Round 2	Year 2
120010018063088	0336	210336	ALCHFLU0	29.74097	-82.581761	Round 2	Year 2
121079502013163	0336	210336	INTRFLU2	29.685781	-81.856801	Round 2	Year 2
121219705002138	0336	210336	WLBRFLU0	30.086942	-82.817008	Round 2	Year 2
121079502013161	0336	210336	INTRFLU2	29.684072	-81.857895	Round 2	Year 2
120231109042024	0336	210336	FTWHFLU0	29.96438	-82.692341	Round 2	Year 2
120890504001070	0336	210336	HLRDFLU0	30.741658	-81.869475	Round 2	Year 2
121219705002026	0336	210336	WLBRFLU0	30.17316	-82.870519	Round 2	Year 2
120679602001038	0336	210336	MAYOFLU0	30.101172	-83.24153	Round 2	Year 2
120890504001045	0336	210336	HLRDFLU0	30.784328	-81.968637	Round 2	Year 2
120231109042070	0336	210336	FTWHFLXA	29.93773	-82.734811	Round 2	Year 2
120890504004081	0336	210336	HLRDFLU0	30.642833	-81.9428	Round 2	Year 2
120231109042070	0336	210336	FTWHFLXA	29.939703	-82.729344	Round 2	Year 2
120010022011004	0336	210336	ALCHFLU0	29.713067	-82.57155	Round 2	Year 2
120890504002008	0336	210336	HLRDFLU0	30.73572	-81.992991	Round 2	Year 2
120890504002008	0336	210336	HLRDFLU0	30.73938	-81.990181	Round 2	Year 2
120231109042070	0336	210336	FTWHFLU2	29.94597	-82.743621	Round 2	Year 2
121219706001052	0336	210336	WLBRFLP0	30.073957	-82.796532	Round 2	Year 2
120231109042031	0336	210336	FTWHFLU0	29.96674	-82.681731	Round 2	Year 2
120231109042031	0336	210336	FTWHFLU0	29.946045	-82.661205	Round 2	Year 2
121219703023059	0336	210336	LRVFLXA	30.202386	-83.13722	Round 2	Year 2
120890504002008	0336	210336	HLRDFLU0	30.734308	-81.993048	Round 2	Year 2
120479601003009	0336	210336	JNGSFLU0	30.600524	-83.01466	Round 2	Year 2
120010019071064	0336	210336	WALDFLU0	29.719011	-82.13887	Round 2	Year 2
120890504002041	0336	210336	HLRDFLU0	30.749496	-81.98208	Round 2	Year 2
121219705002138	0336	210336	WLBRFLU0	30.089368	-82.817038	Round 2	Year 2
120010019083034	0336	210336	ALCHFLU0	29.79489	-82.372645	Round 2	Year 2
120231109042070	0336	210336	FTWHFLXA	29.93316	-82.728931	Round 2	Year 2
120231109042053	0336	210336	FTWHFLU1	29.959037	-82.723957	Round 2	Year 2
120231109042024	0336	210336	FTWHFLU0	29.978445	-82.690536	Round 2	Year 2
120010018063071	0336	210336	ALCHFLU3	29.744724	-82.524962	Round 2	Year 2
120231109042070	0336	210336	FTWHFLU2	29.94593	-82.744571	Round 2	Year 2
120010022012003	0336	210336	ALCHFLU0	29.743356	-82.541916	Round 2	Year 2

Please use this tab to report Geocoded Information.

Census block information (Federal Information Processing Standard (FIPS) code)	NECA assigned operating company code (OCN)	Study Area Code (SAC)	Common Language Location Identifier (CLLI) code	Latitude (to six decimal places)	Longitude (to six decimal places)	CAF Phase I - Round 1 or Round 2	Indicating whether you are reporting Year 2 or Year 3 (please report each year separately)
120231109042076	0336	210336	FTWHFLU1	29.96445	-82.727061	Round 2	Year 2
121219705002118	0336	210336	WLBRFLRA	30.110397	-82.799579	Round 2	Year 2
120890504002041	0336	210336	HLRDFLU0	30.755207	-81.983588	Round 2	Year 2
120890504002008	0336	210336	HLRDFLU0	30.749969	-81.996486	Round 2	Year 2
120010019072112	0336	210336	WALDFLU0	29.715758	-82.14996	Round 2	Year 2
120010022011004	0336	210336	ALCHFLU0	29.854853	-82.420399	Round 2	Year 2
120010019072112	0336	210336	WALDFLU0	29.716295	-82.148584	Round 2	Year 2
120010020001020	0336	210336	MLRSFLU0	29.695676	-82.105714	Round 2	Year 2
121219705002125	0336	210336	WLBRFLU0	30.092749	-82.8199	Round 2	Year 2
120231109042070	0336	210336	FTWHFLU2	29.943457	-82.737764	Round 2	Year 2
120231102023008	0336	210336	WHSPFLU0	30.31486	-82.713591	Round 2	Year 2
121079502013138	0336	210336	INTRFLU0	29.685368	-81.876838	Round 2	Year 2
121219706001052	0336	210336	BRFRFLU0	30.066344	-82.812769	Round 2	Year 2
120231109042076	0336	210336	FTWHFLU1	29.96486	-82.727061	Round 2	Year 2
121219706001006	0336	210336	BRFRFLU0	30.072283	-82.850922	Round 2	Year 2
120010018063088	0336	210336	ALCHFLU0	29.74136	-82.581391	Round 2	Year 2
121219705001014	0336	210336	WLBRFLU1	30.30279	-82.818355	Round 2	Year 2
121219706001006	0336	210336	BRFRFLU0	30.066808	-82.847023	Round 2	Year 2
120231102023008	0336	210336	WHSPFLU0	30.314878	-82.711172	Round 2	Year 2
121079502013103	0336	210336	INTRFLP0	29.6829	-81.854451	Round 2	Year 2
120231109042070	0336	210336	FTWHFLU1	29.966134	-82.73629	Round 2	Year 2
121219705002026	0336	210336	WLBRFLU0	30.179231	-82.870498	Round 2	Year 2
120890504002008	0336	210336	HLRDFLU0	30.734308	-81.993048	Round 2	Year 2
121219703024034	0336	210336	LRVLFLU0	30.181471	-83.214621	Round 2	Year 2
120010022011004	0336	210336	ALCHFLU0	29.727243	-82.558401	Round 2	Year 2
120010018015058	0336	210336	ALCHFLP0	29.858466	-82.438939	Round 2	Year 2
120231109042031	0336	210336	FTWHFLU0	29.938617	-82.655194	Round 2	Year 2
120479601003007	0336	210336	JNGSFLP0	30.596337	-83.039592	Round 2	Year 2
121079502013159	0336	210336	INTRFLU2	29.681548	-81.859868	Round 2	Year 2
120010019071062	0336	210336	WALDFLU0	29.719972	-82.136272	Round 2	Year 2
120231109042070	0336	210336	FTWHFLXA	29.955187	-82.727088	Round 2	Year 2
120010019072122	0336	210336	WALDFLU0	29.73427	-82.147141	Round 2	Year 2
121219705002026	0336	210336	WLBRFLP0	30.17293	-82.890745	Round 2	Year 2
121079502011037	0336	210336	FLRHFLU0	29.689344	-81.874378	Round 2	Year 2
120010020001020	0336	210336	MLRSFLU0	29.709166	-82.108408	Round 2	Year 2
120231102023008	0336	210336	WHSPFLU0	30.31446	-82.714371	Round 2	Year 2
120231109042031	0336	210336	FTWHFLU0	29.93951	-82.655051	Round 2	Year 2
120010019083034	0336	210336	ALCHFLU0	29.79354	-82.370821	Round 2	Year 2
120679602001038	0336	210336	MAYOFLU0	30.052684	-83.090515	Round 2	Year 2
121079502013212	0336	210336	INTRFLP0	29.67493	-81.849361	Round 2	Year 2
120231102023066	0336	210336	WHSPFLU0	30.296391	-82.708286	Round 2	Year 2

Please use this tab to report Geocoded Information.

Census block information (Federal Information Processing Standard (FIPS) code)	NECA assigned operating company code (OCN)	Study Area Code (SAC)	Common Language Location Identifier (CLLI) code	Latitude (to six decimal places)	Longitude (to six decimal places)	CAF Phase I - Round 1 or Round 2	Indicating whether you are reporting Year 2 or Year 3 (please report each year separately)
120231109042070	0336	210336	FTWHFLXA	29.94048	-82.729131	Round 2	Year 2
120890504002008	0336	210336	HLRDFLU0	30.734308	-81.993048	Round 2	Year 2
120231109042069	0336	210336	FTWHFLXA	29.938894	-82.713808	Round 2	Year 2
120890504002008	0336	210336	HLRDFLU0	30.750628	-81.9936	Round 2	Year 2
121219705001014	0336	210336	WLBRFLU1	30.300104	-82.814466	Round 2	Year 2
120010019083034	0336	210336	ALCHFLU0	29.792469	-82.380054	Round 2	Year 2
120010018011018	0336	210336	ALCHFLU0	29.82646	-82.467953	Round 2	Year 2
121079502013202	0336	210336	INTRFLPO	29.68096	-81.850031	Round 2	Year 2
120479602003066	0336	210336	JNGSFLU0	30.573927	-83.207768	Round 2	Year 2
120890504001045	0336	210336	HLRDFLU0	30.779928	-81.967532	Round 2	Year 2
120231102023008	0336	210336	WHSPFLU0	30.314114	-82.712318	Round 2	Year 2
120010018063071	0336	210336	ALCHFLU0	29.745339	-82.514413	Round 2	Year 2
120479601003007	0336	210336	JNGSFLPO	30.596092	-83.051677	Round 2	Year 2
120010020001020	0336	210336	MLRSFLU0	29.704149	-82.099387	Round 2	Year 2
120010022011004	0336	210336	ALCHFLU0	29.721463	-82.569652	Round 2	Year 2
121219706001052	0336	210336	BRFRFLU0	30.066506	-82.804811	Round 2	Year 2
120231109042024	0336	210336	FTWHFLU0	29.983016	-82.684391	Round 2	Year 2
121219706001052	0336	210336	BRFRFLU0	30.066327	-82.813786	Round 2	Year 2
120890504002008	0336	210336	HLRDFLU0	30.75055	-81.990601	Round 2	Year 2
120890504002062	0336	210336	HLRDFLRA	30.721305	-82.009647	Round 2	Year 2
120010018063063	0336	210336	ALCHFLU0	29.759052	-82.514488	Round 2	Year 2
120890504004082	0336	210336	HLRDFLU0	30.64294	-81.938431	Round 2	Year 2
120010019072112	0336	210336	WALDFLU0	29.722516	-82.145745	Round 2	Year 2
120479601003007	0336	210336	JNGSFLPO	30.596317	-83.041354	Round 2	Year 2
120010022012013	0336	210336	ALCHFLU0	29.71478	-82.554141	Round 2	Year 2
120010018011018	0336	210336	ALCHFLU0	29.82736	-82.466491	Round 2	Year 2
120231109042024	0336	210336	FTWHFLU1	29.975099	-82.707482	Round 2	Year 2
120479601003007	0336	210336	JNGSFLU0	30.599143	-83.033561	Round 2	Year 2
120010022011004	0336	210336	ALCHFLU0	29.720339	-82.563733	Round 2	Year 2
120231109042031	0336	210336	FTWHFLU0	29.93795	-82.667221	Round 2	Year 2
120010018015058	0336	210336	ALCHFLPO	29.856598	-82.438792	Round 2	Year 2
120010018063088	0336	210336	ALCHFLU0	29.729817	-82.558165	Round 2	Year 2
120010019071022	0336	210336	WALDFLU0	29.759743	-82.097087	Round 2	Year 2
121079502013243	0336	210336	INTRFLU0	29.670515	-81.86073	Round 2	Year 2
121219706001052	0336	210336	BRFRFLU0	30.072648	-82.819537	Round 2	Year 2
120890504002008	0336	210336	HLRDFLU0	30.742619	-81.987835	Round 2	Year 2
121219703024034	0336	210336	LRVFLU0	30.183386	-83.214571	Round 2	Year 2
120890504002041	0336	210336	HLRDFLU0	30.755718	-81.982916	Round 2	Year 2
120010019083034	0336	210336	ALCHFLU0	29.793202	-82.372065	Round 2	Year 2
120679601002111	0336	210336	MAYOFLPO	30.092928	-83.230004	Round 2	Year 2
120010019083034	0336	210336	ALCHFLU0	29.795743	-82.372342	Round 2	Year 2

Please use this tab to report Geocoded Information.

Census block information (Federal Information Processing Standard (FIPS) code)	NECA assigned operating company code (OCN)	Study Area Code (SAC)	Common Language Location Identifier (CLLI) code	Latitude (to six decimal places)	Longitude (to six decimal places)	CAF Phase I - Round 1 or Round 2	Indicating whether you are reporting Year 2 or Year 3 (please report each year separately)
120231109042031	0336	210336	FTWHFLU0	29.95972	-82.669852	Round 2	Year 2
120010019083034	0336	210336	ALCHFLU0	29.79408	-82.372568	Round 2	Year 2
120890504001045	0336	210336	HLRDFLU0	30.779928	-81.967532	Round 2	Year 2
120010019083034	0336	210336	ALCHFLU0	29.792417	-82.380443	Round 2	Year 2
120010019081000	0336	210336	BRKRFLU0	29.831557	-82.299142	Round 2	Year 2
120010022011006	0336	210336	ALCHFLU0	29.71811	-82.588232	Round 2	Year 2
121219706001006	0336	210336	BRFRFLU0	30.07113	-82.850912	Round 2	Year 2
120679601002110	0336	210336	MAYOFLP0	30.090397	-83.22383	Round 2	Year 2
121219703023059	0336	210336	LRVLFLU0	30.20241	-83.13409	Round 2	Year 2
121219705002120	0336	210336	WLBRFLU0	30.085004	-82.805839	Round 2	Year 2
120890504004081	0336	210336	HLRDFLU0	30.641173	-81.934428	Round 2	Year 2
120679601002110	0336	210336	MAYOFLP0	30.093247	-83.226769	Round 2	Year 2
120890504002008	0336	210336	HLRDFLU0	30.749071	-81.99927	Round 2	Year 2
120231109042005	0336	210336	FTWHFLU0	29.99697	-82.690251	Round 2	Year 2
120890504002008	0336	210336	HLRDFLU0	30.74864	-82.001338	Round 2	Year 2
120231109042070	0336	210336	FTWHFLXA	29.937833	-82.735449	Round 2	Year 2
120890504002041	0336	210336	HLRDFLU0	30.745583	-81.977535	Round 2	Year 2
120010019081000	0336	210336	BRKRFLU0	29.854629	-82.335011	Round 2	Year 2
120231109042067	0336	210336	FTWHFLXA	29.948544	-82.713202	Round 2	Year 2
120479601003041	0336	210336	JSPRFLP1	30.538381	-83.025094	Round 2	Year 2
120231109042031	0336	210336	FTWHFLU0	29.94893	-82.662341	Round 2	Year 2
120010018015058	0336	210336	ALCHFLU3	29.811768	-82.472698	Round 2	Year 2
121219705001013	0336	210336	WLBRFLU1	30.295807	-82.799211	Round 2	Year 2
121079502013241	0336	210336	INTRFLU0	29.66914	-81.859821	Round 2	Year 2
120010019071023	0336	210336	WALDFLU0	29.759617	-82.10572	Round 2	Year 2
120070003005031	0336	210336	BRKRFLU0	29.95932	-82.265941	Round 2	Year 2
120010018063063	0336	210336	ALCHFLU0	29.756893	-82.514528	Round 2	Year 2
120231109042031	0336	210336	FTWHFLU0	29.938897	-82.661748	Round 2	Year 2
120010018063071	0336	210336	ALCHFLU0	29.753147	-82.531609	Round 2	Year 2
120010018011018	0336	210336	ALCHFLU0	29.829868	-82.463405	Round 2	Year 2
120231109042070	0336	210336	FTWHFLU2	29.945683	-82.744182	Round 2	Year 2
120010022011006	0336	210336	ALCHFLU0	29.713067	-82.584047	Round 2	Year 2
121219705002026	0336	210336	WLBRFLP0	30.176945	-82.892567	Round 2	Year 2
120890504002008	0336	210336	HLRDFLU0	30.739158	-81.991424	Round 2	Year 2
120231102023064	0336	210336	WHSPLU0	30.29638	-82.709661	Round 2	Year 2
120231109042070	0336	210336	FTWHFLU2	29.943429	-82.742805	Round 2	Year 2
121219705002120	0336	210336	WLBRFLU0	30.083263	-82.805088	Round 2	Year 2
120890504002008	0336	210336	HLRDFLU0	30.759758	-81.982048	Round 2	Year 2
120010022011004	0336	210336	ALCHFLU0	29.724119	-82.560142	Round 2	Year 2
120010022011006	0336	210336	ALCHFLU0	29.727293	-82.588397	Round 2	Year 2
120231109042032	0336	210336	FTWHFLU1	29.938763	-82.693527	Round 2	Year 2

Please use this tab to report Geocoded Information.

Census block information (Federal Information Processing Standard (FIPS) code)	NECA assigned operating company code (OCN)	Study Area Code (SAC)	Common Language Location Identifier (CLLI) code	Latitude (to six decimal places)	Longitude (to six decimal places)	CAF Phase I - Round 1 or Round 2	Indicating whether you are reporting Year 2 or Year 3 (please report each year separately)
121079502013259	0336	210336	INTRFLU0	29.67334	-81.874151	Round 2	Year 2
120010019081000	0336	210336	BRKRFLP0	29.85433	-82.315621	Round 2	Year 2
121219705001014	0336	210336	WLBFLU1	30.305205	-82.80703	Round 2	Year 2
120890504002008	0336	210336	HLRDFLU0	30.75026	-81.991021	Round 2	Year 2
121079502013244	0336	210336	INTRFLU0	29.67088	-81.861881	Round 2	Year 2
120231102023008	0336	210336	WHSPFLU0	30.31446	-82.714371	Round 2	Year 2
120010018015058	0336	210336	ALCHFLU3	29.812775	-82.465974	Round 2	Year 2
120231109042031	0336	210336	FTWHFLU0	29.944336	-82.662021	Round 2	Year 2
120231109042024	0336	210336	FTWHFLU0	29.977616	-82.690468	Round 2	Year 2
120231109042070	0336	210336	FTWHFLU1	29.95964	-82.737991	Round 2	Year 2
120010020001020	0336	210336	MLRSFLU0	29.7054	-82.099911	Round 2	Year 2
120231109042024	0336	210336	FTWHFLU1	29.950278	-82.69959	Round 2	Year 2
120231109042076	0336	210336	FTWHFLU1	29.96415	-82.728891	Round 2	Year 2
120010020001020	0336	210336	MLRSFLU0	29.70789	-82.107571	Round 2	Year 2
120010022011006	0336	210336	ALCHFLU0	29.71935	-82.576161	Round 2	Year 2
120010022011004	0336	210336	ALCHFLU0	29.720065	-82.563736	Round 2	Year 2
120679602003150	0336	210336	MAYOFLU0	29.931659	-83.274728	Round 2	Year 2
121219705002140	0336	210336	WLBFLU0	30.082487	-82.816867	Round 2	Year 2
120010018011013	0336	210336	ALCHFLU3	29.814777	-82.493877	Round 2	Year 2
120231109042069	0336	210336	FTWHFLU1	29.985047	-82.75598	Round 2	Year 2
120890504002008	0336	210336	HLRDFLU0	30.752419	-81.999384	Round 2	Year 2
120231109042076	0336	210336	FTWHFLU1	29.96527	-82.727071	Round 2	Year 2
121079502013129	0336	210336	FLRHFLU0	29.686434	-81.869552	Round 2	Year 2
120010019071023	0336	210336	WALDFLU0	29.75881	-82.110891	Round 2	Year 2
120231109042070	0336	210336	FTWHFLXA	29.937177	-82.726652	Round 2	Year 2
120231102023008	0336	210336	WHSPFLU0	30.31446	-82.714371	Round 2	Year 2
120231102023008	0336	210336	WHSPFLU0	30.3154	-82.716326	Round 2	Year 2
120231102023008	0336	210336	WHSPFLU0	30.315835	-82.707276	Round 2	Year 2
120010018015058	0336	210336	ALCHFLU3	29.816002	-82.455438	Round 2	Year 2
120231102023000	0336	210336	WHSPFLU0	30.31388	-82.711401	Round 2	Year 2
120010019081000	0336	210336	BRKRFLU0	29.86121	-82.340351	Round 2	Year 2
120231109042070	0336	210336	FTWHFLXA	29.941555	-82.726518	Round 2	Year 2
120890504001074	0336	210336	HLRDFLU1	30.750833	-81.921832	Round 2	Year 2
121219705002046	0336	210336	WLBFLU0	30.177534	-82.870335	Round 2	Year 2
120010018063071	0336	210336	ALCHFLU0	29.751831	-82.527149	Round 2	Year 2
120231109042031	0336	210336	FTWHFLU0	29.94889	-82.664401	Round 2	Year 2
121219706001006	0336	210336	BRFRFLU0	30.066331	-82.84693	Round 2	Year 2
120010018015058	0336	210336	ALCHFLU3	29.81749	-82.471391	Round 2	Year 2
121219706001052	0336	210336	BRFRFLU0	30.071049	-82.817587	Round 2	Year 2
120231109042040	0336	210336	FTWHFLU0	29.96506	-82.685511	Round 2	Year 2
120010019071023	0336	210336	WALDFLPO	29.754283	-82.118398	Round 2	Year 2

Please use this tab to report Geocoded Information.

Census block information (Federal Information Processing Standard (FIPS) code)	NECA assigned operating company code (OCN)	Study Area Code (SAC)	Common Language Location Identifier (CLLI) code	Latitude (to six decimal places)	Longitude (to six decimal places)	CAF Phase I - Round 1 or Round 2	Indicating whether you are reporting Year 2 or Year 3 (please report each year separately)
121079502013130	0336	210336	INTRFLU2	29.685683	-81.868027	Round 2	Year 2
121219705002149	0336	210336	WLBRFLU0	30.082314	-82.810692	Round 2	Year 2
120010019072122	0336	210336	WALDFLU0	29.74304	-82.149861	Round 2	Year 2
120231109042070	0336	210336	FTWHFLXA	29.9376	-82.734011	Round 2	Year 2
120231109042024	0336	210336	FTWHFLU1	29.985113	-82.705013	Round 2	Year 2
121079502013216	0336	210336	INTRFLPO	29.67715	-81.852081	Round 2	Year 2
120231109042031	0336	210336	FTWHFLU0	29.933768	-82.647059	Round 2	Year 2
121079502013168	0336	210336	INTRFLU2	29.68051	-81.863351	Round 2	Year 2
120231109042024	0336	210336	FTWHFLU0	29.949397	-82.692098	Round 2	Year 2
120231109042030	0336	210336	FTWHFLU0	29.97152	-82.683961	Round 2	Year 2
120010018063063	0336	210336	ALCHFLU0	29.756471	-82.514135	Round 2	Year 2
120010022011004	0336	210336	ALCHFLU0	29.725737	-82.569146	Round 2	Year 2
120010018063088	0336	210336	ALCHFLU0	29.727613	-82.581253	Round 2	Year 2
120231109042031	0336	210336	FTWHFLU0	29.93824	-82.647851	Round 2	Year 2
120010018063071	0336	210336	ALCHFLU3	29.74472	-82.525278	Round 2	Year 2
120010022011006	0336	210336	ALCHFLU0	29.713067	-82.584297	Round 2	Year 2
120010018015058	0336	210336	ALCHFLU3	29.813627	-82.46601	Round 2	Year 2
120010018015058	0336	210336	ALCHFLU0	29.843052	-82.458609	Round 2	Year 2
120679602003150	0336	210336	MAYOFLU0	29.930693	-83.274833	Round 2	Year 2
120231109042040	0336	210336	FTWHFLU0	29.964739	-82.684489	Round 2	Year 2
120890504002041	0336	210336	HLRDFLU0	30.755665	-81.979381	Round 2	Year 2
120010018011013	0336	210336	ALCHFLU3	29.820993	-82.493607	Round 2	Year 2
121219703024034	0336	210336	LRVLFLU0	30.18451	-83.198126	Round 2	Year 2
121219703023059	0336	210336	LRVLFLU0	30.198959	-83.133009	Round 2	Year 2
120010019083034	0336	210336	ALCHFLU0	29.792523	-82.379385	Round 2	Year 2
120231109042025	0336	210336	FTWHFLU0	29.965587	-82.688688	Round 2	Year 2
120010018015058	0336	210336	ALCHFLU0	29.828941	-82.463821	Round 2	Year 2
121219705002118	0336	210336	WLBRFLU0	30.094337	-82.816582	Round 2	Year 2
120890504002008	0336	210336	HLRDFLU0	30.74919	-81.996991	Round 2	Year 2
121219703023059	0336	210336	LRVLFLXA	30.200375	-83.131097	Round 2	Year 2
121079502013162	0336	210336	INTRFLU2	29.68263	-81.857694	Round 2	Year 2
120010019072119	0336	210336	WALDFLU0	29.716956	-82.145863	Round 2	Year 2
120010019072112	0336	210336	WALDFLU0	29.722333	-82.146679	Round 2	Year 2
120010022012003	0336	210336	ALCHFLU0	29.718162	-82.545449	Round 2	Year 2
120010019072119	0336	210336	WALDFLU0	29.715199	-82.150961	Round 2	Year 2
120010018063062	0336	210336	ALCHFLU3	29.741725	-82.511354	Round 2	Year 2
120231109042069	0336	210336	FTWHFLXA	29.951303	-82.7262	Round 2	Year 2
120010018063071	0336	210336	ALCHFLU0	29.755695	-82.528979	Round 2	Year 2
120890504002041	0336	210336	HLRDFLU0	30.754682	-81.983762	Round 2	Year 2
121079502013081	0336	210336	FLRHFLU0	29.689411	-81.851663	Round 2	Year 2
120231109042070	0336	210336	FTWHFLXA	29.95094	-82.727171	Round 2	Year 2

Please use this tab to report Geocoded Information.

Census block information (Federal Information Processing Standard (FIPS) code)	NECA assigned operating company code (OCN)	Study Area Code (SAC)	Common Language Location Identifier (CLLI) code	Latitude (to six decimal places)	Longitude (to six decimal places)	CAF Phase I - Round 1 or Round 2	Indicating whether you are reporting Year 2 or Year 3 (please report each year separately)
120890504001045	0336	210336	HLRDFLU0	30.779474	-81.951747	Round 2	Year 2
120010022012003	0336	210336	ALCHFLU0	29.713289	-82.545849	Round 2	Year 2
120231109042024	0336	210336	FTWHFLU0	29.96819	-82.690402	Round 2	Year 2
120010019081000	0336	210336	BRKRFLU0	29.831508	-82.302386	Round 2	Year 2
120231102023008	0336	210336	WHSPFLU0	30.31519	-82.710648	Round 2	Year 2
121079502023028	0336	210336	FLRHFLU0	29.735961	-81.848745	Round 2	Year 2
120231109042028	0336	210336	FTWHFLU0	29.96736	-82.690881	Round 2	Year 2
120231109042024	0336	210336	FTWHFLU1	29.95778	-82.712091	Round 2	Year 2
120010019083034	0336	210336	ALCHFLU0	29.793848	-82.372133	Round 2	Year 2
120010022011004	0336	210336	ALCHFLU0	29.724572	-82.573683	Round 2	Year 2
121219705001059	0336	210336	WLBRFLP0	30.261836	-82.850213	Round 2	Year 2
121079502013243	0336	210336	INTRFLU0	29.67131	-81.861301	Round 2	Year 2
120231109042076	0336	210336	FTWHFLU1	29.968723	-82.726708	Round 2	Year 2
120231109042031	0336	210336	FTWHFLU0	29.93832	-82.664831	Round 2	Year 2
120231109042024	0336	210336	FTWHFLU1	29.95419	-82.710201	Round 2	Year 2
121219703023059	0336	210336	LRVLFLU0	30.199067	-83.133979	Round 2	Year 2
120010022012013	0336	210336	ALCHFLU0	29.719919	-82.550857	Round 2	Year 2
120010018063062	0336	210336	ALCHFLU3	29.741711	-82.509588	Round 2	Year 2
120231109042005	0336	210336	FTWHFLU0	29.996032	-82.694554	Round 2	Year 2
120890504004081	0336	210336	HLRDFLU0	30.642724	-81.939101	Round 2	Year 2
120231109042031	0336	210336	FTWHFLU0	29.941757	-82.665354	Round 2	Year 2
120890504002008	0336	210336	HLRDFLU0	30.75057	-81.986411	Round 2	Year 2
120010019071023	0336	210336	WALDFLU0	29.759525	-82.11061	Round 2	Year 2
120231109042070	0336	210336	FTWHFLXA	29.939988	-82.728768	Round 2	Year 2
120231109042076	0336	210336	FTWHFLU1	29.963975	-82.732254	Round 2	Year 2
120231102023008	0336	210336	WHSPFLU0	30.31446	-82.714371	Round 2	Year 2
121219705002026	0336	210336	WLBRFLU0	30.189487	-82.880587	Round 2	Year 2
120890504002041	0336	210336	HLRDFLU0	30.75338	-81.978961	Round 2	Year 2
120231102023066	0336	210336	WHSPFLU0	30.29503	-82.707661	Round 2	Year 2
120010018015058	0336	210336	ALCHFLU3	29.814978	-82.458272	Round 2	Year 2
120231102023008	0336	210336	WHSPFLU0	30.31461	-82.714821	Round 2	Year 2
120010022011004	0336	210336	ALCHFLU0	29.7268	-82.570221	Round 2	Year 2
120010022011004	0336	210336	ALCHFLU0	29.723779	-82.569449	Round 2	Year 2
120010018063062	0336	210336	ALCHFLU0	29.747097	-82.493385	Round 2	Year 2
120010019083034	0336	210336	ALCHFLU0	29.792512	-82.379414	Round 2	Year 2
121219703023059	0336	210336	LRVLFLU0	30.199067	-83.133867	Round 2	Year 2
120010022011004	0336	210336	ALCHFLU0	29.725454	-82.569599	Round 2	Year 2
120231109042076	0336	210336	FTWHFLU1	29.96519	-82.728248	Round 2	Year 2
120010018063071	0336	210336	ALCHFLU0	29.75443	-82.518761	Round 2	Year 2
120231109042024	0336	210336	FTWHFLU1	29.984706	-82.708698	Round 2	Year 2
121219706001052	0336	210336	BRFRFLU0	30.066365	-82.805655	Round 2	Year 2

Please use this tab to report Geocoded Information.

Census block information (Federal Information Processing Standard (FIPS) code)	NECA assigned operating company code (OCN)	Study Area Code (SAC)	Common Language Location Identifier (CLLI) code	Latitude (to six decimal places)	Longitude (to six decimal places)	CAF Phase I - Round 1 or Round 2	Indicating whether you are reporting Year 2 or Year 3 (please report each year separately)
120010019081000	0336	210336	BRKRFLU0	29.842097	-82.308187	Round 2	Year 2
120231109042031	0336	210336	FTWHFLU0	29.96154	-82.668971	Round 2	Year 2
121079502013204	0336	210336	INTRFLPO	29.683666	-81.849941	Round 2	Year 2
120890504002008	0336	210336	HLRDFLU0	30.734308	-81.993048	Round 2	Year 2
121219705002140	0336	210336	WLBFRFLU0	30.082861	-82.819789	Round 2	Year 2
121219703024034	0336	210336	LRVFLU0	30.183772	-83.19801	Round 2	Year 2
121219706001006	0336	210336	BRFRFLU0	30.073148	-82.846969	Round 2	Year 2
120890504001070	0336	210336	HLRDFLU0	30.742512	-81.871223	Round 2	Year 2
121219705002127	0336	210336	WLBFRFLU0	30.086711	-82.805138	Round 2	Year 2
120890504002008	0336	210336	HLRDFLU0	30.75138	-81.99894	Round 2	Year 2
120231109042070	0336	210336	FTWHFLU2	29.94591	-82.743781	Round 2	Year 2
120231102023008	0336	210336	WHSPFLU0	30.31446	-82.714371	Round 2	Year 2
121219705002142	0336	210336	WLBFRFLU0	30.086152	-82.816675	Round 2	Year 2
121219705002118	0336	210336	WLBFRFLRA	30.117383	-82.80095	Round 2	Year 2
120010018015058	0336	210336	ALCHFLU0	29.843686	-82.451272	Round 2	Year 2
120231102023000	0336	210336	WHSPFLU0	30.315554	-82.705861	Round 2	Year 2
120231109042024	0336	210336	FTWHFLU1	29.974635	-82.696309	Round 2	Year 2
120010022011006	0336	210336	ALCHFLU0	29.727337	-82.573981	Round 2	Year 2
121219705002118	0336	210336	WLBFRFLU0	30.094349	-82.814519	Round 2	Year 2
120010018015058	0336	210336	ALCHFLU3	29.81366	-82.464851	Round 2	Year 2
120010022011004	0336	210336	ALCHFLU0	29.71752	-82.567381	Round 2	Year 2
121079502013241	0336	210336	INTRFLU0	29.66731	-81.860211	Round 2	Year 2
120231109042005	0336	210336	FTWHFLU0	29.987382	-82.708666	Round 2	Year 2
121079502013259	0336	210336	INTRFLU0	29.672907	-81.874611	Round 2	Year 2
120890504002008	0336	210336	HLRDFLU0	30.750622	-81.996224	Round 2	Year 2
120231109042031	0336	210336	FTWHFLU0	29.933696	-82.657943	Round 2	Year 2
120010018063088	0336	210336	ALCHFLU0	29.727617	-82.574937	Round 2	Year 2
121079502013210	0336	210336	INTRFLPO	29.67798	-81.848401	Round 2	Year 2
120890504002068	0336	210336	HLRDFLRA	30.720264	-82.009313	Round 2	Year 2
120479601003041	0336	210336	JSPRFLP1	30.538366	-83.024759	Round 2	Year 2
120010019081000	0336	210336	BRKRFLU0	29.85613	-82.328211	Round 2	Year 2
120010018015058	0336	210336	ALCHFLU3	29.81878	-82.457631	Round 2	Year 2
121219705002118	0336	210336	WLBFRFLRA	30.110397	-82.799739	Round 2	Year 2
120010018015058	0336	210336	ALCHFLU0	29.846902	-82.457845	Round 2	Year 2
120010018063062	0336	210336	ALCHFLU3	29.741583	-82.49395	Round 2	Year 2
120010019081000	0336	210336	BRKRFLU0	29.831245	-82.301636	Round 2	Year 2
120231109042070	0336	210336	FTWHFLXA	29.940034	-82.7271	Round 2	Year 2
120231102023000	0336	210336	WHSPFLU0	30.315565	-82.707623	Round 2	Year 2
120479601003018	0336	210336	JNGSFLU0	30.59576	-83.017231	Round 2	Year 2
121219705002026	0336	210336	WLBFRFLU0	30.187391	-82.876686	Round 2	Year 2
121219705002138	0336	210336	WLBFRFLU0	30.089743	-82.819866	Round 2	Year 2

Please use this tab to report Geocoded Information.

Census block information (Federal Information Processing Standard (FIPS) code)	NECA assigned operating company code (OCN)	Study Area Code (SAC)	Common Language Location Identifier (CLLI) code	Latitude (to six decimal places)	Longitude (to six decimal places)	CAF Phase I - Round 1 or Round 2	Indicating whether you are reporting Year 2 or Year 3 (please report each year separately)
120231109042031	0336	210336	FTWHFLU0	29.944579	-82.663369	Round 2	Year 2
120010019083034	0336	210336	ALCHFLU0	29.794806	-82.372322	Round 2	Year 2
120479601003009	0336	210336	JNGSFLU0	30.596269	-83.012231	Round 2	Year 2
121219705002026	0336	210336	WLBRFLU0	30.184905	-82.898089	Round 2	Year 2
121219705002118	0336	210336	WLBRFLU0	30.08759	-82.804832	Round 2	Year 2
120231109042031	0336	210336	FTWHFLU0	29.94827	-82.667071	Round 2	Year 2
121219705002118	0336	210336	WLBRFLU0	30.094268	-82.812568	Round 2	Year 2
121219705002138	0336	210336	WLBRFLU0	30.087262	-82.819836	Round 2	Year 2
121079502013068	0336	210336	FLRHFLU0	29.69281	-81.849821	Round 2	Year 2
120231109042005	0336	210336	FTWHFLU0	29.997152	-82.688376	Round 2	Year 2
120231102023000	0336	210336	WHSPFLU0	30.313773	-82.712315	Round 2	Year 2
120231109042025	0336	210336	FTWHFLU0	29.965679	-82.686059	Round 2	Year 2
121079502013193	0336	210336	INTRFLU2	29.67953	-81.857401	Round 2	Year 2
120010018015058	0336	210336	ALCHFLU3	29.817039	-82.464673	Round 2	Year 2
121219705002141	0336	210336	WLBRFLU0	30.082455	-82.813986	Round 2	Year 2
120231109042031	0336	210336	FTWHFLP0	29.95072	-82.662081	Round 2	Year 2
120231109042070	0336	210336	FTWHFLU1	29.95584	-82.733761	Round 2	Year 2
121219706001052	0336	210336	BRFRFLU0	30.066367	-82.819169	Round 2	Year 2
121079502013138	0336	210336	INTRFLU0	29.683694	-81.874582	Round 2	Year 2
120231109042070	0336	210336	FTWHFLU2	29.944914	-82.742157	Round 2	Year 2
120010018015058	0336	210336	ALCHFLU3	29.811226	-82.472588	Round 2	Year 2
120890504001045	0336	210336	HLRDFLU0	30.784328	-81.968637	Round 2	Year 2
120231109042070	0336	210336	FTWHFLU1	29.953967	-82.743128	Round 2	Year 2
120010019072112	0336	210336	WALDFLXA	29.772615	-82.166586	Round 2	Year 2
120010022011004	0336	210336	ALCHFLU0	29.72336	-82.557721	Round 2	Year 2
120231102023008	0336	210336	WHSPFLU0	30.313515	-82.713873	Round 2	Year 2
120070003005031	0336	210336	BRKRFLU0	29.962619	-82.263523	Round 2	Year 2
120231109042031	0336	210336	FTWHFLU0	29.969357	-82.680348	Round 2	Year 2
120231109042031	0336	210336	FTWHFLU0	29.965512	-82.682981	Round 2	Year 2
120231109042031	0336	210336	FTWHFLU0	29.941464	-82.665528	Round 2	Year 2
120231109042070	0336	210336	FTWHFLU2	29.94647	-82.744271	Round 2	Year 2
120010020001020	0336	210336	MLRSFLU0	29.679886	-82.103267	Round 2	Year 2
120010020001020	0336	210336	MLRSFLU0	29.70433	-82.108061	Round 2	Year 2
120890504002041	0336	210336	HLRDFLU0	30.755738	-81.977786	Round 2	Year 2
120890504004074	0336	210336	HLRDFLPO	30.643469	-81.907378	Round 2	Year 2
120010019081000	0336	210336	BRKRFLU0	29.83712	-82.298971	Round 2	Year 2
120231109042005	0336	210336	FTWHFLU0	29.997194	-82.688598	Round 2	Year 2
120010022011004	0336	210336	ALCHFLU0	29.854805	-82.417374	Round 2	Year 2
121219705001076	0336	210336	WLBRFLP0	30.261307	-82.844806	Round 2	Year 2
120890504001045	0336	210336	HLRDFLU0	30.780328	-81.948117	Round 2	Year 2
120890504001045	0336	210336	HLRDFLU0	30.784328	-81.968637	Round 2	Year 2

Please use this tab to report Geocoded Information.

Census block information (Federal Information Processing Standard (FIPS) code)	NECA assigned operating company code (OCN)	Study Area Code (SAC)	Common Language Location Identifier (CLLI) code	Latitude (to six decimal places)	Longitude (to six decimal places)	CAF Phase I - Round 1 or Round 2	Indicating whether you are reporting Year 2 or Year 3 (please report each year separately)
121219705002026	0336	210336	WLBRFLP0	30.172928	-82.89491	Round 2	Year 2
120231109042070	0336	210336	FTWHFLXA	29.93316	-82.726601	Round 2	Year 2
120010018141004	0336	210336	ALCHFLRB	29.765418	-82.411511	Round 2	Year 2
120231109042031	0336	210336	FTWHFLU0	29.95607	-82.683021	Round 2	Year 2
120890504002041	0336	210336	HLRDFLU0	30.745589	-81.979406	Round 2	Year 2
121219703023059	0336	210336	LRVFLU0	30.198937	-83.139488	Round 2	Year 2
120231109042024	0336	210336	FTWHFLU1	29.952867	-82.708327	Round 2	Year 2
120890504004074	0336	210336	HLRDFLXA	30.639547	-81.902327	Round 2	Year 2
120231109042031	0336	210336	FTWHFLU0	29.938287	-82.659355	Round 2	Year 2
120010018011018	0336	210336	ALCHFLU0	29.82696	-82.466896	Round 2	Year 2
120231109042076	0336	210336	FTWHFLU1	29.97083	-82.741071	Round 2	Year 2
121219705001014	0336	210336	WLBRFLU1	30.304013	-82.819188	Round 2	Year 2
120010019083048	0336	210336	ALCHFLU0	29.792398	-82.379725	Round 2	Year 2
120231109042070	0336	210336	FTWHFLXA	29.942514	-82.726508	Round 2	Year 2
121079502013159	0336	210336	INTRFLU2	29.682692	-81.860535	Round 2	Year 2
121219705002141	0336	210336	WLBRFLU0	30.079767	-82.813962	Round 2	Year 2
121219705002026	0336	210336	WLBRFLU0	30.17624	-82.870403	Round 2	Year 2
120231109042053	0336	210336	FTWHFLU1	29.959988	-82.722572	Round 2	Year 2
121219703023059	0336	210336	LRVFLU0	30.19906	-83.137114	Round 2	Year 2
120890504002008	0336	210336	HLRDFLU0	30.755311	-81.983883	Round 2	Year 2
120890504002008	0336	210336	HLRDFLU0	30.739121	-81.990531	Round 2	Year 2
120231109042069	0336	210336	FTWHFLXA	29.938894	-82.713808	Round 2	Year 2
120010022012003	0336	210336	ALCHFLU0	29.71475	-82.545854	Round 2	Year 2
120010020001020	0336	210336	MLRSFLU0	29.701225	-82.109244	Round 2	Year 2
120010022011004	0336	210336	ALCHFLU0	29.727306	-82.568127	Round 2	Year 2
121219705002138	0336	210336	WLBRFLU0	30.087555	-82.81984	Round 2	Year 2
120010018063071	0336	210336	ALCHFLU3	29.74358	-82.516341	Round 2	Year 2
120890504001070	0336	210336	HLRDFLU0	30.740295	-81.871134	Round 2	Year 2
120010022012013	0336	210336	ALCHFLU0	29.71615	-82.554251	Round 2	Year 2
120010018063062	0336	210336	ALCHFLU0	29.749697	-82.49314	Round 2	Year 2
120010018015058	0336	210336	ALCHFLU0	29.843621	-82.458639	Round 2	Year 2
121219705002120	0336	210336	WLBRFLU0	30.083564	-82.807905	Round 2	Year 2
120231109042005	0336	210336	FTWHFLU0	29.998263	-82.688282	Round 2	Year 2
121219706001052	0336	210336	BRFRFLU0	30.073577	-82.80866	Round 2	Year 2
121219705001059	0336	210336	WLBRFLP0	30.265841	-82.853008	Round 2	Year 2
120010018063088	0336	210336	ALCHFLU0	29.73021	-82.557721	Round 2	Year 2
121079502013130	0336	210336	INTRFLU2	29.685683	-81.86868	Round 2	Year 2
120231102023063	0336	210336	WHSPFLU0	30.296679	-82.708291	Round 2	Year 2
120231109042070	0336	210336	FTWHFLU1	29.96607	-82.736184	Round 2	Year 2
120010019071022	0336	210336	WALDFLU0	29.758576	-82.100328	Round 2	Year 2
120010018015058	0336	210336	ALCHFLU3	29.811741	-82.472698	Round 2	Year 2

Please use this tab to report Geocoded Information.

Census block information (Federal Information Processing Standard (FIPS) code)	NECA assigned operating company code (OCN)	Study Area Code (SAC)	Common Language Location Identifier (CLLI) code	Latitude (to six decimal places)	Longitude (to six decimal places)	CAF Phase I - Round 1 or Round 2	Indicating whether you are reporting Year 2 or Year 3 (please report each year separately)
121219705002120	0336	210336	WLBRFLU0	30.08386	-82.807762	Round 2	Year 2
120679601002132	0336	210336	MAYOFLP0	30.108303	-83.249692	Round 2	Year 2
121219706001004	0336	210336	WLBRFLU0	30.087746	-82.853168	Round 2	Year 2
121219706001006	0336	210336	BRFRFLU0	30.071852	-82.846958	Round 2	Year 2
120010019083034	0336	210336	ALCHFLU0	29.792655	-82.377957	Round 2	Year 2
120010019071012	0336	210336	WALDFLU0	29.76022	-82.096791	Round 2	Year 2
120010018015058	0336	210336	ALCHFLU0	29.837021	-82.459814	Round 2	Year 2
120231109042076	0336	210336	FTWHFLU1	29.970157	-82.73603	Round 2	Year 2
121219705001011	0336	210336	WLBRFLU1	30.298273	-82.796561	Round 2	Year 2
120010022011004	0336	210336	ALCHFLU0	29.724137	-82.560142	Round 2	Year 2
120231109042023	0336	210336	FTWHFLU0	29.976928	-82.673843	Round 2	Year 2
121219705002140	0336	210336	WLBRFLU0	30.082571	-82.819786	Round 2	Year 2
120231102023065	0336	210336	WHSPFLU0	30.294329	-82.709816	Round 2	Year 2
120010022011004	0336	210336	ALCHFLU0	29.71752	-82.567381	Round 2	Year 2
120231102023008	0336	210336	WHSPFLU0	30.315841	-82.707745	Round 2	Year 2
120231109042070	0336	210336	FTWHFLU2	29.94481	-82.744041	Round 2	Year 2
120231109042031	0336	210336	FTWHFLU0	29.937093	-82.650234	Round 2	Year 2
120231109042070	0336	210336	FTWHFLU0	29.937259	-82.727804	Round 2	Year 2
120890504004074	0336	210336	HLRDFLP0	30.64345	-81.905601	Round 2	Year 2
120010019072122	0336	210336	WALDFLU0	29.72932	-82.143661	Round 2	Year 2
121219705002118	0336	210336	WLBRFLU0	30.083429	-82.804772	Round 2	Year 2
120231102023066	0336	210336	WHSPFLU0	30.29539	-82.707401	Round 2	Year 2
120010019072122	0336	210336	WALDFLU0	29.74143	-82.149941	Round 2	Year 2
121079502013151	0336	210336	INTRFLU2	29.683153	-81.869595	Round 2	Year 2
120231109042024	0336	210336	FTWHFLU0	29.97753	-82.693391	Round 2	Year 2
120231109042024	0336	210336	FTWHFLU0	29.981178	-82.681118	Round 2	Year 2
120890504002008	0336	210336	HLRDFLU0	30.7568	-81.983037	Round 2	Year 2
120010019083034	0336	210336	ALCHFLU0	29.795876	-82.372666	Round 2	Year 2
120231109042031	0336	210336	FTWHFLU0	29.937367	-82.650397	Round 2	Year 2
120231109042070	0336	210336	FTWHFLXA	29.94208	-82.727241	Round 2	Year 2
120010019085054	0336	210336	BRKRFLU0	29.78734	-82.284281	Round 2	Year 2
120890504004082	0336	210336	HLRDFLU0	30.643098	-81.942662	Round 2	Year 2
121219705002140	0336	210336	WLBRFLU0	30.084189	-82.816978	Round 2	Year 2
120010018063071	0336	210336	ALCHFLU0	29.75626	-82.523577	Round 2	Year 2
120010018063063	0336	210336	ALCHFLXA	29.763472	-82.510318	Round 2	Year 2
120231109042024	0336	210336	FTWHFLU0	29.987326	-82.701309	Round 2	Year 2
120231109042070	0336	210336	FTWHFLU1	29.959207	-82.736003	Round 2	Year 2
120231109042070	0336	210336	FTWHFLXA	29.937387	-82.729798	Round 2	Year 2
120231109042031	0336	210336	FTWHFLU0	29.94374	-82.661061	Round 2	Year 2
121219705002026	0336	210336	WLBRFLU0	30.177594	-82.876855	Round 2	Year 2
121219705002026	0336	210336	WLBRFLU0	30.176899	-82.870508	Round 2	Year 2

Please use this tab to report Geocoded Information.

Census block information (Federal Information Processing Standard (FIPS) code)	NECA assigned operating company code (OCN)	Study Area Code (SAC)	Common Language Location Identifier (CLLI) code	Latitude (to six decimal places)	Longitude (to six decimal places)	CAF Phase I - Round 1 or Round 2	Indicating whether you are reporting Year 2 or Year 3 (please report each year separately)
120890504004082	0336	210336	HLRDFLU0	30.641579	-81.935051	Round 2	Year 2
120231109042069	0336	210336	FTWHFLXA	29.937863	-82.71384	Round 2	Year 2
121079502013161	0336	210336	INTRFLU2	29.68299	-81.858511	Round 2	Year 2
120679601002110	0336	210336	MAYOFLPO	30.092989	-83.22771	Round 2	Year 2
120890504004082	0336	210336	HLRDFLU0	30.641769	-81.935629	Round 2	Year 2
120231109042031	0336	210336	FTWHFLU0	29.93448	-82.646301	Round 2	Year 2
120479602003082	0336	210336	JNGSFLU0	30.57099	-83.207981	Round 2	Year 2
121079502013258	0336	210336	INTRFLU0	29.67424	-81.873911	Round 2	Year 2
121219706001052	0336	210336	BRFRFLU0	30.072083	-82.819532	Round 2	Year 2
121219703024034	0336	210336	LRVLFLU0	30.18052	-83.202984	Round 2	Year 2
120010020001020	0336	210336	MLRSFLU0	29.690277	-82.105322	Round 2	Year 2
120231102023000	0336	210336	WHSPFLU0	30.31463	-82.708661	Round 2	Year 2
120890504002008	0336	210336	HLRDFLU0	30.751953	-81.98783	Round 2	Year 2
120010018063062	0336	210336	ALCHFLU0	29.750966	-82.514236	Round 2	Year 2
120010018063063	0336	210336	ALCHFLU0	29.756495	-82.517407	Round 2	Year 2
120231109042031	0336	210336	FTWHFLU0	29.944436	-82.662575	Round 2	Year 2
120890504001043	0336	210336	HLRDFLU1	30.814768	-81.919945	Round 2	Year 2
120479602003109	0336	210336	JNGSFLU0	30.544744	-83.217248	Round 2	Year 2
121219703023056	0336	210336	LRVLFLU0	30.231262	-83.136751	Round 2	Year 2
121079502011000	0336	210336	FLRHFLXA	29.731346	-81.863014	Round 2	Year 2
121219703023025	0336	210336	LRVLFLU0	30.246597	-83.09098	Round 2	Year 2
121219703011100	0336	210336	LRVLFLU0	30.1008	-83.085695	Round 2	Year 2
121219703024021	0336	210336	LRVLFLU0	30.189956	-83.209953	Round 2	Year 2
121079502011000	0336	210336	FLRHFLXA	29.731346	-81.863014	Round 2	Year 2
120679602001027	0336	210336	MAYOFLU0	30.08104	-83.080364	Round 2	Year 2
120479602003087	0336	210336	JNGSFLPO	30.530385	-83.1623	Round 2	Year 2
120679602001229	0336	210336	MAYOFLXA	30.047454	-83.128475	Round 2	Year 2
121079502011000	0336	210336	FLRHFLXA	29.731346	-81.863014	Round 2	Year 2
120679602001013	0336	210336	MAYOFLU0	30.081859	-83.09082	Round 2	Year 2
121219703023056	0336	210336	LRVLFLU0	30.231804	-83.137122	Round 2	Year 2
120010018062102	0336	210336	HGSPFLU0	29.756422	-82.596439	Round 2	Year 2
120479602003107	0336	210336	JNGSFLU0	30.54865	-83.216547	Round 2	Year 2
121219703011100	0336	210336	LRVLFLU0	30.096108	-83.063122	Round 2	Year 2
121079502023020	0336	210336	FLRHFLXA	29.735252	-81.865927	Round 2	Year 2
120679601002107	0336	210336	MAYOFLU1	30.091641	-83.207098	Round 2	Year 2
121219703023025	0336	210336	LRVLFLU0	30.246484	-83.089966	Round 2	Year 2
120679602001054	0336	210336	MAYOFLXA	30.071512	-83.139086	Round 2	Year 2
121079502013001	0336	210336	FLRHFLU0	29.715424	-81.853137	Round 2	Year 2
121219703023054	0336	210336	LRVLFLXA	30.202599	-83.131116	Round 2	Year 2
121219703011096	0336	210336	LRVLFLU0	30.141439	-83.079746	Round 2	Year 2
121219703024021	0336	210336	LRVLFLU0	30.190237	-83.20869	Round 2	Year 2

Please use this tab to report Geocoded Information.

Census block information (Federal Information Processing Standard (FIPS) code)	NECA assigned operating company code (OCN)	Study Area Code (SAC)	Common Language Location Identifier (CLLI) code	Latitude (to six decimal places)	Longitude (to six decimal places)	CAF Phase I - Round 1 or Round 2	Indicating whether you are reporting Year 2 or Year 3 (please report each year separately)
121219703024021	0336	210336	LRVFLU0	30.189963	-83.208377	Round 2	Year 2
120679602003227	0336	210336	MAYOFLP0	29.958147	-83.169993	Round 2	Year 2
120010018062102	0336	210336	HGSPFLU0	29.756408	-82.597557	Round 2	Year 2
121219703011094	0336	210336	LRVFLU0	30.129916	-83.082631	Round 2	Year 2
120679602001004	0336	210336	MAYOFLU0	30.102926	-83.15024	Round 2	Year 2
120479602003108	0336	210336	JNGSFLU0	30.5478	-83.216681	Round 2	Year 2
121219703011100	0336	210336	LRVFLU0	30.096108	-83.063122	Round 2	Year 2
120679601002107	0336	210336	MAYOFLU1	30.090941	-83.206962	Round 2	Year 2
120679602001229	0336	210336	MAYOFLXA	30.053003	-83.127897	Round 2	Year 2
121219703024028	0336	210336	LRVFLXA	30.183313	-83.139278	Round 2	Year 2
120679602001013	0336	210336	MAYOFLP0	30.086319	-83.104706	Round 2	Year 2
121219703024025	0336	210336	LRVFLU0	30.191847	-83.15319	Round 2	Year 2
121219705001009	0336	210336	WLBFLU1	30.300801	-82.796003	Round 2	Year 2
121219703023054	0336	210336	LRVFLXA	30.202677	-83.134921	Round 2	Year 2
120679602001013	0336	210336	MAYOFLU0	30.081859	-83.09082	Round 2	Year 2
120679602001027	0336	210336	MAYOFLU0	30.079919	-83.089101	Round 2	Year 2
120679602001013	0336	210336	MAYOFLP0	30.08575	-83.104739	Round 2	Year 2
121219703024028	0336	210336	LRVFLXA	30.175967	-83.144833	Round 2	Year 2
120010018062092	0336	210336	HGSPFLU0	29.756443	-82.584378	Round 2	Year 2
121219703023056	0336	210336	LRVFLU0	30.231615	-83.138181	Round 2	Year 2
120679602003188	0336	210336	MAYOFLP0	29.958527	-83.170836	Round 2	Year 2
120890504001043	0336	210336	HLRDFLU1	30.814768	-81.919945	Round 2	Year 2
120679601002107	0336	210336	MAYOFLU1	30.09086	-83.207088	Round 2	Year 2
121219703023033	0336	210336	LRVFLU0	30.24167	-83.134943	Round 2	Year 2
120010018062102	0336	210336	HGSPFLU0	29.751774	-82.602023	Round 2	Year 2
121219703023025	0336	210336	LRVFLU0	30.250924	-83.097573	Round 2	Year 2
120010018062102	0336	210336	HGSPFLU0	29.756421	-82.596501	Round 2	Year 2
121219703024025	0336	210336	LRVFLU0	30.191847	-83.15319	Round 2	Year 2
121219703024028	0336	210336	LRVFLXA	30.17592	-83.144887	Round 2	Year 2
121219705003025	0336	210336	LVOKFLU0	30.162021	-82.910653	Round 2	Year 2
120890504002047	0336	210336	HLRDFLRA	30.7333	-81.997451	Round 2	Year 2
121219703011096	0336	210336	LRVFLU0	30.141439	-83.079746	Round 2	Year 2
120679602001004	0336	210336	MAYOFLU0	30.10302	-83.150445	Round 2	Year 2
121219703011100	0336	210336	LRVFLU0	30.1008	-83.085695	Round 2	Year 2
120679601002121	0336	210336	MAYOFLU1	30.090266	-83.206907	Round 2	Year 2
121079502011000	0336	210336	FLRHFLXA	29.731346	-81.863014	Round 2	Year 2
120679602001027	0336	210336	MAYOFLU0	30.082617	-83.090003	Round 2	Year 2
120679602003227	0336	210336	MAYOFLP0	29.966072	-83.166384	Round 2	Year 2
120679602001054	0336	210336	MAYOFLXA	30.071498	-83.140247	Round 2	Year 2
121219703011100	0336	210336	LRVFLU0	30.096108	-83.063122	Round 2	Year 2
120479602003107	0336	210336	JNGSFLU0	30.5485	-83.218251	Round 2	Year 2

Please use this tab to report Geocoded Information.

Census block information (Federal Information Processing Standard (FIPS) code)	NECA assigned operating company code (OCN)	Study Area Code (SAC)	Common Language Location Identifier (CLLI) code	Latitude (to six decimal places)	Longitude (to six decimal places)	CAF Phase I - Round 1 or Round 2	Indicating whether you are reporting Year 2 or Year 3 (please report each year separately)
121219703024021	0336	210336	LRVFLU0	30.190237	-83.206407	Round 2	Year 2
121219703024028	0336	210336	LRVFLXA	30.176142	-83.144623	Round 2	Year 2
120679602001229	0336	210336	MAYOFLXA	30.052965	-83.156136	Round 2	Year 2
120679602003188	0336	210336	MAYOFLPO	29.960103	-83.171102	Round 2	Year 2
121219703023025	0336	210336	LRVFLU0	30.246506	-83.085448	Round 2	Year 2
120479602003019	0336	210336	JNGSFLU0	30.614519	-83.201805	Round 2	Year 2
121219705003025	0336	210336	WLBFLPO	30.145517	-82.904644	Round 2	Year 2
120479602003019	0336	210336	JNGSFLU0	30.61095	-83.203011	Round 2	Year 2
121219705001040	0336	210336	WLBFLU1	30.29812	-82.843118	Round 2	Year 2
120231109042050	0336	210336	FTWHFLU1	29.979739	-82.723788	Round 2	Year 2
121219703011096	0336	210336	LRVFLU0	30.144543	-83.073704	Round 2	Year 2
120679602001027	0336	210336	MAYOFLU0	30.081068	-83.088812	Round 2	Year 2
120890504002063	0336	210336	HLRDFLRA	30.725995	-81.997575	Round 2	Year 2
120679601002121	0336	210336	MAYOFLU1	30.095373	-83.207158	Round 2	Year 2
120679601002107	0336	210336	MAYOFLU1	30.093295	-83.221734	Round 2	Year 2
121219703023053	0336	210336	LRVFLXA	30.217085	-83.120141	Round 2	Year 2
120679602001229	0336	210336	MAYOFLXA	30.047454	-83.128475	Round 2	Year 2
121219703023033	0336	210336	LRVFLU0	30.240752	-83.128834	Round 2	Year 2
120479602003019	0336	210336	JNGSFLU0	30.611737	-83.205271	Round 2	Year 2
121219703024025	0336	210336	LRVFLU0	30.191842	-83.154294	Round 2	Year 2
121219705003025	0336	210336	WLBFLPO	30.145447	-82.907995	Round 2	Year 2
121219703023033	0336	210336	LRVFLU0	30.240504	-83.127394	Round 2	Year 2
121219705003025	0336	210336	LVOKFLU0	30.160768	-82.920528	Round 2	Year 2
120679602001027	0336	210336	MAYOFLU0	30.08104	-83.080427	Round 2	Year 2
120010018062092	0336	210336	ALCHFLPO	29.759993	-82.584247	Round 2	Year 2
121219703011096	0336	210336	LRVFLU0	30.144642	-83.073049	Round 2	Year 2
121219705002128	0336	210336	WLBFLU0	30.093408	-82.844725	Round 2	Year 2
121219705002128	0336	210336	WLBFLU0	30.093408	-82.844725	Round 2	Year 2
120231109042050	0336	210336	FTWHFLU1	29.985954	-82.714551	Round 2	Year 2
121219705003025	0336	210336	LVOKFLU0	30.162125	-82.91514	Round 2	Year 2
120890504002052	0336	210336	HLRDFLRA	30.731921	-82.008761	Round 2	Year 2
121219701001101	0336	210336	WLBFLU1	30.321487	-82.831443	Round 2	Year 2
120070003005104	0336	210336	BRKRFLU0	29.950699	-82.310615	Round 2	Year 2
120679602001002	0336	210336	MAYOFLU0	30.10069	-83.124459	Round 2	Year 2
121219703023033	0336	210336	LRVFLU0	30.23772	-83.127922	Round 2	Year 2
120679601002107	0336	210336	MAYOFLU1	30.08883	-83.207088	Round 2	Year 2
120010018062092	0336	210336	ALCHFLU0	29.742083	-82.559781	Round 2	Year 2
120479602003087	0336	210336	JNGSFLPO	30.536552	-83.157246	Round 2	Year 2
120890504002047	0336	210336	HLRDFLRA	30.7333	-81.997451	Round 2	Year 2
120070003005098	0336	210336	BRKRFLU0	29.959486	-82.273235	Round 2	Year 2
121219703023053	0336	210336	LRVFLXA	30.215377	-83.122666	Round 2	Year 2

Please use this tab to report Geocoded Information.

Census block information (Federal Information Processing Standard (FIPS) code)	NECA assigned operating company code (OCN)	Study Area Code (SAC)	Common Language Location Identifier (CLLI) code	Latitude (to six decimal places)	Longitude (to six decimal places)	CAF Phase I - Round 1 or Round 2	Indicating whether you are reporting Year 2 or Year 3 (please report each year separately)
120479602003019	0336	210336	JNGSFLU0	30.60948	-83.201511	Round 2	Year 2
121079502013009	0336	210336	FLRHFLU1	29.718972	-81.854534	Round 2	Year 2
121219705002002	0336	210336	WLBRFLXA	30.226456	-82.849089	Round 2	Year 2
120679602001027	0336	210336	MAYOFLU0	30.082611	-83.090136	Round 2	Year 2
120479602003109	0336	210336	JNGSFLU0	30.54378	-83.215691	Round 2	Year 2
120679602001013	0336	210336	MAYOFLU0	30.099123	-83.116012	Round 2	Year 2
120010018062102	0336	210336	HGSPFLU0	29.756429	-82.595584	Round 2	Year 2
121219703024021	0336	210336	LRVFLU0	30.187927	-83.203884	Round 2	Year 2
120679602001027	0336	210336	MAYOFLU0	30.08104	-83.080364	Round 2	Year 2
121219703023025	0336	210336	LRVFLU0	30.255414	-83.097424	Round 2	Year 2
120679602003046	0336	210336	MAYOFLXA	30.033498	-83.226172	Round 2	Year 2
121079502011000	0336	210336	FLRHFLXA	29.710902	-81.874946	Round 2	Year 2
120479602003109	0336	210336	JNGSFLU0	30.545574	-83.215844	Round 2	Year 2
120679602001013	0336	210336	MAYOFLU0	30.098187	-83.116078	Round 2	Year 2
120679602003188	0336	210336	MAYOFLPO	29.960103	-83.171102	Round 2	Year 2
121219703023032	0336	210336	LRVFLU0	30.239978	-83.093559	Round 2	Year 2
120679601002065	0336	210336	MAYOFLU0	30.121477	-83.257141	Round 2	Year 2
120479602003109	0336	210336	JNGSFLU0	30.547287	-83.217315	Round 2	Year 2
120679601002071	0336	210336	MAYOFLU0	30.142373	-83.265729	Round 2	Year 2
120890504001043	0336	210336	HLRDFLU1	30.812458	-81.920301	Round 2	Year 2
121079502011000	0336	210336	FLRHFLXA	29.731346	-81.863014	Round 2	Year 2
121219703011095	0336	210336	LRVFLU0	30.138859	-83.081493	Round 2	Year 2
120679602003144	0336	210336	MAYOFLU0	29.900491	-83.262652	Round 2	Year 2
120479602003019	0336	210336	JNGSFLU0	30.611617	-83.204817	Round 2	Year 2
120679601002065	0336	210336	MAYOFLU0	30.12577	-83.257195	Round 2	Year 2
120679601002107	0336	210336	MAYOFLU1	30.08999	-83.206972	Round 2	Year 2
121219703023054	0336	210336	LRVFLXA	30.202677	-83.134921	Round 2	Year 2
121219705001040	0336	210336	WLBRFLU1	30.292983	-82.840949	Round 2	Year 2
121219703023022	0336	210336	LRVFLU0	30.246467	-83.13318	Round 2	Year 2
120231109042050	0336	210336	FTWHFLU1	29.986385	-82.71427	Round 2	Year 2
121219705001040	0336	210336	WLBRFLU1	30.29239	-82.840938	Round 2	Year 2
121079502013009	0336	210336	FLRHFLU1	29.718972	-81.854534	Round 2	Year 2
120231109042050	0336	210336	FTWHFLU1	29.979583	-82.723824	Round 2	Year 2
121219705001040	0336	210336	WLBRFLU1	30.295535	-82.842027	Round 2	Year 2
121219705004024	0336	210336	LRVFLU0	30.13782	-83.046217	Round 2	Year 2
120679602001013	0336	210336	MAYOFLPO	30.08575	-83.104739	Round 2	Year 2
121219703023033	0336	210336	LRVFLU0	30.238146	-83.130057	Round 2	Year 2
120679602001027	0336	210336	MAYOFLU0	30.08104	-83.081397	Round 2	Year 2
121219705002002	0336	210336	WLBRFLPO	30.189617	-82.868854	Round 2	Year 2
121219703023033	0336	210336	LRVFLU0	30.245535	-83.114482	Round 2	Year 2
120679602003188	0336	210336	MAYOFLPO	29.958527	-83.170836	Round 2	Year 2

Please use this tab to report Geocoded Information.

Census block information (Federal Information Processing Standard (FIPS) code)	NECA assigned operating company code (OCN)	Study Area Code (SAC)	Common Language Location Identifier (CLLI) code	Latitude (to six decimal places)	Longitude (to six decimal places)	CAF Phase I - Round 1 or Round 2	Indicating whether you are reporting Year 2 or Year 3 (please report each year separately)
120679602003227	0336	210336	MAYOFLPO	29.96045	-83.170685	Round 2	Year 2
121219703023025	0336	210336	LRVFLU0	30.254465	-83.097435	Round 2	Year 2
120890504002047	0336	210336	HLRDFLRA	30.733775	-81.998858	Round 2	Year 2
121219703023056	0336	210336	LRVFLU0	30.231804	-83.137122	Round 2	Year 2
120679602001013	0336	210336	MAYOFLU0	30.082591	-83.090597	Round 2	Year 2
120070003005098	0336	210336	BRKRFLU0	29.956639	-82.273298	Round 2	Year 2
120679602001040	0336	210336	MAYOFLPO	30.042683	-83.096733	Round 2	Year 2
120679602001027	0336	210336	MAYOFLU0	30.082784	-83.091143	Round 2	Year 2
120679602001013	0336	210336	MAYOFLU0	30.099307	-83.116011	Round 2	Year 2
120890504002047	0336	210336	HLRDFLRA	30.72896	-81.996691	Round 2	Year 2
120231109042050	0336	210336	FTWHFLU1	29.985736	-82.72234	Round 2	Year 2
120890504001060	0336	210336	HLRDFLU1	30.784482	-81.911837	Round 2	Year 2
121219705003025	0336	210336	LVOKFLU0	30.147067	-82.925026	Round 2	Year 2
120479602003087	0336	210336	JNGSFLPO	30.53309	-83.166871	Round 2	Year 2
120479602003019	0336	210336	JNGSFLU0	30.608989	-83.200538	Round 2	Year 2
121219705001039	0336	210336	WLBRFLU1	30.292324	-82.840937	Round 2	Year 2
120479602003109	0336	210336	JNGSFLU0	30.544744	-83.217248	Round 2	Year 2
120679602003227	0336	210336	MAYOFLPO	29.958147	-83.169993	Round 2	Year 2
120890504002047	0336	210336	HLRDFLRA	30.732991	-82.001174	Round 2	Year 2
121079502013009	0336	210336	FLRHFLU1	29.718972	-81.854534	Round 2	Year 2
121219705004024	0336	210336	LRVFLU0	30.137718	-83.046218	Round 2	Year 2
120679602001026	0336	210336	MAYOFLU0	30.080883	-83.081385	Round 2	Year 2
121219705001039	0336	210336	WLBRFLU1	30.292292	-82.840874	Round 2	Year 2
120679602001026	0336	210336	MAYOFLU0	30.081158	-83.084179	Round 2	Year 2
120479602003019	0336	210336	JNGSFLU0	30.609529	-83.201172	Round 2	Year 2
120479602003087	0336	210336	JNGSFLPO	30.535105	-83.157255	Round 2	Year 2
120679602001015	0336	210336	MAYOFLU0	30.100647	-83.120534	Round 2	Year 2
120679602003227	0336	210336	MAYOFLPO	29.963271	-83.169278	Round 2	Year 2
121219703023033	0336	210336	LRVFLU0	30.237951	-83.131269	Round 2	Year 2
121219703023033	0336	210336	LRVFLU0	30.237881	-83.131912	Round 2	Year 2
121219703011094	0336	210336	LRVFLU0	30.126525	-83.091066	Round 2	Year 2
120679602001004	0336	210336	MAYOFLU0	30.101051	-83.124541	Round 2	Year 2
120231109042050	0336	210336	FTWHFLU1	29.979669	-82.710098	Round 2	Year 2
120679602001013	0336	210336	MAYOFLPO	30.086319	-83.104706	Round 2	Year 2
120479602003109	0336	210336	JNGSFLU0	30.545206	-83.215573	Round 2	Year 2
120070003005098	0336	210336	BRKRFLU0	29.96003	-82.273541	Round 2	Year 2
120070003005102	0336	210336	BRKRFLU0	29.945426	-82.318442	Round 2	Year 2
120479602003109	0336	210336	JNGSFLU0	30.546172	-83.216357	Round 2	Year 2
120010018062092	0336	210336	ALCHFLU0	29.747855	-82.56344	Round 2	Year 2
121219705001040	0336	210336	WLBRFLU1	30.299269	-82.844016	Round 2	Year 2
121079502011000	0336	210336	FLRHFLXA	29.7203	-81.870822	Round 2	Year 2

Please use this tab to report Geocoded Information.

Census block information (Federal Information Processing Standard (FIPS) code)	NECA assigned operating company code (OCN)	Study Area Code (SAC)	Common Language Location Identifier (CLLI) code	Latitude (to six decimal places)	Longitude (to six decimal places)	CAF Phase I - Round 1 or Round 2	Indicating whether you are reporting Year 2 or Year 3 (please report each year separately)
120679602003046	0336	210336	MAYOFLXA	30.030504	-83.196599	Round 2	Year 2
120479602003019	0336	210336	JNGSFLU0	30.608364	-83.199101	Round 2	Year 2
121219701001100	0336	210336	WLBRFLU1	30.320098	-82.836639	Round 2	Year 2
121219705004024	0336	210336	LRVLFLU0	30.136629	-83.046039	Round 2	Year 2
121219703023053	0336	210336	LRVLFLXA	30.217195	-83.119721	Round 2	Year 2
120010018062102	0336	210336	HGSPFLU0	29.756433	-82.594218	Round 2	Year 2
121219703024021	0336	210336	LRVLFLU0	30.190612	-83.205819	Round 2	Year 2
121219703023054	0336	210336	LRVLFLXA	30.209034	-83.122749	Round 2	Year 2
121219703011096	0336	210336	LRVLFLU0	30.139085	-83.074641	Round 2	Year 2
121219703024021	0336	210336	LRVLFLU0	30.190237	-83.206407	Round 2	Year 2
120231109042050	0336	210336	FTWHFLU1	29.984982	-82.720839	Round 2	Year 2
120679602001013	0336	210336	MAYOFLU0	30.08321	-83.096219	Round 2	Year 2
120231109042050	0336	210336	FTWHFLU1	29.98308	-82.711971	Round 2	Year 2
121079502013009	0336	210336	FLRHFLU1	29.718972	-81.854534	Round 2	Year 2
120679602001229	0336	210336	MAYOFLXA	30.052965	-83.156136	Round 2	Year 2
121219705001009	0336	210336	WLBRFLU1	30.301526	-82.797459	Round 2	Year 2
120479602003019	0336	210336	JNGSFLU0	30.61112	-83.203451	Round 2	Year 2
120679602003227	0336	210336	MAYOFLP0	29.956406	-83.169643	Round 2	Year 2
120479602003087	0336	210336	JNGSFLP0	30.534493	-83.157259	Round 2	Year 2
120231109042050	0336	210336	FTWHFLU1	29.979419	-82.725423	Round 2	Year 2
120679602001013	0336	210336	MAYOFLU0	30.084169	-83.092891	Round 2	Year 2
120479602003107	0336	210336	JNGSFLU0	30.5485	-83.218251	Round 2	Year 2
121219703011096	0336	210336	LRVLFLU0	30.141104	-83.074013	Round 2	Year 2
121219703011096	0336	210336	LRVLFLU0	30.139114	-83.07258	Round 2	Year 2
120679601002104	0336	210336	MAYOFLU0	30.116428	-83.25722	Round 2	Year 2
120679602001004	0336	210336	MAYOFLU0	30.103122	-83.149914	Round 2	Year 2
120679601002107	0336	210336	MAYOFLU1	30.09086	-83.207088	Round 2	Year 2
121079502011000	0336	210336	FLRHFLXA	29.731346	-81.863014	Round 2	Year 2
120679601002107	0336	210336	MAYOFLU1	30.093119	-83.221332	Round 2	Year 2
120679601002107	0336	210336	MAYOFLU1	30.093059	-83.2159	Round 2	Year 2
121219703023053	0336	210336	LRVLFLXA	30.209046	-83.122431	Round 2	Year 2
121219703023053	0336	210336	LRVLFLXA	30.217083	-83.120591	Round 2	Year 2
120890504002047	0336	210336	HLRDFLRA	30.72931	-81.996381	Round 2	Year 2
120231109042050	0336	210336	FTWHFLU1	29.979573	-82.718081	Round 2	Year 2
120679601002107	0336	210336	MAYOFLU1	30.093127	-83.219179	Round 2	Year 2
120890504002047	0336	210336	HLRDFLRA	30.726854	-81.997183	Round 2	Year 2
120679602003144	0336	210336	MAYOFLU0	29.900491	-83.262652	Round 2	Year 2
120010018062092	0336	210336	ALCHFLP0	29.759997	-82.587329	Round 2	Year 2
121219703023045	0336	210336	LRVLFLXA	30.208321	-83.097341	Round 2	Year 2
120479602003087	0336	210336	JNGSFLP0	30.530217	-83.166622	Round 2	Year 2
121219703024021	0336	210336	LRVLFLU0	30.190128	-83.205955	Round 2	Year 2

Please use this tab to report Geocoded Information.

Census block information (Federal Information Processing Standard (FIPS) code)	NECA assigned operating company code (OCN)	Study Area Code (SAC)	Common Language Location Identifier (CLLI) code	Latitude (to six decimal places)	Longitude (to six decimal places)	CAF Phase I - Round 1 or Round 2	Indicating whether you are reporting Year 2 or Year 3 (please report each year separately)
121219705001040	0336	210336	WLBRFLU1	30.292234	-82.841056	Round 2	Year 2
121219705004024	0336	210336	LRVFLU0	30.135911	-83.046015	Round 2	Year 2
121219703024028	0336	210336	LRVFLXA	30.175865	-83.144951	Round 2	Year 2
121219703023056	0336	210336	LRVFLU0	30.231262	-83.136751	Round 2	Year 2
120679602001013	0336	210336	MAYOFLU0	30.097614	-83.115991	Round 2	Year 2
121219705003025	0336	210336	LVOKFLU0	30.14787	-82.928897	Round 2	Year 2
120010018062092	0336	210336	ALCHFLP0	29.759999	-82.588742	Round 2	Year 2
120679602003144	0336	210336	MAYOFLU0	29.894661	-83.254941	Round 2	Year 2
120679602001229	0336	210336	MAYOFLXA	30.053003	-83.127897	Round 2	Year 2
121219705001039	0336	210336	WLBRFLU1	30.290446	-82.84093	Round 2	Year 2
121219703024021	0336	210336	LRVFLU0	30.193053	-83.204459	Round 2	Year 2
120679602001027	0336	210336	MAYOFLU0	30.08251	-83.089172	Round 2	Year 2
121079502023020	0336	210336	FLRHFLXA	29.738636	-81.879696	Round 2	Year 2
121219703023054	0336	210336	LRVFLXA	30.202599	-83.131116	Round 2	Year 2
121219703011096	0336	210336	LRVFLU0	30.142641	-83.078987	Round 2	Year 2
120679602001027	0336	210336	MAYOFLU0	30.06817	-83.073127	Round 2	Year 2
120679602001027	0336	210336	MAYOFLU0	30.082607	-83.090244	Round 2	Year 2
121219703023053	0336	210336	LRVFLXA	30.215952	-83.122676	Round 2	Year 2
121219703024028	0336	210336	LRVFLXA	30.174925	-83.14604	Round 2	Year 2
120679602001013	0336	210336	MAYOFLU0	30.101018	-83.11527	Round 2	Year 2
120010018062092	0336	210336	ALCHFLU0	29.742077	-82.558381	Round 2	Year 2
120479602003107	0336	210336	JNGSFLU0	30.54865	-83.216547	Round 2	Year 2
121219703024021	0336	210336	LRVFLU0	30.189956	-83.209953	Round 2	Year 2
121219703024021	0336	210336	LRVFLU0	30.190237	-83.20869	Round 2	Year 2
120679601002065	0336	210336	MAYOFLU0	30.122893	-83.257121	Round 2	Year 2
121219703023033	0336	210336	LRVFLU0	30.237874	-83.130023	Round 2	Year 2
121219703024021	0336	210336	LRVFLU0	30.187878	-83.209394	Round 2	Year 2
121079502011000	0336	210336	FLRHFLXA	29.731346	-81.863014	Round 2	Year 2
120679601002065	0336	210336	MAYOFLU0	30.126224	-83.257066	Round 2	Year 2
121079502013001	0336	210336	FLRHFLU0	29.715424	-81.853137	Round 2	Year 2
121219705003025	0336	210336	LVOKFLU0	30.147067	-82.926153	Round 2	Year 2
120231109042050	0336	210336	FTWHFLU1	29.986459	-82.714584	Round 2	Year 2
121219705002002	0336	210336	WLBRFLXA	30.227163	-82.844981	Round 2	Year 2
121219703024028	0336	210336	LRVFLXA	30.174784	-83.146203	Round 2	Year 2
120679601002107	0336	210336	MAYOFLU1	30.093298	-83.219463	Round 2	Year 2
121219703024021	0336	210336	LRVFLU0	30.193182	-83.20462	Round 2	Year 2
120890504002063	0336	210336	HLRDFLRA	30.726448	-81.997174	Round 2	Year 2
120070003005098	0336	210336	BRKRFLU0	29.960156	-82.275585	Round 2	Year 2
121219705003025	0336	210336	LVOKFLU0	30.161023	-82.919588	Round 2	Year 2
120231109042065	0336	210336	FTWHFLU1	29.93691	-82.685421	Round 2	Year 2
121219701001100	0336	210336	WLBRFLU1	30.319924	-82.836788	Round 2	Year 2

Please use this tab to report Geocoded Information.

Census block information (Federal Information Processing Standard (FIPS) code)	NECA assigned operating company code (OCN)	Study Area Code (SAC)	Common Language Location Identifier (CLLI) code	Latitude (to six decimal places)	Longitude (to six decimal places)	CAF Phase I - Round 1 or Round 2	Indicating whether you are reporting Year 2 or Year 3 (please report each year separately)
120679602001013	0336	210336	MAYOFLU0	30.100647	-83.123595	Round 2	Year 2
121219703023053	0336	210336	LRVFLXA	30.217076	-83.12143	Round 2	Year 2
121219705001009	0336	210336	WLBRFLU1	30.301594	-82.797596	Round 2	Year 2
121219705003049	0336	210336	WLBRFLU0	30.15465	-82.888015	Round 2	Year 2
121219705003049	0336	210336	WLBRFLU0	30.15465	-82.888015	Round 2	Year 2
120679602003151	0336	210336	MAYOFLU0	29.895674	-83.256061	Round 2	Year 2
121079502011000	0336	210336	FLRHFLXA	29.720302	-81.870822	Round 2	Year 2
120479602003019	0336	210336	JNGSFLU0	30.611692	-83.205135	Round 2	Year 2
121219703023022	0336	210336	LRVFLU0	30.257804	-83.122963	Round 2	Year 2
121219703011094	0336	210336	LRVFLU0	30.129622	-83.088705	Round 2	Year 2
120231109042050	0336	210336	FTWHFLU1	29.985919	-82.722668	Round 2	Year 2
121219703011096	0336	210336	LRVFLU0	30.16111	-83.073901	Round 2	Year 2
121219703024028	0336	210336	LRVFLXA	30.174831	-83.146149	Round 2	Year 2
121079502023020	0336	210336	FLRHFLXA	29.738634	-81.879687	Round 2	Year 2
120679601002107	0336	210336	MAYOFLU1	30.090941	-83.206962	Round 2	Year 2
120679602001026	0336	210336	MAYOFLU0	30.080883	-83.081133	Round 2	Year 2
121219703023033	0336	210336	LRVFLU0	30.237974	-83.130719	Round 2	Year 2
120679602003151	0336	210336	MAYOFLU0	29.895509	-83.255615	Round 2	Year 2
120679602001013	0336	210336	MAYOFLU0	30.098617	-83.116114	Round 2	Year 2
121219705001040	0336	210336	WLBRFLU1	30.293082	-82.840951	Round 2	Year 2
121079502011000	0336	210336	FLRHFLXA	29.731346	-81.863014	Round 2	Year 2
121219703011095	0336	210336	LRVFLU0	30.137574	-83.082459	Round 2	Year 2
121079502011000	0336	210336	FLRHFLXA	29.731346	-81.863014	Round 2	Year 2
120679602001027	0336	210336	MAYOFLU0	30.08251	-83.089395	Round 2	Year 2
120679602001013	0336	210336	MAYOFLU0	30.101768	-83.115268	Round 2	Year 2
121079502013009	0336	210336	FLRHFLU1	29.718972	-81.854534	Round 2	Year 2
120679602003144	0336	210336	MAYOFLP0	29.900857	-83.263085	Round 2	Year 2
120679602001013	0336	210336	MAYOFLU0	30.08321	-83.096219	Round 2	Year 2
121219705002126	0336	210336	WLBRFLRA	30.093461	-82.816937	Round 2	Year 2
121219705002126	0336	210336	WLBRFLRA	30.093461	-82.816937	Round 2	Year 2
120479602003019	0336	210336	JNGSFLU0	30.608364	-83.199101	Round 2	Year 2
120890504002047	0336	210336	HLRDFLRA	30.72963	-81.996051	Round 2	Year 2
121219705003045	0336	210336	WLBRFLP0	30.145383	-82.89976	Round 2	Year 2
121219705003045	0336	210336	WLBRFLP0	30.145383	-82.89976	Round 2	Year 2
120679602003046	0336	210336	MAYOFLXA	30.029152	-83.187867	Round 2	Year 2
121219705002002	0336	210336	WLBRFLP0	30.197919	-82.862144	Round 2	Year 2
120070003005098	0336	210336	BRKRFLU0	29.95889	-82.273461	Round 2	Year 2
120070003005102	0336	210336	BRKRFLU0	29.94516	-82.316691	Round 2	Year 2
121219703011095	0336	210336	LRVFLU0	30.13773	-83.082183	Round 2	Year 2
120679601002107	0336	210336	MAYOFLU1	30.093173	-83.221292	Round 2	Year 2
120890504001043	0336	210336	HLRDFLU1	30.814383	-81.91999	Round 2	Year 2

Please use this tab to report Geocoded Information.

Census block information (Federal Information Processing Standard (FIPS) code)	NECA assigned operating company code (OCN)	Study Area Code (SAC)	Common Language Location Identifier (CLLI) code	Latitude (to six decimal places)	Longitude (to six decimal places)	CAF Phase I - Round 1 or Round 2	Indicating whether you are reporting Year 2 or Year 3 (please report each year separately)
120679602001027	0336	210336	MAYOFLU0	30.08251	-83.089128	Round 2	Year 2
120679602002022	0336	210336	MAYOFLP0	30.092637	-83.248666	Round 2	Year 2
120679601002107	0336	210336	MAYOFLU1	30.098854	-83.207105	Round 2	Year 2
121219703023053	0336	210336	LRVFLXA	30.207384	-83.114369	Round 2	Year 2
121219703024021	0336	210336	LRVFLU0	30.193006	-83.205556	Round 2	Year 2
120679602001013	0336	210336	MAYOFLU0	30.087379	-83.096104	Round 2	Year 2
121219703024025	0336	210336	LRVFLU0	30.191733	-83.154668	Round 2	Year 2
121219705004024	0336	210336	LRVFLU0	30.133808	-83.046179	Round 2	Year 2
120679602001088	0336	210336	MAYOFLXA	30.060349	-83.129852	Round 2	Year 2
121079502011000	0336	210336	FLRHFLXA	29.731346	-81.863014	Round 2	Year 2
121219703024021	0336	210336	LRVFLU0	30.189963	-83.208377	Round 2	Year 2
120679602001027	0336	210336	MAYOFLU0	30.081167	-83.085551	Round 2	Year 2
120679601002107	0336	210336	MAYOFLU1	30.091586	-83.214597	Round 2	Year 2
120070003005095	0336	210336	BRKRFLU0	29.941409	-82.283863	Round 2	Year 2
120679602002022	0336	210336	MAYOFLP0	30.093022	-83.248536	Round 2	Year 2
120679602003227	0336	210336	MAYOFLP0	29.96478	-83.168061	Round 2	Year 2
120010018014057	0336	210336	ALCHFLU2	29.856576	-82.455401	Round 2	Year 2
120679601002071	0336	210336	MAYOFLU0	30.03365	-83.135669	Round 2	Year 2
120679602001027	0336	210336	MAYOFLU0	30.08251	-83.089217	Round 2	Year 2
121219703023033	0336	210336	LRVFLU0	30.237736	-83.132421	Round 2	Year 2
121219703011094	0336	210336	LRVFLU0	30.129801	-83.088397	Round 2	Year 2
120231109042050	0336	210336	FTWHFLU1	29.984899	-82.721152	Round 2	Year 2
121219703011096	0336	210336	LRVFLU0	30.144543	-83.073142	Round 2	Year 2
121079502023020	0336	210336	FLRHFLXA	29.735177	-81.872895	Round 2	Year 2
121219703023033	0336	210336	LRVFLU0	30.238417	-83.127407	Round 2	Year 2
120679602001013	0336	210336	MAYOFLU0	30.101915	-83.115481	Round 2	Year 2
121219703023023	0336	210336	LRVFLU0	30.255114	-83.097745	Round 2	Year 2
121219705002002	0336	210336	WLBRFLP0	30.199282	-82.862156	Round 2	Year 2
121219703011096	0336	210336	LRVFLU0	30.144535	-83.075018	Round 2	Year 2
120010018014057	0336	210336	ALCHFLU2	29.87342	-82.452461	Round 2	Year 2
121219703011095	0336	210336	LRVFLU0	30.139527	-83.080598	Round 2	Year 2
121219705003049	0336	210336	WLBRFLU0	30.15465	-82.888015	Round 2	Year 2
121219705003049	0336	210336	WLBRFLU0	30.15465	-82.888015	Round 2	Year 2
120679602001027	0336	210336	MAYOFLU0	30.081068	-83.088812	Round 2	Year 2
121219703023025	0336	210336	LRVFLU0	30.246597	-83.089909	Round 2	Year 2
121079502011000	0336	210336	FLRHFLXA	29.71928	-81.868931	Round 2	Year 2
121219703023025	0336	210336	LRVFLU0	30.255509	-83.097423	Round 2	Year 2
120679602001013	0336	210336	MAYOFLU0	30.100536	-83.115432	Round 2	Year 2
121219703023023	0336	210336	LRVFLU0	30.255563	-83.099873	Round 2	Year 2
120010018062102	0336	210336	HGSPFLU0	29.756433	-82.594171	Round 2	Year 2
120679601002071	0336	210336	MAYOFLU0	30.138479	-83.265711	Round 2	Year 2

Please use this tab to report Geocoded Information.

Census block information (Federal Information Processing Standard (FIPS) code)	NECA assigned operating company code (OCN)	Study Area Code (SAC)	Common Language Location Identifier (CLLI) code	Latitude (to six decimal places)	Longitude (to six decimal places)	CAF Phase I - Round 1 or Round 2	Indicating whether you are reporting Year 2 or Year 3 (please report each year separately)
121219703024027	0336	210336	LRVFLXA	30.177116	-83.147271	Round 2	Year 2
121219703023022	0336	210336	LRVFLU0	30.246467	-83.131493	Round 2	Year 2
121219703011096	0336	210336	LRVFLU0	30.14112	-83.074004	Round 2	Year 2
121219703023053	0336	210336	LRVFLXA	30.211033	-83.122471	Round 2	Year 2
121219701001101	0336	210336	WLBRFLU1	30.321537	-82.830749	Round 2	Year 2
121219703023056	0336	210336	LRVFLU0	30.229874	-83.136666	Round 2	Year 2
121219703023033	0336	210336	LRVFLU0	30.24167	-83.134943	Round 2	Year 2
120231109042050	0336	210336	FTWHFLU1	29.98114	-82.721521	Round 2	Year 2
121219705002152	0336	210336	BRFRFLU0	30.073714	-82.819224	Round 2	Year 2
121079502013009	0336	210336	FLRHFLU1	29.718972	-81.854534	Round 2	Year 2
121219703023033	0336	210336	LRVFLU0	30.243323	-83.13309	Round 2	Year 2
121219703011096	0336	210336	LRVFLU0	30.139113	-83.072596	Round 2	Year 2
121219703023025	0336	210336	LRVFLU0	30.250924	-83.097573	Round 2	Year 2
121219703023054	0336	210336	LRVFLXA	30.202559	-83.1365	Round 2	Year 2
121219703024025	0336	210336	LRVFLU0	30.191842	-83.154193	Round 2	Year 2
120679602001027	0336	210336	MAYOFLU0	30.081157	-83.082263	Round 2	Year 2
120679601002121	0336	210336	MAYOFLU1	30.095373	-83.207158	Round 2	Year 2
120679602003227	0336	210336	MAYOFLP0	29.960644	-83.170598	Round 2	Year 2
120679602001027	0336	210336	MAYOFLU0	30.08104	-83.081178	Round 2	Year 2
121219703023053	0336	210336	LRVFLXA	30.215342	-83.122521	Round 2	Year 2
120231109042054	0336	210336	FTWHFLU1	29.97962	-82.730901	Round 2	Year 2
121079502011000	0336	210336	FLRHFLXA	29.729814	-81.872176	Round 2	Year 2
121079502011000	0336	210336	FLRHFLXA	29.731346	-81.863014	Round 2	Year 2
120231109042050	0336	210336	FTWHFLU1	29.976204	-82.726568	Round 2	Year 2
120679601002107	0336	210336	MAYOFLU1	30.09304	-83.217626	Round 2	Year 2
121219703024021	0336	210336	LRVFLU0	30.193183	-83.204807	Round 2	Year 2
120010018062102	0336	210336	HGSPFLU0	29.751774	-82.602023	Round 2	Year 2
121079502013009	0336	210336	FLRHFLU1	29.718972	-81.854534	Round 2	Year 2
120679602003227	0336	210336	MAYOFLP0	29.960644	-83.170598	Round 2	Year 2
121219705003025	0336	210336	LVOKFLU0	30.161463	-82.918408	Round 2	Year 2
120890504001043	0336	210336	HLRDFLU1	30.812737	-81.918529	Round 2	Year 2
121219703024021	0336	210336	LRVFLU0	30.187947	-83.202173	Round 2	Year 2
120479602003019	0336	210336	JNGSFLU0	30.612531	-83.201801	Round 2	Year 2
121219703011096	0336	210336	LRVFLU0	30.144543	-83.07376	Round 2	Year 2
121219705003049	0336	210336	WLBRFLU0	30.15465	-82.888015	Round 2	Year 2
121219705003049	0336	210336	WLBRFLU0	30.15465	-82.888015	Round 2	Year 2
120679602001054	0336	210336	MAYOFLXA	30.071228	-83.13984	Round 2	Year 2
121219705002028	0336	210336	WLBRFLXA	30.196603	-82.845139	Round 2	Year 2
121219705001009	0336	210336	WLBRFLU1	30.301947	-82.797488	Round 2	Year 2
120679601002121	0336	210336	MAYOFLU1	30.090266	-83.206907	Round 2	Year 2
121219705003049	0336	210336	WLBRFLU0	30.15465	-82.888015	Round 2	Year 2

Please use this tab to report Geocoded Information.

Census block information (Federal Information Processing Standard (FIPS) code)	NECA assigned operating company code (OCN)	Study Area Code (SAC)	Common Language Location Identifier (CLLI) code	Latitude (to six decimal places)	Longitude (to six decimal places)	CAF Phase I - Round 1 or Round 2	Indicating whether you are reporting Year 2 or Year 3 (please report each year separately)
121219705003049	0336	210336	WLBFLU0	30.15465	-82.888015	Round 2	Year 2
121219703023025	0336	210336	LRVFLU0	30.246484	-83.089966	Round 2	Year 2
121219701001019	0336	210336	WLBFLU1	30.321737	-82.833474	Round 2	Year 2
120479602003087	0336	210336	JNGSFLP0	30.544515	-83.149799	Round 2	Year 2
120010018014057	0336	210336	ALCHFLU2	29.8702	-82.454691	Round 2	Year 2
120679601002107	0336	210336	MAYOFLU1	30.093023	-83.221874	Round 2	Year 2
121219703011096	0336	210336	LRVFLU0	30.13934	-83.075917	Round 2	Year 2
120679602003151	0336	210336	MAYOFLU0	29.903488	-83.263567	Round 2	Year 2
121219705002002	0336	210336	WLBFLP0	30.189614	-82.868964	Round 2	Year 2
121219703023033	0336	210336	LRVFLU0	30.23832	-83.127396	Round 2	Year 2
120231109042050	0336	210336	FTWHFLXA	29.955066	-82.713627	Round 2	Year 2
120679602001088	0336	210336	MAYOFLXA	30.053411	-83.113692	Round 2	Year 2
120890504002047	0336	210336	HLRDFLRA	30.72836	-81.999485	Round 2	Year 2
121079502011000	0336	210336	FLRHFLXA	29.718782	-81.87081	Round 2	Year 2
120231109042050	0336	210336	FTWHFLU1	29.986845	-82.72409	Round 2	Year 2
120890504002047	0336	210336	HLRDFLRA	30.72847	-81.995825	Round 2	Year 2
121219701001019	0336	210336	WLBFLU1	30.321649	-82.833094	Round 2	Year 2
121219703024021	0336	210336	LRVFLU0	30.187785	-83.208848	Round 2	Year 2
121219703023025	0336	210336	LRVFLU0	30.246597	-83.09098	Round 2	Year 2
120010018062092	0336	210336	ALCHFLU0	29.742092	-82.561261	Round 2	Year 2
121219703023045	0336	210336	LRVFLXA	30.203129	-83.101741	Round 2	Year 2
120679602001027	0336	210336	MAYOFLU0	30.079919	-83.089101	Round 2	Year 2
120010018014057	0336	210336	ALCHFLU2	29.869466	-82.451686	Round 2	Year 2
120679602001013	0336	210336	MAYOFLU0	30.097644	-83.116125	Round 2	Year 2
120679602003151	0336	210336	MAYOFLU0	29.906872	-83.26476	Round 2	Year 2
121219705004024	0336	210336	LRVFLU0	30.12076	-83.037501	Round 2	Year 2
120679602001026	0336	210336	MAYOFLU0	30.080883	-83.081451	Round 2	Year 2
120479602003108	0336	210336	JNGSFLU0	30.5478	-83.216681	Round 2	Year 2
120010018062102	0336	210336	HGSPFLU0	29.751632	-82.602338	Round 2	Year 2
120231109042050	0336	210336	FTWHFLU1	29.977464	-82.710071	Round 2	Year 2
121219705003049	0336	210336	WLBFLU0	30.15465	-82.888015	Round 2	Year 2
121219705003049	0336	210336	WLBFLU0	30.15465	-82.888015	Round 2	Year 2
121219705001009	0336	210336	WLBFLU1	30.300823	-82.79692	Round 2	Year 2
120231109042050	0336	210336	FTWHFLXA	29.955563	-82.715323	Round 2	Year 2
120679602001013	0336	210336	MAYOFLU0	30.100122	-83.116019	Round 2	Year 2
120010018062102	0336	210336	HGSPFLU0	29.752275	-82.602343	Round 2	Year 2
120479602003087	0336	210336	JNGSFLP0	30.530351	-83.163934	Round 2	Year 2
121219703023033	0336	210336	LRVFLU0	30.240617	-83.127796	Round 2	Year 2
120010018062092	0336	210336	ALCHFLU0	29.742107	-82.563719	Round 2	Year 2
121219703023025	0336	210336	LRVFLU0	30.246506	-83.085448	Round 2	Year 2
120679602001015	0336	210336	MAYOFLU0	30.100524	-83.11974	Round 2	Year 2

Please use this tab to report Geocoded Information.

Census block information (Federal Information Processing Standard (FIPS) code)	NECA assigned operating company code (OCN)	Study Area Code (SAC)	Common Language Location Identifier (CLLI) code	Latitude (to six decimal places)	Longitude (to six decimal places)	CAF Phase I - Round 1 or Round 2	Indicating whether you are reporting Year 2 or Year 3 (please report each year separately)
121219701001101	0336	210336	WLBFLU1	30.321533	-82.830828	Round 2	Year 2
120679601002065	0336	210336	MAYOFLU0	30.125139	-83.257085	Round 2	Year 2
120231109042050	0336	210336	FTWHFLXA	29.95517	-82.713331	Round 2	Year 2
121079502011000	0336	210336	FLRHFLXA	29.731346	-81.863014	Round 2	Year 2
120679601002107	0336	210336	MAYOFLU1	30.091641	-83.207098	Round 2	Year 2
121219703024028	0336	210336	LRVFLXA	30.183313	-83.139278	Round 2	Year 2
121219703023033	0336	210336	LRVFLU0	30.239895	-83.127533	Round 2	Year 2
121219703023033	0336	210336	LRVFLU0	30.245477	-83.133098	Round 2	Year 2
120890504002047	0336	210336	HLRDFLRA	30.733775	-81.998858	Round 2	Year 2
120231109042050	0336	210336	FTWHFLU1	29.977464	-82.710071	Round 2	Year 2
121219703023056	0336	210336	LRVFLU0	30.231615	-83.138181	Round 2	Year 2
120070003005098	0336	210336	BRKRFLU0	29.960749	-82.286235	Round 2	Year 2
121219701001019	0336	210336	WLBFLU1	30.321649	-82.832793	Round 2	Year 2
120679602001027	0336	210336	MAYOFLU0	30.082614	-83.090082	Round 2	Year 2
121219703023033	0336	210336	LRVFLU0	30.238009	-83.132506	Round 2	Year 2
121219703023056	0336	210336	LRVFLU0	30.229345	-83.136674	Round 2	Year 2
120679602001192	0336	210336	MAYOFLPO	30.01571	-83.12549	Round 2	Year 2
121219705003025	0336	210336	WLBFLPO	30.145487	-82.905884	Round 2	Year 2
120890504002047	0336	210336	HLRDFLRA	30.73004	-81.994901	Round 2	Year 2
121219703023033	0336	210336	LRVFLU0	30.23803	-83.128129	Round 2	Year 2
120231109042050	0336	210336	FTWHFLU1	29.98082	-82.712041	Round 2	Year 2
120679601002107	0336	210336	MAYOFLU1	30.091586	-83.214597	Round 2	Year 2
121219705003049	0336	210336	WLBFLU0	30.15465	-82.888015	Round 2	Year 2
121219705003049	0336	210336	WLBFLU0	30.15465	-82.888015	Round 2	Year 2
120070003005021	0336	210336	BRKRFLU0	29.95675	-82.286528	Round 2	Year 2
120010018062092	0336	210336	ALCHFLU0	29.742147	-82.571739	Round 2	Year 2
120890504001059	0336	210336	HLRDFLU1	30.767135	-81.923079	Round 2	Year 2
120479602003061	0336	210336	JNGSFLPO	30.567477	-83.201542	Round 2	Year 2
120479602003061	0336	210336	JNGSFLPO	30.567744	-83.202828	Round 2	Year 2
120479602003084	0336	210336	JNGSFLPO	30.557907	-83.181769	Round 2	Year 2
120479602003060	0336	210336	JNGSFLU0	30.56017	-83.187712	Round 2	Year 2
120479602003077	0336	210336	JNGSFLPO	30.557117	-83.244901	Round 2	Year 2
120679601002018	0336	210336	MAYOFLPO	30.137769	-83.237451	Round 2	Year 2
120010018014057	0336	210336	ALCHFLU1	29.879941	-82.480835	Round 2	Year 2
120010018062092	0336	210336	ALCHFLU0	29.767591	-82.564703	Round 2	Year 2
120479602002086	0336	210336	JSPRFLU1	30.541326	-83.052134	Round 2	Year 2
120479602003107	0336	210336	JNGSFLU0	30.54611	-83.207607	Round 2	Year 2
120679601002018	0336	210336	MAYOFLPO	30.137832	-83.2399	Round 2	Year 2
120070003005239	0336	210336	BRKRFLU0	29.94636	-82.296541	Round 2	Year 2
120070003005244	0336	210336	BRKRFLU0	29.937336	-82.297184	Round 2	Year 2
121219705004024	0336	210336	LRVFLU0	30.130247	-83.041093	Round 2	Year 2

Please use this tab to report Geocoded Information.

Census block information (Federal Information Processing Standard (FIPS) code)	NECA assigned operating company code (OCN)	Study Area Code (SAC)	Common Language Location Identifier (CLLI) code	Latitude (to six decimal places)	Longitude (to six decimal places)	CAF Phase I - Round 1 or Round 2	Indicating whether you are reporting Year 2 or Year 3 (please report each year separately)
120479602002065	0336	210336	JNGSFLXA	30.591995	-83.097609	Round 2	Year 2
121079502013040	0336	210336	FLRHFLU0	29.700317	-81.84623	Round 2	Year 2
120010018014057	0336	210336	ALCHFLU1	29.879927	-82.481821	Round 2	Year 2
121219703024020	0336	210336	DWPKFLU1	30.211035	-83.215041	Round 2	Year 2
120010018062092	0336	210336	ALCHFLP0	29.75854	-82.590141	Round 2	Year 2
120479602003065	0336	210336	JNGSFLU0	30.578207	-83.200454	Round 2	Year 2
120070003005095	0336	210336	BRKRFLU0	29.936335	-82.30086	Round 2	Year 2
120479602003077	0336	210336	JNGSFLP0	30.562961	-83.239901	Round 2	Year 2
120479602001072	0336	210336	JNGSFLU0	30.486515	-83.21168	Round 2	Year 2
120010019071065	0336	210336	WALDFLU0	29.71816	-82.138241	Round 2	Year 2
121219703024024	0336	210336	LRVFLU0	30.202284	-83.164721	Round 2	Year 2
121219703023023	0336	210336	LVOKFLU0	30.260831	-83.102732	Round 2	Year 2
120679602003157	0336	210336	MAYOFLP0	29.953944	-83.196752	Round 2	Year 2
120010018062104	0336	210336	HGSPFLU0	29.727567	-82.594231	Round 2	Year 2
120679602001040	0336	210336	MAYOFLU0	30.047999	-83.095993	Round 2	Year 2
121219705004024	0336	210336	LRVFLU0	30.130257	-83.042748	Round 2	Year 2
121219705001065	0336	210336	WLBFLP0	30.270321	-82.834794	Round 2	Year 2
120010018062104	0336	210336	HGSPFLU0	29.74135	-82.606021	Round 2	Year 2
120010018062104	0336	210336	ALCHFLU0	29.727587	-82.58202	Round 2	Year 2
120231109042050	0336	210336	FTWHFLU1	29.959458	-82.7193	Round 2	Year 2
121219703023038	0336	210336	LRVFLU0	30.222445	-83.157006	Round 2	Year 2
120479601003011	0336	210336	JNGSFLU0	30.577103	-83.022501	Round 2	Year 2
120070003005244	0336	210336	BRKRFLU0	29.945734	-82.29556	Round 2	Year 2
120479602002086	0336	210336	JSPRFLU1	30.52777	-83.061371	Round 2	Year 2
120479602003100	0336	210336	JNGSFLU0	30.556305	-83.095938	Round 2	Year 2
121219701001000	0336	210336	LVOKFLU0	30.333103	-82.863944	Round 2	Year 2
120070003005102	0336	210336	BRKRFLU0	29.930925	-82.309036	Round 2	Year 2
120231109042029	0336	210336	FTWHFLU0	29.98427	-82.691941	Round 2	Year 2
120010018062092	0336	210336	ALCHFLU0	29.766389	-82.564269	Round 2	Year 2
120479602003061	0336	210336	JNGSFLU0	30.573794	-83.207304	Round 2	Year 2
120890504001060	0336	210336	HLRDFLU1	30.784033	-81.920182	Round 2	Year 2
120010018014057	0336	210336	ALCHFLU1	29.880093	-82.46947	Round 2	Year 2
121219701001000	0336	210336	LVOKFLU0	30.340773	-82.836773	Round 2	Year 2
121219703024023	0336	210336	LRVFLU0	30.193408	-83.181329	Round 2	Year 2
120679602001171	0336	210336	MAYOFLP0	30.021182	-83.063916	Round 2	Year 2
120010018014067	0336	210336	ALCHFLU0	29.84018	-82.471465	Round 2	Year 2
120070003005102	0336	210336	BRKRFLU0	29.930925	-82.309036	Round 2	Year 2
120010018014067	0336	210336	ALCHFLU0	29.84225	-82.469881	Round 2	Year 2
120070003005097	0336	210336	BRKRFLU0	29.950723	-82.28459	Round 2	Year 2
120070003005104	0336	210336	BRKRFLU0	29.950827	-82.29669	Round 2	Year 2
121219703024021	0336	210336	DWPKFLP0	30.199498	-83.214786	Round 2	Year 2

Please use this tab to report Geocoded Information.

Census block information (Federal Information Processing Standard (FIPS) code)	NECA assigned operating company code (OCN)	Study Area Code (SAC)	Common Language Location Identifier (CLLI) code	Latitude (to six decimal places)	Longitude (to six decimal places)	CAF Phase I - Round 1 or Round 2	Indicating whether you are reporting Year 2 or Year 3 (please report each year separately)
120890504001059	0336	210336	HLRDFLU1	30.754984	-81.921972	Round 2	Year 2
120231109042065	0336	210336	FTWHFLU1	29.93798	-82.698666	Round 2	Year 2
121079502023020	0336	210336	FLRHFLP0	29.757483	-81.881948	Round 2	Year 2
121219701001000	0336	210336	LVOKFLU0	30.34241	-82.846953	Round 2	Year 2
120070003005102	0336	210336	BRKRFLXA	29.930925	-82.309036	Round 2	Year 2
120890504004086	0336	210336	HLRDFLU0	30.641264	-81.933848	Round 2	Year 2
120010018062102	0336	210336	ALCHFLU0	29.742188	-82.583621	Round 2	Year 2
120890504002070	0336	210336	HLRDFLRA	30.709785	-82.014006	Round 2	Year 2
120479602002073	0336	210336	JNGSFLP0	30.5532	-83.054161	Round 2	Year 2
121219705002002	0336	210336	LVOKFLBE	30.244541	-82.872111	Round 2	Year 2
121219705001058	0336	210336	WLBRFLXA	30.255542	-82.831668	Round 2	Year 2
121219703024021	0336	210336	LRVFLU0	30.191399	-83.198229	Round 2	Year 2
121219706001000	0336	210336	BRFRFLU0	30.058977	-82.834631	Round 2	Year 2
121219705004025	0336	210336	LRVFLU0	30.130247	-83.04049	Round 2	Year 2
120479602003116	0336	210336	JNGSFLU0	30.493122	-83.232699	Round 2	Year 2
120231109042065	0336	210336	FTWHFLU1	29.94328	-82.698842	Round 2	Year 2
120070003005122	0336	210336	BRKRFLU0	29.930699	-82.308994	Round 2	Year 2
120679602001045	0336	210336	MAYOFLP0	30.078834	-83.108016	Round 2	Year 2
121219705001016	0336	210336	WLBRFLU1	30.292113	-82.819651	Round 2	Year 2
121079502011000	0336	210336	FLRHFLU0	29.731346	-81.863014	Round 2	Year 2
120479602002072	0336	210336	JNGSFLU0	30.55795	-83.067065	Round 2	Year 2
120679601002116	0336	210336	MAYOFLP0	30.113602	-83.227287	Round 2	Year 2
121219703024002	0336	210336	DWPKFLP0	30.222309	-83.194937	Round 2	Year 2
120479602001000	0336	210336	JNGSFLU0	30.541113	-83.085665	Round 2	Year 2
121219701001019	0336	210336	WLBRFLU1	30.318125	-82.819655	Round 2	Year 2
121219706001002	0336	210336	BRFRFLU0	30.07442	-82.846908	Round 2	Year 2
121219705001018	0336	210336	WLBRFLU1	30.303283	-82.828803	Round 2	Year 2
121219705003025	0336	210336	WLBRFLP0	30.162041	-82.910922	Round 2	Year 2
120679601002099	0336	210336	MAYOFLP0	30.115643	-83.227687	Round 2	Year 2
121079502013113	0336	210336	FLRHFLU0	29.686487	-81.860907	Round 2	Year 2
120479602003105	0336	210336	JNGSFLU0	30.522957	-83.19738	Round 2	Year 2
120479602003065	0336	210336	JNGSFLU0	30.562229	-83.193495	Round 2	Year 2
121219705003025	0336	210336	LVOKFLP0	30.147067	-82.923874	Round 2	Year 2
121079502013001	0336	210336	FLRHFLU0	29.711698	-81.856552	Round 2	Year 2
121219705002150	0336	210336	WLBRFLP0	30.07367	-82.814351	Round 2	Year 2
121219701001000	0336	210336	LVOKFLP0	30.354779	-82.891125	Round 2	Year 2
120890504002045	0336	210336	HLRDFLU0	30.747758	-81.982556	Round 2	Year 2
121079502013234	0336	210336	INTRFLP0	29.671186	-81.852788	Round 2	Year 2
120231109042027	0336	210336	FTWHFLU0	29.985852	-82.693522	Round 2	Year 2
121219706001002	0336	210336	BRFRFLU0	30.064295	-82.846682	Round 2	Year 2
120479602003116	0336	210336	JNGSFLU0	30.504511	-83.234102	Round 2	Year 2

Please use this tab to report Geocoded Information.

Census block information (Federal Information Processing Standard (FIPS) code)	NECA assigned operating company code (OCN)	Study Area Code (SAC)	Common Language Location Identifier (CLLI) code	Latitude (to six decimal places)	Longitude (to six decimal places)	CAF Phase I - Round 1 or Round 2	Indicating whether you are reporting Year 2 or Year 3 (please report each year separately)
120890504001059	0336	210336	HLRDFLU1	30.758392	-81.92259	Round 2	Year 2
120890504001060	0336	210336	HLRDFLU1	30.783767	-81.924026	Round 2	Year 2
120679602001054	0336	210336	MAYOFLXA	30.067989	-83.163092	Round 2	Year 2
120679602001050	0336	210336	MAYOFLPO	30.072943	-83.118181	Round 2	Year 2
120479602002079	0336	210336	JNGSFLPO	30.564998	-83.052767	Round 2	Year 2
121079502023020	0336	210336	FLRHFLUO	29.737322	-81.860394	Round 2	Year 2
120010018062104	0336	210336	HGSPFLUO	29.736673	-82.594499	Round 2	Year 2
121219706001000	0336	210336	BRFRFLUO	30.073336	-82.819759	Round 2	Year 2
120479602002065	0336	210336	JNGSFLPO	30.555343	-83.065133	Round 2	Year 2
120231109042021	0336	210336	FTWHFLUO	29.984207	-82.67282	Round 2	Year 2
120010018014067	0336	210336	ALCHFLUO	29.840087	-82.46148	Round 2	Year 2
121079502011000	0336	210336	FLRHFLUO	29.731346	-81.863014	Round 2	Year 2
120679602001021	0336	210336	MAYOFLUO	30.090961	-83.126016	Round 2	Year 2
120479602003065	0336	210336	JNGSFLUO	30.55382	-83.200971	Round 2	Year 2
121219706001002	0336	210336	BRFRFLUO	30.067531	-82.846868	Round 2	Year 2
121079502023020	0336	210336	FLRHFLPO	29.767189	-81.888365	Round 2	Year 2
121219706001002	0336	210336	BRFRFLUO	30.067099	-82.846868	Round 2	Year 2
120479602003061	0336	210336	JNGSFLPO	30.5675	-83.203155	Round 2	Year 2
120479601003012	0336	210336	JNGSFLPO	30.5961	-83.036138	Round 2	Year 2
121219703023038	0336	210336	LRVLFPO	30.22415	-83.164598	Round 2	Year 2
121219705002147	0336	210336	WLBRFLUO	30.085011	-82.812447	Round 2	Year 2
121079502013132	0336	210336	FLRHFLUO	29.686091	-81.873842	Round 2	Year 2
121219701001000	0336	210336	LVOKFLUO	30.332485	-82.839831	Round 2	Year 2
120479602003083	0336	210336	JNGSFLUO	30.54432	-83.192681	Round 2	Year 2
121219703011100	0336	210336	LRVLFUO	30.096108	-83.063122	Round 2	Year 2
121079502011000	0336	210336	FLRHFLUO	29.731346	-81.863014	Round 2	Year 2
121219703023023	0336	210336	LVOKFLUO	30.260813	-83.10682	Round 2	Year 2
120479602003043	0336	210336	JNGSFLUO	30.581381	-83.214577	Round 2	Year 2
121079502013229	0336	210336	INTRFLUO	29.67122	-81.855941	Round 2	Year 2
120231109042065	0336	210336	FTWHFLU1	29.937526	-82.693658	Round 2	Year 2
120679602004016	0336	210336	BRFRFLPO	29.980094	-83.049232	Round 2	Year 2
120679602002022	0336	210336	MAYOFLUO	30.101172	-83.24153	Round 2	Year 2
120010018062102	0336	210336	HGSPFLUO	29.746333	-82.593431	Round 2	Year 2
120479602003077	0336	210336	JNGSFLPO	30.55442	-83.226321	Round 2	Year 2
120479602002073	0336	210336	JNGSFLUO	30.574573	-83.073345	Round 2	Year 2
120679602001022	0336	210336	MAYOFLUO	30.055879	-83.095578	Round 2	Year 2
120479602003065	0336	210336	JNGSFLUO	30.570881	-83.215085	Round 2	Year 2
120679601002057	0336	210336	MAYOFLPO	30.137478	-83.239717	Round 2	Year 2
120231109042021	0336	210336	FTWHFLUO	29.97883	-82.668601	Round 2	Year 2
120231109042065	0336	210336	FTWHFLU1	29.941079	-82.701052	Round 2	Year 2
121219703011100	0336	210336	LRVLFUO	30.100865	-83.067575	Round 2	Year 2

Please use this tab to report Geocoded Information.

Census block information (Federal Information Processing Standard (FIPS) code)	NECA assigned operating company code (OCN)	Study Area Code (SAC)	Common Language Location Identifier (CLLI) code	Latitude (to six decimal places)	Longitude (to six decimal places)	CAF Phase I - Round 1 or Round 2	Indicating whether you are reporting Year 2 or Year 3 (please report each year separately)
120479602003111	0336	210336	JNGSFLU0	30.537314	-83.223452	Round 2	Year 2
120231109042065	0336	210336	FTWHFLU1	29.939754	-82.688815	Round 2	Year 2
120479602002073	0336	210336	JNGSFLO0	30.563794	-83.066859	Round 2	Year 2
120010018062102	0336	210336	HGSPFLU0	29.747685	-82.607466	Round 2	Year 2
121079502023020	0336	210336	FLRHFLU0	29.73845	-81.854411	Round 2	Year 2
120010019071055	0336	210336	WALDFLU0	29.724224	-82.133448	Round 2	Year 2
120479602001000	0336	210336	JSPRFLP1	30.531132	-83.08366	Round 2	Year 2
120479602003111	0336	210336	JNGSFLU0	30.504	-83.240691	Round 2	Year 2
120070003005102	0336	210336	BRKRFLU0	29.930925	-82.309036	Round 2	Year 2
120010018062092	0336	210336	ALCHFLU0	29.75126	-82.586741	Round 2	Year 2
120679602002022	0336	210336	MAYOFLRA	30.104764	-83.245593	Round 2	Year 2
120070003005102	0336	210336	BRKRFLRA	29.930925	-82.309036	Round 2	Year 2
120010018062104	0336	210336	ALCHFLU0	29.741913	-82.583551	Round 2	Year 2
120890504001059	0336	210336	HLRDFLU1	30.764931	-81.923731	Round 2	Year 2
121079502013058	0336	210336	FLRHFLU0	29.702893	-81.863935	Round 2	Year 2
120890504002045	0336	210336	HLRDFLU0	30.748672	-81.982735	Round 2	Year 2
121079502013125	0336	210336	FLRHFLU0	29.68891	-81.870865	Round 2	Year 2
120479602003065	0336	210336	JNGSFLU0	30.561156	-83.199604	Round 2	Year 2
120679602001034	0336	210336	MAYOFLU0	30.043513	-83.076456	Round 2	Year 2
121079502023020	0336	210336	FLRHFLU1	29.783163	-81.863329	Round 2	Year 2
121079502013140	0336	210336	INTRFLU2	29.68467	-81.870441	Round 2	Year 2
120479602003107	0336	210336	JNGSFLU0	30.53844	-83.215634	Round 2	Year 2
120479602001075	0336	210336	JNGSFLU0	30.475573	-83.21502	Round 2	Year 2
120231109042065	0336	210336	FTWHFLU1	29.939347	-82.688824	Round 2	Year 2
120479601003011	0336	210336	JNGSFLU0	30.57857	-83.019541	Round 2	Year 2
121219703023045	0336	210336	LRVFLU0	30.231864	-83.095076	Round 2	Year 2
120890504001060	0336	210336	HLRDFLU1	30.784004	-81.917912	Round 2	Year 2
120010018014067	0336	210336	ALCHFLU0	29.84547	-82.466171	Round 2	Year 2
121219703023038	0336	210336	LRVFLU0	30.224687	-83.151168	Round 2	Year 2
121219706001002	0336	210336	BRFRFLU0	30.060647	-82.843489	Round 2	Year 2
120479602003109	0336	210336	JNGSFLU0	30.546412	-83.216234	Round 2	Year 2
121219703024023	0336	210336	LRVFLU0	30.192741	-83.197923	Round 2	Year 2
120010018014067	0336	210336	ALCHFLU0	29.84338	-82.459571	Round 2	Year 2
120679602001040	0336	210336	MAYOFLU0	30.039027	-83.083187	Round 2	Year 2
120231109042055	0336	210336	FTWHFLU1	29.975967	-82.749754	Round 2	Year 2
121219703024002	0336	210336	DWPKFLP0	30.231293	-83.185789	Round 2	Year 2
120679601002107	0336	210336	MAYOFLP0	30.101342	-83.236263	Round 2	Year 2
120479602002065	0336	210336	JNGSFLXA	30.590751	-83.096575	Round 2	Year 2
120010018062092	0336	210336	ALCHFLU0	29.742137	-82.569213	Round 2	Year 2
120010018062104	0336	210336	HGSPFLU0	29.741913	-82.603863	Round 2	Year 2
120479602001070	0336	210336	JNGSFLU0	30.470643	-83.195059	Round 2	Year 2

Please use this tab to report Geocoded Information.

Census block information (Federal Information Processing Standard (FIPS) code)	NECA assigned operating company code (OCN)	Study Area Code (SAC)	Common Language Location Identifier (CLLI) code	Latitude (to six decimal places)	Longitude (to six decimal places)	CAF Phase I - Round 1 or Round 2	Indicating whether you are reporting Year 2 or Year 3 (please report each year separately)
120479602003083	0336	210336	JNGSFLU0	30.544519	-83.190923	Round 2	Year 2
121219703024036	0336	210336	LRVLFLO	30.187762	-83.187471	Round 2	Year 2
120231109042055	0336	210336	FTWHFLU1	29.98118	-82.741341	Round 2	Year 2
121219703024000	0336	210336	LRVLFLO	30.235262	-83.16485	Round 2	Year 2
121079502023020	0336	210336	FLRHFLU0	29.73456	-81.852371	Round 2	Year 2
121219701001000	0336	210336	LVOKFLU0	30.345091	-82.887381	Round 2	Year 2
121219703023045	0336	210336	LRVLFLO	30.215288	-83.114333	Round 2	Year 2
121079502013189	0336	210336	INTRFLU0	29.673923	-81.860428	Round 2	Year 2
121079502023020	0336	210336	FLRHFLPO	29.773978	-81.887499	Round 2	Year 2
121219705001058	0336	210336	WLBRFLXA	30.232512	-82.820104	Round 2	Year 2
121219706001000	0336	210336	WLBRFLU0	30.088103	-82.826982	Round 2	Year 2
121079502013082	0336	210336	FLRHFLU0	29.68795	-81.851091	Round 2	Year 2
121219703023045	0336	210336	LRVLFLO	30.231845	-83.106186	Round 2	Year 2
121079502011036	0336	210336	FLRHFLU0	29.689424	-81.87426	Round 2	Year 2
120010018062102	0336	210336	HGSPFLPO	29.749646	-82.590793	Round 2	Year 2
120231109042050	0336	210336	FTWHFLU1	29.967601	-82.716119	Round 2	Year 2
120679601002107	0336	210336	MAYOFLPO	30.093247	-83.226769	Round 2	Year 2
121079502013082	0336	210336	FLRHFLU0	29.685995	-81.850938	Round 2	Year 2
121219703024020	0336	210336	DWPKFLPO	30.202367	-83.212276	Round 2	Year 2
120479602003077	0336	210336	JNGSFLPO	30.557156	-83.245371	Round 2	Year 2
120479602003065	0336	210336	JNGSFLU0	30.554936	-83.19308	Round 2	Year 2
120679602001043	0336	210336	MAYOFLU0	30.055932	-83.096287	Round 2	Year 2
120479602003085	0336	210336	JNGSFLU0	30.544505	-83.178841	Round 2	Year 2
120479602003107	0336	210336	JNGSFLU0	30.54611	-83.207607	Round 2	Year 2
120231109042065	0336	210336	FTWHFLU1	29.93933	-82.693737	Round 2	Year 2
121219705001058	0336	210336	WLBRFLPO	30.257296	-82.857141	Round 2	Year 2
120231109042065	0336	210336	FTWHFLU1	29.93814	-82.696901	Round 2	Year 2
121219701001000	0336	210336	LVOKFLU0	30.342583	-82.847026	Round 2	Year 2
120679602001040	0336	210336	MAYOFLU0	30.038953	-83.075713	Round 2	Year 2
121079502023020	0336	210336	FLRHFLPO	29.75702	-81.877371	Round 2	Year 2
120479601003013	0336	210336	JNGSFLPO	30.59407	-83.063311	Round 2	Year 2
120070003005244	0336	210336	BRKRFLU0	29.941129	-82.284797	Round 2	Year 2
121079502011000	0336	210336	FLRHFLU0	29.731346	-81.863014	Round 2	Year 2
120070003005095	0336	210336	BRKRFLU0	29.9305	-82.302531	Round 2	Year 2
121219703023033	0336	210336	LRVLFLO	30.246193	-83.13318	Round 2	Year 2
121219705002148	0336	210336	WLBRFLU0	30.08947	-82.808128	Round 2	Year 2
120479602001000	0336	210336	JNGSFLU0	30.541907	-83.086336	Round 2	Year 2
121079502013128	0336	210336	INTRFLU0	29.689663	-81.869894	Round 2	Year 2
120231109042021	0336	210336	FTWHFLU0	29.98112	-82.679431	Round 2	Year 2
121219703011100	0336	210336	LRVLFLO	30.100733	-83.068633	Round 2	Year 2
121219705002028	0336	210336	WLBRFLPO	30.218997	-82.844187	Round 2	Year 2

Please use this tab to report Geocoded Information.

Census block information (Federal Information Processing Standard (FIPS) code)	NECA assigned operating company code (OCN)	Study Area Code (SAC)	Common Language Location Identifier (CLLI) code	Latitude (to six decimal places)	Longitude (to six decimal places)	CAF Phase I - Round 1 or Round 2	Indicating whether you are reporting Year 2 or Year 3 (please report each year separately)
120010018062104	0336	210336	HGSPFLU0	29.729002	-82.592693	Round 2	Year 2
120679602001052	0336	210336	MAYOFLU0	30.082675	-83.138182	Round 2	Year 2
121079502013001	0336	210336	FLRHFLU0	29.711877	-81.854762	Round 2	Year 2
120010018062102	0336	210336	HGSPFLP0	29.749447	-82.59078	Round 2	Year 2
120479602003065	0336	210336	JNGSFLU0	30.57784	-83.211321	Round 2	Year 2
120010018062102	0336	210336	ALCHFLU0	29.746365	-82.5824	Round 2	Year 2
120479602003065	0336	210336	JNGSFLP0	30.569303	-83.197564	Round 2	Year 2
120890504001059	0336	210336	HLRDFLU1	30.767142	-81.923231	Round 2	Year 2
120479602003065	0336	210336	JNGSFLP0	30.56308	-83.208713	Round 2	Year 2
121079502023020	0336	210336	FLRHFLXA	29.738633	-81.879672	Round 2	Year 2
121079502023020	0336	210336	FLRHFLU0	29.747447	-81.850439	Round 2	Year 2
121079502013039	0336	210336	FLRHFLU0	29.700238	-81.848072	Round 2	Year 2
121079502023020	0336	210336	FLRHFLP0	29.778641	-81.88728	Round 2	Year 2
120679602001171	0336	210336	MAYOFLP0	30.035096	-83.065917	Round 2	Year 2
120890504002070	0336	210336	HLRDFLU0	30.682975	-81.987153	Round 2	Year 2
120890504002045	0336	210336	HLRDFLU0	30.727071	-81.985758	Round 2	Year 2
121079502011000	0336	210336	FLRHFLXA	29.729659	-81.879284	Round 2	Year 2
120010018014067	0336	210336	ALCHFLU0	29.840087	-82.461469	Round 2	Year 2
120231109042021	0336	210336	FTWHFLU0	29.977	-82.675514	Round 2	Year 2
120010018062104	0336	210336	ALCHFLU0	29.73925	-82.582268	Round 2	Year 2
121079502013113	0336	210336	INTRFLU2	29.685909	-81.861582	Round 2	Year 2
120231109042055	0336	210336	FTWHFLU1	29.980048	-82.737126	Round 2	Year 2
120010018062104	0336	210336	ALCHFLU0	29.727801	-82.588244	Round 2	Year 2
120479602002073	0336	210336	JNGSFLU0	30.572131	-83.072596	Round 2	Year 2
121079502011000	0336	210336	FLRHFLU0	29.731346	-81.863014	Round 2	Year 2
121219703023045	0336	210336	LRVLFLU0	30.231755	-83.098533	Round 2	Year 2
120010018014067	0336	210336	ALCHFLU0	29.840065	-82.471156	Round 2	Year 2
121079502013128	0336	210336	FLRHFLU0	29.689573	-81.86988	Round 2	Year 2
120010018014057	0336	210336	ALCHFLU1	29.880027	-82.474882	Round 2	Year 2
121219703011095	0336	210336	LRVLFLU0	30.130113	-83.079136	Round 2	Year 2
120679602001171	0336	210336	MAYOFLU0	30.039658	-83.091562	Round 2	Year 2
121219703024002	0336	210336	DWPKFLP0	30.218483	-83.194002	Round 2	Year 2
120010018062104	0336	210336	HGSPFLU0	29.727567	-82.59253	Round 2	Year 2
120679602002022	0336	210336	MAYOFLP0	30.105625	-83.246812	Round 2	Year 2
120010018014067	0336	210336	ALCHFLU0	29.84386	-82.460271	Round 2	Year 2
120890504001059	0336	210336	HLRDFLU1	30.770331	-81.925013	Round 2	Year 2
121079502011000	0336	210336	FLRHFLU0	29.731346	-81.863014	Round 2	Year 2
121219705002028	0336	210336	WLBFLU0	30.197149	-82.859097	Round 2	Year 2
121219706001002	0336	210336	BRFRFLU0	30.058978	-82.834601	Round 2	Year 2
120479602003111	0336	210336	JNGSFLU0	30.51617	-83.220491	Round 2	Year 2
120231109042009	0336	210336	FTWHFLU0	29.987577	-82.697162	Round 2	Year 2

Please use this tab to report Geocoded Information.

Census block information (Federal Information Processing Standard (FIPS) code)	NECA assigned operating company code (OCN)	Study Area Code (SAC)	Common Language Location Identifier (CLLI) code	Latitude (to six decimal places)	Longitude (to six decimal places)	CAF Phase I - Round 1 or Round 2	Indicating whether you are reporting Year 2 or Year 3 (please report each year separately)
121079502013082	0336	210336	INTRFLPO	29.685599	-81.850938	Round 2	Year 2
120010018062102	0336	210336	HGSPFLUO	29.742157	-82.592041	Round 2	Year 2
120231109042021	0336	210336	FTWHFLUO	29.98703	-82.668711	Round 2	Year 2
120479602002073	0336	210336	JNGSFLUO	30.574582	-83.073668	Round 2	Year 2
120231109042052	0336	210336	FTWHFLU1	29.966995	-82.718373	Round 2	Year 2
120010018062102	0336	210336	HGSPFLPO	29.749439	-82.590779	Round 2	Year 2
121219705003023	0336	210336	WLBFLPO	30.175191	-82.897482	Round 2	Year 2
120010018062104	0336	210336	HGSPFLUO	29.742028	-82.601383	Round 2	Year 2
120679601002116	0336	210336	MAYOFLPO	30.11288	-83.226847	Round 2	Year 2
120890504002045	0336	210336	HLRDFLUO	30.743341	-81.97925	Round 2	Year 2
121219705002002	0336	210336	LVOKFLBE	30.244541	-82.872111	Round 2	Year 2
121219703023038	0336	210336	LRVFLPO	30.24118	-83.147888	Round 2	Year 2
121219701001000	0336	210336	LVOKFLU1	30.379035	-82.925091	Round 2	Year 2
121219703024023	0336	210336	LRVFLUO	30.202183	-83.1925	Round 2	Year 2
120070003005104	0336	210336	BRKRFLUO	29.951	-82.307644	Round 2	Year 2
121219705001016	0336	210336	WLBFLXA	30.298791	-82.816936	Round 2	Year 2
121219705002047	0336	210336	WLBFLUO	30.183824	-82.872669	Round 2	Year 2
120679601002071	0336	210336	MAYOFLPO	30.151185	-83.253536	Round 2	Year 2
120070003005239	0336	210336	BRKRFLUO	29.950643	-82.303127	Round 2	Year 2
121079502013039	0336	210336	FLRHFLUO	29.700473	-81.848072	Round 2	Year 2
120479602002073	0336	210336	JNGSFLUO	30.574023	-83.077665	Round 2	Year 2
121219705004032	0336	210336	LRVFLUO	30.10107	-83.06298	Round 2	Year 2
120679602001088	0336	210336	MAYOFLPO	30.05411	-83.112914	Round 2	Year 2
120479602003084	0336	210336	JNGSFLUO	30.561513	-83.193046	Round 2	Year 2
121079502013200	0336	210336	INTRFLPO	29.67873	-81.852081	Round 2	Year 2
121219703024002	0336	210336	LRVFLUO	30.215176	-83.181509	Round 2	Year 2
120479602003065	0336	210336	JNGSFLUO	30.581149	-83.219476	Round 2	Year 2
121079502011000	0336	210336	FLRHFLUO	29.731346	-81.863014	Round 2	Year 2
121219703023032	0336	210336	LRVFLUO	30.246313	-83.096417	Round 2	Year 2
121219706001000	0336	210336	WLBFLUO	30.088093	-82.820916	Round 2	Year 2
121219703023032	0336	210336	LRVFLUO	30.246303	-83.09764	Round 2	Year 2
120679602001027	0336	210336	MAYOFLUO	30.053504	-83.075216	Round 2	Year 2
120679602001190	0336	210336	MAYOFLPO	30.018453	-83.07768	Round 2	Year 2
121219703024021	0336	210336	LRVFLUO	30.190767	-83.198219	Round 2	Year 2
120231109042009	0336	210336	FTWHFLUO	29.987607	-82.694984	Round 2	Year 2
121219703023033	0336	210336	LRVFLPO	30.24581	-83.147821	Round 2	Year 2
121219705003025	0336	210336	LVOKFLPO	30.14522	-82.914981	Round 2	Year 2
121079502023020	0336	210336	FLRHFLPO	29.762201	-81.887531	Round 2	Year 2
120679602001043	0336	210336	MAYOFLUO	30.05636	-83.106059	Round 2	Year 2
121079502013039	0336	210336	FLRHFLUO	29.70125	-81.847951	Round 2	Year 2
120479602003065	0336	210336	JNGSFLPO	30.572343	-83.214202	Round 2	Year 2

Please use this tab to report Geocoded Information.

Census block information (Federal Information Processing Standard (FIPS) code)	NECA assigned operating company code (OCN)	Study Area Code (SAC)	Common Language Location Identifier (CLLI) code	Latitude (to six decimal places)	Longitude (to six decimal places)	CAF Phase I - Round 1 or Round 2	Indicating whether you are reporting Year 2 or Year 3 (please report each year separately)
121079502023020	0336	210336	FLRHFLP0	29.757457	-81.879903	Round 2	Year 2
120679602003151	0336	210336	MAYOFLU0	29.929433	-83.274842	Round 2	Year 2
120070003005021	0336	210336	BRKRFLU0	29.956632	-82.286528	Round 2	Year 2
121219705001031	0336	210336	WLBRFLU1	30.287417	-82.799475	Round 2	Year 2
121219705002128	0336	210336	WLBRFLU0	30.088103	-82.82319	Round 2	Year 2
120679601002018	0336	210336	MAYOFLP0	30.137774	-83.236139	Round 2	Year 2
120010018011000	0336	210336	ALCHFLU0	29.838	-82.475481	Round 2	Year 2
121219703024023	0336	210336	LRVLFLU0	30.202213	-83.18699	Round 2	Year 2
120010018014057	0336	210336	ALCHFLU1	29.879941	-82.480812	Round 2	Year 2
120479602003102	0336	210336	JNGSFLU0	30.52125	-83.193544	Round 2	Year 2
121219706001002	0336	210336	BRFRFLU0	30.058979	-82.83457	Round 2	Year 2
121219705003045	0336	210336	WLBRFLP0	30.150625	-82.901647	Round 2	Year 2
120479602003060	0336	210336	JNGSFLP0	30.537303	-83.226709	Round 2	Year 2
121079502013044	0336	210336	FLRHFLU0	29.7039	-81.848271	Round 2	Year 2
121079502013113	0336	210336	FLRHFLU0	29.686203	-81.860903	Round 2	Year 2
120231109042050	0336	210336	FTWHFLU1	29.969557	-82.721443	Round 2	Year 2
121079502013001	0336	210336	FLRHFLU0	29.7117	-81.856166	Round 2	Year 2
120890504002070	0336	210336	HLRDFLU0	30.693764	-81.995074	Round 2	Year 2
120231109042050	0336	210336	FTWHFLU1	29.970497	-82.71856	Round 2	Year 2
121219703023054	0336	210336	LRVLFLU0	30.213586	-83.142305	Round 2	Year 2
121219705003025	0336	210336	LVOKFLP0	30.145226	-82.914675	Round 2	Year 2
120679602002022	0336	210336	MAYOFLP0	30.088604	-83.226455	Round 2	Year 2
121219706001002	0336	210336	BRFRFLU0	30.064678	-82.846837	Round 2	Year 2
120479602003065	0336	210336	JNGSFLU0	30.577596	-83.209166	Round 2	Year 2
120479602003116	0336	210336	JNGSFLU0	30.50438	-83.233171	Round 2	Year 2
121219703023038	0336	210336	LRVLFLU0	30.224303	-83.154472	Round 2	Year 2
121079502013114	0336	210336	FLRHFLU0	29.686088	-81.861898	Round 2	Year 2
121219705002126	0336	210336	WLBRFLU0	30.094068	-82.816253	Round 2	Year 2
120479602002065	0336	210336	JNGSFLP0	30.554184	-83.063887	Round 2	Year 2
120010018062104	0336	210336	HGSPFLU0	29.730769	-82.59237	Round 2	Year 2
120010018062092	0336	210336	ALCHFLU0	29.75124	-82.588061	Round 2	Year 2
120890504002045	0336	210336	HLRDFLU0	30.734233	-81.974825	Round 2	Year 2
121079502013009	0336	210336	FLRHFLU0	29.716166	-81.854429	Round 2	Year 2
120479602001000	0336	210336	JSPRFLP1	30.523917	-83.076472	Round 2	Year 2
120479602003065	0336	210336	JNGSFLU0	30.556237	-83.195312	Round 2	Year 2
120010018062092	0336	210336	ALCHFLU0	29.770303	-82.564093	Round 2	Year 2
121219705002123	0336	210336	WLBRFLU0	30.090827	-82.807057	Round 2	Year 2
120479601003012	0336	210336	JNGSFLXA	30.596129	-83.045248	Round 2	Year 2
120679602001013	0336	210336	MAYOFLP0	30.0794	-83.113265	Round 2	Year 2
121219701001000	0336	210336	LVOKFLU0	30.346292	-82.888668	Round 2	Year 2
121079502013128	0336	210336	FLRHFLU0	29.689081	-81.870543	Round 2	Year 2

Please use this tab to report Geocoded Information.

Census block information (Federal Information Processing Standard (FIPS) code)	NECA assigned operating company code (OCN)	Study Area Code (SAC)	Common Language Location Identifier (CLLI) code	Latitude (to six decimal places)	Longitude (to six decimal places)	CAF Phase I - Round 1 or Round 2	Indicating whether you are reporting Year 2 or Year 3 (please report each year separately)
121219703023056	0336	210336	LRVFLU0	30.217237	-83.142771	Round 2	Year 2
120479602003107	0336	210336	JNGSFLU0	30.54611	-83.207607	Round 2	Year 2
121219705002028	0336	210336	WLBRFLP0	30.189619	-82.86879	Round 2	Year 2
121079502023020	0336	210336	FLRHFLP0	29.77465	-81.885441	Round 2	Year 2
120010018062102	0336	210336	HGSPFLU0	29.74529	-82.593436	Round 2	Year 2
120679602003466	0336	210336	MAYOFLU0	29.92752	-83.295314	Round 2	Year 2
120479602003065	0336	210336	JNGSFLU0	30.553465	-83.194427	Round 2	Year 2
120890504001059	0336	210336	HLRDFLU1	30.757443	-81.92257	Round 2	Year 2
121219705001065	0336	210336	WLBRFLP0	30.270403	-82.829574	Round 2	Year 2
120890504002070	0336	210336	HLRDFLRA	30.711731	-82.013933	Round 2	Year 2
120010018062104	0336	210336	HGSPFLU0	29.74076	-82.604821	Round 2	Year 2
120890504002045	0336	210336	HLRDFLU0	30.726747	-81.984253	Round 2	Year 2
120679602001034	0336	210336	MAYOFLU0	30.053355	-83.075111	Round 2	Year 2
120479602001000	0336	210336	JNGSFLU0	30.552357	-83.089676	Round 2	Year 2
121079502023020	0336	210336	FLRHFLU1	29.78145	-81.864904	Round 2	Year 2
121079502013058	0336	210336	FLRHFLU0	29.702325	-81.864009	Round 2	Year 2
121219705002028	0336	210336	WLBRFLXA	30.211167	-82.831079	Round 2	Year 2
121079502023021	0336	210336	FLRHFLU0	29.738328	-81.853622	Round 2	Year 2
120070003005102	0336	210336	BRKRFLU0	29.930925	-82.309036	Round 2	Year 2
120010018062104	0336	210336	HGSPFLU0	29.73259	-82.605851	Round 2	Year 2
121079502023020	0336	210336	FLRHFLU0	29.73272	-81.865051	Round 2	Year 2
120070003005102	0336	210336	BRKRFLU0	29.930925	-82.309036	Round 2	Year 2
121219703023045	0336	210336	LRVFLP0	30.210825	-83.096368	Round 2	Year 2
120679602001042	0336	210336	MAYOFLU0	30.042632	-83.100575	Round 2	Year 2
120070003005098	0336	210336	BRKRFLU0	29.95607	-82.279101	Round 2	Year 2
121079502011000	0336	210336	FLRHFLU0	29.70947	-81.860701	Round 2	Year 2
120679602001043	0336	210336	MAYOFLU0	30.059102	-83.112782	Round 2	Year 2
121219703023022	0336	210336	LRVFLU0	30.246389	-83.124725	Round 2	Year 2
121219703024024	0336	210336	LRVFLU0	30.191386	-83.164579	Round 2	Year 2
121219703024020	0336	210336	DWPKFLU1	30.207067	-83.215017	Round 2	Year 2
120010018062104	0336	210336	ALCHFLU0	29.72788	-82.589351	Round 2	Year 2
120479602003061	0336	210336	JNGSFLU0	30.56874	-83.207921	Round 2	Year 2
121219703024020	0336	210336	LRVFLU0	30.202293	-83.208261	Round 2	Year 2
121079502013114	0336	210336	INTRFLU2	29.68688	-81.862061	Round 2	Year 2
121219705001016	0336	210336	WLBRFLU1	30.294105	-82.807325	Round 2	Year 2
120231109042065	0336	210336	FTWHFLU2	29.93233	-82.678031	Round 2	Year 2
121079502023020	0336	210336	FLRHFLU0	29.737524	-81.853938	Round 2	Year 2
120479602003065	0336	210336	JNGSFLP0	30.566228	-83.210138	Round 2	Year 2
121219703023058	0336	210336	LRVFLU0	30.201488	-83.139352	Round 2	Year 2
121219701001000	0336	210336	LVOKFLU0	30.348102	-82.876501	Round 2	Year 2
120231109042066	0336	210336	FTWHFLU1	29.939732	-82.699325	Round 2	Year 2

Please use this tab to report Geocoded Information.

Census block information (Federal Information Processing Standard (FIPS) code)	NECA assigned operating company code (OCN)	Study Area Code (SAC)	Common Language Location Identifier (CLLI) code	Latitude (to six decimal places)	Longitude (to six decimal places)	CAF Phase I - Round 1 or Round 2	Indicating whether you are reporting Year 2 or Year 3 (please report each year separately)
121219703023038	0336	210336	LRVFLU0	30.224493	-83.153686	Round 2	Year 2
120479602003065	0336	210336	JNGSFLU0	30.562089	-83.194292	Round 2	Year 2
121079502013059	0336	210336	FLRHFLU0	29.702042	-81.86462	Round 2	Year 2
121219703023022	0336	210336	LRVFLU0	30.24649	-83.127412	Round 2	Year 2
121079502011036	0336	210336	INTRFLU2	29.687963	-81.862898	Round 2	Year 2
121219705002148	0336	210336	WLBFLU0	30.086883	-82.80801	Round 2	Year 2
120479602003065	0336	210336	JNGSFLU0	30.553894	-83.193497	Round 2	Year 2
120070003005239	0336	210336	BRKRFLU0	29.950563	-82.303343	Round 2	Year 2
121219703011101	0336	210336	LRVFLU0	30.107643	-83.063219	Round 2	Year 2
121079502013009	0336	210336	FLRHFLU0	29.708499	-81.858786	Round 2	Year 2
120010018062102	0336	210336	HGSPFLU0	29.75186	-82.605871	Round 2	Year 2
120890504001053	0336	210336	HLRDFLU1	30.797054	-81.924087	Round 2	Year 2
121219703011094	0336	210336	LRVFLU0	30.116426	-83.063279	Round 2	Year 2
120479602002065	0336	210336	JNGSFLP0	30.558017	-83.067521	Round 2	Year 2
121219703024020	0336	210336	DWPKFLP0	30.203691	-83.214881	Round 2	Year 2
120479602001079	0336	210336	JNGSFLU0	30.46126	-83.206998	Round 2	Year 2
121219703024020	0336	210336	DWPKFLU1	30.211838	-83.214921	Round 2	Year 2
120890504001059	0336	210336	HLRDFLU1	30.770117	-81.924912	Round 2	Year 2
120479602003100	0336	210336	JNGSFLU0	30.567725	-83.096448	Round 2	Year 2
120479602002086	0336	210336	JSPRFLU1	30.544555	-83.054809	Round 2	Year 2
121219701001000	0336	210336	LVOKFLP0	30.355827	-82.884382	Round 2	Year 2
120679601002071	0336	210336	MAYOFLP0	30.150898	-83.245732	Round 2	Year 2
120479602003065	0336	210336	JNGSFLP0	30.564502	-83.215943	Round 2	Year 2
121219705002145	0336	210336	WLBFLU0	30.079283	-82.814567	Round 2	Year 2
120010018062104	0336	210336	HGSPFLU0	29.7332	-82.605809	Round 2	Year 2
121219703024027	0336	210336	LRVFLP0	30.184877	-83.164379	Round 2	Year 2
120070003005244	0336	210336	BRKRFLU0	29.93814	-82.294271	Round 2	Year 2
120479602003107	0336	210336	JNGSFLU0	30.54611	-83.207607	Round 2	Year 2
120479602002073	0336	210336	JNGSFLXA	30.5813	-83.082068	Round 2	Year 2
120010018062104	0336	210336	HGSPFLU0	29.73375	-82.606011	Round 2	Year 2
120010018062104	0336	210336	HGSPFLU0	29.73209	-82.604441	Round 2	Year 2
120231109042009	0336	210336	FTWHFLU0	29.99064	-82.696021	Round 2	Year 2
120479602003100	0336	210336	JNGSFLU0	30.559494	-83.094097	Round 2	Year 2
120010019071065	0336	210336	WALDFLU0	29.71858	-82.138561	Round 2	Year 2
121219701001000	0336	210336	LVOKFLU0	30.316932	-82.846484	Round 2	Year 2
120010019071057	0336	210336	MLRSFLU0	29.717341	-82.107747	Round 2	Year 2
121219703023058	0336	210336	LRVFLU0	30.199847	-83.139474	Round 2	Year 2
121079502013020	0336	210336	FLRHFLU0	29.705188	-81.867712	Round 2	Year 2
120679602001042	0336	210336	MAYOFLU0	30.042633	-83.100526	Round 2	Year 2
120679602001054	0336	210336	MAYOFLU0	30.087354	-83.149178	Round 2	Year 2
120010018062092	0336	210336	ALCHFLP0	29.750556	-82.583848	Round 2	Year 2

Please use this tab to report Geocoded Information.

Census block information (Federal Information Processing Standard (FIPS) code)	NECA assigned operating company code (OCN)	Study Area Code (SAC)	Common Language Location Identifier (CLLI) code	Latitude (to six decimal places)	Longitude (to six decimal places)	CAF Phase I - Round 1 or Round 2	Indicating whether you are reporting Year 2 or Year 3 (please report each year separately)
120890504002070	0336	210336	HLRDFLU0	30.692863	-81.994204	Round 2	Year 2
120070003005244	0336	210336	BRKRFLU0	29.93869	-82.293671	Round 2	Year 2
121079502013124	0336	210336	FLRHFLU0	29.68945	-81.872041	Round 2	Year 2
120070003005102	0336	210336	BRKRFLU0	29.930925	-82.309036	Round 2	Year 2
121219705002028	0336	210336	WLBFRFLU0	30.189703	-82.864191	Round 2	Year 2
120479602002073	0336	210336	JNGSFLU0	30.578413	-83.078924	Round 2	Year 2
121219705001009	0336	210336	WLBFRFLU1	30.297784	-82.801219	Round 2	Year 2
120679602001022	0336	210336	MAYOFLU0	30.071494	-83.081082	Round 2	Year 2
120010018062102	0336	210336	HGSPFLPO	29.749559	-82.590789	Round 2	Year 2
121219703024024	0336	210336	LRVFLU0	30.192303	-83.164593	Round 2	Year 2
121219703024024	0336	210336	LRVFLU0	30.202276	-83.170458	Round 2	Year 2
120890504002070	0336	210336	HLRDFLU0	30.703078	-81.991759	Round 2	Year 2
120010018062092	0336	210336	ALCHFLU0	29.749437	-82.582652	Round 2	Year 2
121219705002144	0336	210336	WLBFRFLPO	30.073857	-82.807122	Round 2	Year 2
120070003005102	0336	210336	BRKRFLU0	29.930925	-82.309036	Round 2	Year 2
120010018014067	0336	210336	ALCHFLU0	29.839794	-82.462042	Round 2	Year 2
120479602003077	0336	210336	JNGSFLPO	30.557295	-83.244072	Round 2	Year 2
120479602003083	0336	210336	JNGSFLU0	30.537587	-83.203275	Round 2	Year 2
120890504004083	0336	210336	HLRDFLU0	30.650073	-81.939901	Round 2	Year 2
120679601002018	0336	210336	MAYOFLPO	30.141206	-83.229085	Round 2	Year 2
120070003005097	0336	210336	BRKRFLU0	29.950693	-82.28875	Round 2	Year 2
120479602003111	0336	210336	JNGSFLU0	30.52894	-83.215583	Round 2	Year 2
120479602003114	0336	210336	JNGSFLU0	30.522723	-83.202968	Round 2	Year 2
121219701001000	0336	210336	LVOKFLU0	30.342631	-82.882085	Round 2	Year 2
120010018062104	0336	210336	HGSPFLU0	29.739	-82.603621	Round 2	Year 2
121219701001000	0336	210336	LVOKFLU0	30.334249	-82.862218	Round 2	Year 2
121219703024020	0336	210336	DWPKFLU1	30.216713	-83.204488	Round 2	Year 2
121219703023058	0336	210336	LRVFLU0	30.194491	-83.139388	Round 2	Year 2
121079502023020	0336	210336	FLRHFLPO	29.757457	-81.88	Round 2	Year 2
121219705003025	0336	210336	WLBFRFLPO	30.151467	-82.903931	Round 2	Year 2
120070003005102	0336	210336	BRKRFLU0	29.930925	-82.309036	Round 2	Year 2
120231109042021	0336	210336	FTWHFLXA	29.979244	-82.682136	Round 2	Year 2
120479602003086	0336	210336	JNGSFLU0	30.544843	-83.183385	Round 2	Year 2
121079502023020	0336	210336	FLRHFLXA	29.736109	-81.879652	Round 2	Year 2
121219705002145	0336	210336	WLBFRFLU0	30.076837	-82.807872	Round 2	Year 2
120479602003116	0336	210336	JNGSFLU0	30.49349	-83.233761	Round 2	Year 2
120679602001054	0336	210336	MAYOFLXA	30.064621	-83.163361	Round 2	Year 2
120231109042050	0336	210336	FTWHFLU1	29.961948	-82.721245	Round 2	Year 2
121219703023022	0336	210336	LVOKFLU0	30.260815	-83.12824	Round 2	Year 2
120231109042055	0336	210336	FTWHFLU1	29.974768	-82.739965	Round 2	Year 2
120479602003065	0336	210336	JNGSFLPO	30.562938	-83.21194	Round 2	Year 2

Please use this tab to report Geocoded Information.

Census block information (Federal Information Processing Standard (FIPS) code)	NECA assigned operating company code (OCN)	Study Area Code (SAC)	Common Language Location Identifier (CLLI) code	Latitude (to six decimal places)	Longitude (to six decimal places)	CAF Phase I - Round 1 or Round 2	Indicating whether you are reporting Year 2 or Year 3 (please report each year separately)
120010018062104	0336	210336	HGSPFLU0	29.7368	-82.605921	Round 2	Year 2
120479602001072	0336	210336	JNGSFLU0	30.480502	-83.207439	Round 2	Year 2
121219705001058	0336	210336	WLBFLPO	30.258476	-82.861392	Round 2	Year 2
121079502013123	0336	210336	INTRFLU0	29.69018	-81.872081	Round 2	Year 2
120890504002045	0336	210336	HLRDFLU0	30.75117	-81.983611	Round 2	Year 2
121219705003047	0336	210336	WLBFLPO	30.157049	-82.897856	Round 2	Year 2
120890504002070	0336	210336	HLRDFLU0	30.692554	-81.99367	Round 2	Year 2
120479602001072	0336	210336	JNGSFLU0	30.479709	-83.207491	Round 2	Year 2
120479602003083	0336	210336	JNGSFLU0	30.544591	-83.190914	Round 2	Year 2
120679602001022	0336	210336	MAYOFLU0	30.0563	-83.094865	Round 2	Year 2
121079502023020	0336	210336	FLRHFLU1	29.77854	-81.852601	Round 2	Year 2
121219703024036	0336	210336	LRVFLU0	30.18317	-83.197811	Round 2	Year 2
121079502013122	0336	210336	FLRHFLU0	29.69103	-81.868781	Round 2	Year 2
121079502023020	0336	210336	FLRHFLXA	29.738633	-81.879662	Round 2	Year 2
120890504002070	0336	210336	HLRDFLU0	30.690292	-81.989805	Round 2	Year 2
121219703024023	0336	210336	LRVFLU0	30.202299	-83.190114	Round 2	Year 2
121079502013090	0336	210336	INTRFLPO	29.685393	-81.84779	Round 2	Year 2
121219703023033	0336	210336	LRVFLU0	30.246223	-83.126406	Round 2	Year 2
121219703024020	0336	210336	DWPKFLPO	30.205749	-83.198097	Round 2	Year 2
121219705003025	0336	210336	LVOKFLPO	30.14605	-82.920461	Round 2	Year 2
120890504002070	0336	210336	HLRDFLU0	30.68536	-81.995651	Round 2	Year 2
121219705002028	0336	210336	WLBFLPO	30.219044	-82.844343	Round 2	Year 2
120479602003107	0336	210336	JNGSFLU0	30.551863	-83.218879	Round 2	Year 2
120010018014067	0336	210336	ALCHFLU0	29.840069	-82.462051	Round 2	Year 2
121079502011000	0336	210336	FLRHFLU0	29.731346	-81.863014	Round 2	Year 2
120479602003074	0336	210336	JNGSFLPO	30.581466	-83.233378	Round 2	Year 2
120231109042021	0336	210336	FTWHFLU0	29.984136	-82.676636	Round 2	Year 2
121079502011000	0336	210336	FLRHFLU0	29.708433	-81.858859	Round 2	Year 2
120010018014067	0336	210336	ALCHFLU0	29.840067	-82.464259	Round 2	Year 2
120231109042021	0336	210336	FTWHFLU0	29.977017	-82.674928	Round 2	Year 2
121219705001019	0336	210336	WLBFLU1	30.30327	-82.833672	Round 2	Year 2
120010018062102	0336	210336	ALCHFLU0	29.748513	-82.582445	Round 2	Year 2
121219703024020	0336	210336	DWPKFLU1	30.209571	-83.214931	Round 2	Year 2
120479602002086	0336	210336	JNGSFLPO	30.552835	-83.066911	Round 2	Year 2
121219703024002	0336	210336	LRVFLU0	30.202487	-83.187537	Round 2	Year 2
120231109042050	0336	210336	FTWHFLU1	29.963481	-82.721211	Round 2	Year 2
120010018014067	0336	210336	ALCHFLU0	29.840067	-82.4644	Round 2	Year 2
120010018014057	0336	210336	ALCHFLU2	29.880252	-82.458011	Round 2	Year 2
120479602003065	0336	210336	JNGSFLPO	30.5613	-83.228886	Round 2	Year 2
120070003005104	0336	210336	BRKRFLU0	29.950733	-82.294274	Round 2	Year 2
121219703024020	0336	210336	DWPKFLU1	30.209452	-83.215247	Round 2	Year 2

Please use this tab to report Geocoded Information.

Census block information (Federal Information Processing Standard (FIPS) code)	NECA assigned operating company code (OCN)	Study Area Code (SAC)	Common Language Location Identifier (CLLI) code	Latitude (to six decimal places)	Longitude (to six decimal places)	CAF Phase I - Round 1 or Round 2	Indicating whether you are reporting Year 2 or Year 3 (please report each year separately)
120479602002073	0336	210336	JNGSFLXA	30.587433	-83.089098	Round 2	Year 2
120479602003077	0336	210336	JNGSFLP0	30.590943	-83.256205	Round 2	Year 2
120231109042050	0336	210336	FTWHFLU1	29.968548	-82.716128	Round 2	Year 2
121079502011036	0336	210336	INTRFLU0	29.69142	-81.874051	Round 2	Year 2
120231109042021	0336	210336	FTWHFLU0	29.97977	-82.681151	Round 2	Year 2
121219705002145	0336	210336	WLBFLP0	30.076787	-82.811919	Round 2	Year 2
120479602003077	0336	210336	JNGSFLP0	30.595505	-83.257502	Round 2	Year 2
121079502013058	0336	210336	FLRHFLU0	29.702893	-81.86401	Round 2	Year 2
120479602003107	0336	210336	JNGSFLP0	30.55763	-83.224854	Round 2	Year 2
121079502023021	0336	210336	FLRHFLU0	29.7442	-81.848901	Round 2	Year 2
120679602001171	0336	210336	MAYOFLU0	30.041577	-83.091608	Round 2	Year 2
121219705001058	0336	210336	WLBFLP0	30.257233	-82.856344	Round 2	Year 2
121079502023020	0336	210336	FLRHFLU1	29.781637	-81.884278	Round 2	Year 2
120479602003065	0336	210336	JNGSFLP0	30.561084	-83.204829	Round 2	Year 2
120010019071065	0336	210336	WALDFLU0	29.718005	-82.13883	Round 2	Year 2
121079502013040	0336	210336	FLRHFLU0	29.704056	-81.846448	Round 2	Year 2
120479602003107	0336	210336	JNGSFLP0	30.54611	-83.207607	Round 2	Year 2
120479602003065	0336	210336	JNGSFLP0	30.564159	-83.193826	Round 2	Year 2
121219701001000	0336	210336	LVOKFLP0	30.355538	-82.885885	Round 2	Year 2
120479601003010	0336	210336	JNGSFLU0	30.596557	-83.018713	Round 2	Year 2
121219705002128	0336	210336	WLBFLU0	30.088235	-82.830757	Round 2	Year 2
120479602002065	0336	210336	JNGSFLU0	30.568247	-83.076603	Round 2	Year 2
121079502023020	0336	210336	FLRHFLXA	29.738633	-81.87968	Round 2	Year 2
120010018014067	0336	210336	ALCHFLU0	29.841221	-82.471082	Round 2	Year 2
121219703023058	0336	210336	LRVFLU0	30.20016	-83.139469	Round 2	Year 2
120479602002073	0336	210336	JNGSFLU0	30.570204	-83.077948	Round 2	Year 2
121219701001000	0336	210336	LVOKFLU0	30.333192	-82.863895	Round 2	Year 2
121079502023031	0336	210336	FLRHFLU0	29.74414	-81.847171	Round 2	Year 2
120010018062104	0336	210336	HGSPFLU0	29.74125	-82.595351	Round 2	Year 2
120010019072120	0336	210336	WALDFLU0	29.716729	-82.147311	Round 2	Year 2
120479602003116	0336	210336	JNGSFLU0	30.503054	-83.234118	Round 2	Year 2
121079502013140	0336	210336	INTRFLU2	29.68467	-81.869941	Round 2	Year 2
121079502013085	0336	210336	FLRHFLU0	29.68787	-81.848051	Round 2	Year 2
120679602001190	0336	210336	MAYOFLP0	30.015256	-83.082482	Round 2	Year 2
120070003005102	0336	210336	BRKRFLU0	29.930925	-82.309036	Round 2	Year 2
120479602003043	0336	210336	JNGSFLU0	30.581426	-83.210994	Round 2	Year 2
120479602002073	0336	210336	JNGSFLU0	30.576547	-83.073472	Round 2	Year 2
120479602003106	0336	210336	JNGSFLU0	30.532452	-83.212855	Round 2	Year 2
121079502013099	0336	210336	FLRHFLU0	29.691234	-81.858463	Round 2	Year 2
120479602003111	0336	210336	JNGSFLU0	30.517173	-83.219981	Round 2	Year 2
121219703024020	0336	210336	DWPKFLU1	30.216791	-83.208909	Round 2	Year 2

Please use this tab to report Geocoded Information.

Census block information (Federal Information Processing Standard (FIPS) code)	NECA assigned operating company code (OCN)	Study Area Code (SAC)	Common Language Location Identifier (CLLI) code	Latitude (to six decimal places)	Longitude (to six decimal places)	CAF Phase I - Round 1 or Round 2	Indicating whether you are reporting Year 2 or Year 3 (please report each year separately)
120070003005021	0336	210336	BRKRFLU0	29.957202	-82.286528	Round 2	Year 2
120479602003043	0336	210336	JNGSFLU0	30.600159	-83.218358	Round 2	Year 2
120479601003011	0336	210336	JNGSFLU0	30.59626	-83.020512	Round 2	Year 2
121219703024020	0336	210336	DWPKFLU1	30.207003	-83.214911	Round 2	Year 2
120010018062102	0336	210336	HGSPFLU0	29.742222	-82.597635	Round 2	Year 2
120679601002121	0336	210336	MAYOFLU1	30.092402	-83.19053	Round 2	Year 2
121079502013058	0336	210336	FLRHFLU0	29.70275	-81.867191	Round 2	Year 2
120231109042050	0336	210336	FTWHFLU1	29.95848	-82.721401	Round 2	Year 2
121219705001058	0336	210336	WLBRFLP0	30.248345	-82.873891	Round 2	Year 2
121219703023056	0336	210336	LRVLFLU0	30.221462	-83.147651	Round 2	Year 2
121219705001136	0336	210336	WLBRFLU1	30.303441	-82.829684	Round 2	Year 2
120479602002072	0336	210336	JNGSFLU0	30.560094	-83.06911	Round 2	Year 2
120679602001022	0336	210336	MAYOFLU0	30.068261	-83.094688	Round 2	Year 2
120010018062092	0336	210336	ALCHFLU0	29.770136	-82.564394	Round 2	Year 2
120479602003065	0336	210336	JNGSFLP0	30.557775	-83.204078	Round 2	Year 2
120479602003065	0336	210336	JNGSFLU0	30.577352	-83.202275	Round 2	Year 2
121079502013234	0336	210336	INTRFLP0	29.671393	-81.853486	Round 2	Year 2
121219703011094	0336	210336	LRVLFLU0	30.129962	-83.073801	Round 2	Year 2
120479602003061	0336	210336	JNGSFLU0	30.576718	-83.20242	Round 2	Year 2
121219703023033	0336	210336	LRVLFLU0	30.231322	-83.114481	Round 2	Year 2
120231109042021	0336	210336	FTWHFLU0	29.977292	-82.665185	Round 2	Year 2
120479602003065	0336	210336	JNGSFLP0	30.562025	-83.209171	Round 2	Year 2
121079502023020	0336	210336	FLRHFLP0	29.772928	-81.888309	Round 2	Year 2
121079502013044	0336	210336	FLRHFLU0	29.701186	-81.84839	Round 2	Year 2
120479601003010	0336	210336	JNGSFLU0	30.601018	-83.019894	Round 2	Year 2
120890504002070	0336	210336	HLRDFLU0	30.689918	-81.992661	Round 2	Year 2
121219705002028	0336	210336	WLBRFLU0	30.197217	-82.861166	Round 2	Year 2
120679602002022	0336	210336	MAYOFLP0	30.099151	-83.23895	Round 2	Year 2
121079502023020	0336	210336	FLRHFLP0	29.761912	-81.888028	Round 2	Year 2
121219703024036	0336	210336	LRVLFLP0	30.183159	-83.181229	Round 2	Year 2
120479602002073	0336	210336	JNGSFLP0	30.552285	-83.060168	Round 2	Year 2
120479602002073	0336	210336	JNGSFLP0	30.563567	-83.068397	Round 2	Year 2
120479602003106	0336	210336	JNGSFLU0	30.532291	-83.212854	Round 2	Year 2
120479602003061	0336	210336	JNGSFLU0	30.575981	-83.190849	Round 2	Year 2
121219705003025	0336	210336	WLBRFLP0	30.154337	-82.904433	Round 2	Year 2
121079502011000	0336	210336	FLRHFLU0	29.731346	-81.863014	Round 2	Year 2
121079502011000	0336	210336	FLRHFLU0	29.731346	-81.863014	Round 2	Year 2
120010018062092	0336	210336	ALCHFLU0	29.74972	-82.590131	Round 2	Year 2
120479602003111	0336	210336	JNGSFLU0	30.50418	-83.240571	Round 2	Year 2
121219703024027	0336	210336	LRVLFLP0	30.173467	-83.156552	Round 2	Year 2
120890504001053	0336	210336	HLRDFLU1	30.806886	-81.922055	Round 2	Year 2

Please use this tab to report Geocoded Information.

Census block information (Federal Information Processing Standard (FIPS) code)	NECA assigned operating company code (OCN)	Study Area Code (SAC)	Common Language Location Identifier (CLLI) code	Latitude (to six decimal places)	Longitude (to six decimal places)	CAF Phase I - Round 1 or Round 2	Indicating whether you are reporting Year 2 or Year 3 (please report each year separately)
120070003005104	0336	210336	BRKRFLU0	29.95076	-82.310366	Round 2	Year 2
121079502011000	0336	210336	FLRHFLU0	29.70843	-81.858861	Round 2	Year 2
120231109042052	0336	210336	FTWHFLU1	29.969793	-82.721392	Round 2	Year 2
120479602003061	0336	210336	JNGSFLU0	30.573688	-83.204539	Round 2	Year 2
120679601002018	0336	210336	MAYOFLPO	30.126557	-83.228071	Round 2	Year 2
120010018062092	0336	210336	ALCHFLU0	29.748505	-82.582129	Round 2	Year 2
120070003005095	0336	210336	BRKRFLU0	29.93518	-82.302771	Round 2	Year 2
120010018062102	0336	210336	HGSPFLU0	29.742277	-82.592044	Round 2	Year 2
120070003005021	0336	210336	BRKRFLU0	29.950977	-82.287337	Round 2	Year 2
120479602003065	0336	210336	JNGSFLU0	30.55458	-83.199479	Round 2	Year 2
121079502013114	0336	210336	FLRHFLU0	29.68727	-81.862411	Round 2	Year 2
120679602001034	0336	210336	MAYOFLU0	30.043179	-83.076024	Round 2	Year 2
120231109042021	0336	210336	FTWHFLU0	29.985443	-82.678986	Round 2	Year 2
120479602003083	0336	210336	JNGSFLU0	30.542345	-83.190977	Round 2	Year 2
121219703023056	0336	210336	LRVFLU0	30.231802	-83.137213	Round 2	Year 2
121079502013064	0336	210336	FLRHFLU0	29.69842	-81.852891	Round 2	Year 2
120010018062102	0336	210336	HGSPFLU0	29.74883	-82.604841	Round 2	Year 2
121219701001000	0336	210336	LVOKFLU0	30.341543	-82.877589	Round 2	Year 2
120479602003065	0336	210336	JNGSFLPO	30.577536	-83.236641	Round 2	Year 2
120479602002073	0336	210336	JNGSFLU0	30.574316	-83.078963	Round 2	Year 2
120479602003113	0336	210336	JNGSFLU0	30.510336	-83.219576	Round 2	Year 2
121079502013242	0336	210336	INTRFLU0	29.669878	-81.860422	Round 2	Year 2
120679602003055	0336	210336	MAYOFLU0	29.937205	-83.270297	Round 2	Year 2
121219705003047	0336	210336	WLBFRFLPO	30.158908	-82.898544	Round 2	Year 2
121219703023025	0336	210336	LVOKFLU0	30.261188	-83.087471	Round 2	Year 2
120479602003077	0336	210336	JNGSFLPO	30.57753	-83.237363	Round 2	Year 2
120479601003013	0336	210336	JNGSFLU0	30.573818	-83.022033	Round 2	Year 2
120010018062092	0336	210336	ALCHFLU0	29.747949	-82.582121	Round 2	Year 2
120010019071024	0336	210336	WALDFLU0	29.761966	-82.109901	Round 2	Year 2
120479602003065	0336	210336	JNGSFLU0	30.569884	-83.212762	Round 2	Year 2
121219701001000	0336	210336	LVOKFLPO	30.362762	-82.889459	Round 2	Year 2
120070003005122	0336	210336	BRKRFLXA	29.929843	-82.31027	Round 2	Year 2
120479602003077	0336	210336	JNGSFLPO	30.561191	-83.245509	Round 2	Year 2
120479602002065	0336	210336	JNGSFLXA	30.587686	-83.093857	Round 2	Year 2
121219701001000	0336	210336	LVOKFLPO	30.360155	-82.889349	Round 2	Year 2
121219705003025	0336	210336	WLBFRFLPO	30.157765	-82.906635	Round 2	Year 2
120890504001053	0336	210336	HLRDFLU1	30.786807	-81.937284	Round 2	Year 2
120679602001171	0336	210336	MAYOFLPO	30.019732	-83.078737	Round 2	Year 2
121079502013189	0336	210336	INTRFLU0	29.674226	-81.859832	Round 2	Year 2
120679602001231	0336	210336	MAYOFLXA	30.052527	-83.115008	Round 2	Year 2
120479602003111	0336	210336	JNGSFLU0	30.50641	-83.234521	Round 2	Year 2

Please use this tab to report Geocoded Information.

Census block information (Federal Information Processing Standard (FIPS) code)	NECA assigned operating company code (OCN)	Study Area Code (SAC)	Common Language Location Identifier (CLLI) code	Latitude (to six decimal places)	Longitude (to six decimal places)	CAF Phase I - Round 1 or Round 2	Indicating whether you are reporting Year 2 or Year 3 (please report each year separately)
120679602001191	0336	210336	MAYOFLPO	30.012333	-83.083502	Round 2	Year 2
121079502013242	0336	210336	INTRFLUO	29.670896	-81.859773	Round 2	Year 2
120479602003107	0336	210336	JNGSFLPO	30.593457	-83.248563	Round 2	Year 2
121079502013009	0336	210336	FLRHFLUO	29.71766	-81.857621	Round 2	Year 2
120479602003041	0336	210336	JNGSFLUO	30.581213	-83.182875	Round 2	Year 2
120070003005102	0336	210336	BRKRFLUO	29.930925	-82.309036	Round 2	Year 2
120679602003466	0336	210336	MAYOFLUO	29.923819	-83.291909	Round 2	Year 2
121079502013102	0336	210336	INTRFLPO	29.682172	-81.853572	Round 2	Year 2
120479602003107	0336	210336	JNGSFLUO	30.54611	-83.207607	Round 2	Year 2
120479602003065	0336	210336	JNGSFLPO	30.581185	-83.228744	Round 2	Year 2
120479602001070	0336	210336	JNGSFLUO	30.46518	-83.206871	Round 2	Year 2
121219703023025	0336	210336	LVOKFLUO	30.257315	-83.080879	Round 2	Year 2
120231109042021	0336	210336	FTWHFLUO	29.984333	-82.675634	Round 2	Year 2
120479602003116	0336	210336	JNGSFLUO	30.49605	-83.229581	Round 2	Year 2
120010018062092	0336	210336	ALCHFLPO	29.750945	-82.58386	Round 2	Year 2
121079502023020	0336	210336	FLRHFLU1	29.781477	-81.864902	Round 2	Year 2
120679601002133	0336	210336	MAYOFLPO	30.114943	-83.244351	Round 2	Year 2
120010018062092	0336	210336	ALCHFLUO	29.769825	-82.559972	Round 2	Year 2
121219705003025	0336	210336	LVOKFLPO	30.147067	-82.923929	Round 2	Year 2
120679602001171	0336	210336	MAYOFLPO	30.020675	-83.062869	Round 2	Year 2
120479602003074	0336	210336	JNGSFLPO	30.59298	-83.242481	Round 2	Year 2
121219706001000	0336	210336	WLBFLUO	30.076058	-82.819787	Round 2	Year 2
120231109042021	0336	210336	FTWHFLUO	29.984053	-82.675254	Round 2	Year 2
120010018062104	0336	210336	ALCHFLUO	29.741903	-82.590897	Round 2	Year 2
120010018062104	0336	210336	HGSPFLUO	29.727567	-82.604072	Round 2	Year 2
121219703023023	0336	210336	LVOKFLUO	30.259879	-83.100295	Round 2	Year 2
120479602003061	0336	210336	JNGSFLUO	30.579938	-83.19131	Round 2	Year 2
120679601002018	0336	210336	MAYOFLPO	30.142033	-83.241598	Round 2	Year 2
121219705004024	0336	210336	LRVFLUO	30.144969	-83.015769	Round 2	Year 2
120231109042065	0336	210336	FTWHFLU1	29.938004	-82.693367	Round 2	Year 2
120679602003151	0336	210336	MAYOFLUO	29.923604	-83.272107	Round 2	Year 2
120479601003013	0336	210336	JNGSFLUO	30.568206	-83.016214	Round 2	Year 2
120890504002000	0336	210336	HLRDFLUO	30.768333	-81.99793	Round 2	Year 2
120010018062092	0336	210336	ALCHFLUO	29.74891	-82.564731	Round 2	Year 2
121219705001031	0336	210336	WLBFLU1	30.282585	-82.795316	Round 2	Year 2
120890504002063	0336	210336	HLRDFLRA	30.712362	-82.004904	Round 2	Year 2
120479602002072	0336	210336	JNGSFLUO	30.563187	-83.071856	Round 2	Year 2
120231109042065	0336	210336	FTWHFLU1	29.94239	-82.695331	Round 2	Year 2
120679601002018	0336	210336	MAYOFLPO	30.140329	-83.228289	Round 2	Year 2
120479602002073	0336	210336	JNGSFLUO	30.574043	-83.080304	Round 2	Year 2
120679601002107	0336	210336	MAYOFLPO	30.114401	-83.227635	Round 2	Year 2

Please use this tab to report Geocoded Information.

Census block information (Federal Information Processing Standard (FIPS) code)	NECA assigned operating company code (OCN)	Study Area Code (SAC)	Common Language Location Identifier (CLLI) code	Latitude (to six decimal places)	Longitude (to six decimal places)	CAF Phase I - Round 1 or Round 2	Indicating whether you are reporting Year 2 or Year 3 (please report each year separately)
121219705004032	0336	210336	LRVFLU0	30.096108	-83.063122	Round 2	Year 2
120479602003111	0336	210336	JNGSFLU0	30.519407	-83.216843	Round 2	Year 2
121219705004024	0336	210336	LRVFLPO	30.151945	-83.031985	Round 2	Year 2
120479601003013	0336	210336	JNGSFLPO	30.59346	-83.063171	Round 2	Year 2
121219706001000	0336	210336	WLBFLU0	30.08174	-82.819958	Round 2	Year 2
120010018014067	0336	210336	ALCHFLU0	29.843044	-82.469991	Round 2	Year 2
121219703024025	0336	210336	LRVFLPO	30.191639	-83.155746	Round 2	Year 2
120890504002070	0336	210336	HLRDFLU0	30.68613	-81.98773	Round 2	Year 2
120231109042055	0336	210336	FTWHFLU1	29.98115	-82.748561	Round 2	Year 2
120679602002022	0336	210336	MAYOFLPO	30.086978	-83.235869	Round 2	Year 2
121079502013114	0336	210336	INTRFLU2	29.68641	-81.862421	Round 2	Year 2
120479602002086	0336	210336	JNGSFLPO	30.554028	-83.072668	Round 2	Year 2
121219706001000	0336	210336	WLBFLU0	30.087853	-82.836606	Round 2	Year 2
121079502023020	0336	210336	FLRHFLU0	29.74081	-81.854461	Round 2	Year 2
120890504002045	0336	210336	HLRDFLU0	30.726767	-81.985547	Round 2	Year 2
120890504001060	0336	210336	HLRDFLU1	30.783952	-81.92173	Round 2	Year 2
120231109042009	0336	210336	FTWHFLU0	29.987597	-82.69568	Round 2	Year 2
120890504002045	0336	210336	HLRDFLU0	30.732725	-81.974092	Round 2	Year 2
120479602003061	0336	210336	JNGSFLPO	30.566816	-83.200967	Round 2	Year 2
121219706001000	0336	210336	BRFRFLU0	30.073563	-82.819868	Round 2	Year 2
121219703023042	0336	210336	LRVFLU0	30.209603	-83.154814	Round 2	Year 2
121219706001002	0336	210336	BRFRFLU0	30.064295	-82.846682	Round 2	Year 2
120679602001043	0336	210336	MAYOFLPO	30.056868	-83.112752	Round 2	Year 2
121219703024020	0336	210336	DWPKFLPO	30.203902	-83.19792	Round 2	Year 2
120010018062104	0336	210336	HGSPFLU0	29.741913	-82.601422	Round 2	Year 2
120010019071056	0336	210336	WALDFLU0	29.727414	-82.123262	Round 2	Year 2
121219706001002	0336	210336	BRFRFLU0	30.076217	-82.84697	Round 2	Year 2
121219703023033	0336	210336	LRVFLU0	30.239556	-83.148079	Round 2	Year 2
121219703023023	0336	210336	LVOKFLU0	30.260753	-83.114505	Round 2	Year 2
120010019071057	0336	210336	MLRSFLU0	29.713712	-82.121158	Round 2	Year 2
120479602002073	0336	210336	JNGSFLXA	30.587955	-83.092576	Round 2	Year 2
120479602002073	0336	210336	JNGSFLU0	30.57495	-83.073661	Round 2	Year 2
121219705001058	0336	210336	WLBFLU0	30.258034	-82.855028	Round 2	Year 2
120479602003060	0336	210336	JNGSFLPO	30.564334	-83.190947	Round 2	Year 2
120479602001000	0336	210336	JNGSFLU0	30.551613	-83.089128	Round 2	Year 2
120070003005095	0336	210336	BRKRFLU0	29.937961	-82.292247	Round 2	Year 2
121219706001002	0336	210336	BRFRFLU0	30.072923	-82.846772	Round 2	Year 2
120010018062102	0336	210336	ALCHFLU0	29.745071	-82.58237	Round 2	Year 2
121079502023020	0336	210336	FLRHFLU0	29.74216	-81.854481	Round 2	Year 2
120231109042052	0336	210336	FTWHFLU1	29.970211	-82.71911	Round 2	Year 2
120231109042055	0336	210336	FTWHFLU1	29.979426	-82.749812	Round 2	Year 2

Please use this tab to report Geocoded Information.

Census block information (Federal Information Processing Standard (FIPS) code)	NECA assigned operating company code (OCN)	Study Area Code (SAC)	Common Language Location Identifier (CLLI) code	Latitude (to six decimal places)	Longitude (to six decimal places)	CAF Phase I - Round 1 or Round 2	Indicating whether you are reporting Year 2 or Year 3 (please report each year separately)
120479602002073	0336	210336	JSPRFLU1	30.544482	-83.054521	Round 2	Year 2
121219703011100	0336	210336	LRVLFLU0	30.100863	-83.067771	Round 2	Year 2
120231109042050	0336	210336	FTWHFLU1	29.95844	-82.721281	Round 2	Year 2
121219706001002	0336	210336	BRFRFLU0	30.065204	-82.846692	Round 2	Year 2
120479602001000	0336	210336	JNGSFLU0	30.551613	-83.089128	Round 2	Year 2
121219703023023	0336	210336	LRVLFLU0	30.246527	-83.115812	Round 2	Year 2
120010018062102	0336	210336	HGSPFLP0	29.749546	-82.590788	Round 2	Year 2
121219703024002	0336	210336	LRVLFLU0	30.202487	-83.18699	Round 2	Year 2
120070003005102	0336	210336	BRKRFLU0	29.930925	-82.309036	Round 2	Year 2
120070003005021	0336	210336	BRKRFLU0	29.95537	-82.286528	Round 2	Year 2
121079502023020	0336	210336	FLRHFLU0	29.73251	-81.863201	Round 2	Year 2
121079502011000	0336	210336	FLRHFLU0	29.716949	-81.858777	Round 2	Year 2
120479602002065	0336	210336	JNGSFLXA	30.57945	-83.090181	Round 2	Year 2
121079502013009	0336	210336	FLRHFLU0	29.708647	-81.858622	Round 2	Year 2
120010018014067	0336	210336	ALCHFLU0	29.843745	-82.459806	Round 2	Year 2
120231109042021	0336	210336	FTWHFLU0	29.984107	-82.673076	Round 2	Year 2
120890504002045	0336	210336	HLRDFLU0	30.728025	-81.985807	Round 2	Year 2
121079502011000	0336	210336	FLRHFLU0	29.71768	-81.858786	Round 2	Year 2
120231109042009	0336	210336	FTWHFLU0	29.99269	-82.694391	Round 2	Year 2
120479602002086	0336	210336	JSPRFLU1	30.542021	-83.052731	Round 2	Year 2
121219703023023	0336	210336	LRVLFLU0	30.246549	-83.101325	Round 2	Year 2
121079502013085	0336	210336	FLRHFLU0	29.687094	-81.847958	Round 2	Year 2
120679602001040	0336	210336	MAYOFLU0	30.038989	-83.07855	Round 2	Year 2
120679602001054	0336	210336	MAYOFLU1	30.088763	-83.163482	Round 2	Year 2
121219705004024	0336	210336	LVOKFLP0	30.144695	-83.0166	Round 2	Year 2
120890504001053	0336	210336	HLRDFLU1	30.807745	-81.923895	Round 2	Year 2
121079502013001	0336	210336	FLRHFLU0	29.70856	-81.855581	Round 2	Year 2
120231109042065	0336	210336	FTWHFLU1	29.94037	-82.693622	Round 2	Year 2
121219701001000	0336	210336	LVOKFLU0	30.330967	-82.835574	Round 2	Year 2
120890504002045	0336	210336	HLRDFLU0	30.726747	-81.982762	Round 2	Year 2
120679602001043	0336	210336	MAYOFLU0	30.055679	-83.096282	Round 2	Year 2
121219703024023	0336	210336	LRVLFLU0	30.202286	-83.194635	Round 2	Year 2
121219705001065	0336	210336	WLBFLP0	30.262034	-82.818878	Round 2	Year 2
121079502013014	0336	210336	FLRHFLU0	29.70634	-81.861021	Round 2	Year 2
121219701001000	0336	210336	LVOKFLU0	30.342757	-82.847098	Round 2	Year 2
120231109042065	0336	210336	FTWHFLXA	29.929453	-82.69426	Round 2	Year 2
120070003005102	0336	210336	BRKRFLU0	29.930925	-82.309036	Round 2	Year 2
120679602001013	0336	210336	MAYOFLP0	30.090587	-83.112081	Round 2	Year 2
120679602001013	0336	210336	MAYOFLP0	30.089993	-83.110179	Round 2	Year 2
121079502013157	0336	210336	INTRFLU2	29.6849	-81.861981	Round 2	Year 2
120479602003074	0336	210336	JNGSFLP0	30.588968	-83.234304	Round 2	Year 2

Please use this tab to report Geocoded Information.

Census block information (Federal Information Processing Standard (FIPS) code)	NECA assigned operating company code (OCN)	Study Area Code (SAC)	Common Language Location Identifier (CLLI) code	Latitude (to six decimal places)	Longitude (to six decimal places)	CAF Phase I - Round 1 or Round 2	Indicating whether you are reporting Year 2 or Year 3 (please report each year separately)
121219706001002	0336	210336	BRFRFLU0	30.073387	-82.851018	Round 2	Year 2
120231109042021	0336	210336	FTWHFLU0	29.978138	-82.677132	Round 2	Year 2
120479602001070	0336	210336	JNGSFLU0	30.485199	-83.19504	Round 2	Year 2
120479602002073	0336	210336	JNGSFLU0	30.57366	-83.077541	Round 2	Year 2
120890504001053	0336	210336	HLRDFLU1	30.80537	-81.926771	Round 2	Year 2
120070003005021	0336	210336	BRKRFLU0	29.955256	-82.288749	Round 2	Year 2
120679602001171	0336	210336	MAYOFLPO	30.025149	-83.086224	Round 2	Year 2
121219703024002	0336	210336	DWPKFLPO	30.229446	-83.181639	Round 2	Year 2
120890504001053	0336	210336	HLRDFLU1	30.800473	-81.92334	Round 2	Year 2
120010018062092	0336	210336	ALCHFLU0	29.761885	-82.559157	Round 2	Year 2
120679601002133	0336	210336	MAYOFLPO	30.118133	-83.236573	Round 2	Year 2
121219706001002	0336	210336	BRFRFLU0	30.071405	-82.84674	Round 2	Year 2
120070003005102	0336	210336	BRKRFLRA	29.930925	-82.309036	Round 2	Year 2
121219701001000	0336	210336	LVOKFLU0	30.346893	-82.853483	Round 2	Year 2
121079502023020	0336	210336	FLRHFLPO	29.773703	-81.887979	Round 2	Year 2
120479601003011	0336	210336	JNGSFLU0	30.576823	-83.022501	Round 2	Year 2
121219705002124	0336	210336	WLBFLU0	30.091189	-82.808138	Round 2	Year 2
120070003005102	0336	210336	BRKRFLU0	29.930925	-82.309036	Round 2	Year 2
120479602002073	0336	210336	JNGSFLXA	30.579211	-83.086053	Round 2	Year 2
120679602001171	0336	210336	MAYOFLPO	30.035412	-83.066323	Round 2	Year 2
121079502013115	0336	210336	FLRHFLU0	29.68613	-81.863091	Round 2	Year 2
120890504001059	0336	210336	HLRDFLU1	30.762276	-81.923262	Round 2	Year 2
120070003005097	0336	210336	BRKRFLU0	29.952179	-82.277017	Round 2	Year 2
120010018062104	0336	210336	HGSPFLU0	29.741913	-82.605425	Round 2	Year 2
120679602001052	0336	210336	MAYOFLU0	30.079821	-83.138291	Round 2	Year 2
120479602002086	0336	210336	JNGSFLPO	30.552485	-83.065276	Round 2	Year 2
120010018062104	0336	210336	ALCHFLU0	29.741923	-82.585238	Round 2	Year 2
120479602003043	0336	210336	JNGSFLU0	30.581417	-83.211393	Round 2	Year 2
120231109042055	0336	210336	FTWHFLU1	29.979257	-82.746498	Round 2	Year 2
121219706001000	0336	210336	BRFRFLU0	30.06887	-82.819707	Round 2	Year 2
120479602002073	0336	210336	JNGSFLPO	30.563423	-83.069509	Round 2	Year 2
120231109042027	0336	210336	FTWHFLU0	29.987582	-82.696767	Round 2	Year 2
120010018062102	0336	210336	HGSPFLU0	29.74545	-82.592591	Round 2	Year 2
121079502013114	0336	210336	FLRHFLU0	29.68657	-81.862051	Round 2	Year 2
121219703023054	0336	210336	LRVFLU0	30.216612	-83.14766	Round 2	Year 2
121219703024023	0336	210336	LRVFLU0	30.202205	-83.181451	Round 2	Year 2
121079502023030	0336	210336	FLRHFLU0	29.747231	-81.848256	Round 2	Year 2
121219705002144	0336	210336	WLBFLPO	30.073857	-82.807917	Round 2	Year 2
120479602003077	0336	210336	JNGSFLPO	30.585243	-83.241388	Round 2	Year 2
120679602001040	0336	210336	MAYOFLU0	30.039784	-83.088464	Round 2	Year 2
120679602003069	0336	210336	MAYOFLU0	29.929814	-83.297903	Round 2	Year 2

Please use this tab to report Geocoded Information.

Census block information (Federal Information Processing Standard (FIPS) code)	NECA assigned operating company code (OCN)	Study Area Code (SAC)	Common Language Location Identifier (CLLI) code	Latitude (to six decimal places)	Longitude (to six decimal places)	CAF Phase I - Round 1 or Round 2	Indicating whether you are reporting Year 2 or Year 3 (please report each year separately)
121219701001000	0336	210336	LVOKFLU0	30.326953	-82.849104	Round 2	Year 2
120479602003065	0336	210336	JNGSFLU0	30.555059	-83.194705	Round 2	Year 2
121219703023045	0336	210336	LRVLFLO	30.227784	-83.093214	Round 2	Year 2
120679601002121	0336	210336	MAYOFLU1	30.093138	-83.198708	Round 2	Year 2
121219703024002	0336	210336	DWPKFLPO	30.218666	-83.194452	Round 2	Year 2
120479602003107	0336	210336	JNGSFLU0	30.581406	-83.217275	Round 2	Year 2
121079502013095	0336	210336	INTRFLPO	29.685657	-81.85293	Round 2	Year 2
121219703023023	0336	210336	LVOKFLU0	30.260375	-83.100288	Round 2	Year 2
121079502023020	0336	210336	FLRHFLU1	29.78484	-81.880631	Round 2	Year 2
121219705001060	0336	210336	WLBFLU0	30.277303	-82.859149	Round 2	Year 2
121219705004032	0336	210336	LRVLFLO	30.10455	-83.062891	Round 2	Year 2
120890504002070	0336	210336	HLRDFLU0	30.688297	-81.989751	Round 2	Year 2
121219703024000	0336	210336	LRVLFLO	30.236357	-83.164853	Round 2	Year 2
120479602003065	0336	210336	JNGSFLPO	30.571104	-83.236111	Round 2	Year 2
121219701001000	0336	210336	LVOKFLU0	30.347234	-82.853291	Round 2	Year 2
120890504001059	0336	210336	HLRDFLU1	30.757875	-81.922488	Round 2	Year 2
121219701001000	0336	210336	LVOKFLPO	30.355821	-82.885055	Round 2	Year 2
121219703023045	0336	210336	LRVLFLO	30.216424	-83.114577	Round 2	Year 2
121219703024002	0336	210336	DWPKFLPO	30.218921	-83.198172	Round 2	Year 2
120479602001072	0336	210336	JNGSFLU0	30.478373	-83.207383	Round 2	Year 2
121219705004024	0336	210336	LRVLFLO	30.12661	-83.037501	Round 2	Year 2
120479602003019	0336	210336	JNGSFLU0	30.59962	-83.209531	Round 2	Year 2
120679601002104	0336	210336	MAYOFLPO	30.11707	-83.248932	Round 2	Year 2
120479602001077	0336	210336	JNGSFLU0	30.461995	-83.207714	Round 2	Year 2
121219703023056	0336	210336	LRVLFLO	30.229153	-83.147932	Round 2	Year 2
121219703023038	0336	210336	LRVLFLO	30.2462	-83.151936	Round 2	Year 2
121079502023020	0336	210336	FLRHFLU0	29.73514	-81.853021	Round 2	Year 2
120070003005095	0336	210336	BRKRFLU0	29.936642	-82.299414	Round 2	Year 2
121219706001002	0336	210336	BRFRFLU0	30.062095	-82.843547	Round 2	Year 2
121079502011000	0336	210336	FLRHFLU0	29.731346	-81.863014	Round 2	Year 2
121079502013111	0336	210336	FLRHFLU0	29.686513	-81.859601	Round 2	Year 2
120231109042021	0336	210336	FTWHFLU0	29.987849	-82.668017	Round 2	Year 2
121079502013009	0336	210336	FLRHFLU1	29.718972	-81.854534	Round 2	Year 2
121079502023020	0336	210336	FLRHFLU0	29.737421	-81.86069	Round 2	Year 2
120679602003151	0336	210336	MAYOFLU0	29.933868	-83.272832	Round 2	Year 2
121219701001000	0336	210336	LVOKFLU1	30.392615	-82.934431	Round 2	Year 2
121219706001002	0336	210336	BRFRFLU0	30.07481	-82.851268	Round 2	Year 2
121219703024023	0336	210336	LRVLFLO	30.187834	-83.183378	Round 2	Year 2
120070003005095	0336	210336	BRKRFLU0	29.92063	-82.302588	Round 2	Year 2
120479602003077	0336	210336	JNGSFLPO	30.597648	-83.251844	Round 2	Year 2
120479602003065	0336	210336	JNGSFLPO	30.561427	-83.20695	Round 2	Year 2

Please use this tab to report Geocoded Information.

Census block information (Federal Information Processing Standard (FIPS) code)	NECA assigned operating company code (OCN)	Study Area Code (SAC)	Common Language Location Identifier (CLLI) code	Latitude (to six decimal places)	Longitude (to six decimal places)	CAF Phase I - Round 1 or Round 2	Indicating whether you are reporting Year 2 or Year 3 (please report each year separately)
120479601003012	0336	210336	JNGSFLPO	30.596083	-83.037748	Round 2	Year 2
121219703011094	0336	210336	LRVFLUO	30.129987	-83.065906	Round 2	Year 2
120479602003019	0336	210336	JNGSFLUO	30.617736	-83.2017	Round 2	Year 2
120679602001190	0336	210336	MAYOFLPO	30.014267	-83.081681	Round 2	Year 2
121219703023022	0336	210336	LRVFLUO	30.252538	-83.122879	Round 2	Year 2
120070003005102	0336	210336	BRKRFLUO	29.930925	-82.309036	Round 2	Year 2
121219705001060	0336	210336	WLBFLUO	30.277288	-82.860057	Round 2	Year 2
120679602001027	0336	210336	MAYOFLUO	30.053568	-83.070945	Round 2	Year 2
121219701001000	0336	210336	LVOKFLUO	30.338197	-82.864522	Round 2	Year 2
121079502013040	0336	210336	FLRHFLUO	29.700178	-81.846388	Round 2	Year 2
120479602003111	0336	210336	JNGSFLUO	30.516918	-83.220049	Round 2	Year 2
120890504004083	0336	210336	HLRDFLUO	30.65242	-81.940451	Round 2	Year 2
120010018062104	0336	210336	HGSPFLUO	29.73599	-82.606081	Round 2	Year 2
120010018014057	0336	210336	ALCHFLU1	29.880052	-82.473149	Round 2	Year 2
121219703024027	0336	210336	LRVFLPO	30.18468	-83.164539	Round 2	Year 2
121219701001000	0336	210336	LVOKFLPO	30.359696	-82.889489	Round 2	Year 2
120070003005239	0336	210336	BRKRFLUO	29.94716	-82.295513	Round 2	Year 2
121219701001000	0336	210336	LVOKFLUO	30.341237	-82.876829	Round 2	Year 2
121079502023020	0336	210336	FLRHFLXA	29.738633	-81.879677	Round 2	Year 2
121219706001002	0336	210336	BRFRFLUO	30.074919	-82.851166	Round 2	Year 2
121219706001002	0336	210336	BRFRFLUO	30.064894	-82.843712	Round 2	Year 2
121219703023033	0336	210336	LRVFLUO	30.235224	-83.147957	Round 2	Year 2
120679602001054	0336	210336	MAYOFLXA	30.069175	-83.163109	Round 2	Year 2
120679602003466	0336	210336	MAYOFLUO	29.924939	-83.294491	Round 2	Year 2
120010018062104	0336	210336	HGSPFLUO	29.730274	-82.592685	Round 2	Year 2
121079502023020	0336	210336	FLRHFLUO	29.734609	-81.84909	Round 2	Year 2
121079502023020	0336	210336	FLRHFLPO	29.761973	-81.885834	Round 2	Year 2
120479602003060	0336	210336	JNGSFLPO	30.565375	-83.190371	Round 2	Year 2
121219703023043	0336	210336	LRVFLUO	30.207018	-83.164689	Round 2	Year 2
120890504001059	0336	210336	HLRDFLU1	30.759536	-81.922799	Round 2	Year 2
121219705002144	0336	210336	WLBFLPO	30.073917	-82.80074	Round 2	Year 2
121219705001018	0336	210336	WLBFLU1	30.303283	-82.826182	Round 2	Year 2
120890504002070	0336	210336	HLRDFLUO	30.689671	-81.991098	Round 2	Year 2
120679601002103	0336	210336	MAYOFLPO	30.118908	-83.236457	Round 2	Year 2
120679602004016	0336	210336	BRFRFLPO	29.989283	-83.052614	Round 2	Year 2
120479602003107	0336	210336	JNGSFLUO	30.54611	-83.207607	Round 2	Year 2
120010018062102	0336	210336	HGSPFLUO	29.743859	-82.592074	Round 2	Year 2
121219703024000	0336	210336	LRVFLUO	30.204892	-83.164671	Round 2	Year 2
121219705004025	0336	210336	LRVFLUO	30.130013	-83.055039	Round 2	Year 2
121219705002124	0336	210336	WLBFLUO	30.092002	-82.808147	Round 2	Year 2
121219703023038	0336	210336	LRVFLPO	30.24249	-83.164561	Round 2	Year 2

Please use this tab to report Geocoded Information.

Census block information (Federal Information Processing Standard (FIPS) code)	NECA assigned operating company code (OCN)	Study Area Code (SAC)	Common Language Location Identifier (CLLI) code	Latitude (to six decimal places)	Longitude (to six decimal places)	CAF Phase I - Round 1 or Round 2	Indicating whether you are reporting Year 2 or Year 3 (please report each year separately)
120679602001054	0336	210336	MAYOFLU0	30.087202	-83.14917	Round 2	Year 2
120479601003012	0336	210336	JNGSFLP0	30.596069	-83.038989	Round 2	Year 2
121219705001009	0336	210336	WLBRFLU1	30.296647	-82.798999	Round 2	Year 2
121219701001000	0336	210336	LVOKFLU1	30.37739	-82.919339	Round 2	Year 2
121219705002028	0336	210336	WLBRFLP0	30.221632	-82.838883	Round 2	Year 2
120479602003043	0336	210336	JNGSFLU0	30.589904	-83.21224	Round 2	Year 2
120479602003061	0336	210336	JNGSFLU0	30.57691	-83.201051	Round 2	Year 2
121219703023032	0336	210336	LRVFLU0	30.23946	-83.114161	Round 2	Year 2
121079502023020	0336	210336	FLRHFLU1	29.77897	-81.853793	Round 2	Year 2
120479602002073	0336	210336	JNGSFLU0	30.57494	-83.076161	Round 2	Year 2
120231109042027	0336	210336	FTWHFLU0	29.97951	-82.694191	Round 2	Year 2
120679602003466	0336	210336	MAYOFLU0	29.924063	-83.292478	Round 2	Year 2
120679602003466	0336	210336	MAYOFLU0	29.929443	-83.298402	Round 2	Year 2
121079502023020	0336	210336	FLRHFLU0	29.73229	-81.860911	Round 2	Year 2
120479601003013	0336	210336	JNGSFLP0	30.588219	-83.062683	Round 2	Year 2
121219703024021	0336	210336	LRVFLU0	30.194453	-83.198148	Round 2	Year 2
120679602001040	0336	210336	MAYOFLU0	30.04792	-83.082703	Round 2	Year 2
121219703024002	0336	210336	LRVFLU0	30.206536	-83.181459	Round 2	Year 2
120679602003466	0336	210336	MAYOFLU0	29.927891	-83.295415	Round 2	Year 2
120479602001000	0336	210336	JSPRFLP1	30.528559	-83.083293	Round 2	Year 2
121219703023045	0336	210336	LRVFLU0	30.231676	-83.1122	Round 2	Year 2
121219706001000	0336	210336	WLBRFLU0	30.075504	-82.819888	Round 2	Year 2
120010019071024	0336	210336	WALDFLU0	29.76305	-82.116711	Round 2	Year 2
121079502023020	0336	210336	FLRHFLU1	29.78275	-81.881601	Round 2	Year 2
120010018062102	0336	210336	HGSPFLU0	29.742187	-82.598087	Round 2	Year 2
121219701001000	0336	210336	LVOKFLU0	30.324256	-82.854789	Round 2	Year 2
120479602003111	0336	210336	JNGSFLU0	30.50677	-83.240411	Round 2	Year 2
121219703024002	0336	210336	DWPKFLP0	30.218757	-83.193528	Round 2	Year 2
120679602001013	0336	210336	MAYOFLP0	30.090504	-83.111892	Round 2	Year 2
120231109042029	0336	210336	FTWHFLU0	29.986926	-82.687978	Round 2	Year 2
120479602003077	0336	210336	JNGSFLP0	30.55267	-83.225031	Round 2	Year 2
120679602001027	0336	210336	MAYOFLU0	30.06773	-83.079292	Round 2	Year 2
121219703024021	0336	210336	LRVFLU0	30.20227	-83.200156	Round 2	Year 2
121219705002051	0336	210336	WLBRFLP0	30.162628	-82.891297	Round 2	Year 2
120479602003111	0336	210336	JNGSFLU0	30.50622	-83.240031	Round 2	Year 2
120070003005239	0336	210336	BRKRFLU0	29.95006	-82.304051	Round 2	Year 2
121219703024021	0336	210336	LRVFLU0	30.192834	-83.198241	Round 2	Year 2
121219705003025	0336	210336	WLBRFLP0	30.152618	-82.903908	Round 2	Year 2
121219705003049	0336	210336	WLBRFLP0	30.146105	-82.89289	Round 2	Year 2
120679602001013	0336	210336	MAYOFLU0	30.091485	-83.113931	Round 2	Year 2
121079502011000	0336	210336	FLRHFLXA	29.72912	-81.871137	Round 2	Year 2

Please use this tab to report Geocoded Information.

Census block information (Federal Information Processing Standard (FIPS) code)	NECA assigned operating company code (OCN)	Study Area Code (SAC)	Common Language Location Identifier (CLLI) code	Latitude (to six decimal places)	Longitude (to six decimal places)	CAF Phase I - Round 1 or Round 2	Indicating whether you are reporting Year 2 or Year 3 (please report each year separately)
121079502013020	0336	210336	FLRHFLU0	29.70412	-81.867201	Round 2	Year 2
121219705002128	0336	210336	WLBRFLU0	30.093461	-82.844801	Round 2	Year 2
121219703024023	0336	210336	LRVLFLO	30.187917	-83.187411	Round 2	Year 2
120679602001021	0336	210336	MAYOFLU0	30.09236	-83.123876	Round 2	Year 2
121219706001000	0336	210336	WLBRFLU0	30.087429	-82.845228	Round 2	Year 2
121219705002028	0336	210336	WLBRFLPO	30.220863	-82.841456	Round 2	Year 2
120010018062102	0336	210336	HGSPFLU0	29.7515	-82.60753	Round 2	Year 2
120890504001059	0336	210336	HLRDFLU1	30.766944	-81.923323	Round 2	Year 2
121219706001000	0336	210336	WLBRFLU0	30.088227	-82.831148	Round 2	Year 2
121219705001058	0336	210336	WLBRFLXA	30.233673	-82.819674	Round 2	Year 2
120890504001059	0336	210336	HLRDFLU1	30.764527	-81.923652	Round 2	Year 2
121219705002147	0336	210336	WLBRFLU0	30.090484	-82.813746	Round 2	Year 2
121219705002152	0336	210336	WLBRFLPO	30.075475	-82.816792	Round 2	Year 2
120479602003077	0336	210336	JNGSFLPO	30.57425	-83.252561	Round 2	Year 2
120890504001059	0336	210336	HLRDFLU1	30.753122	-81.921646	Round 2	Year 2
121079502023031	0336	210336	FLRHFLU0	29.73666	-81.846991	Round 2	Year 2
120890504002000	0336	210336	HLRDFLU0	30.773774	-81.983547	Round 2	Year 2
120679602001027	0336	210336	MAYOFLPO	30.073383	-83.076814	Round 2	Year 2
121219705001058	0336	210336	WLBRFLXA	30.23317	-82.823394	Round 2	Year 2
120231109042050	0336	210336	FTWHFLU1	29.95679	-82.715371	Round 2	Year 2
120231109042065	0336	210336	FTWHFLU1	29.94013	-82.693748	Round 2	Year 2
120479601003011	0336	210336	JNGSFLU0	30.591419	-83.022413	Round 2	Year 2
120679602003466	0336	210336	MAYOFLU0	29.925389	-83.299312	Round 2	Year 2
120479602002073	0336	210336	JNGSFLU0	30.573322	-83.080704	Round 2	Year 2
121219703023022	0336	210336	LVOKFLU0	30.260703	-83.129434	Round 2	Year 2
121219703011100	0336	210336	LRVLFLO	30.096108	-83.063122	Round 2	Year 2
120679602001050	0336	210336	MAYOFLPO	30.072741	-83.118178	Round 2	Year 2
121219703024002	0336	210336	DWPKFLPO	30.216842	-83.198001	Round 2	Year 2
121079502013132	0336	210336	FLRHFLU0	29.686404	-81.873846	Round 2	Year 2
121079502013140	0336	210336	INTRFLU2	29.684186	-81.870646	Round 2	Year 2
120679602001027	0336	210336	MAYOFLU0	30.073722	-83.078704	Round 2	Year 2
120679602001191	0336	210336	MAYOFLPO	30.025728	-83.088023	Round 2	Year 2
120479601003012	0336	210336	JNGSFLPO	30.590981	-83.045546	Round 2	Year 2
120679602003466	0336	210336	MAYOFLU0	29.925443	-83.295308	Round 2	Year 2
121219703024024	0336	210336	LRVLFLO	30.197005	-83.164626	Round 2	Year 2
121079502023020	0336	210336	FLRHFLPO	29.773977	-81.887658	Round 2	Year 2
120890504002070	0336	210336	HLRDFLU0	30.693212	-81.994555	Round 2	Year 2
121219703024021	0336	210336	LRVLFLO	30.19395	-83.198148	Round 2	Year 2
120231109042065	0336	210336	FTWHFLU1	29.93691	-82.685421	Round 2	Year 2
121219705002028	0336	210336	WLBRFLXA	30.21483	-82.830714	Round 2	Year 2
121219705001065	0336	210336	WLBRFLPO	30.262235	-82.818734	Round 2	Year 2

Please use this tab to report Geocoded Information.

Census block information (Federal Information Processing Standard (FIPS) code)	NECA assigned operating company code (OCN)	Study Area Code (SAC)	Common Language Location Identifier (CLLI) code	Latitude (to six decimal places)	Longitude (to six decimal places)	CAF Phase I - Round 1 or Round 2	Indicating whether you are reporting Year 2 or Year 3 (please report each year separately)
121219705002047	0336	210336	WLBRFLU0	30.182315	-82.87249	Round 2	Year 2
121219703023045	0336	210336	LRVLFLU0	30.23179	-83.095033	Round 2	Year 2
120479602003077	0336	210336	JNGSFLP0	30.550616	-83.224329	Round 2	Year 2
120679602001013	0336	210336	MAYOFLU0	30.082415	-83.104738	Round 2	Year 2
121219703023056	0336	210336	LRVLFLU0	30.225885	-83.147855	Round 2	Year 2
121079502013132	0336	210336	FLRHFLU0	29.685935	-81.87384	Round 2	Year 2
120479602003116	0336	210336	JNGSFLU0	30.49633	-83.230601	Round 2	Year 2
121219705002126	0336	210336	WLBRFLU0	30.090606	-82.816814	Round 2	Year 2
120479602003060	0336	210336	JNGSFLP0	30.537311	-83.225851	Round 2	Year 2
120479602003065	0336	210336	JNGSFLP0	30.571644	-83.236183	Round 2	Year 2
120010018062104	0336	210336	HGSPFLU0	29.731691	-82.592682	Round 2	Year 2
121219701001000	0336	210336	LVOKFLU0	30.339613	-82.844401	Round 2	Year 2
120679601002116	0336	210336	MAYOFLP0	30.114148	-83.227503	Round 2	Year 2
120479602002073	0336	210336	JNGSFLP0	30.564308	-83.064098	Round 2	Year 2
120479602003106	0336	210336	JNGSFLU0	30.532045	-83.212851	Round 2	Year 2
121079502023020	0336	210336	FLRHFLP0	29.757322	-81.879129	Round 2	Year 2
120070003005244	0336	210336	BRKRFLU0	29.944853	-82.295799	Round 2	Year 2
120679602001054	0336	210336	MAYOFLU1	30.081941	-83.163302	Round 2	Year 2
120010019071065	0336	210336	WALDFLU0	29.71859	-82.138251	Round 2	Year 2
121219705004032	0336	210336	LRVLFLU0	30.107485	-83.063016	Round 2	Year 2
121079502011000	0336	210336	FLRHFLU0	29.731471	-81.863611	Round 2	Year 2
120679602001026	0336	210336	MAYOFLU0	30.071493	-83.085809	Round 2	Year 2
120679602001052	0336	210336	MAYOFLU0	30.081363	-83.129916	Round 2	Year 2
120890504004083	0336	210336	HLRDFLU0	30.651841	-81.93578	Round 2	Year 2
121219706001000	0336	210336	WLBRFLU0	30.087774	-82.849762	Round 2	Year 2
121219705001009	0336	210336	WLBRFLU1	30.296976	-82.799018	Round 2	Year 2
121079502023021	0336	210336	FLRHFLU0	29.74333	-81.848111	Round 2	Year 2
120479601003012	0336	210336	JNGSFLU0	30.590515	-83.022739	Round 2	Year 2
121079502013111	0336	210336	INTRFLU2	29.686264	-81.859598	Round 2	Year 2
120479602002073	0336	210336	JNGSFLU0	30.57002	-83.075541	Round 2	Year 2
120231109042055	0336	210336	FTWHFLU1	29.978921	-82.751796	Round 2	Year 2
121079502013128	0336	210336	FLRHFLU0	29.689573	-81.86992	Round 2	Year 2
120070003005239	0336	210336	BRKRFLU0	29.9468	-82.296251	Round 2	Year 2
121219703024000	0336	210336	LRVLFLU0	30.21519	-83.164739	Round 2	Year 2
120010018062104	0336	210336	HGSPFLU0	29.727567	-82.603046	Round 2	Year 2
121219705001019	0336	210336	WLBRFLU1	30.308839	-82.828825	Round 2	Year 2
121219703024021	0336	210336	LRVLFLU0	30.193519	-83.198148	Round 2	Year 2
120010018062104	0336	210336	ALCHFLU0	29.74108	-82.582295	Round 2	Year 2
120070003005102	0336	210336	BRKRFLU0	29.935496	-82.303494	Round 2	Year 2
120479602003061	0336	210336	JNGSFLU0	30.573476	-83.201243	Round 2	Year 2
120679602001171	0336	210336	MAYOFLP0	30.019135	-83.078311	Round 2	Year 2

Please use this tab to report Geocoded Information.

Census block information (Federal Information Processing Standard (FIPS) code)	NECA assigned operating company code (OCN)	Study Area Code (SAC)	Common Language Location Identifier (CLLI) code	Latitude (to six decimal places)	Longitude (to six decimal places)	CAF Phase I - Round 1 or Round 2	Indicating whether you are reporting Year 2 or Year 3 (please report each year separately)
121219705002028	0336	210336	WLBFLP0	30.18966	-82.867489	Round 2	Year 2
120479602002073	0336	210336	JNGSFLU0	30.571247	-83.079011	Round 2	Year 2
121219705001058	0336	210336	WLBFLP0	30.259039	-82.865581	Round 2	Year 2
121079502013037	0336	210336	FLRHFLU0	29.705912	-81.846472	Round 2	Year 2
120479601003012	0336	210336	JNGSFLP0	30.590201	-83.044077	Round 2	Year 2
121219705001060	0336	210336	WLBFLU0	30.277306	-82.853416	Round 2	Year 2
120679602003151	0336	210336	MAYOFLU0	29.936587	-83.268687	Round 2	Year 2
121219701001000	0336	210336	LVOKFLP0	30.36007	-82.889287	Round 2	Year 2
121219705002128	0336	210336	WLBFLU0	30.088297	-82.826604	Round 2	Year 2
120890504001059	0336	210336	HLRDFLU1	30.77056	-81.925114	Round 2	Year 2
120679602001054	0336	210336	MAYOFLU0	30.088246	-83.149408	Round 2	Year 2
121079502023026	0336	210336	FLRHFLU0	29.73782	-81.852081	Round 2	Year 2
121219703023054	0336	210336	LRVFLU0	30.216921	-83.147734	Round 2	Year 2
120479602003065	0336	210336	JNGSFLP0	30.578093	-83.236775	Round 2	Year 2
120010018062092	0336	210336	ALCHFLU0	29.74207	-82.557349	Round 2	Year 2
121079502013102	0336	210336	INTRFLP0	29.6853	-81.853511	Round 2	Year 2
120890504001060	0336	210336	HLRDFLU1	30.784103	-81.919021	Round 2	Year 2
120010018062092	0336	210336	ALCHFLU0	29.767284	-82.564356	Round 2	Year 2
120231109042021	0336	210336	FTWHFLU0	29.98404	-82.676545	Round 2	Year 2
121219705004024	0336	210336	LRVFLU0	30.130262	-83.043457	Round 2	Year 2
121219703023053	0336	210336	LRVFLU0	30.217098	-83.118053	Round 2	Year 2
121219706001002	0336	210336	BRFRFLU0	30.064873	-82.846692	Round 2	Year 2
120479602003100	0336	210336	JNGSFLU0	30.557235	-83.089274	Round 2	Year 2
121219703023038	0336	210336	LRVFLP0	30.246153	-83.160241	Round 2	Year 2
120231109042050	0336	210336	FTWHFLU1	29.97153	-82.715581	Round 2	Year 2
120010018062104	0336	210336	ALCHFLU0	29.731474	-82.582107	Round 2	Year 2
120479602002086	0336	210336	JSPRFLU1	30.53995	-83.053781	Round 2	Year 2
121079502023020	0336	210336	FLRHFLU1	29.784662	-81.881299	Round 2	Year 2
120010018062092	0336	210336	ALCHFLU0	29.74494	-82.582051	Round 2	Year 2
120890504001053	0336	210336	HLRDFLU1	30.79681	-81.924581	Round 2	Year 2
121219706001000	0336	210336	WLBFLU0	30.08684	-82.820008	Round 2	Year 2
121079502013157	0336	210336	INTRFLU2	29.685041	-81.863567	Round 2	Year 2
120479602003065	0336	210336	JNGSFLU0	30.577304	-83.202269	Round 2	Year 2
120890504001059	0336	210336	HLRDFLU1	30.761596	-81.923145	Round 2	Year 2
120479602003083	0336	210336	JNGSFLU0	30.539165	-83.192682	Round 2	Year 2
121219705001058	0336	210336	WLBFLP0	30.248123	-82.869329	Round 2	Year 2
120679602001013	0336	210336	MAYOFLU0	30.080881	-83.092518	Round 2	Year 2
121219703023022	0336	210336	LVOKFLU0	30.249575	-83.135151	Round 2	Year 2
120010020004000	0336	210336	WALDFLU0	29.713521	-82.153144	Round 2	Year 2
120479602003065	0336	210336	JNGSFLU0	30.573459	-83.211881	Round 2	Year 2
121219701001000	0336	210336	LVOKFLU1	30.390437	-82.936622	Round 2	Year 2

Please use this tab to report Geocoded Information.

Census block information (Federal Information Processing Standard (FIPS) code)	NECA assigned operating company code (OCN)	Study Area Code (SAC)	Common Language Location Identifier (CLLI) code	Latitude (to six decimal places)	Longitude (to six decimal places)	CAF Phase I - Round 1 or Round 2	Indicating whether you are reporting Year 2 or Year 3 (please report each year separately)
120479602002065	0336	210336	JNGSFLP0	30.552734	-83.065123	Round 2	Year 2
121219703023045	0336	210336	LRVFLU0	30.220088	-83.114296	Round 2	Year 2
121079502013009	0336	210336	FLRHFLU0	29.708485	-81.858801	Round 2	Year 2
121219703024002	0336	210336	LRVFLU0	30.202437	-83.196662	Round 2	Year 2
121219703024022	0336	210336	LRVFLU0	30.197026	-83.19794	Round 2	Year 2
121219705002128	0336	210336	WLBFLU0	30.088296	-82.826718	Round 2	Year 2
121079502013099	0336	210336	FLRHFLU0	29.692181	-81.8582	Round 2	Year 2
120010019071055	0336	210336	WALDFLU0	29.72636	-82.130661	Round 2	Year 2
121219703023045	0336	210336	LRVFLU0	30.213065	-83.114449	Round 2	Year 2
121219703023025	0336	210336	LVOKFLU0	30.25754	-83.081009	Round 2	Year 2
121219703023045	0336	210336	LRVFLU0	30.231788	-83.095299	Round 2	Year 2
121219703023038	0336	210336	LRVFLU0	30.230747	-83.147964	Round 2	Year 2
121219705002150	0336	210336	WLBFLP0	30.0766	-82.812893	Round 2	Year 2
121079502011000	0336	210336	FLRHFLXA	29.73237	-81.878831	Round 2	Year 2
120479602003084	0336	210336	JNGSFLU0	30.558936	-83.193865	Round 2	Year 2
120890504001059	0336	210336	HLRDFLU1	30.752647	-81.921556	Round 2	Year 2
120479602003084	0336	210336	JNGSFLU0	30.554113	-83.191851	Round 2	Year 2
121219703024021	0336	210336	LRVFLU0	30.19207	-83.198237	Round 2	Year 2
121079502023020	0336	210336	FLRHFLP0	29.773977	-81.887579	Round 2	Year 2
121219701001000	0336	210336	LVOKFLU0	30.34678	-82.889114	Round 2	Year 2
121219703023056	0336	210336	LRVFLU0	30.231627	-83.141683	Round 2	Year 2
120679602002022	0336	210336	MAYOFLP0	30.095047	-83.234277	Round 2	Year 2
121219703024024	0336	210336	LRVFLU0	30.20204	-83.181069	Round 2	Year 2
120679602001045	0336	210336	MAYOFLU0	30.068209	-83.096378	Round 2	Year 2
121219703023038	0336	210336	LRVFLP0	30.238678	-83.164545	Round 2	Year 2
120010018062102	0336	210336	HGSPFLP0	29.74877	-82.590211	Round 2	Year 2
120679602001054	0336	210336	MAYOFLU1	30.084877	-83.163342	Round 2	Year 2
121079502013044	0336	210336	FLRHFLU0	29.700476	-81.848388	Round 2	Year 2
121219705003025	0336	210336	WLBFLP0	30.157904	-82.907668	Round 2	Year 2
120479602003087	0336	210336	JNGSFLU0	30.544605	-83.163762	Round 2	Year 2
120679602001171	0336	210336	MAYOFLP0	30.027999	-83.086821	Round 2	Year 2
121079502011000	0336	210336	FLRHFLU0	29.731346	-81.863014	Round 2	Year 2
121079502013059	0336	210336	FLRHFLU0	29.70196	-81.864881	Round 2	Year 2
121079502013102	0336	210336	INTRFLP0	29.682474	-81.852909	Round 2	Year 2
120479602002073	0336	210336	JNGSFLU0	30.573921	-83.08123	Round 2	Year 2
120679601002104	0336	210336	MAYOFLP0	30.115761	-83.248935	Round 2	Year 2
120679601002071	0336	210336	MAYOFLP0	30.150898	-83.245732	Round 2	Year 2
121219706001000	0336	210336	WLBFLU0	30.076875	-82.819908	Round 2	Year 2
121219703023033	0336	210336	LRVFLP0	30.245207	-83.147637	Round 2	Year 2
121219703023038	0336	210336	LRVFLP0	30.239154	-83.164549	Round 2	Year 2
120679602001040	0336	210336	MAYOFLU0	30.038955	-83.072458	Round 2	Year 2

Please use this tab to report Geocoded Information.

Census block information (Federal Information Processing Standard (FIPS) code)	NECA assigned operating company code (OCN)	Study Area Code (SAC)	Common Language Location Identifier (CLLI) code	Latitude (to six decimal places)	Longitude (to six decimal places)	CAF Phase I - Round 1 or Round 2	Indicating whether you are reporting Year 2 or Year 3 (please report each year separately)
121079502013232	0336	210336	INTRFLPO	29.674381	-81.853825	Round 2	Year 2
121219703024024	0336	210336	LRVFLUO	30.201687	-83.181178	Round 2	Year 2
121219703024020	0336	210336	DWPKFLU1	30.202866	-83.214864	Round 2	Year 2
120679602001054	0336	210336	MAYOFLXA	30.0641	-83.151158	Round 2	Year 2
121219705003025	0336	210336	WLBRFLPO	30.161935	-82.90696	Round 2	Year 2
120890504002070	0336	210336	HLRDFLUO	30.682898	-81.990997	Round 2	Year 2
121219703023058	0336	210336	LRVFLUO	30.202353	-83.142596	Round 2	Year 2
120010019071056	0336	210336	MLRSFLPO	29.717046	-82.132462	Round 2	Year 2
121219705004024	0336	210336	LRVFLUO	30.130247	-83.040791	Round 2	Year 2
120679602003055	0336	210336	MAYOFLUO	29.930904	-83.275823	Round 2	Year 2
120479602003109	0336	210336	JNGSFLUO	30.541349	-83.215715	Round 2	Year 2
121219705003025	0336	210336	WLBRFLPO	30.157904	-82.90765	Round 2	Year 2
121219703024024	0336	210336	LRVFLPO	30.19321	-83.164461	Round 2	Year 2
120010019071056	0336	210336	MLRSFLUO	29.735277	-82.105336	Round 2	Year 2
121219705002152	0336	210336	WLBRFLUO	30.078256	-82.816827	Round 2	Year 2
121219703023054	0336	210336	LRVFLUO	30.205633	-83.147668	Round 2	Year 2
120231109042050	0336	210336	FTWHFLU1	29.967962	-82.721538	Round 2	Year 2
120231109042050	0336	210336	FTWHFLU1	29.970304	-82.714908	Round 2	Year 2
121219705001058	0336	210336	WLBRFLXA	30.248352	-82.829135	Round 2	Year 2
120679601002107	0336	210336	MAYOFLPO	30.108232	-83.227807	Round 2	Year 2
121219705001009	0336	210336	WLBRFLU1	30.308885	-82.807044	Round 2	Year 2
121219701001000	0336	210336	LVOKFLPO	30.357185	-82.8915	Round 2	Year 2
121079502023026	0336	210336	FLRHFLUO	29.741509	-81.851681	Round 2	Year 2
120479602002072	0336	210336	JNGSFLUO	30.556094	-83.065419	Round 2	Year 2
120479602002072	0336	210336	JNGSFLUO	30.56138	-83.070101	Round 2	Year 2
120479602003065	0336	210336	JNGSFLPO	30.580489	-83.2366	Round 2	Year 2
121219703023023	0336	210336	LVOKFLUO	30.260813	-83.106514	Round 2	Year 2
121219703024021	0336	210336	LRVFLUO	30.192082	-83.198237	Round 2	Year 2
120010018062092	0336	210336	ALCHFLUO	29.75843	-82.561251	Round 2	Year 2
120010019071056	0336	210336	MLRSFLUO	29.735349	-82.105319	Round 2	Year 2
121219705002128	0336	210336	WLBRFLUO	30.090747	-82.819939	Round 2	Year 2
120890504002070	0336	210336	HLRDFLUO	30.699031	-81.991917	Round 2	Year 2
120070003005102	0336	210336	BRKRFLUO	29.930925	-82.309036	Round 2	Year 2
120010018062102	0336	210336	HGSPFLUO	29.742187	-82.59779	Round 2	Year 2
120679602001050	0336	210336	MAYOFLPO	30.072848	-83.118178	Round 2	Year 2
121219703024024	0336	210336	LRVFLUO	30.202282	-83.169773	Round 2	Year 2
121219705002028	0336	210336	WLBRFLPO	30.221042	-82.840447	Round 2	Year 2
120679602001054	0336	210336	MAYOFLUO	30.089975	-83.151823	Round 2	Year 2
121079502023026	0336	210336	FLRHFLUO	29.737798	-81.853622	Round 2	Year 2
121079502023020	0336	210336	FLRHFLU1	29.780857	-81.866876	Round 2	Year 2
121219705002126	0336	210336	WLBRFLUO	30.094202	-82.813381	Round 2	Year 2

Please use this tab to report Geocoded Information.

Census block information (Federal Information Processing Standard (FIPS) code)	NECA assigned operating company code (OCN)	Study Area Code (SAC)	Common Language Location Identifier (CLLI) code	Latitude (to six decimal places)	Longitude (to six decimal places)	CAF Phase I - Round 1 or Round 2	Indicating whether you are reporting Year 2 or Year 3 (please report each year separately)
121079502013084	0336	210336	FLRHFLU0	29.686236	-81.849631	Round 2	Year 2
120010019071024	0336	210336	WALDFLU0	29.764534	-82.116972	Round 2	Year 2
120070003005244	0336	210336	BRKRFLU0	29.946825	-82.295277	Round 2	Year 2
120890504002070	0336	210336	HLRDFLU0	30.697286	-81.991876	Round 2	Year 2
121219705002150	0336	210336	WLBRFLP0	30.073658	-82.815069	Round 2	Year 2
121219701001000	0336	210336	LVOKFLU1	30.379294	-82.919094	Round 2	Year 2
121079502013001	0336	210336	FLRHFLU0	29.711603	-81.855193	Round 2	Year 2
121219703023058	0336	210336	LRVLFU0	30.195101	-83.147573	Round 2	Year 2
121219703024002	0336	210336	DWPKFLP0	30.209439	-83.19794	Round 2	Year 2
121219705001031	0336	210336	WLBRFLU1	30.282531	-82.795285	Round 2	Year 2
120679602001034	0336	210336	MAYOFLU0	30.045487	-83.07917	Round 2	Year 2
120010019072120	0336	210336	WALDFLU0	29.722766	-82.144388	Round 2	Year 2
121219705002124	0336	210336	WLBRFLU0	30.090667	-82.80854	Round 2	Year 2
120231109042065	0336	210336	FTWHFLU1	29.938083	-82.693386	Round 2	Year 2
121219703023045	0336	210336	LRVLFU0	30.229876	-83.114156	Round 2	Year 2
121079502013235	0336	210336	INTRFLP0	29.671391	-81.853802	Round 2	Year 2
120679602001004	0336	210336	MAYOFLU0	30.089815	-83.128741	Round 2	Year 2
120479602003065	0336	210336	JNGSFLU0	30.572163	-83.214641	Round 2	Year 2
120479602003065	0336	210336	JNGSFLP0	30.563975	-83.207402	Round 2	Year 2
120890504002045	0336	210336	HLRDFLU0	30.74889	-81.982271	Round 2	Year 2
120070003005102	0336	210336	BRKRFLU0	29.930925	-82.309036	Round 2	Year 2
121219703023058	0336	210336	LRVLFU0	30.198937	-83.139488	Round 2	Year 2
121079502013232	0336	210336	INTRFLP0	29.677563	-81.853691	Round 2	Year 2
120479602002073	0336	210336	JNGSFLU0	30.574786	-83.075272	Round 2	Year 2
121079502011000	0336	210336	FLRHFLXA	29.73167	-81.872011	Round 2	Year 2
120479602001072	0336	210336	JNGSFLU0	30.48017	-83.213491	Round 2	Year 2
121219705001065	0336	210336	WLBRFLP0	30.270344	-82.833425	Round 2	Year 2
120679602001040	0336	210336	MAYOFLU0	30.047943	-83.095993	Round 2	Year 2
121219703024036	0336	210336	LRVLFU0	30.18318	-83.197811	Round 2	Year 2
120010018062104	0336	210336	ALCHFLU0	29.741923	-82.58613	Round 2	Year 2
121219706001000	0336	210336	BRFRFLU0	30.073563	-82.819868	Round 2	Year 2
121079502013114	0336	210336	FLRHFLU0	29.685946	-81.862602	Round 2	Year 2
120010018062104	0336	210336	HGSPFLU0	29.73899	-82.606011	Round 2	Year 2
120479602003107	0336	210336	JNGSFLP0	30.551087	-83.220032	Round 2	Year 2
121079502011036	0336	210336	FLRHFLU0	29.693687	-81.858125	Round 2	Year 2
120010018014067	0336	210336	ALCHFLU0	29.84042	-82.475691	Round 2	Year 2
120010019071024	0336	210336	WALDFLU0	29.764101	-82.116932	Round 2	Year 2
120479602001000	0336	210336	JNGSFLU0	30.553854	-83.089726	Round 2	Year 2
121219703023045	0336	210336	LRVLFPL0	30.218905	-83.094122	Round 2	Year 2
120479602003019	0336	210336	JNGSFLU0	30.60791	-83.197294	Round 2	Year 2
121079502023020	0336	210336	FLRHFLU0	29.735538	-81.851111	Round 2	Year 2

Please use this tab to report Geocoded Information.

Census block information (Federal Information Processing Standard (FIPS) code)	NECA assigned operating company code (OCN)	Study Area Code (SAC)	Common Language Location Identifier (CLLI) code	Latitude (to six decimal places)	Longitude (to six decimal places)	CAF Phase I - Round 1 or Round 2	Indicating whether you are reporting Year 2 or Year 3 (please report each year separately)
120890504001059	0336	210336	HLRDFLU1	30.762959	-81.923374	Round 2	Year 2
120231109042029	0336	210336	FTWHFLU0	29.98427	-82.691941	Round 2	Year 2
120479602003043	0336	210336	JNGSFLU0	30.583608	-83.220198	Round 2	Year 2
120679602001034	0336	210336	MAYOFLU0	30.044348	-83.077552	Round 2	Year 2
121219703024000	0336	210336	LRVLFLO	30.2461	-83.171326	Round 2	Year 2
121219705002128	0336	210336	WLBFLU0	30.088177	-82.833883	Round 2	Year 2
121219703023054	0336	210336	LRVLFLO	30.209681	-83.147561	Round 2	Year 2
120010018062102	0336	210336	HGSPFLU0	29.745993	-82.598178	Round 2	Year 2
121219705001060	0336	210336	WLBFLU0	30.272052	-82.843757	Round 2	Year 2
120479602003116	0336	210336	JNGSFLU0	30.505565	-83.222211	Round 2	Year 2
120231109042054	0336	210336	FTWHFLU1	29.975908	-82.733528	Round 2	Year 2
120231109042021	0336	210336	FTWHFLU0	29.987743	-82.675024	Round 2	Year 2
120479602001070	0336	210336	JNGSFLU0	30.476554	-83.207208	Round 2	Year 2
120479602003107	0336	210336	JNGSFLU0	30.54611	-83.207607	Round 2	Year 2
120890504001043	0336	210336	HLRDFLU1	30.796996	-81.922958	Round 2	Year 2
120070003005102	0336	210336	BRKRFLU0	29.930925	-82.309036	Round 2	Year 2
120679602001045	0336	210336	MAYOFLPO	30.070496	-83.112998	Round 2	Year 2
121219703024027	0336	210336	LRVLFLO	30.18191	-83.16436	Round 2	Year 2
120070003005021	0336	210336	BRKRFLU0	29.955253	-82.288411	Round 2	Year 2
120010018011000	0336	210336	ALCHFLU0	29.839803	-82.461804	Round 2	Year 2
120479602003042	0336	210336	JNGSFLU0	30.581004	-83.194766	Round 2	Year 2
120479602002086	0336	210336	JSPRFLU1	30.526958	-83.059202	Round 2	Year 2
120479602001070	0336	210336	JNGSFLU0	30.464711	-83.206288	Round 2	Year 2
120479602002086	0336	210336	JNGSFLPO	30.553214	-83.068753	Round 2	Year 2
121219705002028	0336	210336	WLBFLPO	30.18966	-82.86747	Round 2	Year 2
120070003005095	0336	210336	BRKRFLU0	29.929638	-82.303015	Round 2	Year 2
120479602003061	0336	210336	JNGSFLU0	30.577348	-83.202274	Round 2	Year 2
120479602003086	0336	210336	JNGSFLU0	30.535905	-83.193524	Round 2	Year 2
120231109042055	0336	210336	FTWHFLU1	29.98044	-82.744351	Round 2	Year 2
120479602003077	0336	210336	JNGSFLPO	30.552444	-83.224439	Round 2	Year 2
120479602001070	0336	210336	JNGSFLU0	30.482182	-83.195051	Round 2	Year 2
121219701001000	0336	210336	LVOKFLPO	30.355743	-82.883909	Round 2	Year 2
121219705001058	0336	210336	WLBFLXA	30.231999	-82.823704	Round 2	Year 2
121219701001000	0336	210336	LVOKFLU0	30.335073	-82.861429	Round 2	Year 2
120479602003084	0336	210336	JNGSFLU0	30.555352	-83.191949	Round 2	Year 2
121219703023023	0336	210336	LVOKFLU0	30.260893	-83.107833	Round 2	Year 2
120479601003013	0336	210336	JNGSFLPO	30.593311	-83.061371	Round 2	Year 2
120679601002107	0336	210336	MAYOFLPO	30.11331	-83.22723	Round 2	Year 2
120679601002121	0336	210336	MAYOFLU1	30.092316	-83.190529	Round 2	Year 2
121219703024021	0336	210336	DWPKFLPO	30.198982	-83.214761	Round 2	Year 2
121079502013048	0336	210336	FLRHFLU0	29.70223	-81.852521	Round 2	Year 2

Please use this tab to report Geocoded Information.

Census block information (Federal Information Processing Standard (FIPS) code)	NECA assigned operating company code (OCN)	Study Area Code (SAC)	Common Language Location Identifier (CLLI) code	Latitude (to six decimal places)	Longitude (to six decimal places)	CAF Phase I - Round 1 or Round 2	Indicating whether you are reporting Year 2 or Year 3 (please report each year separately)
121219703023038	0336	210336	LRVFLU0	30.224569	-83.149807	Round 2	Year 2
121219705002145	0336	210336	WLBRFLU0	30.077556	-82.806578	Round 2	Year 2
120479601003012	0336	210336	JNGSFLP0	30.596074	-83.038561	Round 2	Year 2
121219705001031	0336	210336	WLBRFLU1	30.285289	-82.797068	Round 2	Year 2
120010018062092	0336	210336	ALCHFLU0	29.768713	-82.564209	Round 2	Year 2
121219703024002	0336	210336	DWPKFLP0	30.231283	-83.189022	Round 2	Year 2
120479602003077	0336	210336	JNGSFLP0	30.553779	-83.22439	Round 2	Year 2
120479602003065	0336	210336	JNGSFLU0	30.581143	-83.211387	Round 2	Year 2
120479602002073	0336	210336	JNGSFLU0	30.574323	-83.079352	Round 2	Year 2
121079502023034	0336	210336	FLRHFLU0	29.740159	-81.851649	Round 2	Year 2
121219703024002	0336	210336	DWPKFLP0	30.222378	-83.191519	Round 2	Year 2
121219705002148	0336	210336	WLBRFLU0	30.087029	-82.808108	Round 2	Year 2
121219705003025	0336	210336	LVOKFLP0	30.147067	-82.92299	Round 2	Year 2
121219705001062	0336	210336	WLBRFLU0	30.27829	-82.84833	Round 2	Year 2
121079502013058	0336	210336	FLRHFLU0	29.70275	-81.865311	Round 2	Year 2
120479602003113	0336	210336	JNGSFLU0	30.509451	-83.219681	Round 2	Year 2
121219705003049	0336	210336	WLBRFLP0	30.156558	-82.897526	Round 2	Year 2
120890504002045	0336	210336	HLRDFLU0	30.726725	-81.980653	Round 2	Year 2
121079502013090	0336	210336	INTRFLP0	29.685518	-81.849042	Round 2	Year 2
120231109042006	0336	210336	FTWHFLU0	29.996396	-82.696289	Round 2	Year 2
120479602003065	0336	210336	JNGSFLP0	30.562869	-83.208504	Round 2	Year 2
121219703024002	0336	210336	DWPKFLP0	30.20925	-83.198103	Round 2	Year 2
121219703024021	0336	210336	LRVFLU0	30.191376	-83.198229	Round 2	Year 2
120679602003151	0336	210336	MAYOFLU0	29.913699	-83.264992	Round 2	Year 2
120010018014067	0336	210336	ALCHFLU0	29.84309	-82.469895	Round 2	Year 2
120479602003085	0336	210336	JNGSFLU0	30.557282	-83.182083	Round 2	Year 2
121079502013113	0336	210336	INTRFLU2	29.685919	-81.860899	Round 2	Year 2
121219703023058	0336	210336	LRVFLU0	30.202373	-83.140051	Round 2	Year 2
120010018062102	0336	210336	HGSPFLU0	29.743137	-82.592061	Round 2	Year 2
120479602003107	0336	210336	JNGSFLU0	30.54611	-83.207607	Round 2	Year 2
120679602001045	0336	210336	MAYOFLU0	30.065234	-83.09635	Round 2	Year 2
120479602003065	0336	210336	JNGSFLP0	30.561786	-83.204355	Round 2	Year 2
120679602001052	0336	210336	MAYOFLU0	30.081491	-83.129918	Round 2	Year 2
120679601002107	0336	210336	MAYOFLP0	30.109469	-83.228112	Round 2	Year 2
121219705001018	0336	210336	WLBRFLU1	30.302882	-82.833672	Round 2	Year 2
120479602001072	0336	210336	JNGSFLU0	30.47752	-83.211751	Round 2	Year 2
120679602003151	0336	210336	MAYOFLU0	29.923604	-83.272107	Round 2	Year 2
121219703023038	0336	210336	LRVFLU0	30.23336	-83.148109	Round 2	Year 2
121219703023025	0336	210336	LVOKFLU0	30.26098	-83.094534	Round 2	Year 2
121219703024024	0336	210336	LRVFLU0	30.1946	-83.164609	Round 2	Year 2
120679602001171	0336	210336	MAYOFLP0	30.019314	-83.078317	Round 2	Year 2

Please use this tab to report Geocoded Information.

Census block information (Federal Information Processing Standard (FIPS) code)	NECA assigned operating company code (OCN)	Study Area Code (SAC)	Common Language Location Identifier (CLLI) code	Latitude (to six decimal places)	Longitude (to six decimal places)	CAF Phase I - Round 1 or Round 2	Indicating whether you are reporting Year 2 or Year 3 (please report each year separately)
121219705002144	0336	210336	WLBFLP0	30.073857	-82.80522	Round 2	Year 2
120679601002065	0336	210336	MAYOFLP0	30.137005	-83.239715	Round 2	Year 2
120679602001013	0336	210336	MAYOFLP0	30.090052	-83.110929	Round 2	Year 2
121219701001000	0336	210336	LVOKFLU0	30.336288	-82.853487	Round 2	Year 2
121219705003025	0336	210336	WLBFLP0	30.159065	-82.903841	Round 2	Year 2
120010018062102	0336	210336	HGSPFLU0	29.742766	-82.59313	Round 2	Year 2
121219703024025	0336	210336	LRVFLP0	30.191729	-83.156979	Round 2	Year 2
121219703023056	0336	210336	LRVFLU0	30.221458	-83.147969	Round 2	Year 2
120010018062102	0336	210336	HGSPFLU0	29.74546	-82.591311	Round 2	Year 2
120479602003061	0336	210336	JNGSFLU0	30.573684	-83.207066	Round 2	Year 2
121219703024021	0336	210336	DWPKFLP0	30.202091	-83.212647	Round 2	Year 2
120479602003065	0336	210336	JNGSFLU0	30.572902	-83.209514	Round 2	Year 2
120679601002121	0336	210336	MAYOFLU1	30.085927	-83.191637	Round 2	Year 2
121219703024027	0336	210336	LRVFLP0	30.18468	-83.164221	Round 2	Year 2
120231109042065	0336	210336	FTWHFLU1	29.94309	-82.699191	Round 2	Year 2
121219706001002	0336	210336	BRFRFLU0	30.065834	-82.843724	Round 2	Year 2
121079502023020	0336	210336	FLRHFLP0	29.773839	-81.888302	Round 2	Year 2
121079502013229	0336	210336	INTRFLU0	29.67092	-81.855911	Round 2	Year 2
120479601003011	0336	210336	JNGSFLU0	30.596554	-83.019538	Round 2	Year 2
121079502013128	0336	210336	FLRHFLU0	29.68704	-81.870001	Round 2	Year 2
120479602003043	0336	210336	JNGSFLU0	30.581414	-83.218093	Round 2	Year 2
120890504002070	0336	210336	HLRDFLRA	30.705197	-82.014108	Round 2	Year 2
120890504002070	0336	210336	HLRDFLU0	30.684573	-81.98612	Round 2	Year 2
121079502013211	0336	210336	INTRFLP0	29.679009	-81.848898	Round 2	Year 2
120479602003065	0336	210336	JNGSFLU0	30.553837	-83.202447	Round 2	Year 2
120010018062092	0336	210336	ALCHFLU0	29.75124	-82.588721	Round 2	Year 2
120890504001060	0336	210336	HLRDFLU1	30.783259	-81.924773	Round 2	Year 2
121219705001021	0336	210336	WLBFLU1	30.290703	-82.803832	Round 2	Year 2
120679602003055	0336	210336	MAYOFLU0	29.930708	-83.275845	Round 2	Year 2
121219703023023	0336	210336	LVOKFLU0	30.257534	-83.100311	Round 2	Year 2
120679601002121	0336	210336	MAYOFLU1	30.091266	-83.198558	Round 2	Year 2
121219705002051	0336	210336	WLBFLP0	30.159112	-82.889809	Round 2	Year 2
120679601002071	0336	210336	MAYOFLP0	30.149024	-83.244323	Round 2	Year 2
121219703024002	0336	210336	DWPKFLP0	30.223431	-83.198061	Round 2	Year 2
121219703024024	0336	210336	LRVFLP0	30.187921	-83.169118	Round 2	Year 2
121219701001000	0336	210336	LVOKFLU0	30.348874	-82.875602	Round 2	Year 2
120231109042009	0336	210336	FTWHFLU0	29.989331	-82.690768	Round 2	Year 2
121219703024023	0336	210336	LRVFLU0	30.193043	-83.181329	Round 2	Year 2
120070003005021	0336	210336	BRKRFLU0	29.95204	-82.286518	Round 2	Year 2
120231109042054	0336	210336	FTWHFLU1	29.980911	-82.736413	Round 2	Year 2
120890504004083	0336	210336	HLRDFLU0	30.646389	-81.944662	Round 2	Year 2

Please use this tab to report Geocoded Information.

Census block information (Federal Information Processing Standard (FIPS) code)	NECA assigned operating company code (OCN)	Study Area Code (SAC)	Common Language Location Identifier (CLLI) code	Latitude (to six decimal places)	Longitude (to six decimal places)	CAF Phase I - Round 1 or Round 2	Indicating whether you are reporting Year 2 or Year 3 (please report each year separately)
121219703023054	0336	210336	LRVFLU0	30.209656	-83.147561	Round 2	Year 2
121219703023042	0336	210336	LRVFLU0	30.205312	-83.147889	Round 2	Year 2
120679602001088	0336	210336	MAYOFLU0	30.053295	-83.115445	Round 2	Year 2
121219701001019	0336	210336	WLBRFLU1	30.321817	-82.82445	Round 2	Year 2
120479602003061	0336	210336	JNGSFLP0	30.571301	-83.196822	Round 2	Year 2
121079502013009	0336	210336	FLRHFLU0	29.708628	-81.858643	Round 2	Year 2
121219705003049	0336	210336	WLBRFLP0	30.156236	-82.897514	Round 2	Year 2
121079502013009	0336	210336	FLRHFLU0	29.708566	-81.858712	Round 2	Year 2
120479602003065	0336	210336	JNGSFLU0	30.556794	-83.197464	Round 2	Year 2
120479602001000	0336	210336	JSPRFLP1	30.523077	-83.083587	Round 2	Year 2
120010018014067	0336	210336	ALCHFLU0	29.843613	-82.462148	Round 2	Year 2
121219706001000	0336	210336	WLBRFLU0	30.082098	-82.819958	Round 2	Year 2
120010018062092	0336	210336	ALCHFLU0	29.749437	-82.582929	Round 2	Year 2
121219705001024	0336	210336	WLBRFLU1	30.289181	-82.801028	Round 2	Year 2
120010018062102	0336	210336	HGSPFLU0	29.747799	-82.607468	Round 2	Year 2
121219701001101	0336	210336	WLBRFLU1	30.321496	-82.827285	Round 2	Year 2
121079502023026	0336	210336	FLRHFLU0	29.74114	-81.852251	Round 2	Year 2
121219701001000	0336	210336	LVOKFLU1	30.39313	-82.933839	Round 2	Year 2
120479602003042	0336	210336	JNGSFLU0	30.582411	-83.191189	Round 2	Year 2
120890504001059	0336	210336	HLRDFLU1	30.778433	-81.925059	Round 2	Year 2
120890504001059	0336	210336	HLRDFLU1	30.767181	-81.924314	Round 2	Year 2
120890504002070	0336	210336	HLRDFLU0	30.68808	-81.996361	Round 2	Year 2
120890504002070	0336	210336	HLRDFLU0	30.6854	-81.986513	Round 2	Year 2
120479602003065	0336	210336	JNGSFLU0	30.570366	-83.212434	Round 2	Year 2
121079502013039	0336	210336	FLRHFLU0	29.7038	-81.847961	Round 2	Year 2
121219701001000	0336	210336	LVOKFLU0	30.339705	-82.843666	Round 2	Year 2
121219703023053	0336	210336	LRVFLXA	30.20669	-83.122411	Round 2	Year 2
121219703011100	0336	210336	LRVFLU0	30.096108	-83.063122	Round 2	Year 2
121079502013009	0336	210336	FLRHFLU0	29.708528	-81.858754	Round 2	Year 2
120890504001059	0336	210336	HLRDFLU1	30.760326	-81.922933	Round 2	Year 2
120890504001055	0336	210336	HLRDFLU1	30.79144	-81.924785	Round 2	Year 2
121079502023020	0336	210336	FLRHFLU0	29.73616	-81.852911	Round 2	Year 2
120479602001070	0336	210336	JNGSFLU0	30.478896	-83.194963	Round 2	Year 2
121219705004024	0336	210336	LRVFLU0	30.123099	-83.037484	Round 2	Year 2
120479601003011	0336	210336	JNGSFLU0	30.596243	-83.02258	Round 2	Year 2
121079502023020	0336	210336	FLRHFLP0	29.76208	-81.886951	Round 2	Year 2
120679602001022	0336	210336	MAYOFLU0	30.056317	-83.094849	Round 2	Year 2
121219705003023	0336	210336	WLBRFLP0	30.165642	-82.905698	Round 2	Year 2
121219705001058	0336	210336	WLBRFLP0	30.262506	-82.873224	Round 2	Year 2
120010018062104	0336	210336	HGSPFLU0	29.74017	-82.606011	Round 2	Year 2
121219701001000	0336	210336	LVOKFLU0	30.328583	-82.841901	Round 2	Year 2

Please use this tab to report Geocoded Information.

Census block information (Federal Information Processing Standard (FIPS) code)	NECA assigned operating company code (OCN)	Study Area Code (SAC)	Common Language Location Identifier (CLLI) code	Latitude (to six decimal places)	Longitude (to six decimal places)	CAF Phase I - Round 1 or Round 2	Indicating whether you are reporting Year 2 or Year 3 (please report each year separately)
120479602003107	0336	210336	JNGSFLP0	30.54611	-83.207607	Round 2	Year 2
120070003005104	0336	210336	BRKRFLU0	29.950986	-82.307343	Round 2	Year 2
121219701001000	0336	210336	LVOKFLU0	30.327507	-82.854318	Round 2	Year 2
121079502023020	0336	210336	FLRHFLU0	29.734698	-81.848464	Round 2	Year 2
120010018062092	0336	210336	ALCHFLP0	29.749349	-82.590749	Round 2	Year 2
121219701001000	0336	210336	LVOKFLU1	30.384048	-82.938141	Round 2	Year 2
120479602003065	0336	210336	JNGSFLP0	30.574286	-83.236655	Round 2	Year 2
121219705004024	0336	210336	LRVFLU0	30.125093	-83.037622	Round 2	Year 2
120679601002121	0336	210336	MAYOFLU1	30.08586	-83.195258	Round 2	Year 2
120479602003061	0336	210336	JNGSFLU0	30.572501	-83.206251	Round 2	Year 2
121079502023030	0336	210336	FLRHFLU0	29.745505	-81.847788	Round 2	Year 2
120479602003107	0336	210336	JNGSFLU0	30.54656	-83.207586	Round 2	Year 2
120479602003065	0336	210336	JNGSFLU0	30.575878	-83.210594	Round 2	Year 2
121219705004032	0336	210336	LRVFLU0	30.092925	-83.062878	Round 2	Year 2
121079502023031	0336	210336	FLRHFLU0	29.74554	-81.847472	Round 2	Year 2
121079502023020	0336	210336	FLRHFLP0	29.757486	-81.882027	Round 2	Year 2
120231109042050	0336	210336	FTWHFLU1	29.959778	-82.720015	Round 2	Year 2
121079502013110	0336	210336	FLRHFLU0	29.687563	-81.858622	Round 2	Year 2
121079502013044	0336	210336	FLRHFLU0	29.7039	-81.848271	Round 2	Year 2
121219703024027	0336	210336	LRVFLP0	30.173337	-83.157716	Round 2	Year 2
120479602003107	0336	210336	JNGSFLP0	30.552084	-83.224111	Round 2	Year 2
121219701001000	0336	210336	LVOKFLU0	30.33609	-82.853491	Round 2	Year 2
121219706001000	0336	210336	BRFRFLRC	30.059007	-82.832043	Round 2	Year 2
121219706001000	0336	210336	WLBFLU0	30.079127	-82.826826	Round 2	Year 2
121219703023032	0336	210336	LRVFLU0	30.231868	-83.103523	Round 2	Year 2
120679601002065	0336	210336	MAYOFLP0	30.137132	-83.239582	Round 2	Year 2
120479602003077	0336	210336	JNGSFLP0	30.563951	-83.245137	Round 2	Year 2
120479602002086	0336	210336	JNGSFLP0	30.55305	-83.077555	Round 2	Year 2
120479602003077	0336	210336	JNGSFLP0	30.563159	-83.23083	Round 2	Year 2
120479602003065	0336	210336	JNGSFLU0	30.581125	-83.212984	Round 2	Year 2
120890504004083	0336	210336	HLRDFLU0	30.651472	-81.941661	Round 2	Year 2
120010019072120	0336	210336	WALDFLU0	29.72171	-82.145241	Round 2	Year 2
121079502013014	0336	210336	FLRHFLU0	29.7056	-81.861491	Round 2	Year 2
121219703024024	0336	210336	LRVFLU0	30.200666	-83.181049	Round 2	Year 2
120679602003466	0336	210336	MAYOFLU0	29.929257	-83.285457	Round 2	Year 2
120479602003107	0336	210336	JNGSFLU0	30.580613	-83.191128	Round 2	Year 2
121219705004032	0336	210336	LRVFLU0	30.10198	-83.062871	Round 2	Year 2
120890504002045	0336	210336	HLRDFLU0	30.740041	-81.986011	Round 2	Year 2
121079502023026	0336	210336	FLRHFLU0	29.7374	-81.853622	Round 2	Year 2
121219705003023	0336	210336	WLBFLP0	30.177041	-82.898477	Round 2	Year 2
120679602001043	0336	210336	MAYOFLU0	30.055921	-83.096287	Round 2	Year 2

Please use this tab to report Geocoded Information.

Census block information (Federal Information Processing Standard (FIPS) code)	NECA assigned operating company code (OCN)	Study Area Code (SAC)	Common Language Location Identifier (CLLI) code	Latitude (to six decimal places)	Longitude (to six decimal places)	CAF Phase I - Round 1 or Round 2	Indicating whether you are reporting Year 2 or Year 3 (please report each year separately)
120231109042065	0336	210336	FTWHFLXA	29.929938	-82.685068	Round 2	Year 2
120479602003084	0336	210336	JNGSFLU0	30.55968	-83.191761	Round 2	Year 2
120479602003065	0336	210336	JNGSFLU0	30.569086	-83.213093	Round 2	Year 2
120070003005102	0336	210336	BRKRFLU0	29.930925	-82.309036	Round 2	Year 2
121219703023042	0336	210336	LRVFLU0	30.209724	-83.149249	Round 2	Year 2
121079502023021	0336	210336	FLRHFLU0	29.742258	-81.849466	Round 2	Year 2
120231109042065	0336	210336	FTWHFLU1	29.936766	-82.693669	Round 2	Year 2
120010018062104	0336	210336	HGSPFLU0	29.72872	-82.594961	Round 2	Year 2
120010018062104	0336	210336	HGSPFLU0	29.738461	-82.59447	Round 2	Year 2
121079502023030	0336	210336	FLRHFLU0	29.747467	-81.851136	Round 2	Year 2
121219705003025	0336	210336	LVOKFLP0	30.145215	-82.915266	Round 2	Year 2
120479601003012	0336	210336	JNGSFLP0	30.596057	-83.0401	Round 2	Year 2
120679602001054	0336	210336	MAYOFLXA	30.067943	-83.163201	Round 2	Year 2
120479602003107	0336	210336	JNGSFLP0	30.55096	-83.217441	Round 2	Year 2
120890504001043	0336	210336	HLRDFLU1	30.811005	-81.921281	Round 2	Year 2
121219701001000	0336	210336	LVOKFLU0	30.339613	-82.845986	Round 2	Year 2
121219705002028	0336	210336	WLBFLXA	30.215815	-82.829615	Round 2	Year 2
120890504001053	0336	210336	HLRDFLU1	30.788199	-81.936011	Round 2	Year 2
121219703023042	0336	210336	LRVFLU0	30.209446	-83.147761	Round 2	Year 2
120679602001022	0336	210336	MAYOFLU0	30.053761	-83.095022	Round 2	Year 2
121079502023020	0336	210336	FLRHFLU1	29.778968	-81.853766	Round 2	Year 2
120479602003086	0336	210336	JNGSFLU0	30.54407	-83.174929	Round 2	Year 2
120679602001022	0336	210336	MAYOFLU0	30.06816	-83.094877	Round 2	Year 2
120890504002070	0336	210336	HLRDFLU0	30.688662	-81.989842	Round 2	Year 2
120890504001053	0336	210336	HLRDFLU1	30.784509	-81.92471	Round 2	Year 2
120679602001171	0336	210336	MAYOFLU0	30.034109	-83.091624	Round 2	Year 2
121079502013037	0336	210336	FLRHFLU0	29.7074	-81.846651	Round 2	Year 2
121219703024020	0336	210336	DWPKFLU1	30.21143	-83.214924	Round 2	Year 2
121219705003025	0336	210336	WLBFLP0	30.154273	-82.904248	Round 2	Year 2
120479602001000	0336	210336	JNGSFLU0	30.556714	-83.0911	Round 2	Year 2
120479601003013	0336	210336	JNGSFLP0	30.591837	-83.063466	Round 2	Year 2
121219705002152	0336	210336	WLBFLU0	30.077399	-82.819592	Round 2	Year 2
121079502011000	0336	210336	FLRHFLXA	29.726234	-81.870923	Round 2	Year 2
121219703023023	0336	210336	LVOKFLU0	30.260793	-83.111048	Round 2	Year 2
120479602003107	0336	210336	JNGSFLP0	30.550145	-83.221693	Round 2	Year 2
121219705004032	0336	210336	LRVFLU0	30.086545	-83.062777	Round 2	Year 2
121219703023054	0336	210336	LRVFLP0	30.215644	-83.147551	Round 2	Year 2
121219703023045	0336	210336	LRVFLP0	30.219155	-83.095354	Round 2	Year 2
120479602003107	0336	210336	JNGSFLP0	30.552058	-83.20699	Round 2	Year 2
121219705002028	0336	210336	WLBFLP0	30.189661	-82.867452	Round 2	Year 2
120890504002045	0336	210336	HLRDFLU0	30.726708	-81.979349	Round 2	Year 2

Please use this tab to report Geocoded Information.

Census block information (Federal Information Processing Standard (FIPS) code)	NECA assigned operating company code (OCN)	Study Area Code (SAC)	Common Language Location Identifier (CLLI) code	Latitude (to six decimal places)	Longitude (to six decimal places)	CAF Phase I - Round 1 or Round 2	Indicating whether you are reporting Year 2 or Year 3 (please report each year separately)
121219705002147	0336	210336	WLBRFLU0	30.087043	-82.810722	Round 2	Year 2
120010018062102	0336	210336	HGSPFLU0	29.74665	-82.597191	Round 2	Year 2
121219705004024	0336	210336	LRVFLU0	30.12577	-83.037639	Round 2	Year 2
121219703024021	0336	210336	LRVFLU0	30.202173	-83.20023	Round 2	Year 2
120679602001050	0336	210336	MAYOFLU0	30.078717	-83.120224	Round 2	Year 2
120890504001055	0336	210336	HLRDFLU1	30.787858	-81.924666	Round 2	Year 2
121079502013001	0336	210336	FLRHFLU0	29.715364	-81.854372	Round 2	Year 2
121219706001002	0336	210336	BRFRFLU0	30.068341	-82.846692	Round 2	Year 2
120479602003042	0336	210336	JNGSFLU0	30.58492	-83.190976	Round 2	Year 2
120479602003077	0336	210336	JNGSFLP0	30.5569	-83.244891	Round 2	Year 2
120010018014067	0336	210336	ALCHFLP0	29.8415	-82.485451	Round 2	Year 2
121219705001058	0336	210336	WLBRFLXA	30.231936	-82.82331	Round 2	Year 2
120679601002133	0336	210336	MAYOFLP0	30.118363	-83.244424	Round 2	Year 2
120010018062102	0336	210336	HGSPFLU0	29.74379	-82.591221	Round 2	Year 2
120890504002045	0336	210336	HLRDFLU0	30.726735	-81.981094	Round 2	Year 2
121219705002146	0336	210336	WLBRFLU0	30.079457	-82.811088	Round 2	Year 2
121079502023020	0336	210336	FLRHFLP0	29.773703	-81.887496	Round 2	Year 2
121219705002028	0336	210336	BRFRFLU0	30.192757	-82.84926	Round 2	Year 2
120679602003151	0336	210336	MAYOFLU0	29.932586	-83.273965	Round 2	Year 2
121219703023032	0336	210336	LRVFLU0	30.242248	-83.093449	Round 2	Year 2
120231109042021	0336	210336	FTWHFLU0	29.97702	-82.674876	Round 2	Year 2
121219703024027	0336	210336	LRVFLU0	30.178004	-83.147609	Round 2	Year 2
120479602003043	0336	210336	JNGSFLU0	30.584293	-83.221283	Round 2	Year 2
120479602003043	0336	210336	JNGSFLU0	30.60047	-83.219358	Round 2	Year 2
121079502013058	0336	210336	FLRHFLU0	29.702893	-81.864611	Round 2	Year 2
120479602003077	0336	210336	JNGSFLP0	30.56176	-83.229794	Round 2	Year 2
120679602001052	0336	210336	MAYOFLU0	30.08387	-83.129942	Round 2	Year 2
121079502023020	0336	210336	FLRHFLU0	29.73845	-81.854411	Round 2	Year 2
120231109042021	0336	210336	FTWHFLU0	29.9853	-82.667111	Round 2	Year 2
121219705002147	0336	210336	WLBRFLU0	30.085437	-82.813861	Round 2	Year 2
120679602001054	0336	210336	MAYOFLXA	30.065747	-83.151996	Round 2	Year 2
120679602002022	0336	210336	MAYOFLP0	30.085805	-83.230629	Round 2	Year 2
120010018062102	0336	210336	HGSPFLU0	29.746738	-82.598658	Round 2	Year 2
121219705003025	0336	210336	WLBRFLP0	30.161883	-82.907971	Round 2	Year 2
121079502013125	0336	210336	FLRHFLU0	29.689202	-81.870861	Round 2	Year 2
121079502023020	0336	210336	FLRHFLP0	29.773703	-81.887738	Round 2	Year 2
121219703023038	0336	210336	LRVFLU0	30.222579	-83.156646	Round 2	Year 2
121219703023058	0336	210336	LRVFLU0	30.194849	-83.139375	Round 2	Year 2
121219705001058	0336	210336	WLBRFLP0	30.248393	-82.869896	Round 2	Year 2
120679602003466	0336	210336	MAYOFLU0	29.927857	-83.295315	Round 2	Year 2
120679602003188	0336	210336	MAYOFLP0	29.962171	-83.201125	Round 2	Year 2

Please use this tab to report Geocoded Information.

Census block information (Federal Information Processing Standard (FIPS) code)	NECA assigned operating company code (OCN)	Study Area Code (SAC)	Common Language Location Identifier (CLLI) code	Latitude (to six decimal places)	Longitude (to six decimal places)	CAF Phase I - Round 1 or Round 2	Indicating whether you are reporting Year 2 or Year 3 (please report each year separately)
120890504002070	0336	210336	HLRDFLRA	30.705129	-82.013167	Round 2	Year 2
120890504002045	0336	210336	HLRDFLU0	30.726954	-81.98364	Round 2	Year 2
121219703011095	0336	210336	LRVLFU0	30.135052	-83.088394	Round 2	Year 2
120679602001171	0336	210336	MAYOFLPO	30.027995	-83.087444	Round 2	Year 2
120479602003065	0336	210336	JNGSFLU0	30.570366	-83.212434	Round 2	Year 2
120890504001060	0336	210336	HLRDFLU1	30.784482	-81.911837	Round 2	Year 2
120679602001054	0336	210336	MAYOFLXA	30.066235	-83.163171	Round 2	Year 2
120479602003065	0336	210336	JNGSFLPO	30.562044	-83.229664	Round 2	Year 2
121219703023038	0336	210336	LRVLFU0	30.231478	-83.148109	Round 2	Year 2
120890504002045	0336	210336	HLRDFLU0	30.728789	-81.973607	Round 2	Year 2
121079502013082	0336	210336	FLRHFLU0	29.6884	-81.851101	Round 2	Year 2
121219703023025	0336	210336	LVOKFLU0	30.25661	-83.081009	Round 2	Year 2
120070003005104	0336	210336	BRKRFLU0	29.950957	-82.306642	Round 2	Year 2
120231109042065	0336	210336	FTWHFLU1	29.937048	-82.693678	Round 2	Year 2
121219705004024	0336	210336	LRVLFU0	30.130287	-83.055041	Round 2	Year 2
120070003005102	0336	210336	BRKRFLRA	29.930925	-82.309036	Round 2	Year 2
120479602003061	0336	210336	JNGSFLU0	30.572501	-83.206251	Round 2	Year 2
121219703023023	0336	210336	LVOKFLU0	30.260606	-83.100285	Round 2	Year 2
120890504001059	0336	210336	HLRDFLU1	30.75738	-81.921691	Round 2	Year 2
120010018062104	0336	210336	HGSPFLU0	29.739523	-82.594453	Round 2	Year 2
120010018014067	0336	210336	ALCHFLU0	29.83998	-82.46812	Round 2	Year 2
121219703024002	0336	210336	LRVLFU0	30.202457	-83.19199	Round 2	Year 2
120479602003065	0336	210336	JNGSFLPO	30.563469	-83.208103	Round 2	Year 2
120231109042065	0336	210336	FTWHFLU2	29.931247	-82.67755	Round 2	Year 2
120231109042065	0336	210336	FTWHFLU1	29.943523	-82.694313	Round 2	Year 2
120070003005102	0336	210336	BRKRFLU0	29.930925	-82.309036	Round 2	Year 2
120010018062092	0336	210336	ALCHFLPO	29.751134	-82.583655	Round 2	Year 2
120479602003065	0336	210336	JNGSFLPO	30.566605	-83.209695	Round 2	Year 2
120479602003061	0336	210336	JNGSFLU0	30.573648	-83.206989	Round 2	Year 2
121219703011094	0336	210336	LVOKFLPO	30.130052	-83.08022	Round 2	Year 2
120479601003003	0336	210336	JNGSFLU0	30.600801	-83.014372	Round 2	Year 2
121219705003025	0336	210336	WLBFLPO	30.160138	-82.90397	Round 2	Year 2
120010019071056	0336	210336	MLRSFLPO	29.720592	-82.132063	Round 2	Year 2
120679602001013	0336	210336	MAYOFLU0	30.086901	-83.121452	Round 2	Year 2
120231109042052	0336	210336	FTWHFLU1	29.966792	-82.720394	Round 2	Year 2
121219703024020	0336	210336	LRVLFU0	30.202394	-83.208859	Round 2	Year 2
120890504002070	0336	210336	HLRDFLU0	30.699284	-81.992238	Round 2	Year 2
121219705003049	0336	210336	WLBFLPO	30.156612	-82.888834	Round 2	Year 2
121219705002123	0336	210336	WLBFLU0	30.090808	-82.807963	Round 2	Year 2
121219706001002	0336	210336	WLBFLU0	30.087623	-82.854051	Round 2	Year 2
120010018014057	0336	210336	ALCHFLU1	29.880131	-82.475423	Round 2	Year 2

Please use this tab to report Geocoded Information.

Census block information (Federal Information Processing Standard (FIPS) code)	NECA assigned operating company code (OCN)	Study Area Code (SAC)	Common Language Location Identifier (CLLI) code	Latitude (to six decimal places)	Longitude (to six decimal places)	CAF Phase I - Round 1 or Round 2	Indicating whether you are reporting Year 2 or Year 3 (please report each year separately)
121219701001000	0336	210336	LVOKFLP0	30.355515	-82.888001	Round 2	Year 2
121219703023058	0336	210336	LRVLFLU0	30.202473	-83.14204	Round 2	Year 2
121219703024023	0336	210336	LRVLFLU0	30.202183	-83.19199	Round 2	Year 2
121219703023054	0336	210336	LRVLFLU0	30.21637	-83.147651	Round 2	Year 2
120479602003107	0336	210336	JNGSFLU0	30.552221	-83.20632	Round 2	Year 2
120479602003061	0336	210336	JNGSFLU0	30.577007	-83.202298	Round 2	Year 2
120231109042021	0336	210336	FTWHFLU0	29.98688	-82.676211	Round 2	Year 2
121219706001002	0336	210336	BRFRFLU0	30.058978	-82.834613	Round 2	Year 2
120010019072120	0336	210336	WALDFLU0	29.717332	-82.145588	Round 2	Year 2
120010018062104	0336	210336	ALCHFLU0	29.739171	-82.582268	Round 2	Year 2
120070003005102	0336	210336	BRKRFLU0	29.930925	-82.309036	Round 2	Year 2
120679602001013	0336	210336	MAYOFLP0	30.090453	-83.111812	Round 2	Year 2
120679602001034	0336	210336	MAYOFLU0	30.048078	-83.075126	Round 2	Year 2
120479602003107	0336	210336	JNGSFLP0	30.54611	-83.207607	Round 2	Year 2
121219703023058	0336	210336	LRVLFLU0	30.199602	-83.139478	Round 2	Year 2
121219705003047	0336	210336	WLBFRFLP0	30.158728	-82.903052	Round 2	Year 2
120679602001043	0336	210336	MAYOFLU0	30.053318	-83.111796	Round 2	Year 2
120479602002073	0336	210336	JNGSFLXA	30.585364	-83.089848	Round 2	Year 2
120479602003107	0336	210336	JNGSFLU0	30.54611	-83.207607	Round 2	Year 2
121219705002128	0336	210336	WLBFRFLU0	30.098644	-82.844875	Round 2	Year 2
121219703023023	0336	210336	LRVLFLU0	30.255347	-83.122709	Round 2	Year 2
121219705002152	0336	210336	WLBFRFLU0	30.078611	-82.819753	Round 2	Year 2
120479602003111	0336	210336	JNGSFLU0	30.518309	-83.220071	Round 2	Year 2
120679602001027	0336	210336	MAYOFLU0	30.053611	-83.078178	Round 2	Year 2
121079502011000	0336	210336	FLRHFLU0	29.731346	-81.863014	Round 2	Year 2
121219705002002	0336	210336	LVOKFLBE	30.244611	-82.872214	Round 2	Year 2
121219703024002	0336	210336	DWPKFLP0	30.22153	-83.198185	Round 2	Year 2
120679602001013	0336	210336	MAYOFLP0	30.078883	-83.108495	Round 2	Year 2
121219705002028	0336	210336	WLBFRFLP0	30.189662	-82.867415	Round 2	Year 2
120479602003043	0336	210336	JNGSFLU0	30.600379	-83.219074	Round 2	Year 2
120479602002072	0336	210336	JNGSFLP0	30.550919	-83.060529	Round 2	Year 2
120679602001040	0336	210336	MAYOFLU0	30.038685	-83.076003	Round 2	Year 2
121219705001019	0336	210336	WLBFRFLU1	30.302793	-82.834649	Round 2	Year 2
121219705002128	0336	210336	WLBFRFLU0	30.09868	-82.84211	Round 2	Year 2
120479602003065	0336	210336	JNGSFLP0	30.569298	-83.197592	Round 2	Year 2
121219706001000	0336	210336	WLBFRFLXA	30.087587	-82.819902	Round 2	Year 2
120231109042009	0336	210336	FTWHFLU0	29.996273	-82.69702	Round 2	Year 2
121219703024020	0336	210336	DWPKFLU1	30.21325	-83.214921	Round 2	Year 2
120679602001013	0336	210336	MAYOFLU0	30.08089	-83.092802	Round 2	Year 2
121219705003023	0336	210336	WLBFRFLP0	30.175085	-82.897196	Round 2	Year 2
120010019071024	0336	210336	WALDFLU0	29.759743	-82.11328	Round 2	Year 2

Please use this tab to report Geocoded Information.

Census block information (Federal Information Processing Standard (FIPS) code)	NECA assigned operating company code (OCN)	Study Area Code (SAC)	Common Language Location Identifier (CLLI) code	Latitude (to six decimal places)	Longitude (to six decimal places)	CAF Phase I - Round 1 or Round 2	Indicating whether you are reporting Year 2 or Year 3 (please report each year separately)
120479602002073	0336	210336	JNGSFLU0	30.57431	-83.075581	Round 2	Year 2
121219705003025	0336	210336	WLBRFLP0	30.157883	-82.908908	Round 2	Year 2
120010019071056	0336	210336	WALDFLU0	29.723437	-82.131711	Round 2	Year 2
121219705002002	0336	210336	LVOKFLBE	30.244541	-82.872111	Round 2	Year 2
120479602002086	0336	210336	JSPRFLU1	30.520752	-83.056111	Round 2	Year 2
121219705002028	0336	210336	WLBRFLU0	30.189806	-82.862078	Round 2	Year 2
121219705001021	0336	210336	WLBRFLU1	30.292353	-82.805812	Round 2	Year 2
121219706001000	0336	210336	WLBRFLU0	30.08636	-82.820008	Round 2	Year 2
121219705001058	0336	210336	WLBRFLXA	30.233243	-82.823748	Round 2	Year 2
121219703023033	0336	210336	LRVLFLO0	30.242674	-83.147651	Round 2	Year 2
120679602002022	0336	210336	MAYOFLP0	30.097506	-83.237193	Round 2	Year 2
120679601002107	0336	210336	MAYOFLU0	30.105025	-83.218759	Round 2	Year 2
120479602002086	0336	210336	JSPRFLU1	30.52179	-83.055275	Round 2	Year 2
121219705001062	0336	210336	WLBRFLU0	30.270407	-82.841426	Round 2	Year 2
121219705001060	0336	210336	WLBRFLU0	30.27405	-82.844999	Round 2	Year 2
121219705002152	0336	210336	WLBRFLU0	30.075848	-82.819722	Round 2	Year 2
120679601002018	0336	210336	MAYOFLP0	30.14404	-83.235302	Round 2	Year 2
121219705001062	0336	210336	WLBRFLP0	30.272935	-82.819834	Round 2	Year 2
121219705002028	0336	210336	WLBRFLP0	30.228525	-82.83589	Round 2	Year 2
120679602001171	0336	210336	MAYOFLU0	30.039219	-83.091562	Round 2	Year 2
121219705001009	0336	210336	WLBRFLU1	30.296514	-82.809111	Round 2	Year 2
121219705002002	0336	210336	LVOKFLBE	30.244541	-82.872111	Round 2	Year 2
121219706001002	0336	210336	WLBRFLU0	30.08775	-82.853582	Round 2	Year 2
121219701001000	0336	210336	LVOKFLP0	30.359817	-82.889352	Round 2	Year 2
120679601002018	0336	210336	MAYOFLP0	30.144205	-83.236007	Round 2	Year 2
121219705002126	0336	210336	WLBRFLU0	30.094223	-82.811993	Round 2	Year 2
120890504001053	0336	210336	HLRDFLU1	30.798085	-81.932207	Round 2	Year 2
120479602002072	0336	210336	JNGSFLU0	30.558811	-83.067818	Round 2	Year 2
120479601003012	0336	210336	JNGSFLU0	30.596193	-83.026162	Round 2	Year 2
121219703023023	0336	210336	LRVLFLO0	30.253641	-83.122571	Round 2	Year 2
120890504002070	0336	210336	HLRDFLU0	30.69055	-81.990631	Round 2	Year 2
120479601003013	0336	210336	JNGSFLP0	30.596057	-83.061586	Round 2	Year 2
120679602001054	0336	210336	MAYOFLXA	30.066029	-83.163173	Round 2	Year 2
121219703023033	0336	210336	LRVLFLO0	30.227183	-83.114489	Round 2	Year 2
120010018062102	0336	210336	HGSPFLU0	29.74242	-82.594021	Round 2	Year 2
120479602003105	0336	210336	JNGSFLU0	30.528778	-83.209823	Round 2	Year 2
121219705004024	0336	210336	LRVLFLO0	30.146279	-83.045921	Round 2	Year 2
120890504002000	0336	210336	HLRDFLU0	30.76665	-81.997651	Round 2	Year 2
120679602001191	0336	210336	MAYOFLP0	30.015825	-83.082816	Round 2	Year 2
121219706001002	0336	210336	BRFRFLU0	30.07481	-82.851268	Round 2	Year 2
121079502013111	0336	210336	FLRHFLU0	29.68771	-81.859551	Round 2	Year 2

Please use this tab to report Geocoded Information.

Census block information (Federal Information Processing Standard (FIPS) code)	NECA assigned operating company code (OCN)	Study Area Code (SAC)	Common Language Location Identifier (CLLI) code	Latitude (to six decimal places)	Longitude (to six decimal places)	CAF Phase I - Round 1 or Round 2	Indicating whether you are reporting Year 2 or Year 3 (please report each year separately)
121219706001002	0336	210336	BRFRFLU0	30.063933	-82.846654	Round 2	Year 2
120479602003077	0336	210336	JNGSFLP0	30.563053	-83.240276	Round 2	Year 2
120679602001190	0336	210336	MAYOFLP0	30.019015	-83.078407	Round 2	Year 2
121219703011100	0336	210336	LRVFLU0	30.096108	-83.063122	Round 2	Year 2
120010018011000	0336	210336	ALCHFLU0	29.83981	-82.460415	Round 2	Year 2
120479602003077	0336	210336	JNGSFLP0	30.582225	-83.240758	Round 2	Year 2
121079502023020	0336	210336	FLRHFLP0	29.75703	-81.878471	Round 2	Year 2
120679602001052	0336	210336	MAYOFLU0	30.081534	-83.138327	Round 2	Year 2
120479602003107	0336	210336	JNGSFLU0	30.552221	-83.20632	Round 2	Year 2
121079502011000	0336	210336	FLRHFLU0	29.731346	-81.863014	Round 2	Year 2
120890504002070	0336	210336	HLRDFLU0	30.691615	-81.992584	Round 2	Year 2
121219705003023	0336	210336	WLBRFLP0	30.163362	-82.894497	Round 2	Year 2
120679602001040	0336	210336	MAYOFLU0	30.053132	-83.094008	Round 2	Year 2
120679601002121	0336	210336	MAYOFLU1	30.090941	-83.198549	Round 2	Year 2
120679602001042	0336	210336	MAYOFLU0	30.042867	-83.104334	Round 2	Year 2
120479602003065	0336	210336	JNGSFLP0	30.56408	-83.207704	Round 2	Year 2
121079502011000	0336	210336	FLRHFLU0	29.723948	-81.857982	Round 2	Year 2
121219705002047	0336	210336	WLBRFLU0	30.181541	-82.872341	Round 2	Year 2
120479602003061	0336	210336	JNGSFLP0	30.568945	-83.197379	Round 2	Year 2
120679602001027	0336	210336	MAYOFLU0	30.06358	-83.079252	Round 2	Year 2
120479602003074	0336	210336	JNGSFLU0	30.601559	-83.222687	Round 2	Year 2
120679601002018	0336	210336	MAYOFLP0	30.144478	-83.234626	Round 2	Year 2
120231109042055	0336	210336	FTWHFLU1	29.981296	-82.745401	Round 2	Year 2
120890504001053	0336	210336	HLRDFLU1	30.80344	-81.929477	Round 2	Year 2
120479602003041	0336	210336	JNGSFLU0	30.581213	-83.182868	Round 2	Year 2
120679602001040	0336	210336	MAYOFLU0	30.052023	-83.089424	Round 2	Year 2
120010019071055	0336	210336	WALDFLU0	29.72444	-82.133551	Round 2	Year 2
121219705002128	0336	210336	WLBRFLU0	30.088305	-82.844907	Round 2	Year 2
121219706001000	0336	210336	WLBRFLU0	30.075547	-82.819888	Round 2	Year 2
120679602001054	0336	210336	MAYOFLU1	30.08217	-83.163302	Round 2	Year 2
120479602003065	0336	210336	JNGSFLP0	30.561915	-83.203521	Round 2	Year 2
121219705002147	0336	210336	WLBRFLU0	30.087701	-82.810742	Round 2	Year 2
121219703024036	0336	210336	LRVFLU0	30.186194	-83.197822	Round 2	Year 2
120479602003060	0336	210336	JNGSFLP0	30.558437	-83.181106	Round 2	Year 2
121219705002051	0336	210336	WLBRFLP0	30.178921	-82.899418	Round 2	Year 2
120679602001040	0336	210336	MAYOFLU0	30.038937	-83.074156	Round 2	Year 2
121219703024024	0336	210336	LRVFLU0	30.19331	-83.164609	Round 2	Year 2
121219705001062	0336	210336	WLBRFLU0	30.277402	-82.847573	Round 2	Year 2
121219705002146	0336	210336	WLBRFLU0	30.08235	-82.811008	Round 2	Year 2
121219705001058	0336	210336	WLBRFLXA	30.248399	-82.829168	Round 2	Year 2
120679601002099	0336	210336	MAYOFLP0	30.118879	-83.227327	Round 2	Year 2

Please use this tab to report Geocoded Information.

Census block information (Federal Information Processing Standard (FIPS) code)	NECA assigned operating company code (OCN)	Study Area Code (SAC)	Common Language Location Identifier (CLLI) code	Latitude (to six decimal places)	Longitude (to six decimal places)	CAF Phase I - Round 1 or Round 2	Indicating whether you are reporting Year 2 or Year 3 (please report each year separately)
121219705002002	0336	210336	LVOKFLBE	30.244541	-82.872111	Round 2	Year 2
121219703023033	0336	210336	LRVLFLU0	30.246233	-83.12328	Round 2	Year 2
120890504002070	0336	210336	HLRDFLU0	30.688827	-81.989921	Round 2	Year 2
121219706001000	0336	210336	WLBRFLU0	30.082275	-82.819961	Round 2	Year 2
121219705002128	0336	210336	WLBRFLU0	30.088055	-82.83354	Round 2	Year 2
121219706001002	0336	210336	WLBRFLU0	30.087623	-82.854018	Round 2	Year 2
120890504001059	0336	210336	HLRDFLU1	30.767125	-81.923737	Round 2	Year 2
121219701001000	0336	210336	LVOKFLP0	30.355511	-82.888178	Round 2	Year 2
121219705001009	0336	210336	WLBRFLU1	30.309667	-82.80706	Round 2	Year 2
120479602001077	0336	210336	JNGSFLU0	30.461251	-83.207647	Round 2	Year 2
121219705001058	0336	210336	WLBRFLP0	30.248262	-82.872679	Round 2	Year 2
121219705001018	0336	210336	WLBRFLU1	30.299811	-82.842878	Round 2	Year 2
120479601003013	0336	210336	JNGSFLP0	30.592849	-83.063289	Round 2	Year 2
120479602003105	0336	210336	JNGSFLU0	30.52642	-83.201591	Round 2	Year 2
120010018062102	0336	210336	HGSPFLU0	29.742177	-82.596662	Round 2	Year 2
121219705002028	0336	210336	WLBRFLP0	30.189667	-82.867269	Round 2	Year 2
120479602001000	0336	210336	JSPRFLP1	30.516712	-83.06272	Round 2	Year 2
121219705002028	0336	210336	WLBRFLP0	30.198601	-82.862088	Round 2	Year 2
121219706001000	0336	210336	WLBRFLU0	30.088104	-82.827292	Round 2	Year 2
120679602001013	0336	210336	MAYOFLU0	30.071737	-83.091827	Round 2	Year 2
121219703011100	0336	210336	LRVLFLU0	30.095044	-83.062968	Round 2	Year 2
121079502013113	0336	210336	FLRHFLU0	29.686147	-81.861582	Round 2	Year 2
120231109042052	0336	210336	FTWHFLU1	29.97023	-82.717925	Round 2	Year 2
121219705003045	0336	210336	WLBRFLP0	30.153151	-82.903745	Round 2	Year 2
121219705002028	0336	210336	WLBRFLP0	30.189616	-82.8689	Round 2	Year 2
121219705001058	0336	210336	WLBRFLXA	30.232657	-82.819933	Round 2	Year 2
120479602002079	0336	210336	JNGSFLP0	30.564872	-83.052708	Round 2	Year 2
120479602003065	0336	210336	JNGSFLU0	30.554127	-83.193299	Round 2	Year 2
121079502023030	0336	210336	FLRHFLU0	29.745399	-81.847695	Round 2	Year 2
120010018062102	0336	210336	HGSPFLU0	29.74681	-82.605541	Round 2	Year 2
120890504001053	0336	210336	HLRDFLU1	30.799849	-81.923582	Round 2	Year 2
121219705001060	0336	210336	WLBRFLU0	30.270192	-82.842864	Round 2	Year 2
121219701001101	0336	210336	WLBRFLU1	30.315851	-82.820993	Round 2	Year 2
121219705002002	0336	210336	WLBRFLP0	30.20212	-82.86213	Round 2	Year 2
120679602001043	0336	210336	MAYOFLU0	30.053421	-83.112174	Round 2	Year 2
121219705001136	0336	210336	WLBRFLU1	30.314228	-82.824334	Round 2	Year 2
121219705002028	0336	210336	WLBRFLP0	30.219043	-82.844174	Round 2	Year 2
120010019071024	0336	210336	WALDFLU0	29.76073	-82.114291	Round 2	Year 2
120679602001171	0336	210336	MAYOFLP0	30.023032	-83.084921	Round 2	Year 2
121219705001058	0336	210336	WLBRFLXA	30.246688	-82.828064	Round 2	Year 2
120679602001054	0336	210336	MAYOFLXA	30.068882	-83.163212	Round 2	Year 2

Please use this tab to report Geocoded Information.

Census block information (Federal Information Processing Standard (FIPS) code)	NECA assigned operating company code (OCN)	Study Area Code (SAC)	Common Language Location Identifier (CLLI) code	Latitude (to six decimal places)	Longitude (to six decimal places)	CAF Phase I - Round 1 or Round 2	Indicating whether you are reporting Year 2 or Year 3 (please report each year separately)
121219705002028	0336	210336	WLBRFLU0	30.197049	-82.856962	Round 2	Year 2
121219705001018	0336	210336	WLBRFLU1	30.296608	-82.817358	Round 2	Year 2
121219705001016	0336	210336	WLBRFLU1	30.292591	-82.819562	Round 2	Year 2
120679601002018	0336	210336	MAYOFLP0	30.144202	-83.236329	Round 2	Year 2
121219705001009	0336	210336	WLBRFLU1	30.295807	-82.799211	Round 2	Year 2
121219706001000	0336	210336	WLBRFLU0	30.083512	-82.819974	Round 2	Year 2
120479601003013	0336	210336	JNGSFLU0	30.569491	-83.017683	Round 2	Year 2
121219705003025	0336	210336	WLBRFLP0	30.145591	-82.902294	Round 2	Year 2
121219705003049	0336	210336	WLBRFLP0	30.159234	-82.897777	Round 2	Year 2
121219706001000	0336	210336	WLBRFLU0	30.083538	-82.819974	Round 2	Year 2
121219705002126	0336	210336	WLBRFLU0	30.090868	-82.816892	Round 2	Year 2
120679602001043	0336	210336	MAYOFLP0	30.064222	-83.112048	Round 2	Year 2
121219705003025	0336	210336	WLBRFLP0	30.154415	-82.905967	Round 2	Year 2
120679602001013	0336	210336	MAYOFLP0	30.090707	-83.112537	Round 2	Year 2
120010019071065	0336	210336	WALDFLU0	29.71813	-82.138871	Round 2	Year 2
121219705003047	0336	210336	WLBRFLP0	30.15503	-82.897774	Round 2	Year 2
121219705002144	0336	210336	WLBRFLP0	30.073907	-82.8015	Round 2	Year 2
121219705001060	0336	210336	WLBRFLU0	30.277322	-82.858829	Round 2	Year 2
121219705002128	0336	210336	WLBRFLU0	30.090813	-82.81994	Round 2	Year 2
121219705001009	0336	210336	WLBRFLU1	30.304715	-82.807022	Round 2	Year 2
121219705003049	0336	210336	WLBRFLP0	30.158082	-82.897574	Round 2	Year 2
121219706001000	0336	210336	WLBRFLU0	30.074322	-82.819878	Round 2	Year 2
121219705001058	0336	210336	WLBRFLXA	30.248423	-82.829185	Round 2	Year 2
121219705001062	0336	210336	WLBRFLU0	30.280442	-82.846727	Round 2	Year 2
120679602001054	0336	210336	MAYOFLU1	30.079878	-83.163252	Round 2	Year 2
121219705001009	0336	210336	WLBRFLU1	30.297848	-82.800438	Round 2	Year 2
120231109042065	0336	210336	FTWHFLU1	29.94037	-82.700571	Round 2	Year 2
121219706001000	0336	210336	WLBRFLU0	30.083932	-82.819978	Round 2	Year 2
121219705003023	0336	210336	WLBRFLP0	30.173811	-82.909344	Round 2	Year 2
120010019071056	0336	210336	WALDFLU0	29.723064	-82.131761	Round 2	Year 2
121219705002002	0336	210336	WLBRFLXA	30.226281	-82.851078	Round 2	Year 2
121219705002152	0336	210336	WLBRFLP0	30.073745	-82.818061	Round 2	Year 2
121219705002053	0336	210336	WLBRFLP0	30.152094	-82.887314	Round 2	Year 2
121219705002028	0336	210336	WLBRFLP0	30.221827	-82.83945	Round 2	Year 2
121219705003025	0336	210336	WLBRFLP0	30.154328	-82.904751	Round 2	Year 2
121219705002051	0336	210336	WLBRFLP0	30.159042	-82.889775	Round 2	Year 2
121079502013140	0336	210336	INTRFLU2	29.684192	-81.870307	Round 2	Year 2
121219705003025	0336	210336	WLBRFLP0	30.154557	-82.904236	Round 2	Year 2
121219705001031	0336	210336	WLBRFLU1	30.285288	-82.7969	Round 2	Year 2
120479602002065	0336	210336	JNGSFLXA	30.59096	-83.097901	Round 2	Year 2
120070003005102	0336	210336	BRKRFLRA	29.930925	-82.309036	Round 2	Year 2

Please use this tab to report Geocoded Information.

Census block information (Federal Information Processing Standard (FIPS) code)	NECA assigned operating company code (OCN)	Study Area Code (SAC)	Common Language Location Identifier (CLLI) code	Latitude (to six decimal places)	Longitude (to six decimal places)	CAF Phase I - Round 1 or Round 2	Indicating whether you are reporting Year 2 or Year 3 (please report each year separately)
121219705001009	0336	210336	WLBRFLU1	30.295611	-82.799216	Round 2	Year 2
121219705001058	0336	210336	WLBRFLXA	30.248447	-82.829202	Round 2	Year 2
120679602001043	0336	210336	MAYOFLPO	30.064427	-83.11136	Round 2	Year 2
120070003005102	0336	210336	BRKRFLRA	29.930925	-82.309036	Round 2	Year 2
121219705004025	0336	210336	LRVFLUO	30.119327	-83.05097	Round 2	Year 2
121219703023023	0336	210336	LVOKFLUO	30.256808	-83.100439	Round 2	Year 2
121079502023020	0336	210336	FLRHFLU1	29.77848	-81.853971	Round 2	Year 2
120679601002133	0336	210336	MAYOFLPO	30.118547	-83.239525	Round 2	Year 2
120010019072120	0336	210336	WALDFLUO	29.722736	-82.145424	Round 2	Year 2
120479601003003	0336	210336	JNGSFLUO	30.600691	-83.014295	Round 2	Year 2
120479602002086	0336	210336	JNGSFLPO	30.553793	-83.071516	Round 2	Year 2
121079502013235	0336	210336	INTRFLUO	29.67236	-81.854331	Round 2	Year 2
120479602003061	0336	210336	JNGSFLUO	30.577069	-83.202232	Round 2	Year 2
120679602001054	0336	210336	MAYOFLU1	30.08702	-83.163352	Round 2	Year 2
120231109042021	0336	210336	FTWHFLUO	29.987757	-82.674351	Round 2	Year 2
120890504002045	0336	210336	HLRDFLUO	30.751913	-81.98481	Round 2	Year 2
121219705002150	0336	210336	WLBRFLPO	30.073817	-82.813713	Round 2	Year 2
121219703024020	0336	210336	DWPKFLU1	30.203695	-83.214988	Round 2	Year 2
120010018014057	0336	210336	ALCHFLU1	29.879999	-82.476791	Round 2	Year 2
120679601002107	0336	210336	MAYOFLPO	30.093308	-83.232018	Round 2	Year 2
121079502013052	0336	210336	FLRHFLUO	29.69964	-81.855441	Round 2	Year 2
120890504001053	0336	210336	HLRDFLU1	30.78451	-81.927031	Round 2	Year 2
120479602003060	0336	210336	JNGSFLPO	30.537303	-83.226587	Round 2	Year 2
121079502013235	0336	210336	INTRFLUO	29.6728	-81.853871	Round 2	Year 2
121219701001000	0336	210336	LVOKFLPO	30.357391	-82.89935	Round 2	Year 2
121219703023032	0336	210336	LRVFLUO	30.239727	-83.114161	Round 2	Year 2
121079502023020	0336	210336	FLRHFLPO	29.76065	-81.877821	Round 2	Year 2
121079502023030	0336	210336	FLRHFLUO	29.747357	-81.847648	Round 2	Year 2
121219703023032	0336	210336	LRVFLUO	30.246377	-83.110384	Round 2	Year 2
121219701001000	0336	210336	LVOKFLUO	30.33795	-82.860304	Round 2	Year 2
120890504001053	0336	210336	HLRDFLU1	30.784794	-81.933843	Round 2	Year 2
120479602002073	0336	210336	JNGSFLXA	30.593821	-83.093727	Round 2	Year 2
120479601003012	0336	210336	JNGSFLUO	30.596143	-83.031468	Round 2	Year 2
121079502023020	0336	210336	FLRHFLPO	29.765402	-81.880012	Round 2	Year 2
121219703023033	0336	210336	LRVFLPO	30.24142	-83.147711	Round 2	Year 2
121219705004032	0336	210336	LRVFLUO	30.096108	-83.063122	Round 2	Year 2
120679601002133	0336	210336	MAYOFLPO	30.117713	-83.248868	Round 2	Year 2
120679602001022	0336	210336	MAYOFLUO	30.068258	-83.094678	Round 2	Year 2
120479602001070	0336	210336	JNGSFLUO	30.477268	-83.195045	Round 2	Year 2
120010019071024	0336	210336	WALDFLUO	29.761839	-82.110585	Round 2	Year 2
120479602003086	0336	210336	JNGSFLUO	30.544144	-83.176807	Round 2	Year 2

Please use this tab to report Geocoded Information.

Census block information (Federal Information Processing Standard (FIPS) code)	NECA assigned operating company code (OCN)	Study Area Code (SAC)	Common Language Location Identifier (CLLI) code	Latitude (to six decimal places)	Longitude (to six decimal places)	CAF Phase I - Round 1 or Round 2	Indicating whether you are reporting Year 2 or Year 3 (please report each year separately)
120679601002107	0336	210336	MAYOFLPO	30.10822	-83.228247	Round 2	Year 2
120679602001088	0336	210336	MAYOFLUO	30.053267	-83.12949	Round 2	Year 2
120679602001004	0336	210336	MAYOFLUO	30.092382	-83.124264	Round 2	Year 2
120679602001043	0336	210336	MAYOFLUO	30.053447	-83.10997	Round 2	Year 2
121219705001031	0336	210336	WLBFLU1	30.285577	-82.797319	Round 2	Year 2
121219703024024	0336	210336	LRVFLUO	30.19374	-83.164609	Round 2	Year 2
121219706001000	0336	210336	WLBFLUO	30.077894	-82.819916	Round 2	Year 2
120479602002086	0336	210336	JSPRFLU1	30.543121	-83.053709	Round 2	Year 2
120679601002116	0336	210336	MAYOFLPO	30.113192	-83.227114	Round 2	Year 2
121219705002150	0336	210336	WLBFLPO	30.07381	-82.814116	Round 2	Year 2
121219705002124	0336	210336	WLBFLUO	30.09414	-82.809317	Round 2	Year 2
121219705001060	0336	210336	WLBFLUO	30.277294	-82.859647	Round 2	Year 2
121219705002147	0336	210336	WLBFLUO	30.085991	-82.813711	Round 2	Year 2
120479602003060	0336	210336	JNGSFLPO	30.537313	-83.224023	Round 2	Year 2
121219703023058	0336	210336	LRVFLUO	30.197253	-83.147602	Round 2	Year 2
120010018062104	0336	210336	HGSPFLUO	29.741913	-82.599884	Round 2	Year 2
121219705001058	0336	210336	WLBFLXA	30.248189	-82.829037	Round 2	Year 2
120679601002107	0336	210336	MAYOFLPO	30.111818	-83.230007	Round 2	Year 2
120679602003151	0336	210336	MAYOFLUO	29.936917	-83.270551	Round 2	Year 2
121219705002145	0336	210336	WLBFLPO	30.076708	-82.809114	Round 2	Year 2
121219705002028	0336	210336	WLBFLXA	30.22018	-82.823518	Round 2	Year 2
121219705002028	0336	210336	WLBFLPO	30.189659	-82.867507	Round 2	Year 2
121219705002128	0336	210336	WLBFLUO	30.088217	-82.823008	Round 2	Year 2
121219705001018	0336	210336	WLBFLU1	30.300345	-82.839642	Round 2	Year 2
121219705001067	0336	210336	WLBFLPO	30.271036	-82.794638	Round 2	Year 2
121219705002028	0336	210336	WLBFLPO	30.189664	-82.86736	Round 2	Year 2
121219703011095	0336	210336	LRVFLUO	30.12993	-83.080539	Round 2	Year 2
121219703024023	0336	210336	LRVFLUO	30.202213	-83.186541	Round 2	Year 2
121219701001000	0336	210336	LVOKFLUO	30.317061	-82.846624	Round 2	Year 2
120479602003061	0336	210336	JNGSFLPO	30.565631	-83.201892	Round 2	Year 2
120479602002073	0336	210336	JSPRFLU1	30.547667	-83.057395	Round 2	Year 2
120679602001040	0336	210336	MAYOFLUO	30.046312	-83.093757	Round 2	Year 2
120679602003055	0336	210336	MAYOFLUO	29.934239	-83.272899	Round 2	Year 2
121219701001000	0336	210336	LVOKFLU1	30.393088	-82.933841	Round 2	Year 2
120479602003107	0336	210336	JNGSFLPO	30.54611	-83.207607	Round 2	Year 2
121219705001021	0336	210336	WLBFLU1	30.292297	-82.805946	Round 2	Year 2
120679602001013	0336	210336	MAYOFLUO	30.083485	-83.121557	Round 2	Year 2
121219703023056	0336	210336	LRVFLUO	30.223477	-83.147856	Round 2	Year 2
121219706001000	0336	210336	WLBFLUO	30.078853	-82.826814	Round 2	Year 2
121219705003025	0336	210336	WLBFLPO	30.157777	-82.909438	Round 2	Year 2
120679602003151	0336	210336	MAYOFLUO	29.927693	-83.274856	Round 2	Year 2

Please use this tab to report Geocoded Information.

Census block information (Federal Information Processing Standard (FIPS) code)	NECA assigned operating company code (OCN)	Study Area Code (SAC)	Common Language Location Identifier (CLLI) code	Latitude (to six decimal places)	Longitude (to six decimal places)	CAF Phase I - Round 1 or Round 2	Indicating whether you are reporting Year 2 or Year 3 (please report each year separately)
121219705001058	0336	210336	WLBRFLXA	30.234386	-82.823917	Round 2	Year 2
120479601003011	0336	210336	JNGSFLU0	30.577384	-83.022501	Round 2	Year 2
120679602001054	0336	210336	MAYOFLXA	30.077084	-83.163531	Round 2	Year 2
121219705001016	0336	210336	WLBRFLU1	30.29645	-82.817222	Round 2	Year 2
121219705001058	0336	210336	WLBRFLXA	30.232003	-82.823726	Round 2	Year 2
120479602002073	0336	210336	JNGSFLXA	30.585364	-83.089848	Round 2	Year 2
120010019071024	0336	210336	WALDFLU0	29.75981	-82.111557	Round 2	Year 2
120010019072120	0336	210336	WALDFLU0	29.717476	-82.145097	Round 2	Year 2
121219705002144	0336	210336	WLBRFLP0	30.076553	-82.80896	Round 2	Year 2
121219705002123	0336	210336	WLBRFLU0	30.094252	-82.806393	Round 2	Year 2
120679602001022	0336	210336	MAYOFLU0	30.067216	-83.094282	Round 2	Year 2
121219706001000	0336	210336	WLBRFLU0	30.088051	-82.823096	Round 2	Year 2
121219705002002	0336	210336	WLBRFLXA	30.230723	-82.84499	Round 2	Year 2
120479602003085	0336	210336	JNGSFLU0	30.55303	-83.185911	Round 2	Year 2
120890504001053	0336	210336	HLRDFLU1	30.784886	-81.937382	Round 2	Year 2
121219706001000	0336	210336	WLBRFLU0	30.088227	-82.831173	Round 2	Year 2
121219705001058	0336	210336	WLBRFLP0	30.248011	-82.87789	Round 2	Year 2
120010019071065	0336	210336	WALDFLU0	29.717959	-82.139876	Round 2	Year 2
120679601002018	0336	210336	MAYOFLP0	30.144183	-83.233517	Round 2	Year 2
120010018014067	0336	210336	ALCHFLU0	29.841391	-82.459124	Round 2	Year 2
120010018014057	0336	210336	ALCHFLU0	29.857046	-82.455241	Round 2	Year 2
121219705002144	0336	210336	WLBRFLP0	30.0739	-82.802336	Round 2	Year 2
121219705003025	0336	210336	WLBRFLP0	30.150865	-82.901933	Round 2	Year 2
121219703023025	0336	210336	LVOKFLU0	30.260912	-83.087885	Round 2	Year 2
120679602001022	0336	210336	MAYOFLU0	30.05696	-83.094641	Round 2	Year 2
121219705001065	0336	210336	WLBRFLU0	30.270198	-82.835012	Round 2	Year 2
120479602003077	0336	210336	JNGSFLP0	30.552415	-83.224367	Round 2	Year 2
120010019071056	0336	210336	MLRSFLU0	29.735349	-82.105319	Round 2	Year 2
121219705002028	0336	210336	WLBRFLP0	30.218634	-82.844354	Round 2	Year 2
121219705002028	0336	210336	WLBRFLP0	30.220503	-82.842055	Round 2	Year 2
121219705002152	0336	210336	WLBRFLU0	30.078216	-82.819748	Round 2	Year 2
120010019071065	0336	210336	WALDFLU0	29.718722	-82.139969	Round 2	Year 2
120890504001043	0336	210336	HLRDFLU1	30.808577	-81.920977	Round 2	Year 2
121219705002152	0336	210336	WLBRFLU0	30.073611	-82.818111	Round 2	Year 2
121219706001000	0336	210336	WLBRFLU0	30.08663	-82.819872	Round 2	Year 2
121219701001000	0336	210336	LVOKFLP0	30.355816	-82.885427	Round 2	Year 2
120479602002086	0336	210336	JSPRFLU1	30.52514	-83.052831	Round 2	Year 2
120890504001055	0336	210336	HLRDFLU1	30.796702	-81.923828	Round 2	Year 2
120479602002086	0336	210336	JSPRFLU1	30.523239	-83.054361	Round 2	Year 2
121219706001000	0336	210336	WLBRFLU0	30.075461	-82.819888	Round 2	Year 2
121219705002144	0336	210336	WLBRFLU0	30.078473	-82.80642	Round 2	Year 2

Please use this tab to report Geocoded Information.

Census block information (Federal Information Processing Standard (FIPS) code)	NECA assigned operating company code (OCN)	Study Area Code (SAC)	Common Language Location Identifier (CLLI) code	Latitude (to six decimal places)	Longitude (to six decimal places)	CAF Phase I - Round 1 or Round 2	Indicating whether you are reporting Year 2 or Year 3 (please report each year separately)
120679602003466	0336	210336	MAYOFLU0	29.922696	-83.29703	Round 2	Year 2
120479602001000	0336	210336	JSPRFLU1	30.51542	-83.060397	Round 2	Year 2
121219703023025	0336	210336	LVOKFLU0	30.257279	-83.080879	Round 2	Year 2
121219705002150	0336	210336	WLBFLU0	30.07646	-82.815697	Round 2	Year 2
120679602001034	0336	210336	MAYOFLU0	30.053355	-83.075111	Round 2	Year 2
121219701001101	0336	210336	WLBFLU1	30.314502	-82.824475	Round 2	Year 2
121219705002147	0336	210336	WLBFLU0	30.08512	-82.811756	Round 2	Year 2
121219705002146	0336	210336	WLBFLU0	30.084956	-82.812353	Round 2	Year 2
121219705001058	0336	210336	WLBFLXA	30.233386	-82.821065	Round 2	Year 2
120479602002086	0336	210336	JSPRFLU1	30.523681	-83.054006	Round 2	Year 2
121219705001009	0336	210336	WLBFLU1	30.299804	-82.808115	Round 2	Year 2
121219701001019	0336	210336	WLBFLU1	30.318124	-82.819506	Round 2	Year 2
120010018014067	0336	210336	ALCHFLU0	29.847833	-82.457979	Round 2	Year 2
120679602001022	0336	210336	MAYOFLU0	30.071566	-83.093248	Round 2	Year 2
121219705002028	0336	210336	BRFRFLU0	30.192757	-82.84926	Round 2	Year 2
120010018011000	0336	210336	ALCHFLU0	29.838535	-82.459835	Round 2	Year 2
121219705001009	0336	210336	WLBFLU1	30.297838	-82.801284	Round 2	Year 2
120231109042065	0336	210336	FTWHFLU1	29.940722	-82.701052	Round 2	Year 2
120679602001054	0336	210336	MAYOFLU0	30.09027	-83.153835	Round 2	Year 2
120679602001043	0336	210336	MAYOFLU0	30.054043	-83.106011	Round 2	Year 2
121219706001002	0336	210336	WLBFLU0	30.087768	-82.850174	Round 2	Year 2
121219705003025	0336	210336	WLBFLP0	30.157818	-82.909773	Round 2	Year 2
121219705001009	0336	210336	WLBFLU1	30.296403	-82.809187	Round 2	Year 2
120010018014067	0336	210336	ALCHFLU0	29.844103	-82.458723	Round 2	Year 2
120479602002086	0336	210336	JSPRFLU1	30.521098	-83.055832	Round 2	Year 2
120479602001000	0336	210336	JSPRFLU1	30.51883	-83.065078	Round 2	Year 2
120070003005102	0336	210336	BRKRFLU0	29.936006	-82.302542	Round 2	Year 2
120070003005102	0336	210336	BRKRFLRA	29.930925	-82.309036	Round 2	Year 2
120890504001059	0336	210336	HLRDFLU1	30.764527	-81.923652	Round 2	Year 2
120010018014067	0336	210336	ALCHFLU0	29.850755	-82.457379	Round 2	Year 2
120479602002086	0336	210336	JSPRFLU1	30.522404	-83.055036	Round 2	Year 2
120679602001171	0336	210336	MAYOFLU0	30.032197	-83.091569	Round 2	Year 2
120231109042021	0336	210336	FTWHFLU0	29.986765	-82.678422	Round 2	Year 2
120890504001053	0336	210336	HLRDFLU1	30.807764	-81.923153	Round 2	Year 2
121219703023023	0336	210336	LVOKFLU0	30.260895	-83.107623	Round 2	Year 2
120679601002018	0336	210336	MAYOFLP0	30.139721	-83.240571	Round 2	Year 2
120890504001059	0336	210336	HLRDFLU1	30.769029	-81.924171	Round 2	Year 2
120070003005102	0336	210336	BRKRFLU0	29.930925	-82.309036	Round 2	Year 2
121219701001000	0336	210336	LVOKFLU0	30.339703	-82.847086	Round 2	Year 2
120479602003100	0336	210336	JNGSFLU0	30.561065	-83.098802	Round 2	Year 2
120479602003100	0336	210336	JNGSFLU0	30.55894	-83.098008	Round 2	Year 2

Please use this tab to report Geocoded Information.

Census block information (Federal Information Processing Standard (FIPS) code)	NECA assigned operating company code (OCN)	Study Area Code (SAC)	Common Language Location Identifier (CLLI) code	Latitude (to six decimal places)	Longitude (to six decimal places)	CAF Phase I - Round 1 or Round 2	Indicating whether you are reporting Year 2 or Year 3 (please report each year separately)
120070003005098	0336	210336	BRKRFLU0	29.956333	-82.286212	Round 2	Year 2
121219703024020	0336	210336	DWPKFLU1	30.203192	-83.214984	Round 2	Year 2
120479602003114	0336	210336	JNGSFLU0	30.522716	-83.203554	Round 2	Year 2
120479602002086	0336	210336	JNGSFLPO	30.55033	-83.063941	Round 2	Year 2
120479602002065	0336	210336	JNGSFLPO	30.553467	-83.068611	Round 2	Year 2
120070003005102	0336	210336	BRKRFLU0	29.935861	-82.302571	Round 2	Year 2
121079502011000	0336	210336	FLRHFLU0	29.731346	-81.863014	Round 2	Year 2
121079502013124	0336	210336	FLRHFLU0	29.68926	-81.872421	Round 2	Year 2
120479602001075	0336	210336	JNGSFLU0	30.453852	-83.21127	Round 2	Year 2
121079502023020	0336	210336	FLRHFLPO	29.75967	-81.876991	Round 2	Year 2
121219703024036	0336	210336	LRVLFLO	30.185616	-83.181351	Round 2	Year 2
121079502023021	0336	210336	FLRHFLU0	29.743289	-81.847732	Round 2	Year 2
121219705002002	0336	210336	LVOKFLBE	30.244541	-82.872111	Round 2	Year 2
120890504004083	0336	210336	HLRDFLU0	30.649252	-81.941686	Round 2	Year 2
120231109042021	0336	210336	FTWHFLU0	29.98783	-82.669991	Round 2	Year 2
121219705003049	0336	210336	WLBFLPO	30.159037	-82.897749	Round 2	Year 2
120479602002072	0336	210336	JNGSFLU0	30.559776	-83.068828	Round 2	Year 2
120890504001059	0336	210336	HLRDFLU1	30.767099	-81.923856	Round 2	Year 2
121219705001065	0336	210336	WLBFLXA	30.25952	-82.819189	Round 2	Year 2
121219706001000	0336	210336	WLBFLU0	30.088101	-82.828069	Round 2	Year 2
120479602003111	0336	210336	JNGSFLU0	30.517641	-83.22006	Round 2	Year 2
121079502013189	0336	210336	INTRFLU0	29.67499	-81.860321	Round 2	Year 2
120231109042021	0336	210336	FTWHFLU0	29.984407	-82.671489	Round 2	Year 2
121079502011000	0336	210336	FLRHFLXA	29.738633	-81.879674	Round 2	Year 2
120679602003069	0336	210336	MAYOFLU0	29.929827	-83.296505	Round 2	Year 2
120010018062102	0336	210336	HGSPFLU0	29.75102	-82.605851	Round 2	Year 2
121219703023054	0336	210336	LRVLFLO	30.216335	-83.14765	Round 2	Year 2
121219706001002	0336	210336	BRFRFLU0	30.074794	-82.846908	Round 2	Year 2
121219701001000	0336	210336	LVOKFLPO	30.361183	-82.889131	Round 2	Year 2
120231109042021	0336	210336	FTWHFLU0	29.977947	-82.682897	Round 2	Year 2
121219703023033	0336	210336	LRVLFLO	30.244238	-83.147918	Round 2	Year 2
121079502011000	0336	210336	FLRHFLXA	29.73104	-81.878551	Round 2	Year 2
120070003005102	0336	210336	BRKRFLU0	29.930925	-82.309036	Round 2	Year 2
121219701001000	0336	210336	LVOKFLU0	30.349655	-82.853462	Round 2	Year 2
121079502013001	0336	210336	FLRHFLU0	29.711877	-81.85507	Round 2	Year 2
120479602003061	0336	210336	JNGSFLU0	30.573523	-83.205394	Round 2	Year 2
121219701001000	0336	210336	LVOKFLU0	30.348907	-82.875571	Round 2	Year 2
121079502013085	0336	210336	INTRFLPO	29.687094	-81.847958	Round 2	Year 2
121079502013085	0336	210336	INTRFLPO	29.687094	-81.847958	Round 2	Year 2
121079502013039	0336	210336	FLRHFLU0	29.7039	-81.848142	Round 2	Year 2
120479602003065	0336	210336	JNGSFLPO	30.570094	-83.235859	Round 2	Year 2

Please use this tab to report Geocoded Information.

Census block information (Federal Information Processing Standard (FIPS) code)	NECA assigned operating company code (OCN)	Study Area Code (SAC)	Common Language Location Identifier (CLLI) code	Latitude (to six decimal places)	Longitude (to six decimal places)	CAF Phase I - Round 1 or Round 2	Indicating whether you are reporting Year 2 or Year 3 (please report each year separately)
120890504001059	0336	210336	HLRDFLU1	30.757163	-81.922358	Round 2	Year 2
121219703023045	0336	210336	LRVFLU0	30.217059	-83.114294	Round 2	Year 2
121219705002047	0336	210336	WLBRFLU0	30.182097	-82.872341	Round 2	Year 2
120010018062092	0336	210336	ALCHFLU0	29.760965	-82.559067	Round 2	Year 2
121079502011000	0336	210336	FLRHFLXA	29.738633	-81.879671	Round 2	Year 2
121219705001065	0336	210336	WLBRFLP0	30.270002	-82.82846	Round 2	Year 2
120010018062104	0336	210336	HGSPFLU0	29.734179	-82.607338	Round 2	Year 2
121219703023032	0336	210336	LRVFLU0	30.246313	-83.09397	Round 2	Year 2
121079502023020	0336	210336	FLRHFLU0	29.73521	-81.869764	Round 2	Year 2
120679602001042	0336	210336	MAYOFLU0	30.049887	-83.096075	Round 2	Year 2
120479601003013	0336	210336	JNGSFLP0	30.588343	-83.05842	Round 2	Year 2
121079502013064	0336	210336	FLRHFLU0	29.69852	-81.852491	Round 2	Year 2
121079502013001	0336	210336	FLRHFLU0	29.730357	-81.859779	Round 2	Year 2
121219703023033	0336	210336	LRVFLU0	30.225203	-83.114357	Round 2	Year 2
121079502013014	0336	210336	FLRHFLU0	29.70539	-81.861491	Round 2	Year 2
120010018062092	0336	210336	ALCHFLU0	29.756463	-82.558487	Round 2	Year 2
120479602002073	0336	210336	JNGSFLU0	30.571446	-83.073158	Round 2	Year 2
120479602003107	0336	210336	JNGSFLP0	30.54611	-83.207607	Round 2	Year 2
121219703011095	0336	210336	LRVFLU0	30.130134	-83.078607	Round 2	Year 2
120010018062104	0336	210336	HGSPFLU0	29.741913	-82.60204	Round 2	Year 2
120010018062102	0336	210336	HGSPFLU0	29.74499	-82.597685	Round 2	Year 2
120479602003065	0336	210336	JNGSFLP0	30.563738	-83.194911	Round 2	Year 2
121219703023033	0336	210336	LRVFLP0	30.246173	-83.135949	Round 2	Year 2
120010018062104	0336	210336	HGSPFLU0	29.737041	-82.594809	Round 2	Year 2
121219703023038	0336	210336	LRVFLP0	30.232664	-83.164502	Round 2	Year 2
120890504002070	0336	210336	HLRDFLU0	30.69328	-81.993531	Round 2	Year 2
121219703023056	0336	210336	LRVFLU0	30.228605	-83.147771	Round 2	Year 2
120231109042009	0336	210336	FTWHFLU0	29.99564	-82.697061	Round 2	Year 2
120010018062092	0336	210336	ALCHFLU0	29.745367	-82.557473	Round 2	Year 2
121079502023026	0336	210336	FLRHFLU0	29.742411	-81.852194	Round 2	Year 2
120231109042050	0336	210336	FTWHFLU1	29.963352	-82.718733	Round 2	Year 2
121079502023021	0336	210336	FLRHFLU0	29.745303	-81.853864	Round 2	Year 2
120010018062092	0336	210336	ALCHFLP0	29.75335	-82.588681	Round 2	Year 2
121219705004024	0336	210336	LVOKFLU0	30.12093	-83.012551	Round 2	Year 2
120231109042055	0336	210336	FTWHFLU1	29.981886	-82.745718	Round 2	Year 2
120890504002045	0336	210336	HLRDFLU0	30.742384	-81.978875	Round 2	Year 2
120070003005102	0336	210336	BRKRFLU0	29.939598	-82.297027	Round 2	Year 2
120679602001054	0336	210336	MAYOFLXA	30.068596	-83.15219	Round 2	Year 2
121219705001019	0336	210336	WLBRFLU1	30.314213	-82.83691	Round 2	Year 2
120479602001070	0336	210336	JNGSFLU0	30.47514	-83.197011	Round 2	Year 2
120479602003061	0336	210336	JNGSFLP0	30.56947	-83.197488	Round 2	Year 2

Please use this tab to report Geocoded Information.

Census block information (Federal Information Processing Standard (FIPS) code)	NECA assigned operating company code (OCN)	Study Area Code (SAC)	Common Language Location Identifier (CLLI) code	Latitude (to six decimal places)	Longitude (to six decimal places)	CAF Phase I - Round 1 or Round 2	Indicating whether you are reporting Year 2 or Year 3 (please report each year separately)
120479602003084	0336	210336	JNGSFLU0	30.55603	-83.185221	Round 2	Year 2
120890504001055	0336	210336	HLRDFLU1	30.790378	-81.923616	Round 2	Year 2
121219705001009	0336	210336	WLBFLU1	30.297886	-82.79769	Round 2	Year 2
121079502013014	0336	210336	INTRFLU1	29.703969	-81.861496	Round 2	Year 2
120890504002070	0336	210336	HLRDFLU0	30.691393	-81.992366	Round 2	Year 2
120479601003013	0336	210336	JNGSFLP0	30.590403	-83.063804	Round 2	Year 2
120479602001000	0336	210336	JSPRFLP1	30.52311	-83.079621	Round 2	Year 2
121079502013032	0336	210336	FLRHFLU0	29.707345	-81.852089	Round 2	Year 2
120679601002121	0336	210336	MAYOFLU1	30.086004	-83.20605	Round 2	Year 2
121079502013132	0336	210336	FLRHFLU0	29.686514	-81.874552	Round 2	Year 2
120231109042021	0336	210336	FTWHFLU0	29.9788	-82.669631	Round 2	Year 2
120890504002070	0336	210336	HLRDFLU0	30.700539	-82.003295	Round 2	Year 2
120010018062092	0336	210336	ALCHFLU0	29.742841	-82.557272	Round 2	Year 2
121219706001000	0336	210336	BRFRFLU0	30.068062	-82.819789	Round 2	Year 2
121219705001009	0336	210336	WLBFLU1	30.297967	-82.79887	Round 2	Year 2
121079502023020	0336	210336	FLRHFLU0	29.734741	-81.848596	Round 2	Year 2
120479602003065	0336	210336	JNGSFLP0	30.561814	-83.210077	Round 2	Year 2
120890504001059	0336	210336	HLRDFLU1	30.769039	-81.921074	Round 2	Year 2
120479602003085	0336	210336	JNGSFLU0	30.54842	-83.180231	Round 2	Year 2
121219703024020	0336	210336	DWPKFLU1	30.214642	-83.214911	Round 2	Year 2
120890504002064	0336	210336	HLRDFLU0	30.72528	-81.985671	Round 2	Year 2
120479602002073	0336	210336	JNGSFLU0	30.570853	-83.073654	Round 2	Year 2
120479602003086	0336	210336	JNGSFLU0	30.52461	-83.191661	Round 2	Year 2
121219703023023	0336	210336	LRVFLU0	30.246527	-83.11433	Round 2	Year 2
120231109042055	0336	210336	FTWHFLU1	29.982106	-82.745258	Round 2	Year 2
120479602003065	0336	210336	JNGSFLP0	30.566354	-83.209487	Round 2	Year 2
121219703023033	0336	210336	LRVFLU0	30.23946	-83.114479	Round 2	Year 2
121219701001000	0336	210336	LVOKFLU0	30.352256	-82.891235	Round 2	Year 2
120070003005239	0336	210336	BRKRFLU0	29.950543	-82.29884	Round 2	Year 2
120479602003084	0336	210336	JNGSFLU0	30.559974	-83.191332	Round 2	Year 2
121219703011094	0336	210336	LRVFLU0	30.115707	-83.063141	Round 2	Year 2
120479602003065	0336	210336	JNGSFLP0	30.564102	-83.193636	Round 2	Year 2
120479602001070	0336	210336	JNGSFLU0	30.46583	-83.198121	Round 2	Year 2
120679602001034	0336	210336	MAYOFLU0	30.04439	-83.077606	Round 2	Year 2
120890504001059	0336	210336	HLRDFLU1	30.775987	-81.926292	Round 2	Year 2
120679602001027	0336	210336	MAYOFLU0	30.052409	-83.066868	Round 2	Year 2
121219703023038	0336	210336	LRVFLU0	30.212592	-83.14774	Round 2	Year 2
121219703023023	0336	210336	LVOKFLU0	30.259516	-83.1003	Round 2	Year 2
121219703024002	0336	210336	DWPKFLP0	30.218614	-83.193871	Round 2	Year 2
121079502013104	0336	210336	FLRHFLU0	29.689233	-81.85481	Round 2	Year 2
121079502013052	0336	210336	FLRHFLU0	29.696742	-81.855978	Round 2	Year 2

Please use this tab to report Geocoded Information.

Census block information (Federal Information Processing Standard (FIPS) code)	NECA assigned operating company code (OCN)	Study Area Code (SAC)	Common Language Location Identifier (CLLI) code	Latitude (to six decimal places)	Longitude (to six decimal places)	CAF Phase I - Round 1 or Round 2	Indicating whether you are reporting Year 2 or Year 3 (please report each year separately)
120010018062102	0336	210336	HGSPFLU0	29.742078	-82.595865	Round 2	Year 2
121219706001002	0336	210336	BRFRFLU0	30.075405	-82.850952	Round 2	Year 2
121079502023020	0336	210336	FLRHFLP0	29.779748	-81.886174	Round 2	Year 2
121219706001000	0336	210336	BRFRFLU0	30.069957	-82.819818	Round 2	Year 2
120479602003077	0336	210336	JNGSFLP0	30.557161	-83.243602	Round 2	Year 2
121219701001000	0336	210336	LVOKFLU0	30.332116	-82.83654	Round 2	Year 2
120479602001000	0336	210336	JNGSFLU0	30.530692	-83.083432	Round 2	Year 2
120010018062102	0336	210336	HGSPFLU0	29.74331	-82.591211	Round 2	Year 2
120010018011000	0336	210336	ALCHFLU0	29.83785	-82.467311	Round 2	Year 2
120479602003107	0336	210336	JNGSFLU0	30.54611	-83.207607	Round 2	Year 2
120679602001022	0336	210336	MAYOFLU0	30.067342	-83.09486	Round 2	Year 2
121219705002028	0336	210336	WLBRFLU0	30.197168	-82.859972	Round 2	Year 2
120479602003043	0336	210336	JNGSFLU0	30.581407	-83.217398	Round 2	Year 2
121079502013242	0336	210336	INTRFLU0	29.67172	-81.860301	Round 2	Year 2
121219706001002	0336	210336	BRFRFLU0	30.064295	-82.846682	Round 2	Year 2
121079502013211	0336	210336	INTRFLP0	29.67982	-81.849061	Round 2	Year 2
121079502013032	0336	210336	FLRHFLU0	29.707898	-81.852082	Round 2	Year 2
121079502023020	0336	210336	FLRHFLU1	29.78243	-81.882231	Round 2	Year 2
120679602001040	0336	210336	MAYOFLU0	30.049679	-83.09601	Round 2	Year 2
121219705002148	0336	210336	WLBRFLU0	30.089924	-82.810942	Round 2	Year 2
120070003005095	0336	210336	BRKRFLU0	29.917822	-82.302737	Round 2	Year 2
120479602002073	0336	210336	JNGSFLP0	30.567073	-83.038574	Round 2	Year 2
121219703023056	0336	210336	LRVFLU0	30.231777	-83.14152	Round 2	Year 2
120479602003074	0336	210336	JNGSFLP0	30.585077	-83.240037	Round 2	Year 2
120070003005239	0336	210336	BRKRFLU0	29.950613	-82.304936	Round 2	Year 2
121219705001065	0336	210336	WLBRFLU0	30.270346	-82.833332	Round 2	Year 2
120679602001088	0336	210336	MAYOFLXA	30.053155	-83.129099	Round 2	Year 2
120010018014057	0336	210336	ALCHFLU1	29.880051	-82.473186	Round 2	Year 2
121219703023043	0336	210336	LRVFLU0	30.209531	-83.164718	Round 2	Year 2
120010018014057	0336	210336	ALCHFLU1	29.880028	-82.474845	Round 2	Year 2
120010018062092	0336	210336	ALCHFLU0	29.74943	-82.582419	Round 2	Year 2
121079502011000	0336	210336	FLRHFLU0	29.731346	-81.863014	Round 2	Year 2
120479602003042	0336	210336	JNGSFLU0	30.585463	-83.207301	Round 2	Year 2
121079502023020	0336	210336	FLRHFLU0	29.732259	-81.866577	Round 2	Year 2
120479602002065	0336	210336	JNGSFLU0	30.559716	-83.069017	Round 2	Year 2
120679602001027	0336	210336	MAYOFLU0	30.057957	-83.079262	Round 2	Year 2
120479602003100	0336	210336	JNGSFLU0	30.558878	-83.092171	Round 2	Year 2
121219705004025	0336	210336	LRVFLU0	30.130247	-83.03935	Round 2	Year 2
121219705001058	0336	210336	WLBRFLXA	30.234487	-82.823862	Round 2	Year 2
120010019071056	0336	210336	MLRSFLP0	29.71853	-82.130291	Round 2	Year 2
120479602003065	0336	210336	JNGSFLP0	30.56189	-83.210973	Round 2	Year 2

Please use this tab to report Geocoded Information.

Census block information (Federal Information Processing Standard (FIPS) code)	NECA assigned operating company code (OCN)	Study Area Code (SAC)	Common Language Location Identifier (CLLI) code	Latitude (to six decimal places)	Longitude (to six decimal places)	CAF Phase I - Round 1 or Round 2	Indicating whether you are reporting Year 2 or Year 3 (please report each year separately)
121219703024020	0336	210336	DWPKFLPO	30.204161	-83.197918	Round 2	Year 2
120010018062104	0336	210336	HGSPFLUO	29.727573	-82.599775	Round 2	Year 2
121079502013104	0336	210336	FLRHFLUO	29.68914	-81.854501	Round 2	Year 2
120479602001077	0336	210336	JNGSFLUO	30.46275	-83.209821	Round 2	Year 2
120479602003077	0336	210336	JNGSFLPO	30.5569	-83.244901	Round 2	Year 2
121219705002152	0336	210336	WLBRFLUO	30.078032	-82.819746	Round 2	Year 2
120070003005102	0336	210336	BRKRFLUO	29.930925	-82.309036	Round 2	Year 2
120070003005102	0336	210336	BRKRFLUO	29.9453	-82.300931	Round 2	Year 2
120479602003065	0336	210336	JNGSFLUO	30.553742	-83.202654	Round 2	Year 2
120479602002065	0336	210336	JNGSFLUO	30.552904	-83.065897	Round 2	Year 2
121079502013123	0336	210336	FLRHFLUO	29.68991	-81.872161	Round 2	Year 2
121079502013096	0336	210336	FLRHFLUO	29.69134	-81.853321	Round 2	Year 2
120231109042065	0336	210336	FTWHFLU1	29.94035	-82.698861	Round 2	Year 2
121219701001000	0336	210336	LVOKFLUO	30.339761	-82.843559	Round 2	Year 2
120890504002070	0336	210336	HLRDFLUO	30.691403	-81.992793	Round 2	Year 2
120890504001055	0336	210336	HLRDFLU1	30.79387	-81.923321	Round 2	Year 2
120679602001191	0336	210336	MAYOFLPO	30.024028	-83.092895	Round 2	Year 2
121079502013039	0336	210336	FLRHFLUO	29.7039	-81.847272	Round 2	Year 2
121219703011100	0336	210336	LRVFLUO	30.096108	-83.063122	Round 2	Year 2
120679602001171	0336	210336	MAYOFLPO	30.016984	-83.074448	Round 2	Year 2
121219703023038	0336	210336	LRVFLPO	30.246093	-83.15204	Round 2	Year 2
121079502013016	0336	210336	FLRHFLUO	29.70463	-81.863011	Round 2	Year 2
120231109042021	0336	210336	FTWHFLUO	29.987783	-82.673138	Round 2	Year 2
121219705002002	0336	210336	WLBRFLXA	30.230791	-82.844989	Round 2	Year 2
120010018014057	0336	210336	ALCHFLU1	29.88022	-82.46099	Round 2	Year 2
120479602003077	0336	210336	JNGSFLPO	30.548879	-83.224353	Round 2	Year 2
121079502023020	0336	210336	FLRHFLUO	29.735371	-81.850582	Round 2	Year 2
120231109042021	0336	210336	FTWHFLUO	29.978287	-82.682754	Round 2	Year 2
121219701001000	0336	210336	LVOKFLUO	30.334683	-82.861818	Round 2	Year 2
120479602003102	0336	210336	JNGSFLUO	30.517337	-83.187545	Round 2	Year 2
120479602003061	0336	210336	JNGSFLUO	30.577001	-83.202304	Round 2	Year 2
120679601002018	0336	210336	MAYOFLPO	30.14437	-83.234843	Round 2	Year 2
121079502023021	0336	210336	FLRHFLUO	29.743008	-81.847727	Round 2	Year 2
120890504001053	0336	210336	HLRDFLU1	30.79458	-81.936322	Round 2	Year 2
120890504001053	0336	210336	HLRDFLU1	30.782505	-81.934075	Round 2	Year 2
121219706001002	0336	210336	BRFRFLUO	30.065175	-82.846692	Round 2	Year 2
120890504001059	0336	210336	HLRDFLU1	30.762579	-81.923311	Round 2	Year 2
120479602003060	0336	210336	JNGSFLUO	30.56122	-83.186841	Round 2	Year 2
121219706001000	0336	210336	WLBRFLUO	30.085383	-82.820166	Round 2	Year 2
120890504002070	0336	210336	HLRDFLUO	30.68335	-81.988191	Round 2	Year 2
120231109042065	0336	210336	FTWHFLU1	29.93971	-82.697592	Round 2	Year 2

Please use this tab to report Geocoded Information.

Census block information (Federal Information Processing Standard (FIPS) code)	NECA assigned operating company code (OCN)	Study Area Code (SAC)	Common Language Location Identifier (CLLI) code	Latitude (to six decimal places)	Longitude (to six decimal places)	CAF Phase I - Round 1 or Round 2	Indicating whether you are reporting Year 2 or Year 3 (please report each year separately)
120479602003107	0336	210336	JNGSFLU0	30.547352	-83.214937	Round 2	Year 2
121219701001000	0336	210336	LVOKFLP0	30.372996	-82.915013	Round 2	Year 2
120479602003083	0336	210336	JNGSFLU0	30.5405	-83.195701	Round 2	Year 2
120010018062092	0336	210336	ALCHFLU0	29.76905	-82.56436	Round 2	Year 2
120890504001043	0336	210336	HLRDFLU1	30.81208	-81.919641	Round 2	Year 2
121219701001000	0336	210336	LVOKFLU1	30.392354	-82.933679	Round 2	Year 2
120070003005122	0336	210336	BRKRFLXA	29.926445	-82.314198	Round 2	Year 2
121219703024036	0336	210336	LRVLFU0	30.183569	-83.197947	Round 2	Year 2
121219705004024	0336	210336	LRVLFU0	30.130287	-83.048925	Round 2	Year 2
120479601003012	0336	210336	JNGSFLP0	30.596048	-83.040919	Round 2	Year 2
121219703024002	0336	210336	DWPKFLP0	30.2225	-83.195487	Round 2	Year 2
120010018062102	0336	210336	HGSPFLU0	29.74395	-82.59176	Round 2	Year 2
120010018062104	0336	210336	ALCHFLU0	29.737769	-82.582268	Round 2	Year 2
121079502013001	0336	210336	FLRHFLU0	29.71042	-81.855591	Round 2	Year 2
121219706001000	0336	210336	WLBFLU0	30.08033	-82.819938	Round 2	Year 2
121079502011036	0336	210336	FLRHFLU0	29.696192	-81.857758	Round 2	Year 2
121079502013111	0336	210336	INTRFLU2	29.68606	-81.859521	Round 2	Year 2
121219706001000	0336	210336	BRFRFLRC	30.059047	-82.82796	Round 2	Year 2
120479602002073	0336	210336	JSPRFLU1	30.534007	-83.044996	Round 2	Year 2
120231109042021	0336	210336	FTWHFLU0	29.978943	-82.682302	Round 2	Year 2
120479601003012	0336	210336	JNGSFLP0	30.58995	-83.044021	Round 2	Year 2
120231109042050	0336	210336	FTWHFLU1	29.970463	-82.720017	Round 2	Year 2
120010019071024	0336	210336	WALDFLU0	29.759709	-82.114651	Round 2	Year 2
120479602003109	0336	210336	JNGSFLU0	30.541036	-83.21443	Round 2	Year 2
120890504001043	0336	210336	HLRDFLU1	30.809003	-81.922165	Round 2	Year 2
121219701001000	0336	210336	LVOKFLP0	30.356557	-82.891318	Round 2	Year 2
121219703023032	0336	210336	LRVLFU0	30.245432	-83.114164	Round 2	Year 2
121219706001000	0336	210336	WLBFLU0	30.081471	-82.819958	Round 2	Year 2
120479602003065	0336	210336	JNGSFLU0	30.572334	-83.214483	Round 2	Year 2
120679601002018	0336	210336	MAYOFLP0	30.137775	-83.23591	Round 2	Year 2
121219705001009	0336	210336	WLBFLU1	30.295002	-82.807664	Round 2	Year 2
121219703024028	0336	210336	LRVLFU0	30.186686	-83.147739	Round 2	Year 2
121219705001009	0336	210336	WLBFLU1	30.300785	-82.796824	Round 2	Year 2
120479602003111	0336	210336	JNGSFLU0	30.52189	-83.218441	Round 2	Year 2
121219705002047	0336	210336	WLBFLU0	30.181534	-82.872341	Round 2	Year 2
120479602003019	0336	210336	JNGSFLU0	30.598741	-83.215064	Round 2	Year 2
121219706001000	0336	210336	WLBFLU0	30.088077	-82.822164	Round 2	Year 2
121219705001009	0336	210336	WLBFLU1	30.297784	-82.802066	Round 2	Year 2
120479602003065	0336	210336	JNGSFLP0	30.559305	-83.220649	Round 2	Year 2
120070003005239	0336	210336	BRKRFLU0	29.950695	-82.304679	Round 2	Year 2
121219703023058	0336	210336	LRVLFU0	30.202353	-83.142828	Round 2	Year 2

Please use this tab to report Geocoded Information.

Census block information (Federal Information Processing Standard (FIPS) code)	NECA assigned operating company code (OCN)	Study Area Code (SAC)	Common Language Location Identifier (CLLI) code	Latitude (to six decimal places)	Longitude (to six decimal places)	CAF Phase I - Round 1 or Round 2	Indicating whether you are reporting Year 2 or Year 3 (please report each year separately)
120010018062102	0336	210336	HGSPFLU0	29.7527	-82.605881	Round 2	Year 2
120010018062104	0336	210336	HGSPFLU0	29.727493	-82.592371	Round 2	Year 2
120890504001059	0336	210336	HLRDFLU1	30.760699	-81.922996	Round 2	Year 2
121219703024000	0336	210336	LRVFLU0	30.204096	-83.181128	Round 2	Year 2
120890504002045	0336	210336	HLRDFLU0	30.726707	-81.978069	Round 2	Year 2
120479602003107	0336	210336	JNGSFLU0	30.54611	-83.207607	Round 2	Year 2
121079502013132	0336	210336	FLRHFLU0	29.686325	-81.873845	Round 2	Year 2
121219703023033	0336	210336	LRVFLU0	30.246233	-83.12269	Round 2	Year 2
121219703024000	0336	210336	DWPKFLPO	30.239811	-83.181479	Round 2	Year 2
120479602003065	0336	210336	JNGSFLU0	30.573409	-83.212398	Round 2	Year 2
121079502013200	0336	210336	INTRFLPO	29.6802	-81.852011	Round 2	Year 2
120890504004083	0336	210336	HLRDFLU0	30.650312	-81.942105	Round 2	Year 2
121219703023025	0336	210336	LRVFLU0	30.246587	-83.092908	Round 2	Year 2
120479602003065	0336	210336	JNGSFLU0	30.559498	-83.195726	Round 2	Year 2
120679601002018	0336	210336	MAYOFLPO	30.144508	-83.234321	Round 2	Year 2
121219703023038	0336	210336	LRVFLU0	30.212328	-83.147874	Round 2	Year 2
120010018014067	0336	210336	ALCHFLU0	29.840067	-82.462092	Round 2	Year 2
120679602003151	0336	210336	MAYOFLU0	29.924213	-83.272515	Round 2	Year 2
120679602001088	0336	210336	MAYOFLPO	30.06276	-83.113138	Round 2	Year 2
120679602001052	0336	210336	MAYOFLU0	30.084919	-83.138545	Round 2	Year 2
120679602001171	0336	210336	MAYOFLU0	30.038865	-83.080478	Round 2	Year 2
121079502013001	0336	210336	FLRHFLU0	29.711877	-81.85507	Round 2	Year 2
120679601002107	0336	210336	MAYOFLPO	30.110089	-83.228665	Round 2	Year 2
121079502013009	0336	210336	FLRHFLU0	29.71585	-81.855481	Round 2	Year 2
121219705001065	0336	210336	WLBFLXA	30.258303	-82.819214	Round 2	Year 2
120679602001040	0336	210336	MAYOFLPO	30.04459	-83.078169	Round 2	Year 2
121219701001000	0336	210336	LVOKFLU0	30.336108	-82.858632	Round 2	Year 2
120890504001053	0336	210336	HLRDFLU1	30.794975	-81.934087	Round 2	Year 2
120010019072120	0336	210336	WALDFLU0	29.722403	-82.145569	Round 2	Year 2
120679602001054	0336	210336	MAYOFLXA	30.067967	-83.163201	Round 2	Year 2
121219706001000	0336	210336	WLBFLU0	30.087789	-82.845228	Round 2	Year 2
121219706001002	0336	210336	BRFRFLU0	30.066305	-82.843668	Round 2	Year 2
121219703023056	0336	210336	LRVFLU0	30.23178	-83.140925	Round 2	Year 2
120010018062092	0336	210336	ALCHFLU0	29.749428	-82.582413	Round 2	Year 2
120479602003106	0336	210336	JNGSFLU0	30.52961	-83.215594	Round 2	Year 2
121219705001009	0336	210336	WLBFLU1	30.305205	-82.80703	Round 2	Year 2
121219703024023	0336	210336	LRVFLU0	30.193376	-83.198086	Round 2	Year 2
120010018062102	0336	210336	HGSPFLU0	29.747534	-82.607463	Round 2	Year 2
120479601003012	0336	210336	JNGSFLPO	30.59582	-83.035341	Round 2	Year 2
120679601002018	0336	210336	MAYOFLPO	30.144326	-83.23524	Round 2	Year 2
120479601003013	0336	210336	JNGSFLXA	30.593708	-83.062074	Round 2	Year 2

Please use this tab to report Geocoded Information.

Census block information (Federal Information Processing Standard (FIPS) code)	NECA assigned operating company code (OCN)	Study Area Code (SAC)	Common Language Location Identifier (CLLI) code	Latitude (to six decimal places)	Longitude (to six decimal places)	CAF Phase I - Round 1 or Round 2	Indicating whether you are reporting Year 2 or Year 3 (please report each year separately)
121219705001065	0336	210336	WLBFLU0	30.266263	-82.840756	Round 2	Year 2
120679602003151	0336	210336	MAYOFLU0	29.925215	-83.273178	Round 2	Year 2
120231109042065	0336	210336	FTWHFLU2	29.932195	-82.676091	Round 2	Year 2
121079502023020	0336	210336	FLRHFLXA	29.735135	-81.877716	Round 2	Year 2
121219705002028	0336	210336	WLBFLP0	30.220912	-82.838767	Round 2	Year 2
121219703023032	0336	210336	LRVFLU0	30.237534	-83.093418	Round 2	Year 2
120890504001055	0336	210336	HLRDFLU1	30.793468	-81.924405	Round 2	Year 2
120070003005095	0336	210336	BRKRFLU0	29.918694	-82.30276	Round 2	Year 2
121079502023020	0336	210336	FLRHFLU0	29.736935	-81.854338	Round 2	Year 2
121219703024000	0336	210336	LRVFLU0	30.202562	-83.165165	Round 2	Year 2
121079502023021	0336	210336	FLRHFLU0	29.74489	-81.848901	Round 2	Year 2
120479602003106	0336	210336	JNGSFLU0	30.532152	-83.214741	Round 2	Year 2
120679602004016	0336	210336	BRFRFLP0	29.979769	-83.049745	Round 2	Year 2
120231109042021	0336	210336	FTWHFLU0	29.98698	-82.670801	Round 2	Year 2
121079502013099	0336	210336	FLRHFLU0	29.691134	-81.858545	Round 2	Year 2
121219706001000	0336	210336	BRFRFLU0	30.068142	-82.819788	Round 2	Year 2
120479602003065	0336	210336	JNGSFLP0	30.574089	-83.2368	Round 2	Year 2
121219703023038	0336	210336	LRVFLP0	30.223938	-83.164597	Round 2	Year 2
120479602003061	0336	210336	JNGSFLU0	30.576949	-83.20236	Round 2	Year 2
120070003005095	0336	210336	BRKRFLU0	29.93728	-82.295941	Round 2	Year 2
121219703024000	0336	210336	LRVFLU0	30.202391	-83.178257	Round 2	Year 2
121219706001002	0336	210336	BRFRFLU0	30.07425	-82.850952	Round 2	Year 2
121079502013095	0336	210336	INTRFLP0	29.6863	-81.853121	Round 2	Year 2
121219705003023	0336	210336	WLBFLP0	30.175124	-82.905545	Round 2	Year 2
120479602003065	0336	210336	JNGSFLU0	30.575865	-83.210806	Round 2	Year 2
120479601003012	0336	210336	JNGSFLXA	30.596129	-83.045248	Round 2	Year 2
121079502023020	0336	210336	FLRHFLU0	29.747287	-81.848377	Round 2	Year 2
120479602003107	0336	210336	JNGSFLP0	30.54611	-83.207607	Round 2	Year 2
120890504002070	0336	210336	HLRDFLRA	30.712259	-82.014073	Round 2	Year 2
120010018062102	0336	210336	HGSPFLU0	29.744423	-82.597672	Round 2	Year 2
121219706001000	0336	210336	WLBFLU0	30.087957	-82.822507	Round 2	Year 2
120479602002086	0336	210336	JNGSFLP0	30.549315	-83.063339	Round 2	Year 2
120070003005102	0336	210336	BRKRFLU0	29.930925	-82.309036	Round 2	Year 2
120479602003084	0336	210336	JNGSFLU0	30.556146	-83.192909	Round 2	Year 2
121079502023020	0336	210336	FLRHFLP0	29.757483	-81.881948	Round 2	Year 2
121219705001067	0336	210336	WLBFLP0	30.267237	-82.796572	Round 2	Year 2
121219703023032	0336	210336	LRVFLU0	30.242851	-83.093579	Round 2	Year 2
121219705002152	0336	210336	WLBFLU0	30.073613	-82.817956	Round 2	Year 2
121219705001016	0336	210336	WLBFLU1	30.292969	-82.819416	Round 2	Year 2
121079502023020	0336	210336	FLRHFLP0	29.779121	-81.850944	Round 2	Year 2
120479602003065	0336	210336	JNGSFLU0	30.57718	-83.210351	Round 2	Year 2

Please use this tab to report Geocoded Information.

Census block information (Federal Information Processing Standard (FIPS) code)	NECA assigned operating company code (OCN)	Study Area Code (SAC)	Common Language Location Identifier (CLLI) code	Latitude (to six decimal places)	Longitude (to six decimal places)	CAF Phase I - Round 1 or Round 2	Indicating whether you are reporting Year 2 or Year 3 (please report each year separately)
121079502013037	0336	210336	FLRHFLU0	29.706257	-81.846476	Round 2	Year 2
120231109042021	0336	210336	FTWHFLU0	29.985943	-82.678795	Round 2	Year 2
121219703024036	0336	210336	LRVLFLO	30.187643	-83.194052	Round 2	Year 2
120479602003060	0336	210336	JNGSFLPO	30.537313	-83.225081	Round 2	Year 2
120890504001060	0336	210336	HLRDFLU1	30.78322	-81.922121	Round 2	Year 2
120890504002063	0336	210336	HLRDFLRA	30.715902	-82.004402	Round 2	Year 2
121079502013009	0336	210336	FLRHFLU1	29.718972	-81.854534	Round 2	Year 2
120479602001000	0336	210336	JNGSFLU0	30.551138	-83.088089	Round 2	Year 2
120679602001040	0336	210336	MAYOFLU0	30.039027	-83.083187	Round 2	Year 2
120890504001059	0336	210336	HLRDFLU1	30.753676	-81.92175	Round 2	Year 2
120479602003107	0336	210336	JNGSFLPO	30.54611	-83.207607	Round 2	Year 2
120479602002073	0336	210336	JNGSFLU0	30.574321	-83.079232	Round 2	Year 2
121079502013123	0336	210336	FLRHFLU0	29.68982	-81.871651	Round 2	Year 2
120890504002045	0336	210336	HLRDFLU0	30.748701	-81.983641	Round 2	Year 2
120890504002070	0336	210336	HLRDFLU0	30.699935	-81.991923	Round 2	Year 2
120010018014057	0336	210336	ALCHFLU1	29.879932	-82.488619	Round 2	Year 2
120679602001052	0336	210336	MAYOFLU0	30.085544	-83.131232	Round 2	Year 2
121219703024020	0336	210336	DWPKFLU1	30.203096	-83.214869	Round 2	Year 2
121219705001058	0336	210336	WLBFLXA	30.232106	-82.823252	Round 2	Year 2
121079502023020	0336	210336	FLRHFLPO	29.780383	-81.885545	Round 2	Year 2
121219703011095	0336	210336	LRVLFLO	30.130149	-83.071122	Round 2	Year 2
120890504004083	0336	210336	HLRDFLU0	30.644672	-81.946729	Round 2	Year 2
120479602002086	0336	210336	JNGSFLPO	30.553081	-83.068086	Round 2	Year 2
120679602001054	0336	210336	MAYOFLU0	30.087768	-83.141698	Round 2	Year 2
121079502011036	0336	210336	FLRHFLU0	29.69883	-81.857541	Round 2	Year 2
121079502011000	0336	210336	FLRHFLU0	29.722711	-81.857952	Round 2	Year 2
120679601002018	0336	210336	MAYOFLPO	30.142962	-83.231315	Round 2	Year 2
120070003005104	0336	210336	BRKRFLU0	29.950997	-82.307468	Round 2	Year 2
120479602003100	0336	210336	JNGSFLU0	30.56818	-83.095261	Round 2	Year 2
120010018062102	0336	210336	HGSPFLU0	29.74521	-82.594461	Round 2	Year 2
120679602001050	0336	210336	MAYOFLU0	30.078603	-83.120595	Round 2	Year 2
120679602001054	0336	210336	MAYOFLU0	30.0903	-83.153423	Round 2	Year 2
121219706001002	0336	210336	BRFRFLU0	30.074901	-82.846908	Round 2	Year 2
120070003005021	0336	210336	BRKRFLU0	29.950983	-82.286559	Round 2	Year 2
121219703023025	0336	210336	LVOKFLU0	30.257207	-83.080879	Round 2	Year 2
120479602003061	0336	210336	JNGSFLU0	30.577238	-83.20226	Round 2	Year 2
120679602001043	0336	210336	MAYOFLPO	30.060671	-83.112794	Round 2	Year 2
120890504002070	0336	210336	HLRDFLU0	30.70142	-81.989841	Round 2	Year 2
121079502013064	0336	210336	FLRHFLU0	29.696942	-81.852327	Round 2	Year 2
120479602003107	0336	210336	JNGSFLU0	30.549325	-83.22174	Round 2	Year 2
120231109042021	0336	210336	FTWHFLU0	29.977014	-82.67512	Round 2	Year 2

Please use this tab to report Geocoded Information.

Census block information (Federal Information Processing Standard (FIPS) code)	NECA assigned operating company code (OCN)	Study Area Code (SAC)	Common Language Location Identifier (CLLI) code	Latitude (to six decimal places)	Longitude (to six decimal places)	CAF Phase I - Round 1 or Round 2	Indicating whether you are reporting Year 2 or Year 3 (please report each year separately)
120479602003065	0336	210336	JNGSFLU0	30.55465	-83.202351	Round 2	Year 2
120010018062092	0336	210336	ALCHFLP0	29.749527	-82.590787	Round 2	Year 2
121219703023056	0336	210336	LRVLFLU0	30.220484	-83.147639	Round 2	Year 2
121079502011000	0336	210336	FLRHFLU0	29.73145	-81.863997	Round 2	Year 2
121219703023025	0336	210336	LRVLFLU0	30.103523	-83.062883	Round 2	Year 2
120679602003069	0336	210336	MAYOFLU0	29.929918	-83.295922	Round 2	Year 2
120679602003151	0336	210336	MAYOFLU0	29.923604	-83.272107	Round 2	Year 2
120479602001000	0336	210336	JNGSFLU0	30.55496	-83.091031	Round 2	Year 2
121219703023025	0336	210336	LVOKFLU0	30.260893	-83.091133	Round 2	Year 2
120231109042021	0336	210336	FTWHFLU0	29.976727	-82.683124	Round 2	Year 2
120479602002073	0336	210336	JNGSFLU0	30.575975	-83.077268	Round 2	Year 2
121219706001000	0336	210336	WLBRFLU0	30.079123	-82.826199	Round 2	Year 2
120070003005239	0336	210336	BRKRFLU0	29.947353	-82.295467	Round 2	Year 2
120231109042050	0336	210336	FTWHFLU1	29.970303	-82.7149	Round 2	Year 2
121079502023020	0336	210336	FLRHFLU1	29.782419	-81.883479	Round 2	Year 2
120479602002073	0336	210336	JNGSFLXA	30.595236	-83.094156	Round 2	Year 2
121219706001002	0336	210336	BRFRFLU0	30.0728	-82.851248	Round 2	Year 2
120070003005102	0336	210336	BRKRFLU0	29.930925	-82.309036	Round 2	Year 2
120479602002073	0336	210336	JSPRFLU1	30.534333	-83.042414	Round 2	Year 2
121219703024002	0336	210336	LRVLFLU0	30.202437	-83.19715	Round 2	Year 2
120890504002045	0336	210336	HLRDFLU0	30.733653	-81.974538	Round 2	Year 2
121219703023056	0336	210336	LRVLFLU0	30.22625	-83.147761	Round 2	Year 2
120479602003111	0336	210336	JNGSFLU0	30.51304	-83.220039	Round 2	Year 2
120479602003065	0336	210336	JNGSFLP0	30.563751	-83.194846	Round 2	Year 2
120010018062092	0336	210336	ALCHFLU0	29.747573	-82.557658	Round 2	Year 2
120010018062104	0336	210336	HGSPFLU0	29.732918	-82.60435	Round 2	Year 2
121219701001000	0336	210336	LVOKFLU1	30.393107	-82.93384	Round 2	Year 2
121219705002144	0336	210336	WLBRFLP0	30.073877	-82.80398	Round 2	Year 2
121219705001062	0336	210336	WLBRFLU0	30.281133	-82.846148	Round 2	Year 2
120479601003003	0336	210336	JNGSFLU0	30.596507	-83.010807	Round 2	Year 2
120679602001013	0336	210336	MAYOFLU0	30.081047	-83.096176	Round 2	Year 2
120231109042050	0336	210336	FTWHFLU1	29.96884	-82.725181	Round 2	Year 2
121219706001000	0336	210336	BRFRFLU0	30.069632	-82.819818	Round 2	Year 2
121219703023025	0336	210336	LRVLFLU0	30.246883	-83.097488	Round 2	Year 2
120679602001043	0336	210336	MAYOFLU0	30.053748	-83.106068	Round 2	Year 2
120070003005102	0336	210336	BRKRFLU0	29.938261	-82.297135	Round 2	Year 2
121219703023033	0336	210336	LRVLFLU0	30.235946	-83.147948	Round 2	Year 2
120479602003111	0336	210336	JNGSFLU0	30.52237	-83.216801	Round 2	Year 2
120231109042027	0336	210336	FTWHFLU0	29.984881	-82.69341	Round 2	Year 2
121219706001002	0336	210336	BRFRFLU0	30.067258	-82.843743	Round 2	Year 2
120479602002079	0336	210336	JNGSFLP0	30.565044	-83.052773	Round 2	Year 2

Please use this tab to report Geocoded Information.

Census block information (Federal Information Processing Standard (FIPS) code)	NECA assigned operating company code (OCN)	Study Area Code (SAC)	Common Language Location Identifier (CLLI) code	Latitude (to six decimal places)	Longitude (to six decimal places)	CAF Phase I - Round 1 or Round 2	Indicating whether you are reporting Year 2 or Year 3 (please report each year separately)
120231109042029	0336	210336	FTWHFLU0	29.98564	-82.691951	Round 2	Year 2
121219703023038	0336	210336	LRVFLU0	30.233254	-83.148109	Round 2	Year 2
120231109042021	0336	210336	FTWHFLU0	29.984053	-82.675896	Round 2	Year 2
120679601002018	0336	210336	MAYOFLPO	30.144234	-83.23221	Round 2	Year 2
121219701001000	0336	210336	LVOKFLU0	30.31785	-82.847271	Round 2	Year 2
120010018062102	0336	210336	ALCHFLPO	29.749546	-82.590788	Round 2	Year 2
120070003005102	0336	210336	BRKRFLRA	29.930925	-82.309036	Round 2	Year 2
120010018062104	0336	210336	HGSPFLU0	29.737268	-82.594805	Round 2	Year 2
120890504002045	0336	210336	HLRDFLU0	30.749711	-81.982174	Round 2	Year 2
120070003005102	0336	210336	BRKRFLU0	29.930925	-82.309036	Round 2	Year 2
120070003005102	0336	210336	BRKRFLU0	29.930925	-82.309036	Round 2	Year 2
120479602003106	0336	210336	JNGSFLU0	30.53237	-83.215051	Round 2	Year 2
121079502013111	0336	210336	FLRHFLU0	29.686264	-81.859598	Round 2	Year 2
120890504001059	0336	210336	HLRDFLU1	30.77482	-81.925761	Round 2	Year 2
120231109042021	0336	210336	FTWHFLU0	29.979086	-82.677152	Round 2	Year 2
120890504002045	0336	210336	HLRDFLU0	30.72692	-81.978381	Round 2	Year 2
120479602003087	0336	210336	JNGSFLPO	30.530771	-83.159564	Round 2	Year 2
121219703023038	0336	210336	LRVFLPO	30.239715	-83.164683	Round 2	Year 2
120890504001043	0336	210336	HLRDFLU1	30.807978	-81.92209	Round 2	Year 2
121219705002028	0336	210336	WLBFLU0	30.197227	-82.85727	Round 2	Year 2
121079502023031	0336	210336	FLRHFLU0	29.73789	-81.847011	Round 2	Year 2
120010018062102	0336	210336	HGSPFLU0	29.743034	-82.592059	Round 2	Year 2
121219705003025	0336	210336	WLBFLPO	30.157901	-82.907882	Round 2	Year 2
121079502011000	0336	210336	FLRHFLXA	29.73133	-81.874951	Round 2	Year 2
121219705002145	0336	210336	WLBFLU0	30.079203	-82.80824	Round 2	Year 2
121219705001065	0336	210336	WLBFLPO	30.268075	-82.820106	Round 2	Year 2
121219705001058	0336	210336	WLBFLXA	30.245975	-82.827663	Round 2	Year 2
121219703023058	0336	210336	LRVFLU0	30.202353	-83.142557	Round 2	Year 2
120070003005102	0336	210336	BRKRFLU0	29.949677	-82.295078	Round 2	Year 2
120679602003151	0336	210336	MAYOFLU0	29.922816	-83.271588	Round 2	Year 2
120010018062102	0336	210336	HGSPFLU0	29.742127	-82.593428	Round 2	Year 2
121219703023033	0336	210336	LRVFLU0	30.246173	-83.135283	Round 2	Year 2
121219701001000	0336	210336	LVOKFLPO	30.356624	-82.889506	Round 2	Year 2
121219705002152	0336	210336	WLBFLPO	30.07612	-82.816895	Round 2	Year 2
120010018014067	0336	210336	ALCHFLU0	29.85686	-82.455305	Round 2	Year 2
121219706001000	0336	210336	WLBFLU0	30.08805	-82.823148	Round 2	Year 2
121219703024020	0336	210336	LRVFLU0	30.202407	-83.207452	Round 2	Year 2
121219701001000	0336	210336	LVOKFLPO	30.357557	-82.892682	Round 2	Year 2
120479602003060	0336	210336	JNGSFLPO	30.537313	-83.223819	Round 2	Year 2
121079502011038	0336	210336	FLRHFLU0	29.707287	-81.86589	Round 2	Year 2
121219705002028	0336	210336	WLBFLPO	30.219056	-82.844235	Round 2	Year 2

Please use this tab to report Geocoded Information.

Census block information (Federal Information Processing Standard (FIPS) code)	NECA assigned operating company code (OCN)	Study Area Code (SAC)	Common Language Location Identifier (CLLI) code	Latitude (to six decimal places)	Longitude (to six decimal places)	CAF Phase I - Round 1 or Round 2	Indicating whether you are reporting Year 2 or Year 3 (please report each year separately)
120890504002070	0336	210336	HLRDFLU0	30.68336	-81.987321	Round 2	Year 2
120679602001042	0336	210336	MAYOFLU0	30.053281	-83.097427	Round 2	Year 2
121219705001018	0336	210336	WLBRFLXA	30.298835	-82.816999	Round 2	Year 2
121219705001009	0336	210336	WLBRFLU1	30.297791	-82.800566	Round 2	Year 2
120479602002073	0336	210336	JSPRFLU1	30.534171	-83.043302	Round 2	Year 2
121219705004024	0336	210336	LRVLFLU0	30.125469	-83.037632	Round 2	Year 2
121219703011100	0336	210336	LRVLFLU0	30.096108	-83.063122	Round 2	Year 2
120479602003065	0336	210336	JNGSFLP0	30.557929	-83.202258	Round 2	Year 2
121219703024023	0336	210336	LRVLFLU0	30.191158	-83.181338	Round 2	Year 2
121219705003047	0336	210336	WLBRFLP0	30.158891	-82.899992	Round 2	Year 2
121219705003025	0336	210336	WLBRFLP0	30.157855	-82.907365	Round 2	Year 2
121219705002152	0336	210336	WLBRFLU0	30.075352	-82.819717	Round 2	Year 2
120679602001171	0336	210336	MAYOFLP0	30.03362	-83.063802	Round 2	Year 2
120890504001055	0336	210336	HLRDFLU1	30.796918	-81.920431	Round 2	Year 2
121079502023020	0336	210336	FLRHFLU0	29.734249	-81.847883	Round 2	Year 2
120890504002070	0336	210336	HLRDFLU0	30.694925	-81.995971	Round 2	Year 2
120010019071024	0336	210336	WALDFLU0	29.759596	-82.116867	Round 2	Year 2
121219703023033	0336	210336	LRVLFLU0	30.239426	-83.147771	Round 2	Year 2
121219705001024	0336	210336	WLBRFLU1	30.287623	-82.799265	Round 2	Year 2
120479602003084	0336	210336	JNGSFLU0	30.556067	-83.192299	Round 2	Year 2
120679602001040	0336	210336	MAYOFLU0	30.048426	-83.095998	Round 2	Year 2
120010018062104	0336	210336	HGSPFLU0	29.741903	-82.596578	Round 2	Year 2
121219703023023	0336	210336	LRVLFLU0	30.246431	-83.110261	Round 2	Year 2
121219705001018	0336	210336	WLBRFLU1	30.303283	-82.824299	Round 2	Year 2
120679602001171	0336	210336	MAYOFLP0	30.020271	-83.078935	Round 2	Year 2
120479602001000	0336	210336	JNGSFLU0	30.55135	-83.088737	Round 2	Year 2
120679601002018	0336	210336	MAYOFLP0	30.150703	-83.244809	Round 2	Year 2
121079502023020	0336	210336	FLRHFLP0	29.75629	-81.875421	Round 2	Year 2
120479602002065	0336	210336	JNGSFLXA	30.582077	-83.088872	Round 2	Year 2
120231109042055	0336	210336	FTWHFLU1	29.98013	-82.745372	Round 2	Year 2
120679602002022	0336	210336	MAYOFLP0	30.092856	-83.232089	Round 2	Year 2
121219703011094	0336	210336	LRVLFLU0	30.122385	-83.063223	Round 2	Year 2
120890504001053	0336	210336	HLRDFLU1	30.801952	-81.92318	Round 2	Year 2
120070003005095	0336	210336	BRKRFLU0	29.940743	-82.284869	Round 2	Year 2
120070003005102	0336	210336	BRKRFLU0	29.930925	-82.309036	Round 2	Year 2
120679601002018	0336	210336	MAYOFLP0	30.143932	-83.241333	Round 2	Year 2
121079502013113	0336	210336	FLRHFLU0	29.68626	-81.861451	Round 2	Year 2
121079502013104	0336	210336	INTRFLP0	29.6866	-81.854071	Round 2	Year 2
120890504002045	0336	210336	HLRDFLU0	30.727105	-81.985442	Round 2	Year 2
121079502011000	0336	210336	FLRHFLXA	29.73107	-81.873011	Round 2	Year 2
120010018062092	0336	210336	ALCHFLU0	29.749441	-82.587107	Round 2	Year 2

Please use this tab to report Geocoded Information.

Census block information (Federal Information Processing Standard (FIPS) code)	NECA assigned operating company code (OCN)	Study Area Code (SAC)	Common Language Location Identifier (CLLI) code	Latitude (to six decimal places)	Longitude (to six decimal places)	CAF Phase I - Round 1 or Round 2	Indicating whether you are reporting Year 2 or Year 3 (please report each year separately)
120479602003116	0336	210336	JNGSFLU0	30.49067	-83.236061	Round 2	Year 2
120010018062104	0336	210336	HGSPFLU0	29.733192	-82.60434	Round 2	Year 2
121219705004024	0336	210336	LRVLFLO	30.151953	-83.0342	Round 2	Year 2
121219703024027	0336	210336	LRVLFLO	30.185275	-83.164382	Round 2	Year 2
121219703024002	0336	210336	DWPKFLU0	30.220534	-83.18142	Round 2	Year 2
121219706001000	0336	210336	WLBRFLU0	30.087806	-82.845228	Round 2	Year 2
120479602003077	0336	210336	JNGSFLPO	30.556907	-83.224759	Round 2	Year 2
121219705001062	0336	210336	WLBRFLU0	30.27567	-82.845934	Round 2	Year 2
120479602001070	0336	210336	JNGSFLU0	30.464764	-83.20021	Round 2	Year 2
120479602002086	0336	210336	JNGSFLPO	30.553267	-83.077546	Round 2	Year 2
120679602001043	0336	210336	MAYOFLU0	30.053385	-83.10435	Round 2	Year 2
120010018062104	0336	210336	HGSPFLU0	29.72783	-82.604831	Round 2	Year 2
121079502023020	0336	210336	FLRHFLPO	29.758165	-81.878162	Round 2	Year 2
121219703011100	0336	210336	LRVLFLO	30.100867	-83.067379	Round 2	Year 2
121219705001065	0336	210336	WLBRFLPO	30.2682	-82.818482	Round 2	Year 2
120479602003086	0336	210336	JNGSFLU0	30.543483	-83.190644	Round 2	Year 2
120890504002070	0336	210336	HLRDFLU0	30.692412	-81.993597	Round 2	Year 2
120479602003084	0336	210336	JNGSFLU0	30.56122	-83.194275	Round 2	Year 2
121219705001136	0336	210336	WLBRFLU1	30.314229	-82.824195	Round 2	Year 2
120010018062092	0336	210336	ALCHFLPO	29.74972	-82.590796	Round 2	Year 2
120479601003013	0336	210336	JNGSFLPO	30.595129	-83.062381	Round 2	Year 2
120479602003065	0336	210336	JNGSFLPO	30.58084	-83.232161	Round 2	Year 2
121219706001002	0336	210336	BRFRFLU0	30.075216	-82.851112	Round 2	Year 2
121219703024002	0336	210336	LRVLFLO	30.202338	-83.195515	Round 2	Year 2
121219705002144	0336	210336	WLBRFLPO	30.073957	-82.796532	Round 2	Year 2
120679602001052	0336	210336	MAYOFLU0	30.078653	-83.129767	Round 2	Year 2
120070003005244	0336	210336	BRKRFLU0	29.950641	-82.292429	Round 2	Year 2
120479602003116	0336	210336	JNGSFLU0	30.489662	-83.232666	Round 2	Year 2
120010018062102	0336	210336	ALCHFLU0	29.74272	-82.583221	Round 2	Year 2
120479602003077	0336	210336	JNGSFLPO	30.557247	-83.245122	Round 2	Year 2
121219701001000	0336	210336	LVOKFLU0	30.34819	-82.876177	Round 2	Year 2
121079502013235	0336	210336	INTRFLU0	29.67051	-81.853971	Round 2	Year 2
121079502013113	0336	210336	INTRFLU2	29.686232	-81.861722	Round 2	Year 2
120479602003065	0336	210336	JNGSFLU0	30.577977	-83.21148	Round 2	Year 2
121219705001058	0336	210336	WLBRFLPO	30.248447	-82.862906	Round 2	Year 2
121219705002028	0336	210336	WLBRFLPO	30.221642	-82.838942	Round 2	Year 2
121219703023023	0336	210336	LVOKFLU0	30.260807	-83.107783	Round 2	Year 2
121079502011038	0336	210336	FLRHFLU0	29.707307	-81.865059	Round 2	Year 2
121219705002128	0336	210336	WLBRFLU0	30.088131	-82.836377	Round 2	Year 2
120231109042065	0336	210336	FTWHFLU2	29.933522	-82.678384	Round 2	Year 2
121219703023045	0336	210336	LRVLFLO	30.22177	-83.093519	Round 2	Year 2

Please use this tab to report Geocoded Information.

Census block information (Federal Information Processing Standard (FIPS) code)	NECA assigned operating company code (OCN)	Study Area Code (SAC)	Common Language Location Identifier (CLLI) code	Latitude (to six decimal places)	Longitude (to six decimal places)	CAF Phase I - Round 1 or Round 2	Indicating whether you are reporting Year 2 or Year 3 (please report each year separately)
120479602002073	0336	210336	JNGSFLU0	30.578012	-83.078983	Round 2	Year 2
120479602003107	0336	210336	JNGSFLU0	30.540223	-83.213541	Round 2	Year 2
120479601003011	0336	210336	JNGSFLU0	30.592799	-83.02243	Round 2	Year 2
121219703024021	0336	210336	LRVFLU0	30.187923	-83.198483	Round 2	Year 2
121219705002132	0336	210336	WLBFLU0	30.10624	-82.828519	Round 2	Year 2
121219705001065	0336	210336	WLBFLP0	30.267028	-82.828485	Round 2	Year 2
120479602003065	0336	210336	JNGSFLU0	30.571678	-83.210631	Round 2	Year 2
120010018062102	0336	210336	HGSPFLU0	29.746742	-82.598342	Round 2	Year 2
120479602003065	0336	210336	JNGSFLP0	30.581184	-83.227491	Round 2	Year 2
121219705001018	0336	210336	WLBFLU1	30.300396	-82.839482	Round 2	Year 2
120679602003188	0336	210336	MAYOFLP0	29.967466	-83.201632	Round 2	Year 2
121219705001060	0336	210336	WLBFLU0	30.277304	-82.85914	Round 2	Year 2
120479602003065	0336	210336	JNGSFLP0	30.558484	-83.213682	Round 2	Year 2
120679602003466	0336	210336	MAYOFLU0	29.923735	-83.291662	Round 2	Year 2
120231109042050	0336	210336	FTWHFLU1	29.96424	-82.719691	Round 2	Year 2
120679602001040	0336	210336	MAYOFLU0	30.046309	-83.089975	Round 2	Year 2
121219705001062	0336	210336	WLBFLU0	30.279934	-82.847661	Round 2	Year 2
121219703023058	0336	210336	LRVFLU0	30.202478	-83.140839	Round 2	Year 2
120679602003069	0336	210336	MAYOFLU0	29.929633	-83.29623	Round 2	Year 2
120890504001053	0336	210336	HLRDFLU1	30.80061	-81.931214	Round 2	Year 2
121219703024027	0336	210336	LRVFLP0	30.185311	-83.16432	Round 2	Year 2
121219705002128	0336	210336	WLBFLU0	30.091233	-82.819742	Round 2	Year 2
120679602001045	0336	210336	MAYOFLP0	30.068099	-83.112967	Round 2	Year 2
120679602001022	0336	210336	MAYOFLU0	30.067597	-83.094136	Round 2	Year 2
121219703023043	0336	210336	LRVFLU0	30.202577	-83.16262	Round 2	Year 2
121219705001018	0336	210336	WLBFLU1	30.302376	-82.818479	Round 2	Year 2
121219705001018	0336	210336	WLBFLU1	30.300442	-82.839362	Round 2	Year 2
121219705001058	0336	210336	WLBFLP0	30.248443	-82.864585	Round 2	Year 2
120679602001040	0336	210336	MAYOFLU0	30.052557	-83.095446	Round 2	Year 2
120479602003116	0336	210336	JNGSFLU0	30.50436	-83.233751	Round 2	Year 2
121219705003023	0336	210336	WLBFLP0	30.165671	-82.906366	Round 2	Year 2
121079502011000	0336	210336	FLRHFLU0	29.708945	-81.858733	Round 2	Year 2
120890504001060	0336	210336	HLRDFLU1	30.783849	-81.923293	Round 2	Year 2
120479602003065	0336	210336	JNGSFLU0	30.569885	-83.21542	Round 2	Year 2
120070003005102	0336	210336	BRKRFLU0	29.930925	-82.309036	Round 2	Year 2
120010018014067	0336	210336	ALCHFLU0	29.84272	-82.475781	Round 2	Year 2
121219705002128	0336	210336	WLBFLU0	30.093416	-82.843992	Round 2	Year 2
121219705001058	0336	210336	WLBFLXA	30.259201	-82.837392	Round 2	Year 2
121219705001058	0336	210336	WLBFLXA	30.234556	-82.824098	Round 2	Year 2
121219705002028	0336	210336	WLBFLU0	30.197147	-82.859067	Round 2	Year 2
120679602003157	0336	210336	MAYOFLP0	29.959006	-83.199975	Round 2	Year 2

Please use this tab to report Geocoded Information.

Census block information (Federal Information Processing Standard (FIPS) code)	NECA assigned operating company code (OCN)	Study Area Code (SAC)	Common Language Location Identifier (CLLI) code	Latitude (to six decimal places)	Longitude (to six decimal places)	CAF Phase I - Round 1 or Round 2	Indicating whether you are reporting Year 2 or Year 3 (please report each year separately)
120479602003065	0336	210336	JNGSFLU0	30.557493	-83.193787	Round 2	Year 2
121219705001065	0336	210336	WLBRFLP0	30.261873	-82.818898	Round 2	Year 2
121079502013229	0336	210336	INTRFLU0	29.67008	-81.855931	Round 2	Year 2
120679602001040	0336	210336	MAYOFLU0	30.046327	-83.095277	Round 2	Year 2
121219705001060	0336	210336	WLBRFLU0	30.277388	-82.86028	Round 2	Year 2
121079502013235	0336	210336	INTRFLU0	29.670454	-81.854485	Round 2	Year 2
120679602003466	0336	210336	MAYOFLU0	29.927958	-83.297029	Round 2	Year 2
120679602003151	0336	210336	MAYOFLU0	29.936107	-83.265649	Round 2	Year 2
121219705001058	0336	210336	WLBRFLXA	30.238676	-82.819563	Round 2	Year 2
120010019071065	0336	210336	WALDFLU0	29.718736	-82.140101	Round 2	Year 2
120679602001171	0336	210336	MAYOFLU0	30.049863	-83.1302	Round 2	Year 2
121219705001019	0336	210336	WLBRFLU1	30.30327	-82.833669	Round 2	Year 2
121219705002123	0336	210336	WLBRFLU0	30.089853	-82.804858	Round 2	Year 2
120479602001000	0336	210336	JNGSFLU0	30.544302	-83.088315	Round 2	Year 2
121079502023020	0336	210336	FLRHFLP0	29.77861	-81.851291	Round 2	Year 2
120679602003151	0336	210336	MAYOFLU0	29.923604	-83.272107	Round 2	Year 2
120231109042055	0336	210336	FTWHFLU1	29.978838	-82.75175	Round 2	Year 2
120479602003042	0336	210336	JNGSFLU0	30.58123	-83.19723	Round 2	Year 2
120070003005102	0336	210336	BRKRFLU0	29.93748	-82.298031	Round 2	Year 2
121079502023020	0336	210336	FLRHFLU0	29.74729	-81.848501	Round 2	Year 2
120479602003086	0336	210336	JNGSFLU0	30.536335	-83.193483	Round 2	Year 2
121219705002028	0336	210336	WLBRFLU0	30.189011	-82.870064	Round 2	Year 2
121079502023020	0336	210336	FLRHFLXA	29.738633	-81.87967	Round 2	Year 2
120479602003087	0336	210336	JNGSFLP0	30.54384	-83.157203	Round 2	Year 2
120679601002018	0336	210336	MAYOFLP0	30.14421	-83.235342	Round 2	Year 2
120479602002073	0336	210336	JNGSFLP0	30.563524	-83.068688	Round 2	Year 2
120479602003114	0336	210336	JNGSFLU0	30.52109	-83.212601	Round 2	Year 2
120231109042050	0336	210336	FTWHFLU1	29.956126	-82.716567	Round 2	Year 2
121219705003045	0336	210336	WLBRFLP0	30.14892	-82.901505	Round 2	Year 2
121079502011000	0336	210336	FLRHFLXA	29.72912	-81.871137	Round 2	Year 2
121219705001058	0336	210336	WLBRFLP0	30.248395	-82.869569	Round 2	Year 2
120231109042052	0336	210336	FTWHFLU1	29.966817	-82.719227	Round 2	Year 2
121079502013229	0336	210336	INTRFLU0	29.670286	-81.856462	Round 2	Year 2
121219703023056	0336	210336	LRVFLU0	30.227385	-83.147909	Round 2	Year 2
120890504001053	0336	210336	HLRDFLU1	30.802218	-81.929434	Round 2	Year 2
120010018062104	0336	210336	HGSPFLU0	29.741913	-82.598752	Round 2	Year 2
121219703024027	0336	210336	LRVFLP0	30.173343	-83.157141	Round 2	Year 2
120479602002073	0336	210336	JNGSFLXA	30.581043	-83.086419	Round 2	Year 2
121219703024036	0336	210336	LRVFLU0	30.187651	-83.196239	Round 2	Year 2
120479602003061	0336	210336	JNGSFLP0	30.567869	-83.202581	Round 2	Year 2
121219703024021	0336	210336	LRVFLU0	30.194022	-83.198148	Round 2	Year 2

Please use this tab to report Geocoded Information.

Census block information (Federal Information Processing Standard (FIPS) code)	NECA assigned operating company code (OCN)	Study Area Code (SAC)	Common Language Location Identifier (CLLI) code	Latitude (to six decimal places)	Longitude (to six decimal places)	CAF Phase I - Round 1 or Round 2	Indicating whether you are reporting Year 2 or Year 3 (please report each year separately)
121079502023020	0336	210336	FLRHFLU0	29.73658	-81.852381	Round 2	Year 2
120070003005102	0336	210336	BRKRFLRA	29.930925	-82.309036	Round 2	Year 2
120479602003107	0336	210336	JNGSFLU0	30.54815	-83.215964	Round 2	Year 2
121079502023020	0336	210336	FLRHFLXA	29.738633	-81.879674	Round 2	Year 2
120070003005102	0336	210336	BRKRFLU0	29.930925	-82.309036	Round 2	Year 2
121219701001000	0336	210336	LVOKFLP0	30.357442	-82.893135	Round 2	Year 2
120479602001077	0336	210336	JNGSFLU0	30.471732	-83.207571	Round 2	Year 2
120479602003111	0336	210336	JNGSFLU0	30.520999	-83.215937	Round 2	Year 2
121079502023031	0336	210336	FLRHFLU0	29.738373	-81.84735	Round 2	Year 2
120010019071056	0336	210336	WALDFLU0	29.723297	-82.13188	Round 2	Year 2
120479602003061	0336	210336	JNGSFLU0	30.57385	-83.207471	Round 2	Year 2
121219706001000	0336	210336	BRFRFLU0	30.0723	-82.819744	Round 2	Year 2
120231109042050	0336	210336	FTWHFLU1	29.971345	-82.72151	Round 2	Year 2
120479602002073	0336	210336	JNGSFLP0	30.567072	-83.038626	Round 2	Year 2
121219705001009	0336	210336	WLBFLU1	30.300655	-82.796574	Round 2	Year 2
120231109042009	0336	210336	FTWHFLU0	29.9906	-82.697851	Round 2	Year 2
121219703024024	0336	210336	LRVFLU0	30.199923	-83.181041	Round 2	Year 2
121079502023020	0336	210336	FLRHFLP0	29.757233	-81.876587	Round 2	Year 2
120010018014067	0336	210336	ALCHFLU0	29.8419	-82.473121	Round 2	Year 2
121219705002152	0336	210336	WLBFLU0	30.077818	-82.819597	Round 2	Year 2
120890504001053	0336	210336	HLRDFLU1	30.783192	-81.937473	Round 2	Year 2
120070003005104	0336	210336	BRKRFLU0	29.950925	-82.292171	Round 2	Year 2
120479602001000	0336	210336	JNGSFLU0	30.555491	-83.088297	Round 2	Year 2
120679602002022	0336	210336	MAYOFLP0	30.085835	-83.225756	Round 2	Year 2
121079502011000	0336	210336	FLRHFLXA	29.729699	-81.875134	Round 2	Year 2
121219701001000	0336	210336	LVOKFLU0	30.339513	-82.850149	Round 2	Year 2
120890504002070	0336	210336	HLRDFLU0	30.682901	-81.990909	Round 2	Year 2
120479601003011	0336	210336	JNGSFLU0	30.583929	-83.02244	Round 2	Year 2
121219705001136	0336	210336	WLBFLU1	30.303283	-82.824923	Round 2	Year 2
121219703023023	0336	210336	LVOKFLU0	30.260781	-83.112021	Round 2	Year 2
121219705002123	0336	210336	WLBFLU0	30.089882	-82.804858	Round 2	Year 2
120231109042052	0336	210336	FTWHFLU1	29.967699	-82.716438	Round 2	Year 2
121219703023038	0336	210336	LRVFLU0	30.224549	-83.148727	Round 2	Year 2
121219703023054	0336	210336	LRVFLU0	30.213333	-83.143034	Round 2	Year 2
120890504004083	0336	210336	HLRDFLU0	30.648223	-81.943511	Round 2	Year 2
120479602002065	0336	210336	JNGSFLP0	30.553113	-83.066893	Round 2	Year 2
120679601002018	0336	210336	MAYOFLP0	30.141473	-83.241382	Round 2	Year 2
121219703023038	0336	210336	LRVFLP0	30.246179	-83.147802	Round 2	Year 2
120010019071065	0336	210336	WALDFLU0	29.718058	-82.138002	Round 2	Year 2
121079502013113	0336	210336	FLRHFLU0	29.68647	-81.861061	Round 2	Year 2
120231109042054	0336	210336	FTWHFLU1	29.981153	-82.736449	Round 2	Year 2

Please use this tab to report Geocoded Information.

Census block information (Federal Information Processing Standard (FIPS) code)	NECA assigned operating company code (OCN)	Study Area Code (SAC)	Common Language Location Identifier (CLLI) code	Latitude (to six decimal places)	Longitude (to six decimal places)	CAF Phase I - Round 1 or Round 2	Indicating whether you are reporting Year 2 or Year 3 (please report each year separately)
120679602001013	0336	210336	MAYOFLUO	30.076413	-83.096119	Round 2	Year 2
121079502013124	0336	210336	FLRHFLUO	29.687775	-81.871808	Round 2	Year 2
120479602003107	0336	210336	JNGSFLPO	30.54611	-83.207607	Round 2	Year 2
121219705002002	0336	210336	WLBRFLPO	30.18961	-82.869023	Round 2	Year 2
121219703024024	0336	210336	LRVLFLO	30.187892	-83.168854	Round 2	Year 2
121219705004025	0336	210336	LRVLFLO	30.130023	-83.04743	Round 2	Year 2
121219703023033	0336	210336	LRVLFLO	30.231492	-83.11435	Round 2	Year 2
121219705002146	0336	210336	WLBRFLUO	30.082081	-82.813659	Round 2	Year 2
121219705001030	0336	210336	WLBRFLU1	30.283428	-82.795737	Round 2	Year 2
120479602002072	0336	210336	JNGSFLUO	30.559242	-83.068194	Round 2	Year 2
121079502013102	0336	210336	INTRFLPO	29.68251	-81.853031	Round 2	Year 2
120679602001201	0336	210336	MAYOFLUO	30.053333	-83.080954	Round 2	Year 2
121219705001058	0336	210336	WLBRFLXA	30.261174	-82.840687	Round 2	Year 2
120479602003116	0336	210336	JNGSFLUO	30.505476	-83.223505	Round 2	Year 2
120679602001171	0336	210336	MAYOFLPO	30.036572	-83.067849	Round 2	Year 2
121219705002126	0336	210336	WLBRFLUO	30.090503	-82.814072	Round 2	Year 2
120479602002073	0336	210336	JNGSFLPO	30.564008	-83.065361	Round 2	Year 2
120479602003114	0336	210336	JNGSFLUO	30.52105	-83.208391	Round 2	Year 2
121219703024025	0336	210336	LRVLFLO	30.191909	-83.155252	Round 2	Year 2
120890504001053	0336	210336	HLRDFLU1	30.78263	-81.932514	Round 2	Year 2
121219705001065	0336	210336	WLBRFLXA	30.25753	-82.819219	Round 2	Year 2
120679602001191	0336	210336	MAYOFLPO	30.022757	-83.084989	Round 2	Year 2
121219701001000	0336	210336	LVOKFLUO	30.341623	-82.84632	Round 2	Year 2
120479602003065	0336	210336	JNGSFLUO	30.570602	-83.212167	Round 2	Year 2
120479601003013	0336	210336	JNGSFLUO	30.572573	-83.021007	Round 2	Year 2
121219703024036	0336	210336	LRVLFLO	30.18116	-83.197797	Round 2	Year 2
121219701001000	0336	210336	LVOKFLUO	30.348816	-82.85347	Round 2	Year 2
120890504002070	0336	210336	HLRDFLUO	30.695092	-81.995965	Round 2	Year 2
121219703024024	0336	210336	LRVLFLO	30.202233	-83.176683	Round 2	Year 2
121219705002144	0336	210336	WLBRFLUO	30.080572	-82.804735	Round 2	Year 2
121219705002146	0336	210336	WLBRFLUO	30.08042	-82.811008	Round 2	Year 2
121219705003025	0336	210336	WLBRFLPO	30.157761	-82.909746	Round 2	Year 2
121219705003025	0336	210336	WLBRFLPO	30.151429	-82.903932	Round 2	Year 2
120679602001088	0336	210336	MAYOFLUO	30.053295	-83.115445	Round 2	Year 2
120479602001000	0336	210336	JSPRFLU1	30.515279	-83.060511	Round 2	Year 2
120231109042065	0336	210336	FTWHFLU1	29.942774	-82.693783	Round 2	Year 2
120479602001000	0336	210336	JNGSFLUO	30.554431	-83.089551	Round 2	Year 2
120679602001027	0336	210336	MAYOFLUO	30.052409	-83.066868	Round 2	Year 2
121219703023038	0336	210336	LRVLFLO	30.22369	-83.164596	Round 2	Year 2
120479601003013	0336	210336	JNGSFLUO	30.570671	-83.018923	Round 2	Year 2
121219703011101	0336	210336	LRVLFLO	30.107102	-83.063076	Round 2	Year 2

Please use this tab to report Geocoded Information.

Census block information (Federal Information Processing Standard (FIPS) code)	NECA assigned operating company code (OCN)	Study Area Code (SAC)	Common Language Location Identifier (CLLI) code	Latitude (to six decimal places)	Longitude (to six decimal places)	CAF Phase I - Round 1 or Round 2	Indicating whether you are reporting Year 2 or Year 3 (please report each year separately)
121079502013132	0336	210336	FLRHFLU0	29.68774	-81.874391	Round 2	Year 2
120679602001171	0336	210336	MAYOFLXA	30.022646	-83.084915	Round 2	Year 2
121219705002150	0336	210336	WLBRFLPO	30.07653	-82.810216	Round 2	Year 2
120679602003151	0336	210336	MAYOFLU0	29.933148	-83.273624	Round 2	Year 2
121219701001000	0336	210336	LVOKFLPO	30.361841	-82.889126	Round 2	Year 2
121219705004024	0336	210336	LRVFLPO	30.152017	-83.041718	Round 2	Year 2
121219701001000	0336	210336	LVOKFLPO	30.357583	-82.890104	Round 2	Year 2
120010018062102	0336	210336	HGSPFLU0	29.743962	-82.592076	Round 2	Year 2
121219705002028	0336	210336	WLBRFLXA	30.220203	-82.823511	Round 2	Year 2
121219703011094	0336	210336	LVOKFLPO	30.130052	-83.08022	Round 2	Year 2
120010018062102	0336	210336	ALCHFLU0	29.74505	-82.583271	Round 2	Year 2
120479602003065	0336	210336	JNGSFLU0	30.570183	-83.212577	Round 2	Year 2
120479602002073	0336	210336	JSPRFLU1	30.53856	-83.043857	Round 2	Year 2
121219703023033	0336	210336	LRVFLU0	30.246213	-83.127668	Round 2	Year 2
120479601003012	0336	210336	JNGSFLPO	30.596041	-83.041505	Round 2	Year 2
121219705004024	0336	210336	LRVFLU0	30.130277	-83.044877	Round 2	Year 2
120679602003151	0336	210336	MAYOFLU0	29.923604	-83.272107	Round 2	Year 2
121219705002147	0336	210336	WLBRFLU0	30.088797	-82.811072	Round 2	Year 2
121219705002002	0336	210336	LVOKFLBE	30.24457	-82.872212	Round 2	Year 2
121079502013096	0336	210336	FLRHFLU0	29.689506	-81.852959	Round 2	Year 2
121219703024024	0336	210336	LRVFLU0	30.202251	-83.173518	Round 2	Year 2
121219705002028	0336	210336	WLBRFLPO	30.221652	-82.839001	Round 2	Year 2
121219705001065	0336	210336	WLBRFLXA	30.261224	-82.818978	Round 2	Year 2
121219703023043	0336	210336	LRVFLU0	30.209744	-83.156258	Round 2	Year 2
121219705001018	0336	210336	WLBRFLXA	30.298813	-82.816999	Round 2	Year 2
120479602003107	0336	210336	JNGSFLU0	30.54611	-83.207607	Round 2	Year 2
120231109042021	0336	210336	FTWHFLU0	29.984261	-82.664923	Round 2	Year 2
120890504002070	0336	210336	HLRDFLU0	30.68279	-81.990988	Round 2	Year 2
120479602001079	0336	210336	JNGSFLU0	30.46155	-83.200151	Round 2	Year 2
121079502011000	0336	210336	FLRHFLU0	29.71445	-81.860701	Round 2	Year 2
121219705003025	0336	210336	WLBRFLPO	30.158029	-82.906806	Round 2	Year 2
120679602001050	0336	210336	MAYOFLPO	30.069412	-83.113198	Round 2	Year 2
120010018011000	0336	210336	ALCHFLU0	29.839793	-82.462233	Round 2	Year 2
120679602001042	0336	210336	MAYOFLU0	30.088774	-83.226404	Round 2	Year 2
121219703024027	0336	210336	LRVFLPO	30.187446	-83.164552	Round 2	Year 2
121219705003049	0336	210336	WLBRFLPO	30.174166	-82.89676	Round 2	Year 2
120070003005239	0336	210336	BRKRFLU0	29.94884	-82.304861	Round 2	Year 2
121219705001009	0336	210336	WLBRFLU1	30.296514	-82.809111	Round 2	Year 2
120070003005095	0336	210336	BRKRFLU0	29.937065	-82.29713	Round 2	Year 2
120479602001000	0336	210336	JNGSFLU0	30.54902	-83.089531	Round 2	Year 2
120890504002045	0336	210336	HLRDFLU0	30.735858	-81.989166	Round 2	Year 2

Please use this tab to report Geocoded Information.

Census block information (Federal Information Processing Standard (FIPS) code)	NECA assigned operating company code (OCN)	Study Area Code (SAC)	Common Language Location Identifier (CLLI) code	Latitude (to six decimal places)	Longitude (to six decimal places)	CAF Phase I - Round 1 or Round 2	Indicating whether you are reporting Year 2 or Year 3 (please report each year separately)
120479602003100	0336	210336	JNGSFLU0	30.559456	-83.094365	Round 2	Year 2
121219703023023	0336	210336	LVOKFLU0	30.260853	-83.114827	Round 2	Year 2
120479602002073	0336	210336	JNGSFLXA	30.585364	-83.089848	Round 2	Year 2
120231109042050	0336	210336	FTWHFLU1	29.967137	-82.717037	Round 2	Year 2
121219705001065	0336	210336	WLBRFLXA	30.25811	-82.819216	Round 2	Year 2
120010018062092	0336	210336	ALCHFLU0	29.763593	-82.559323	Round 2	Year 2
121219703023022	0336	210336	LVOKFLU0	30.260703	-83.131406	Round 2	Year 2
120479602003116	0336	210336	JNGSFLU0	30.503457	-83.234179	Round 2	Year 2
120890504001059	0336	210336	HLRDFLU1	30.77706	-81.925911	Round 2	Year 2
120890504002045	0336	210336	HLRDFLU0	30.726748	-81.984467	Round 2	Year 2
120679601002018	0336	210336	MAYOFLPO	30.140836	-83.228743	Round 2	Year 2
121079502023020	0336	210336	FLRHFLPO	29.771561	-81.888312	Round 2	Year 2
121219705001009	0336	210336	WLBRFLU1	30.306798	-82.807012	Round 2	Year 2
120679602002022	0336	210336	MAYOFLPO	30.097341	-83.236806	Round 2	Year 2
121079502013016	0336	210336	FLRHFLU0	29.70421	-81.863031	Round 2	Year 2
121079502013082	0336	210336	FLRHFLU0	29.685599	-81.850938	Round 2	Year 2
120010018014067	0336	210336	ALCHFLU0	29.843022	-82.470038	Round 2	Year 2
121219706001000	0336	210336	WLBRFLU0	30.088277	-82.828721	Round 2	Year 2
121219703023022	0336	210336	LRVFLU0	30.246359	-83.132648	Round 2	Year 2
121219703023032	0336	210336	LRVFLU0	30.243831	-83.114161	Round 2	Year 2
121219701001000	0336	210336	LVOKFLPO	30.35565	-82.891287	Round 2	Year 2
121219701001000	0336	210336	LVOKFLU0	30.332973	-82.853478	Round 2	Year 2
121219705003025	0336	210336	WLBRFLPO	30.154547	-82.905509	Round 2	Year 2
121219703024027	0336	210336	LRVFLU0	30.180667	-83.147652	Round 2	Year 2
121219705001062	0336	210336	WLBRFLU0	30.279222	-82.848902	Round 2	Year 2
121219705001058	0336	210336	WLBRFLPO	30.248249	-82.873714	Round 2	Year 2
121219703024002	0336	210336	LRVFLU0	30.204651	-83.181352	Round 2	Year 2
120679602003151	0336	210336	MAYOFLU0	29.923604	-83.272107	Round 2	Year 2
121079502011000	0336	210336	FLRHFLU0	29.731346	-81.863014	Round 2	Year 2
121219705002028	0336	210336	WLBRFLPO	30.222374	-82.840813	Round 2	Year 2
120679601002121	0336	210336	MAYOFLU1	30.092292	-83.190212	Round 2	Year 2
120479602002073	0336	210336	JNGSFLU0	30.574668	-83.073775	Round 2	Year 2
121219705003025	0336	210336	WLBRFLPO	30.152796	-82.903809	Round 2	Year 2
120479602003065	0336	210336	JNGSFLU0	30.556766	-83.197854	Round 2	Year 2
121219705002028	0336	210336	WLBRFLXA	30.217276	-82.825998	Round 2	Year 2
121219703024002	0336	210336	LRVFLU0	30.208177	-83.181321	Round 2	Year 2
121219703023033	0336	210336	LRVFLU0	30.225439	-83.114479	Round 2	Year 2
121219705003025	0336	210336	WLBRFLPO	30.154378	-82.904722	Round 2	Year 2
121079502013113	0336	210336	FLRHFLU0	29.685969	-81.861582	Round 2	Year 2
121219703023022	0336	210336	LVOKFLU0	30.260815	-83.124647	Round 2	Year 2
120010018062104	0336	210336	HGSPFLU0	29.741903	-82.59457	Round 2	Year 2

Please use this tab to report Geocoded Information.

Census block information (Federal Information Processing Standard (FIPS) code)	NECA assigned operating company code (OCN)	Study Area Code (SAC)	Common Language Location Identifier (CLLI) code	Latitude (to six decimal places)	Longitude (to six decimal places)	CAF Phase I - Round 1 or Round 2	Indicating whether you are reporting Year 2 or Year 3 (please report each year separately)
121219703023058	0336	210336	LRVFLU0	30.202343	-83.14432	Round 2	Year 2
121079502023020	0336	210336	FLRHFLXA	29.738633	-81.879679	Round 2	Year 2
120679601002065	0336	210336	MAYOFLPO	30.143893	-83.246818	Round 2	Year 2
121079502013064	0336	210336	FLRHFLU0	29.698702	-81.852344	Round 2	Year 2
121079502023020	0336	210336	FLRHFLU0	29.736394	-81.850069	Round 2	Year 2
120679602001043	0336	210336	MAYOFLU0	30.055319	-83.1061	Round 2	Year 2
121219703023058	0336	210336	LRVFLU0	30.202479	-83.140512	Round 2	Year 2
121219703023058	0336	210336	LRVFLU0	30.194218	-83.139506	Round 2	Year 2
121219706001000	0336	210336	BRFRFLU0	30.070829	-82.819828	Round 2	Year 2
121079502011036	0336	210336	FLRHFLU0	29.696207	-81.857755	Round 2	Year 2
120070003005104	0336	210336	BRKRFLU0	29.950837	-82.303336	Round 2	Year 2
120479601003012	0336	210336	JNGSFLPO	30.596022	-83.043213	Round 2	Year 2
120479602002073	0336	210336	JNGSFLPO	30.554315	-83.052875	Round 2	Year 2
121219705001058	0336	210336	WLBRFLPO	30.262609	-82.873736	Round 2	Year 2
120479602003106	0336	210336	JNGSFLU0	30.529326	-83.215589	Round 2	Year 2
120010018062092	0336	210336	ALCHFLU0	29.743708	-82.557337	Round 2	Year 2
120479602003086	0336	210336	JNGSFLU0	30.538793	-83.192863	Round 2	Year 2
121219701001000	0336	210336	LVOKFLPO	30.362516	-82.889459	Round 2	Year 2
120890504001053	0336	210336	HLRDFLU1	30.793375	-81.92475	Round 2	Year 2
121219703024000	0336	210336	LRVFLPO	30.237548	-83.164857	Round 2	Year 2
121079502011000	0336	210336	FLRHFLXA	29.72833	-81.871102	Round 2	Year 2
121219705004025	0336	210336	LRVFLU0	30.12661	-83.037819	Round 2	Year 2
121219705004034	0336	210336	LRVFLU0	30.119141	-83.047616	Round 2	Year 2
121219705001016	0336	210336	WLBRFLU1	30.294036	-82.807271	Round 2	Year 2
120231109042021	0336	210336	FTWHFLU0	29.97862	-82.676831	Round 2	Year 2
121219705001058	0336	210336	WLBRFLPO	30.248396	-82.869539	Round 2	Year 2
120479602003100	0336	210336	JNGSFLU0	30.55839	-83.098361	Round 2	Year 2
121219705003025	0336	210336	WLBRFLPO	30.157717	-82.909394	Round 2	Year 2
120890504002070	0336	210336	HLRDFLU0	30.697747	-82.002281	Round 2	Year 2
121219701001019	0336	210336	WLBRFLU1	30.321572	-82.820574	Round 2	Year 2
121219701001000	0336	210336	LVOKFLU0	30.339725	-82.842314	Round 2	Year 2
121219706001000	0336	210336	WLBRFLU0	30.079007	-82.825808	Round 2	Year 2
121219701001101	0336	210336	WLBRFLU1	30.319747	-82.819639	Round 2	Year 2
121219705004024	0336	210336	LRVFLU0	30.130284	-83.056325	Round 2	Year 2
120479602001000	0336	210336	JNGSFLU0	30.554241	-83.086739	Round 2	Year 2
121219703024024	0336	210336	LRVFLU0	30.202281	-83.169659	Round 2	Year 2
121079502013044	0336	210336	FLRHFLU0	29.70077	-81.848701	Round 2	Year 2
121219703023022	0336	210336	LVOKFLU0	30.260703	-83.12955	Round 2	Year 2
120479602003065	0336	210336	JNGSFLPO	30.566591	-83.196181	Round 2	Year 2
121219703023022	0336	210336	LVOKFLU0	30.260815	-83.127237	Round 2	Year 2
121219705002144	0336	210336	WLBRFLU0	30.082387	-82.804782	Round 2	Year 2

Please use this tab to report Geocoded Information.

Census block information (Federal Information Processing Standard (FIPS) code)	NECA assigned operating company code (OCN)	Study Area Code (SAC)	Common Language Location Identifier (CLLI) code	Latitude (to six decimal places)	Longitude (to six decimal places)	CAF Phase I - Round 1 or Round 2	Indicating whether you are reporting Year 2 or Year 3 (please report each year separately)
120479601003013	0336	210336	JNGSFLU0	30.57365	-83.022411	Round 2	Year 2
120231109042065	0336	210336	FTWHFLU1	29.94289	-82.698651	Round 2	Year 2
120679602001171	0336	210336	MAYOFLP0	30.027532	-83.089911	Round 2	Year 2
120890504002070	0336	210336	HLRDFLRA	30.709462	-82.015209	Round 2	Year 2
120890504002045	0336	210336	HLRDFLU0	30.745053	-81.985862	Round 2	Year 2
121219705003025	0336	210336	WLBRFLP0	30.162021	-82.910653	Round 2	Year 2
120679601002071	0336	210336	MAYOFLP0	30.151862	-83.248158	Round 2	Year 2
121219705001065	0336	210336	WLBRFLXA	30.257498	-82.819219	Round 2	Year 2
121219703023056	0336	210336	LRVFLU0	30.22803	-83.148089	Round 2	Year 2
120890504001053	0336	210336	HLRDFLU1	30.802725	-81.923004	Round 2	Year 2
120231109042021	0336	210336	FTWHFLU0	29.983985	-82.678814	Round 2	Year 2
120070003005102	0336	210336	BRKRFLU0	29.930925	-82.309036	Round 2	Year 2
121219703023022	0336	210336	LRVFLU0	30.246497	-83.124811	Round 2	Year 2
121219701001000	0336	210336	LVOKFLU0	30.339603	-82.845123	Round 2	Year 2
121219705001067	0336	210336	WLBRFLP0	30.2709	-82.794793	Round 2	Year 2
120479602001072	0336	210336	JNGSFLU0	30.47594	-83.207881	Round 2	Year 2
121219703024020	0336	210336	DWPKFLP0	30.20228	-83.211686	Round 2	Year 2
121219703023058	0336	210336	LRVFLU0	30.195157	-83.139519	Round 2	Year 2
120679602001040	0336	210336	MAYOFLU0	30.052234	-83.095176	Round 2	Year 2
120479602003107	0336	210336	JNGSFLP0	30.54611	-83.207607	Round 2	Year 2
120479602003100	0336	210336	JNGSFLU0	30.557427	-83.09924	Round 2	Year 2
120679602001027	0336	210336	MAYOFLU0	30.059977	-83.079575	Round 2	Year 2
120679602003466	0336	210336	MAYOFLU0	29.924779	-83.294022	Round 2	Year 2
120679602001013	0336	210336	MAYOFLP0	30.078927	-83.11457	Round 2	Year 2
120010018062102	0336	210336	HGSPFLP0	29.74976	-82.590798	Round 2	Year 2
121219705001058	0336	210336	WLBRFLXA	30.2339	-82.82084	Round 2	Year 2
121219705002126	0336	210336	WLBRFLU0	30.092862	-82.81099	Round 2	Year 2
120479602003084	0336	210336	JNGSFLU0	30.558545	-83.193102	Round 2	Year 2
121219705001016	0336	210336	WLBRFLU1	30.292591	-82.819562	Round 2	Year 2
121219703023056	0336	210336	LRVFLU0	30.22625	-83.148079	Round 2	Year 2
121219705002028	0336	210336	BRFRFLU0	30.192757	-82.84926	Round 2	Year 2
121219701001000	0336	210336	LVOKFLP0	30.36007	-82.88935	Round 2	Year 2
121219703023023	0336	210336	LRVFLU0	30.246527	-83.1136	Round 2	Year 2
121219701001000	0336	210336	LVOKFLP0	30.371757	-82.915131	Round 2	Year 2
120070003005095	0336	210336	BRKRFLU0	29.93581	-82.301561	Round 2	Year 2
120479602001072	0336	210336	JNGSFLU0	30.48007	-83.20744	Round 2	Year 2
121219703023058	0336	210336	LRVFLU0	30.191642	-83.147461	Round 2	Year 2
121219703024024	0336	210336	LRVFLP0	30.187853	-83.178698	Round 2	Year 2
120679602001042	0336	210336	MAYOFLU0	30.042474	-83.103916	Round 2	Year 2
120479602003107	0336	210336	JNGSFLP0	30.55763	-83.224854	Round 2	Year 2
120479602003083	0336	210336	JNGSFLP0	30.550341	-83.191766	Round 2	Year 2

Please use this tab to report Geocoded Information.

Census block information (Federal Information Processing Standard (FIPS) code)	NECA assigned operating company code (OCN)	Study Area Code (SAC)	Common Language Location Identifier (CLLI) code	Latitude (to six decimal places)	Longitude (to six decimal places)	CAF Phase I - Round 1 or Round 2	Indicating whether you are reporting Year 2 or Year 3 (please report each year separately)
121219703024020	0336	210336	LRVFLU0	30.202442	-83.199074	Round 2	Year 2
120479602003065	0336	210336	JNGSFLP0	30.569713	-83.23566	Round 2	Year 2
120679601002107	0336	210336	MAYOFLP0	30.109837	-83.228396	Round 2	Year 2
120479602001070	0336	210336	JNGSFLU0	30.468745	-83.195079	Round 2	Year 2
120679602001022	0336	210336	MAYOFLU0	30.071469	-83.091306	Round 2	Year 2
121219705001065	0336	210336	WLBFRFLP0	30.266632	-82.82676	Round 2	Year 2
121219705002147	0336	210336	WLBFRFLU0	30.085127	-82.811383	Round 2	Year 2
120010019072120	0336	210336	WALDFLU0	29.72087	-82.144691	Round 2	Year 2
121079502013234	0336	210336	INTRFLP0	29.67354	-81.852951	Round 2	Year 2
121219705002002	0336	210336	LVOKFLBE	30.244541	-82.872111	Round 2	Year 2
121219705004032	0336	210336	LRVFLU0	30.104792	-83.062891	Round 2	Year 2
120231109042065	0336	210336	FTWHFLU1	29.9372	-82.685991	Round 2	Year 2
120231109042009	0336	210336	FTWHFLU0	29.987577	-82.697162	Round 2	Year 2
120231109042065	0336	210336	FTWHFLU1	29.939932	-82.699922	Round 2	Year 2
121219705002126	0336	210336	WLBFRFLU0	30.094098	-82.812991	Round 2	Year 2
120010018062104	0336	210336	HGSPFLU0	29.731875	-82.592366	Round 2	Year 2
121219703024023	0336	210336	LRVFLU0	30.202183	-83.193004	Round 2	Year 2
121219703023032	0336	210336	LRVFLU0	30.232644	-83.114183	Round 2	Year 2
121079502013099	0336	210336	FLRHFLU0	29.69146	-81.857911	Round 2	Year 2
120479602003065	0336	210336	JNGSFLP0	30.561772	-83.197783	Round 2	Year 2
120479602003111	0336	210336	JNGSFLU0	30.528486	-83.215831	Round 2	Year 2
120231109042052	0336	210336	FTWHFLU1	29.9695	-82.716991	Round 2	Year 2
120231109042065	0336	210336	FTWHFLU1	29.9331	-82.66477	Round 2	Year 2
121219701001000	0336	210336	LVOKFLU0	30.349604	-82.853291	Round 2	Year 2
121219705002144	0336	210336	WLBFRFLP0	30.073917	-82.800274	Round 2	Year 2
121079502013062	0336	210336	FLRHFLU0	29.692485	-81.85329	Round 2	Year 2
121219703024027	0336	210336	LRVFLP0	30.187528	-83.164235	Round 2	Year 2
121079502023020	0336	210336	FLRHFLP0	29.773977	-81.888139	Round 2	Year 2
120070003005122	0336	210336	BRKRFLU0	29.92814	-82.303015	Round 2	Year 2
121219703023025	0336	210336	LVOKFLU0	30.257075	-83.081009	Round 2	Year 2
121219705002152	0336	210336	WLBFRFLU0	30.075537	-82.819572	Round 2	Year 2
120679601002071	0336	210336	MAYOFLP0	30.151291	-83.246432	Round 2	Year 2
120479602003065	0336	210336	JNGSFLU0	30.579002	-83.211315	Round 2	Year 2
121219705004024	0336	210336	LRVFLU0	30.130297	-83.04743	Round 2	Year 2
121219705002002	0336	210336	LVOKFLBE	30.244541	-82.872111	Round 2	Year 2
121219705002147	0336	210336	WLBFRFLU0	30.086924	-82.810914	Round 2	Year 2
120010019071055	0336	210336	WALDFLU0	29.724127	-82.139802	Round 2	Year 2
120679601002066	0336	210336	MAYOFLP0	30.122448	-83.237423	Round 2	Year 2
121219705001018	0336	210336	WLBFRFLU1	30.298791	-82.816999	Round 2	Year 2
120010018014067	0336	210336	ALCHFLU0	29.84309	-82.469895	Round 2	Year 2
121219703011095	0336	210336	LRVFLU0	30.132769	-83.070803	Round 2	Year 2

Please use this tab to report Geocoded Information.

Census block information (Federal Information Processing Standard (FIPS) code)	NECA assigned operating company code (OCN)	Study Area Code (SAC)	Common Language Location Identifier (CLLI) code	Latitude (to six decimal places)	Longitude (to six decimal places)	CAF Phase I - Round 1 or Round 2	Indicating whether you are reporting Year 2 or Year 3 (please report each year separately)
120010018014067	0336	210336	ALCHFLU0	29.843022	-82.470038	Round 2	Year 2
120890504002070	0336	210336	HLRDFLU0	30.69792	-82.001969	Round 2	Year 2
121219703024002	0336	210336	DWPKFLPO	30.222233	-83.196281	Round 2	Year 2
120231109042050	0336	210336	FTWHFLU1	29.959979	-82.720467	Round 2	Year 2
121219703023038	0336	210336	LRVFLPO	30.222511	-83.164481	Round 2	Year 2
120679602003466	0336	210336	MAYOFLU0	29.928267	-83.280439	Round 2	Year 2
121079502011036	0336	210336	FLRHFLU0	29.69307	-81.858731	Round 2	Year 2
120479602002086	0336	210336	JSPRFLU1	30.542354	-83.052871	Round 2	Year 2
120231109042065	0336	210336	FTWHFLU1	29.94102	-82.697351	Round 2	Year 2
121079502013113	0336	210336	FLRHFLU0	29.686266	-81.861582	Round 2	Year 2
121219703023045	0336	210336	LRVFLPO	30.219631	-83.093397	Round 2	Year 2
120479602003065	0336	210336	JNGSFLU0	30.56778	-83.212301	Round 2	Year 2
121079502011000	0336	210336	FLRHFLU0	29.71585	-81.859801	Round 2	Year 2
121219705001009	0336	210336	WLBFLU1	30.297784	-82.801154	Round 2	Year 2
120890504002070	0336	210336	HLRDFLU0	30.694635	-81.995522	Round 2	Year 2
121219701001000	0336	210336	LVOKFLU0	30.339717	-82.8428	Round 2	Year 2
120010018062104	0336	210336	HGSPFLU0	29.727567	-82.5989	Round 2	Year 2
120479602003065	0336	210336	JNGSFLU0	30.571887	-83.214833	Round 2	Year 2
120890504001059	0336	210336	HLRDFLU1	30.766971	-81.922954	Round 2	Year 2
121219703023056	0336	210336	LRVFLU0	30.22803	-83.147771	Round 2	Year 2
120479602003065	0336	210336	JNGSFLPO	30.5613	-83.228886	Round 2	Year 2
121079502023020	0336	210336	FLRHFLPO	29.777806	-81.888144	Round 2	Year 2
120010018062104	0336	210336	HGSPFLU0	29.74105	-82.600411	Round 2	Year 2
120890504001053	0336	210336	HLRDFLU1	30.798198	-81.929636	Round 2	Year 2
120479602003086	0336	210336	JNGSFLU0	30.521581	-83.193695	Round 2	Year 2
120479602003084	0336	210336	JNGSFLU0	30.55102	-83.192031	Round 2	Year 2
120010019071024	0336	210336	WALDFLU0	29.759834	-82.111241	Round 2	Year 2
121219705001062	0336	210336	WLBFLPO	30.270547	-82.828494	Round 2	Year 2
121079502013232	0336	210336	INTRFLPO	29.673829	-81.853787	Round 2	Year 2
120679602001013	0336	210336	MAYOFLU0	30.095956	-83.12177	Round 2	Year 2
121219705002126	0336	210336	WLBFLU0	30.090493	-82.81341	Round 2	Year 2
121219705001058	0336	210336	WLBFLU0	30.262503	-82.873263	Round 2	Year 2
121219705003023	0336	210336	WLBFLPO	30.162753	-82.899077	Round 2	Year 2
121219703023045	0336	210336	LRVFLU0	30.211806	-83.114439	Round 2	Year 2
121219705002152	0336	210336	WLBFLU0	30.079514	-82.819618	Round 2	Year 2
121219703024036	0336	210336	LRVFLU0	30.181261	-83.197798	Round 2	Year 2
120010018014057	0336	210336	ALCHFLU1	29.880046	-82.473567	Round 2	Year 2
120479602003061	0336	210336	JNGSFLPO	30.567977	-83.196341	Round 2	Year 2
120010018014067	0336	210336	ALCHFLU0	29.847226	-82.458001	Round 2	Year 2
120010019071055	0336	210336	WALDFLU0	29.724147	-82.138498	Round 2	Year 2
120010018014067	0336	210336	ALCHFLU0	29.850253	-82.457493	Round 2	Year 2

Please use this tab to report Geocoded Information.

Census block information (Federal Information Processing Standard (FIPS) code)	NECA assigned operating company code (OCN)	Study Area Code (SAC)	Common Language Location Identifier (CLLI) code	Latitude (to six decimal places)	Longitude (to six decimal places)	CAF Phase I - Round 1 or Round 2	Indicating whether you are reporting Year 2 or Year 3 (please report each year separately)
120479602003100	0336	210336	JNGSFLU0	30.555778	-83.097684	Round 2	Year 2
120010018011000	0336	210336	ALCHFLU0	29.838535	-82.459835	Round 2	Year 2
120479602002086	0336	210336	JSPRFLU1	30.522715	-83.054786	Round 2	Year 2
120010018062104	0336	210336	HGSPFLU0	29.73056	-82.606301	Round 2	Year 2
121219706001000	0336	210336	WLBRFLU0	30.083591	-82.819975	Round 2	Year 2
120479602002065	0336	210336	JNGSFLU0	30.557699	-83.067068	Round 2	Year 2
120479602003061	0336	210336	JNGSFLU0	30.573857	-83.207492	Round 2	Year 2
120890504001060	0336	210336	HLRDFLU1	30.783973	-81.921301	Round 2	Year 2
121219703023054	0336	210336	LRVFLU0	30.216368	-83.147714	Round 2	Year 2
120679602001043	0336	210336	MAYOFLU0	30.055811	-83.106048	Round 2	Year 2
121219703011095	0336	210336	LRVFLU0	30.129932	-83.080169	Round 2	Year 2
120070003005021	0336	210336	BRKRFLU0	29.955253	-82.287769	Round 2	Year 2
120479602003086	0336	210336	JNGSFLU0	30.53954	-83.191891	Round 2	Year 2
120479602003106	0336	210336	JNGSFLU0	30.523	-83.214053	Round 2	Year 2
121219705002028	0336	210336	WLBRFLPO	30.221042	-82.840447	Round 2	Year 2
120010018062092	0336	210336	ALCHFLPO	29.749313	-82.583886	Round 2	Year 2
121219703024020	0336	210336	DWPKFLU1	30.210916	-83.21493	Round 2	Year 2
120231109042065	0336	210336	FTWHFLU2	29.93069	-82.682801	Round 2	Year 2
120010018062104	0336	210336	HGSPFLU0	29.741913	-82.59987	Round 2	Year 2
121219703023045	0336	210336	LRVFLU0	30.22564	-83.114161	Round 2	Year 2
120479602002072	0336	210336	JNGSFLU0	30.558641	-83.067821	Round 2	Year 2
120010019071024	0336	210336	WALDFLU0	29.76208	-82.116751	Round 2	Year 2
121219703011096	0336	210336	LRVFLU0	30.144503	-83.078169	Round 2	Year 2
120231109042055	0336	210336	FTWHFLU1	29.977586	-82.750881	Round 2	Year 2
121079502013115	0336	210336	FLRHFLU0	29.68592	-81.86358	Round 2	Year 2
120010019071055	0336	210336	WALDFLU0	29.724137	-82.138821	Round 2	Year 2
121219705003047	0336	210336	WLBRFLPO	30.158794	-82.898788	Round 2	Year 2
120479602002073	0336	210336	JNGSFLU0	30.575975	-83.077268	Round 2	Year 2
120010019072120	0336	210336	WALDFLU0	29.716765	-82.147213	Round 2	Year 2
121219705001058	0336	210336	WLBRFLU0	30.258097	-82.854963	Round 2	Year 2
120679602001013	0336	210336	MAYOFLU0	30.081433	-83.096279	Round 2	Year 2
120479602003065	0336	210336	JNGSFLPO	30.561723	-83.210036	Round 2	Year 2
121219705002028	0336	210336	WLBRFLU0	30.197053	-82.856836	Round 2	Year 2
121219705002126	0336	210336	WLBRFLU0	30.094093	-82.813136	Round 2	Year 2
120010019072120	0336	210336	WALDFLU0	29.720132	-82.145902	Round 2	Year 2
120679601002121	0336	210336	MAYOFLU1	30.094759	-83.190573	Round 2	Year 2
121219703023033	0336	210336	LRVFLU0	30.224607	-83.11432	Round 2	Year 2
120010018014067	0336	210336	ALCHFLU0	29.851519	-82.457161	Round 2	Year 2
121219706001000	0336	210336	WLBRFLU0	30.086527	-82.820008	Round 2	Year 2
120010018014067	0336	210336	ALCHFLU0	29.84898	-82.457748	Round 2	Year 2
121219703024000	0336	210336	LRVFLU0	30.204892	-83.164671	Round 2	Year 2

Please use this tab to report Geocoded Information.

Census block information (Federal Information Processing Standard (FIPS) code)	NECA assigned operating company code (OCN)	Study Area Code (SAC)	Common Language Location Identifier (CLLI) code	Latitude (to six decimal places)	Longitude (to six decimal places)	CAF Phase I - Round 1 or Round 2	Indicating whether you are reporting Year 2 or Year 3 (please report each year separately)
121219705001019	0336	210336	WLBRFLU1	30.299899	-82.842695	Round 2	Year 2
120479602003065	0336	210336	JNGSFLU0	30.5716	-83.211881	Round 2	Year 2
120479602002086	0336	210336	JSPRFLU1	30.5308	-83.052961	Round 2	Year 2
120679602001054	0336	210336	MAYOFLU0	30.087686	-83.141312	Round 2	Year 2
121219705002144	0336	210336	WLBRFLP0	30.073907	-82.80169	Round 2	Year 2
121219705002002	0336	210336	LVOKFLBE	30.244701	-82.872504	Round 2	Year 2
120679602001013	0336	210336	MAYOFLU0	30.078179	-83.096576	Round 2	Year 2
120231109042055	0336	210336	FTWHFLU1	29.979532	-82.746508	Round 2	Year 2
120479602003107	0336	210336	JNGSFLP0	30.550145	-83.221693	Round 2	Year 2
121219703024027	0336	210336	LRVFLP0	30.173457	-83.15732	Round 2	Year 2
121219701001019	0336	210336	WLBRFLU1	30.318441	-82.81947	Round 2	Year 2
120010018062102	0336	210336	HGSPFLU0	29.742198	-82.591726	Round 2	Year 2
120231109042055	0336	210336	FTWHFLU1	29.98244	-82.746521	Round 2	Year 2
120479602003077	0336	210336	JNGSFLP0	30.567017	-83.245206	Round 2	Year 2
120479602002073	0336	210336	JNGSFLU0	30.57431	-83.074121	Round 2	Year 2
120231109042029	0336	210336	FTWHFLU0	29.984834	-82.687958	Round 2	Year 2
120890504002045	0336	210336	HLRDFLU0	30.740554	-81.988549	Round 2	Year 2
121219705002002	0336	210336	LVOKFLU0	30.243507	-82.868692	Round 2	Year 2
120010018062104	0336	210336	HGSPFLU0	29.740244	-82.607167	Round 2	Year 2
120479602003065	0336	210336	JNGSFLP0	30.563646	-83.211779	Round 2	Year 2
121219701001000	0336	210336	LVOKFLU0	30.339513	-82.85018	Round 2	Year 2
120479602003074	0336	210336	JNGSFLP0	30.581457	-83.22674	Round 2	Year 2
121079502013111	0336	210336	INTRFLU2	29.68606	-81.859051	Round 2	Year 2
120679601002107	0336	210336	MAYOFLP0	30.105267	-83.236191	Round 2	Year 2
121219706001000	0336	210336	BRFRFLU0	30.07012	-82.819818	Round 2	Year 2
120479602001072	0336	210336	JNGSFLU0	30.480446	-83.207418	Round 2	Year 2
121079502013132	0336	210336	INTRFLU2	29.685917	-81.873738	Round 2	Year 2
121219705003023	0336	210336	WLBRFLP0	30.165917	-82.905082	Round 2	Year 2
121079502013084	0336	210336	FLRHFLU0	29.68796	-81.849501	Round 2	Year 2
120010018062104	0336	210336	HGSPFLU0	29.741913	-82.598258	Round 2	Year 2
121219703024021	0336	210336	DWPKFLP0	30.202093	-83.211871	Round 2	Year 2
120010018062092	0336	210336	ALCHFLP0	29.756443	-82.584378	Round 2	Year 2
120479601003003	0336	210336	JNGSFLU0	30.596507	-83.010807	Round 2	Year 2
121219705002051	0336	210336	WLBRFLP0	30.162628	-82.891297	Round 2	Year 2
121219701001000	0336	210336	LVOKFLP0	30.361208	-82.889448	Round 2	Year 2
121219703024021	0336	210336	LRVFLU0	30.202166	-83.198727	Round 2	Year 2
121219703023033	0336	210336	LRVFLU0	30.246342	-83.12303	Round 2	Year 2
121079502013232	0336	210336	INTRFLP0	29.67662	-81.854371	Round 2	Year 2
121219703024024	0336	210336	LRVFLU0	30.202282	-83.169773	Round 2	Year 2
121219705002002	0336	210336	LVOKFLBE	30.244541	-82.872111	Round 2	Year 2
120890504001060	0336	210336	HLRDFLU1	30.784197	-81.918181	Round 2	Year 2

Please use this tab to report Geocoded Information.

Census block information (Federal Information Processing Standard (FIPS) code)	NECA assigned operating company code (OCN)	Study Area Code (SAC)	Common Language Location Identifier (CLLI) code	Latitude (to six decimal places)	Longitude (to six decimal places)	CAF Phase I - Round 1 or Round 2	Indicating whether you are reporting Year 2 or Year 3 (please report each year separately)
121079502013001	0336	210336	FLRHFLU0	29.711877	-81.855008	Round 2	Year 2
120231109042009	0336	210336	FTWHFLU0	29.98927	-82.690768	Round 2	Year 2
121219705002144	0336	210336	WLBRFLP0	30.076683	-82.807271	Round 2	Year 2
120479602002086	0336	210336	JNGSFLP0	30.553379	-83.06953	Round 2	Year 2
121219705004025	0336	210336	LRVFLU0	30.130142	-83.063092	Round 2	Year 2
121219705002028	0336	210336	WLBRFLXA	30.226188	-82.821779	Round 2	Year 2
121219703023023	0336	210336	LRVFLU0	30.246547	-83.106807	Round 2	Year 2
120890504002045	0336	210336	HLRDFLU0	30.75245	-81.984211	Round 2	Year 2
121219701001000	0336	210336	LVOKFLU1	30.393066	-82.933843	Round 2	Year 2
120890504002045	0336	210336	HLRDFLU0	30.74621	-81.985591	Round 2	Year 2
120890504001059	0336	210336	HLRDFLU1	30.769035	-81.923968	Round 2	Year 2
121219705004024	0336	210336	LRVFLU0	30.129755	-83.037679	Round 2	Year 2
120479602003107	0336	210336	JNGSFLP0	30.54611	-83.207607	Round 2	Year 2
120890504002045	0336	210336	HLRDFLU0	30.742273	-81.98809	Round 2	Year 2
121079502023020	0336	210336	FLRHFLU0	29.73003	-81.857308	Round 2	Year 2
121219703023032	0336	210336	LRVFLU0	30.246071	-83.114169	Round 2	Year 2
121079502023020	0336	210336	FLRHFLU1	29.778963	-81.853645	Round 2	Year 2
121219706001000	0336	210336	WLBRFLU0	30.086401	-82.820948	Round 2	Year 2
120479602003107	0336	210336	JNGSFLU0	30.54611	-83.207607	Round 2	Year 2
120890504002070	0336	210336	HLRDFLRA	30.716379	-82.008702	Round 2	Year 2
121219703023045	0336	210336	LRVFLU0	30.2317	-83.109893	Round 2	Year 2
121219705004032	0336	210336	LRVFLU0	30.104551	-83.062891	Round 2	Year 2
120890504002045	0336	210336	HLRDFLU0	30.740041	-81.986011	Round 2	Year 2
121219705004032	0336	210336	LRVFLU0	30.11111	-83.062921	Round 2	Year 2
120479602002073	0336	210336	JNGSFLU0	30.574062	-83.079776	Round 2	Year 2
120479602003065	0336	210336	JNGSFLU0	30.559429	-83.195531	Round 2	Year 2
121219703011094	0336	210336	LRVFLU0	30.12999	-83.06575	Round 2	Year 2
120010018014057	0336	210336	ALCHFLU0	29.856551	-82.45541	Round 2	Year 2
121219705002028	0336	210336	BRFRFLU0	30.192757	-82.84926	Round 2	Year 2
121219705002047	0336	210336	WLBRFLU0	30.183552	-82.87248	Round 2	Year 2
121219705004024	0336	210336	LRVFLU0	30.134319	-83.063005	Round 2	Year 2
121219703023022	0336	210336	LVOKFLU0	30.260703	-83.12955	Round 2	Year 2
121219703023054	0336	210336	LRVFLU0	30.20973	-83.147561	Round 2	Year 2
121219701001000	0336	210336	LVOKFLU0	30.346553	-82.888733	Round 2	Year 2
121219705001065	0336	210336	WLBRFLP0	30.270234	-82.832418	Round 2	Year 2
121219701001000	0336	210336	LVOKFLU0	30.350385	-82.853291	Round 2	Year 2
121219703023033	0336	210336	LRVFLU0	30.245582	-83.114483	Round 2	Year 2
121219705002144	0336	210336	WLBRFLP0	30.073947	-82.79822	Round 2	Year 2
120679602003151	0336	210336	MAYOFLU0	29.936179	-83.26732	Round 2	Year 2
120231109042055	0336	210336	FTWHFLU1	29.980903	-82.745704	Round 2	Year 2
121219706001002	0336	210336	BRFRFLU0	30.066698	-82.846705	Round 2	Year 2

Please use this tab to report Geocoded Information.

Census block information (Federal Information Processing Standard (FIPS) code)	NECA assigned operating company code (OCN)	Study Area Code (SAC)	Common Language Location Identifier (CLLI) code	Latitude (to six decimal places)	Longitude (to six decimal places)	CAF Phase I - Round 1 or Round 2	Indicating whether you are reporting Year 2 or Year 3 (please report each year separately)
120479602003061	0336	210336	JNGSFLP0	30.56705	-83.195591	Round 2	Year 2
121219701001000	0336	210336	LVOKFLU0	30.350197	-82.853291	Round 2	Year 2
120890504002045	0336	210336	HLRDFLU0	30.742619	-81.987835	Round 2	Year 2
121219701001019	0336	210336	WLBRFLU1	30.318441	-82.81947	Round 2	Year 2
120890504002070	0336	210336	HLRDFLRA	30.70972	-82.019974	Round 2	Year 2
121079502013125	0336	210336	FLRHFLU0	29.689553	-81.87072	Round 2	Year 2
121219705003047	0336	210336	WLBRFLP0	30.158891	-82.899977	Round 2	Year 2
120070003005104	0336	210336	BRKRFLU0	29.95093	-82.292043	Round 2	Year 2
121219705004024	0336	210336	LRVLFLU0	30.13619	-83.063202	Round 2	Year 2
121219705002123	0336	210336	WLBRFLU0	30.090855	-82.808138	Round 2	Year 2
120479602002073	0336	210336	JNGSFLU0	30.574062	-83.079776	Round 2	Year 2
121219705004024	0336	210336	LRVLFLU0	30.13436	-83.063014	Round 2	Year 2
120231109042021	0336	210336	FTWHFLU0	29.985967	-82.678784	Round 2	Year 2
120679602001054	0336	210336	MAYOFLXA	30.06621	-83.163171	Round 2	Year 2
121219705004024	0336	210336	LRVLFLU0	30.144451	-83.063384	Round 2	Year 2
120231109042050	0336	210336	FTWHFLU1	29.95867	-82.714341	Round 2	Year 2
120231109042050	0336	210336	FTWHFLU1	29.95889	-82.713081	Round 2	Year 2
120890504002045	0336	210336	HLRDFLU0	30.744205	-81.987637	Round 2	Year 2
121079502023020	0336	210336	FLRHFLU1	29.782262	-81.883639	Round 2	Year 2
120010018014057	0336	210336	ALCHFLU1	29.880065	-82.472116	Round 2	Year 2
121219703024023	0336	210336	LRVLFLP0	30.187934	-83.183901	Round 2	Year 2
120679602003151	0336	210336	MAYOFLU0	29.927693	-83.274856	Round 2	Year 2
121219703011096	0336	210336	LRVLFLU0	30.136189	-83.063519	Round 2	Year 2
121219703024024	0336	210336	LRVLFLU0	30.202229	-83.177442	Round 2	Year 2
121219705004025	0336	210336	LRVLFLU0	30.120937	-83.063021	Round 2	Year 2
121219705001016	0336	210336	WLBRFLU1	30.300346	-82.815634	Round 2	Year 2
121079502013128	0336	210336	INTRFLU0	29.689553	-81.87072	Round 2	Year 2
120479602003065	0336	210336	JNGSFLP0	30.562055	-83.204292	Round 2	Year 2
120010018062092	0336	210336	ALCHFLU0	29.766271	-82.564575	Round 2	Year 2
120010018062104	0336	210336	HGSPFLU0	29.741913	-82.599844	Round 2	Year 2
121219703011094	0336	210336	LVOKFLU0	30.129859	-83.088368	Round 2	Year 2
120479602003065	0336	210336	JNGSFLU0	30.575878	-83.210594	Round 2	Year 2
121219705004032	0336	210336	LRVLFLU0	30.104551	-83.062891	Round 2	Year 2
121219703023056	0336	210336	LRVLFLU0	30.231792	-83.137695	Round 2	Year 2
121219705003025	0336	210336	LVOKFLU0	30.162051	-82.911056	Round 2	Year 2
120679602003151	0336	210336	MAYOFLU0	29.923604	-83.272107	Round 2	Year 2
120679602001043	0336	210336	MAYOFLP0	30.057644	-83.112864	Round 2	Year 2
121219703024002	0336	210336	DWPKFLP0	30.21812	-83.198007	Round 2	Year 2
120231109042027	0336	210336	FTWHFLU0	29.985945	-82.693526	Round 2	Year 2
120890504002045	0336	210336	HLRDFLU0	30.748464	-81.98586	Round 2	Year 2
121219703024024	0336	210336	LRVLFLU0	30.202282	-83.169773	Round 2	Year 2

Please use this tab to report Geocoded Information.

Census block information (Federal Information Processing Standard (FIPS) code)	NECA assigned operating company code (OCN)	Study Area Code (SAC)	Common Language Location Identifier (CLLI) code	Latitude (to six decimal places)	Longitude (to six decimal places)	CAF Phase I - Round 1 or Round 2	Indicating whether you are reporting Year 2 or Year 3 (please report each year separately)
121079502011036	0336	210336	INTRFLU0	29.69621	-81.858421	Round 2	Year 2
120679602001190	0336	210336	MAYOFLP0	30.019015	-83.078407	Round 2	Year 2
121219705001031	0336	210336	WLBRFLU1	30.285118	-82.796944	Round 2	Year 2
121219701001000	0336	210336	LVOKFLP0	30.355657	-82.885247	Round 2	Year 2
120890504002045	0336	210336	HLRDFLU0	30.739172	-81.989148	Round 2	Year 2
120231109042021	0336	210336	FTWHFLU0	29.987709	-82.677776	Round 2	Year 2
121219703023032	0336	210336	LRVLFLU0	30.246263	-83.11017	Round 2	Year 2
120479602001000	0336	210336	JNGSFLU0	30.556962	-83.089242	Round 2	Year 2
121079502013110	0336	210336	INTRFLU2	29.68599	-81.858471	Round 2	Year 2
121219703011100	0336	210336	LRVLFLU0	30.095835	-83.063117	Round 2	Year 2
120479602002086	0336	210336	JSPRFLU1	30.526683	-83.059286	Round 2	Year 2
120231109042050	0336	210336	FTWHFLU1	29.958884	-82.712571	Round 2	Year 2
121219705003025	0336	210336	WLBRFLP0	30.158963	-82.903841	Round 2	Year 2
121079502023020	0336	210336	FLRHFLP0	29.762762	-81.880017	Round 2	Year 2
121219705002128	0336	210336	WLBRFLU0	30.090813	-82.819877	Round 2	Year 2
120231109042065	0336	210336	FTWHFLU1	29.938075	-82.697946	Round 2	Year 2
120890504002045	0336	210336	HLRDFLU0	30.753043	-81.98432	Round 2	Year 2
120070003005102	0336	210336	BRKRFLU0	29.950159	-82.294999	Round 2	Year 2
120070003005102	0336	210336	BRKRFLP0	29.930925	-82.309036	Round 2	Year 2
120890504002045	0336	210336	HLRDFLU0	30.75089	-81.984811	Round 2	Year 2
120479602001072	0336	210336	JNGSFLU0	30.486485	-83.207389	Round 2	Year 2
121079502013131	0336	210336	INTRFLU2	29.685643	-81.872768	Round 2	Year 2
120890504001043	0336	210336	HLRDFLU1	30.804097	-81.922651	Round 2	Year 2
121219703024002	0336	210336	DWPKFLP0	30.218231	-83.19801	Round 2	Year 2
120679601002107	0336	210336	MAYOFLP0	30.105267	-83.236191	Round 2	Year 2
121219703024036	0336	210336	LVOKFLU0	30.180657	-83.19374	Round 2	Year 2
120479602003107	0336	210336	JNGSFLU0	30.54611	-83.207607	Round 2	Year 2
120679602001004	0336	210336	MAYOFLU0	30.087171	-83.138792	Round 2	Year 2
121079502013048	0336	210336	FLRHFLU0	29.7004	-81.852871	Round 2	Year 2
121219705002002	0336	210336	LVOKFLBE	30.244541	-82.872111	Round 2	Year 2
120010018062104	0336	210336	HGSPFLU0	29.72785	-82.604021	Round 2	Year 2
120010018062092	0336	210336	ALCHFLU0	29.749414	-82.582371	Round 2	Year 2
121079502013131	0336	210336	INTRFLU2	29.68552	-81.871721	Round 2	Year 2
120679602001052	0336	210336	MAYOFLU0	30.083786	-83.138512	Round 2	Year 2
121079502013110	0336	210336	INTRFLU2	29.686123	-81.857919	Round 2	Year 2
121219705002002	0336	210336	LVOKFLBE	30.24457	-82.872212	Round 2	Year 2
120479602002073	0336	210336	JNGSFLP0	30.553605	-83.049744	Round 2	Year 2
120010018062092	0336	210336	ALCHFLU0	29.756596	-82.558503	Round 2	Year 2
121219705002051	0336	210336	WLBRFLP0	30.159426	-82.889961	Round 2	Year 2
120231109042009	0336	210336	FTWHFLU0	29.987582	-82.696767	Round 2	Year 2
121079502011036	0336	210336	FLRHFLU0	29.70081	-81.866281	Round 2	Year 2

Please use this tab to report Geocoded Information.

Census block information (Federal Information Processing Standard (FIPS) code)	NECA assigned operating company code (OCN)	Study Area Code (SAC)	Common Language Location Identifier (CLLI) code	Latitude (to six decimal places)	Longitude (to six decimal places)	CAF Phase I - Round 1 or Round 2	Indicating whether you are reporting Year 2 or Year 3 (please report each year separately)
121219703024020	0336	210336	DWPKFLP0	30.202407	-83.214855	Round 2	Year 2
121219703024036	0336	210336	LVOKFLU0	30.180657	-83.19374	Round 2	Year 2
121219705002028	0336	210336	WLBFLP0	30.189663	-82.867397	Round 2	Year 2
121079502013113	0336	210336	INTRFLU2	29.686487	-81.860907	Round 2	Year 2
120479602001077	0336	210336	JNGSFLU0	30.417866	-83.182431	Round 2	Year 2
121079502023030	0336	210336	FLRHFLU0	29.74582	-81.848911	Round 2	Year 2
121219703023045	0336	210336	LRVFLU0	30.231692	-83.110746	Round 2	Year 2
121079502011000	0336	210336	FLRHFLU0	29.731346	-81.863014	Round 2	Year 2
121219701001000	0336	210336	LVOKFLU0	30.350568	-82.891191	Round 2	Year 2
121079502013111	0336	210336	INTRFLU2	29.685825	-81.858881	Round 2	Year 2
120479602002086	0336	210336	JSPRFLU1	30.526612	-83.052714	Round 2	Year 2
120010018014057	0336	210336	ALCHFLU0	29.856551	-82.45541	Round 2	Year 2
121219706001000	0336	210336	BRFRFLU0	30.069012	-82.819709	Round 2	Year 2
121079502013084	0336	210336	FLRHFLU0	29.686152	-81.849756	Round 2	Year 2
121219701001000	0336	210336	LVOKFLP0	30.35657	-82.889506	Round 2	Year 2
120679602003151	0336	210336	MAYOFLU0	29.927683	-83.27485	Round 2	Year 2
121219703024002	0336	210336	DWPKFLP0	30.218757	-83.193951	Round 2	Year 2
120010018062104	0336	210336	HGSPFLU0	29.728668	-82.592372	Round 2	Year 2
120479602002073	0336	210336	JNGSFLXA	30.583534	-83.089492	Round 2	Year 2
120231109042050	0336	210336	FTWHFLU1	29.972251	-82.710073	Round 2	Year 2
121219705002147	0336	210336	WLBFLU0	30.085122	-82.811676	Round 2	Year 2
120231109042050	0336	210336	FTWHFLU1	29.95732	-82.713681	Round 2	Year 2
121079502013114	0336	210336	FLRHFLU0	29.685903	-81.862602	Round 2	Year 2
120479602001000	0336	210336	JNGSFLU0	30.552693	-83.089879	Round 2	Year 2
120231109042021	0336	210336	FTWHFLU0	29.97647	-82.683134	Round 2	Year 2
120479602003065	0336	210336	JNGSFLP0	30.558853	-83.205552	Round 2	Year 2
120231109042050	0336	210336	FTWHFLU1	29.959098	-82.71253	Round 2	Year 2
121219701001000	0336	210336	LVOKFLP0	30.35744	-82.889171	Round 2	Year 2
121219703011100	0336	210336	LRVFLU0	30.095874	-83.063118	Round 2	Year 2
121219705001009	0336	210336	WLBFLU1	30.295311	-82.807924	Round 2	Year 2
121079502013114	0336	210336	INTRFLU2	29.686028	-81.861898	Round 2	Year 2
120679602001191	0336	210336	MAYOFLP0	30.012333	-83.083502	Round 2	Year 2
120679602001088	0336	210336	MAYOFLU0	30.053397	-83.11504	Round 2	Year 2
120479602003107	0336	210336	JNGSFLP0	30.54611	-83.207607	Round 2	Year 2
121219701001019	0336	210336	WLBFLU1	30.320973	-82.819445	Round 2	Year 2
121219703024000	0336	210336	LRVFLP0	30.2461	-83.171326	Round 2	Year 2
120679602003466	0336	210336	MAYOFLU0	29.929613	-83.292039	Round 2	Year 2
121219705003025	0336	210336	WLBFLP0	30.14912	-82.901824	Round 2	Year 2
120679601002101	0336	210336	MAYOFLP0	30.12069	-83.227068	Round 2	Year 2
121219705003025	0336	210336	LVOKFLP0	30.146046	-82.920462	Round 2	Year 2
120010018062102	0336	210336	HGSPFLU0	29.742284	-82.591728	Round 2	Year 2

Please use this tab to report Geocoded Information.

Census block information (Federal Information Processing Standard (FIPS) code)	NECA assigned operating company code (OCN)	Study Area Code (SAC)	Common Language Location Identifier (CLLI) code	Latitude (to six decimal places)	Longitude (to six decimal places)	CAF Phase I - Round 1 or Round 2	Indicating whether you are reporting Year 2 or Year 3 (please report each year separately)
120890504002045	0336	210336	HLRDFLU0	30.74711	-81.985451	Round 2	Year 2
121219703024036	0336	210336	LRVLFU0	30.180542	-83.191338	Round 2	Year 2
120679602003055	0336	210336	MAYOFLU0	29.934239	-83.272899	Round 2	Year 2
121219703011094	0336	210336	LRVLFU0	30.130003	-83.07762	Round 2	Year 2
121219705003025	0336	210336	WLBFLP0	30.162051	-82.911056	Round 2	Year 2
120890504002045	0336	210336	HLRDFLU0	30.736036	-81.990059	Round 2	Year 2
120890504002070	0336	210336	HLRDFLRA	30.710995	-82.019358	Round 2	Year 2

**Instructions:** Please use this tab to report duplicated (if two or more locations have identical latitude and longitude coordinates) Geocoded information and provide an explanation for the duplication (e.g., two apartments that are vertically aligned).

Census block information (Federal Information Processing Standard (FIPS) code)	NECA assigned operating company code (OCN)	Study Area Code (SAC)	Common Language Location Identifier (CLI) code	Latitude (to six decimal places)	Longitude (to six decimal places)	CAF Phase 1 - Round 1 or Round 2	Indicating whether you are reporting Year 2 or Year 3 (please report each year separately)	Explanation
121079502013202	0336	210336	INTRFLPO	29.67917	-81.849981	Round 2	Year 2	Geocoding
121079502013082	0336	210336	INTRFLPO	29.685599	-81.850938	Round 2	Year 2	Geocoding
121079502013130	0336	210336	INTRFLU2	29.685917	-81.873738	Round 2	Year 2	Geocoding
121079502013111	0336	210336	INTRFLU2	29.686264	-81.859598	Round 2	Year 2	Geocoding
121079502013113	0336	210336	FLRHFLUO	29.686487	-81.860907	Round 2	Year 2	Geocoding
121079502013085	0336	210336	FLRHFLUO	29.687094	-81.847958	Round 2	Year 2	Geocoding
121079502011037	0336	210336	FLRHFLUO	29.689344	-81.874378	Round 2	Year 2	Geocoding
121079502013125	0336	210336	FLRHFLUO	29.689553	-81.87072	Round 2	Year 2	Geocoding
120010020001020	0336	210336	MLRSFLPO	29.692187	-82.128853	Round 2	Year 2	Business
121079502013060	0336	210336	FLRHFLUO	29.69265	-81.855276	Round 2	Year 2	Geocoding
121079502013041	0336	210336	FLRHFLUO	29.700178	-81.846388	Round 2	Year 2	Business
120010020001020	0336	210336	MLRSFLUO	29.700796	-82.101143	Round 2	Year 2	Geocoding
121079502013044	0336	210336	FLRHFLUO	29.7039	-81.848271	Round 2	Year 2	Geocoding
121079502013001	0336	210336	FLRHFLUO	29.711877	-81.85507	Round 2	Year 2	Business
12001002012013	0336	210336	ALCHFLUO	29.712747	-82.550738	Round 2	Year 2	Geocoding
120010022011004	0336	210336	ALCHFLUO	29.712757	-82.558459	Round 2	Year 2	Geocoding
120010019072119	0336	210336	WALDFLUO	29.713521	-82.153144	Round 2	Year 2	Geocoding
120010022012013	0336	210336	ALCHFLUO	29.715037	-82.550888	Round 2	Year 2	Geocoding
121079502013001	0336	210336	FLRHFLUO	29.715424	-81.853137	Round 2	Year 2	Business
120010022011004	0336	210336	ALCHFLUO	29.71752	-82.567381	Round 2	Year 2	Geocoding
120010019071063	0336	210336	MLRSFLPO	29.71892	-82.137792	Round 2	Year 2	Geocoding
121079502013009	0336	210336	FLRHFLU1	29.718972	-81.854534	Round 2	Year 2	Geocoding
120010022011004	0336	210336	ALCHFLRA	29.721801	-82.573679	Round 2	Year 2	Geocoding
120010019072112	0336	210336	WALDFLUO	29.723259	-82.143683	Round 2	Year 2	Geocoding
120010022011004	0336	210336	ALCHFLUO	29.724343	-82.569579	Round 2	Year 2	Geocoding
120010022011004	0336	210336	ALCHFLUO	29.725727	-82.569663	Round 2	Year 2	MDU
120010018063088	0336	210336	ALCHFLUO	29.727517	-82.5584	Round 2	Year 2	Geocoding
121079502011000	0336	210336	FLRHFLXA	29.72912	-81.871137	Round 2	Year 2	Geocoding
121079502011000	0336	210336	FLRHFLXA	29.72912	-81.871137	Round 2	Year 2	Geocoding
121079502011000	0336	210336	FLRHFLXA	29.731346	-81.863014	Round 2	Year 2	Geocoding
120010019071056	0336	210336	MLRSFLUO	29.735349	-82.105319	Round 2	Year 2	Business
121079502023020	0336	210336	FLRHFLUO	29.73845	-81.854411	Round 2	Year 2	Geocoding
121079502011000	0336	210336	FLRHFLXA	29.738633	-81.879674	Round 2	Year 2	Geocoding
120010018063088	0336	210336	ALCHFLUO	29.741793	-82.557076	Round 2	Year 2	Geocoding
120010018063071	0336	210336	ALCHFLUO	29.749253	-82.534236	Round 2	Year 2	Geocoding
120010018062102	0336	210336	HGSPFLPO	29.749546	-82.590788	Round 2	Year 2	Geocoding
120010018062102	0336	210336	HGSPFLUO	29.751774	-82.602023	Round 2	Year 2	Geocoding
120010018062092	0336	210336	HGSPFLUO	29.756443	-82.584378	Round 2	Year 2	Geocoding
120010019071023	0336	210336	WALDFLUO	29.756557	-82.116911	Round 2	Year 2	Geocoding
121079502023020	0336	210336	FLRHFLPO	29.757483	-81.881948	Round 2	Year 2	Geocoding
120010019071019	0336	210336	WALDFLUO	29.759381	-82.092026	Round 2	Year 2	Geocoding
120010019071008	0336	210336	WALDFLUO	29.759936	-82.092339	Round 2	Year 2	Geocoding
120010019071025	0336	210336	WALDFLUO	29.761423	-82.105755	Round 2	Year 2	Business
120010019071008	0336	210336	WALDFLUO	29.761571	-82.105432	Round 2	Year 2	Geocoding
120010019071007	0336	210336	WALDFLUO	29.76301	-82.106833	Round 2	Year 2	Geocoding

**Instructions:** Please use this tab to report duplicated (if two or more locations have identical latitude and longitude coordinates) Geocoded information and provide an explanation for the duplication (e.g., two apartments that are vertically aligned).

Census block information (Federal Information Processing Standard (FIPS) code)	NECA assigned operating company code (OCN)	Study Area Code (SAC)	Common Language Location Identifier (CLI) code	Latitude (to six decimal places)	Longitude (to six decimal places)	CAF Phase 1 - Round 1 or Round 2	Indicating whether you are reporting Year 2 or Year 3 (please report each year separately)	Explanation
120010019071007	0336	210336	WALDFLU0	29.76302	-82.106749	Round 2	Year 2	Geocoding
120010019071007	0336	210336	WALDFLU0	29.763258	-82.106972	Round 2	Year 2	Geocoding
120010019071007	0336	210336	WALDFLU0	29.763931	-82.107013	Round 2	Year 2	Geocoding
120010019071023	0336	210336	WALDFLU0	29.764101	-82.116932	Round 2	Year 2	Geocoding
120010019071007	0336	210336	WALDFLU0	29.764186	-82.104973	Round 2	Year 2	Geocoding
120010018141004	0336	210336	ALCHFLRB	29.76483	-82.411604	Round 2	Year 2	Business
120010018141004	0336	210336	ALCHFLRB	29.764899	-82.411596	Round 2	Year 2	Geocoding
120010018141004	0336	210336	ALCHFLRB	29.764933	-82.411591	Round 2	Year 2	Geocoding
120010019083034	0336	210336	ALCHFLU0	29.796658	-82.372354	Round 2	Year 2	Geocoding
120010018011013	0336	210336	ALCHFLU3	29.814777	-82.493899	Round 2	Year 2	Geocoding
120010018015058	0336	210336	ALCHFLU3	29.81753	-82.466891	Round 2	Year 2	Geocoding
120010018015058	0336	210336	ALCHFLU0	29.828922	-82.463839	Round 2	Year 2	Geocoding
120010019081000	0336	210336	BRKRFLU0	29.833441	-82.309229	Round 2	Year 2	Geocoding
120010018011018	0336	210336	ALCHFLU0	29.838535	-82.459835	Round 2	Year 2	Business
120010018014067	0336	210336	ALCHFLU0	29.843022	-82.470038	Round 2	Year 2	Geocoding
120010018014067	0336	210336	ALCHFLU0	29.84309	-82.469895	Round 2	Year 2	Geocoding
120010018014067	0336	210336	ALCHFLU0	29.84309	-82.469895	Round 2	Year 2	Geocoding
120010018014057	0336	210336	ALCHFLU0	29.856551	-82.45541	Round 2	Year 2	MDU
120010018015058	0336	210336	ALCHFLU0	29.857046	-82.455241	Round 2	Year 2	Geocoding
120679602003144	0336	210336	MAYOFLU0	29.900491	-83.262652	Round 2	Year 2	Business
120679602003460	0336	210336	MAYOFLU0	29.923604	-83.272107	Round 2	Year 2	Business
120679602003151	0336	210336	MAYOFLU0	29.927693	-83.274856	Round 2	Year 2	Geocoding
120070003005102	0336	210336	BRKRFLU0	29.930925	-82.309036	Round 2	Year 2	Geocoding
120231109042031	0336	210336	FTWHFLU1	29.933696	-82.657943	Round 2	Year 2	Geocoding
120679602003055	0336	210336	MAYOFLU0	29.934239	-83.272899	Round 2	Year 2	Geocoding
120231109042070	0336	210336	FTWHFLXA	29.934791	-82.729645	Round 2	Year 2	MDU
120231109042070	0336	210336	FTWHFLXA	29.936409	-82.733594	Round 2	Year 2	Geocoding
120231109042065	0336	210336	FTWHFLU1	29.93691	-82.685421	Round 2	Year 2	Geocoding
120231109042069	0336	210336	FTWHFLXA	29.937863	-82.71384	Round 2	Year 2	Business
120231109042069	0336	210336	FTWHFLXA	29.938894	-82.713808	Round 2	Year 2	Business
120231109042031	0336	210336	FTWHFLU0	29.939012	-82.666104	Round 2	Year 2	Geocoding
120231109042070	0336	210336	FTWHFLXA	29.940015	-82.727685	Round 2	Year 2	MDU
120231109042070	0336	210336	FTWHFLXA	29.940034	-82.7271	Round 2	Year 2	MDU
120231109042031	0336	210336	FTWHFLU0	29.944579	-82.663369	Round 2	Year 2	MDU
120231109042070	0336	210336	FTWHFLU2	29.94548	-82.744511	Round 2	Year 2	Geocoding
120231109042067	0336	210336	FTWHFLU1	29.953463	-82.710463	Round 2	Year 2	Business
120231109042070	0336	210336	FTWHFLU1	29.954567	-82.750121	Round 2	Year 2	MDU
120231109042031	0336	210336	FTWHFLU0	29.957054	-82.680795	Round 2	Year 2	MDU
120679602003227	0336	210336	MAYOFLP0	29.958147	-83.169993	Round 2	Year 2	Geocoding
120679602003188	0336	210336	MAYOFLP0	29.958527	-83.170836	Round 2	Year 2	Geocoding
120679602003188	0336	210336	MAYOFLP0	29.960103	-83.171102	Round 2	Year 2	Geocoding
120679602003227	0336	210336	MAYOFLP0	29.960644	-83.170598	Round 2	Year 2	Geocoding
120231109042024	0336	210336	FTWHFLU0	29.963287	-82.691431	Round 2	Year 2	MDU
120231109042031	0336	210336	FTWHFLU0	29.965656	-82.678888	Round 2	Year 2	Geocoding
120231109042070	0336	210336	FTWHFLU1	29.96607	-82.736184	Round 2	Year 2	Geocoding

**Instructions:** Please use this tab to report duplicated (if two or more locations have identical latitude and longitude coordinates) Geocoded information and provide an explanation for the duplication (e.g., two apartments that are vertically aligned).

Census block information (Federal Information Processing Standard (FIPS) code)	NECA assigned operating company code (OCN)	Study Area Code (SAC)	Common Language Location Identifier (CLI) code	Latitude (to six decimal places)	Longitude (to six decimal places)	CAF Phase 1 - Round 1 or Round 2	Indicating whether you are reporting Year 2 or Year 3 (please report each year separately)	Explanation
120231109042031	0336	210336	FTWHFLU0	29.977014	-82.67512	Round 2	Year 2	Geocoding
120231109042021	0336	210336	FTWHFLU0	29.977014	-82.67512	Round 2	Year 2	Geocoding
120231109042050	0336	210336	FTWHFLU1	29.977464	-82.710071	Round 2	Year 2	Geocoding
120231109042029	0336	210336	FTWHFLU0	29.98427	-82.691941	Round 2	Year 2	MDU
120231109042009	0336	210336	FTWHFLU0	29.987577	-82.697162	Round 2	Year 2	Geocoding
120231109042027	0336	210336	FTWHFLU0	29.987582	-82.696767	Round 2	Year 2	Geocoding
120231109042005	0336	210336	FTWHFLU0	29.996273	-82.69702	Round 2	Year 2	Geocoding
120231109042005	0336	210336	FTWHFLU0	29.998263	-82.688282	Round 2	Year 2	MDU
120231109042005	0336	210336	FTWHFLU0	29.999926	-82.689324	Round 2	Year 2	Geocoding
120679602001191	0336	210336	MAYOFLP0	30.012333	-83.083502	Round 2	Year 2	Geocoding
120679602001190	0336	210336	MAYOFLP0	30.019015	-83.078407	Round 2	Year 2	Business
120679602001040	0336	210336	MAYOFLU0	30.039027	-83.083187	Round 2	Year 2	Geocoding
120679602001229	0336	210336	MAYOFLXA	30.047454	-83.128475	Round 2	Year 2	Geocoding
120679602001038	0336	210336	MAYOFLU0	30.048053	-83.079368	Round 2	Year 2	Geocoding
120679602001027	0336	210336	MAYOFLU0	30.052409	-83.066868	Round 2	Year 2	Geocoding
120679602001229	0336	210336	MAYOFLXA	30.052965	-83.156136	Round 2	Year 2	Geocoding
120679602001229	0336	210336	MAYOFLXA	30.053003	-83.127897	Round 2	Year 2	Geocoding
120679602001088	0336	210336	MAYOFLU0	30.053295	-83.115445	Round 2	Year 2	Geocoding
120679602001034	0336	210336	MAYOFLU0	30.053355	-83.075111	Round 2	Year 2	Geocoding
121219706001002	0336	210336	BRFRFLU0	30.064295	-82.846682	Round 2	Year 2	Geocoding
121219706001052	0336	210336	BRFRFLU0	30.066634	-82.800376	Round 2	Year 2	Geocoding
121219706001000	0336	210336	BRFRFLU0	30.073563	-82.819868	Round 2	Year 2	Geocoding
121219706001052	0336	210336	BRFRFLU0	30.073633	-82.80169	Round 2	Year 2	Geocoding
121219706001052	0336	210336	BRFRFLU0	30.073673	-82.79822	Round 2	Year 2	Geocoding
121219706001052	0336	210336	WLBRFLP0	30.073957	-82.796532	Round 2	Year 2	Geocoding
121219706001002	0336	210336	BRFRFLU0	30.07481	-82.851268	Round 2	Year 2	Geocoding
120679602001027	0336	210336	MAYOFLU0	30.079919	-83.089101	Round 2	Year 2	Geocoding
120679602001027	0336	210336	MAYOFLU0	30.08104	-83.080364	Round 2	Year 2	Geocoding
120679602001027	0336	210336	MAYOFLU0	30.081068	-83.088812	Round 2	Year 2	Geocoding
121219705002138	0336	210336	WLBRFLU0	30.081471	-82.819958	Round 2	Year 2	Geocoding
121219705002138	0336	210336	WLBRFLU0	30.08174	-82.819958	Round 2	Year 2	Geocoding
120679602001013	0336	210336	MAYOFLU0	30.081859	-83.09082	Round 2	Year 2	Geocoding
121219705002138	0336	210336	WLBRFLU0	30.082275	-82.819961	Round 2	Year 2	Geocoding
120679602001013	0336	210336	MAYOFLU0	30.08321	-83.096219	Round 2	Year 2	Geocoding
121219705002140	0336	210336	WLBRFLU0	30.083512	-82.819974	Round 2	Year 2	Geocoding
120679602001013	0336	210336	MAYOFLP0	30.08575	-83.104739	Round 2	Year 2	Geocoding
120679602001013	0336	210336	MAYOFLP0	30.086319	-83.104706	Round 2	Year 2	Geocoding
120679601002110	0336	210336	MAYOFLXA	30.086849	-83.224155	Round 2	Year 2	Business
120679601002110	0336	210336	MAYOFLXA	30.087313	-83.224672	Round 2	Year 2	Business
120679601002110	0336	210336	MAYOFLP0	30.089204	-83.226916	Round 2	Year 2	MDU
120679601002121	0336	210336	MAYOFLU1	30.090266	-83.206907	Round 2	Year 2	Geocoding
120679601002107	0336	210336	MAYOFLU1	30.09086	-83.207088	Round 2	Year 2	Geocoding
120679601002107	0336	210336	MAYOFLU1	30.090941	-83.206962	Round 2	Year 2	Geocoding
120679601002107	0336	210336	MAYOFLU1	30.091586	-83.214597	Round 2	Year 2	MDU
120679601002107	0336	210336	MAYOFLU1	30.091641	-83.207098	Round 2	Year 2	Geocoding

**Instructions:** Please use this tab to report duplicated (if two or more locations have identical latitude and longitude coordinates) Geocoded information and provide an explanation for the duplication (e.g., two apartments that are vertically aligned).

Census block information (Federal Information Processing Standard (FIPS) code)	NECA assigned operating company code (OCN)	Study Area Code (SAC)	Common Language Location Identifier (CLI) code	Latitude (to six decimal places)	Longitude (to six decimal places)	CAF Phase 1 - Round 1 or Round 2	Indicating whether you are reporting Year 2 or Year 3 (please report each year separately)	Explanation
120679601002110	0336	210336	MAYOFLP0	30.093247	-83.226769	Round 2	Year 2	Geocoding
121219705002128	0336	210336	WLBRFLU0	30.093408	-82.844725	Round 2	Year 2	Geocoding
121219705002126	0336	210336	WLBRFLRA	30.093461	-82.816937	Round 2	Year 2	Geocoding
120679601002121	0336	210336	MAYOFLU1	30.095373	-83.207158	Round 2	Year 2	Geocoding
121219703011100	0336	210336	LRVLFLU0	30.096108	-83.063122	Round 2	Year 2	Business
121219703011100	0336	210336	LRVLFLU0	30.1008	-83.085695	Round 2	Year 2	Geocoding
120679602001038	0336	210336	MAYOFLU0	30.101172	-83.24153	Round 2	Year 2	Geocoding
121219705004032	0336	210336	LRVLFLU0	30.104551	-83.062891	Round 2	Year 2	Geocoding
120679601002107	0336	210336	MAYOFLP0	30.105267	-83.236191	Round 2	Year 2	Geocoding
121219705002118	0336	210336	WLBRFLRA	30.10921	-82.798776	Round 2	Year 2	Geocoding
121219705002118	0336	210336	WLBRFLRA	30.117341	-82.802947	Round 2	Year 2	Geocoding
121219705002118	0336	210336	WLBRFLRA	30.117358	-82.802341	Round 2	Year 2	Geocoding
121219705002118	0336	210336	WLBRFLRA	30.117374	-82.801734	Round 2	Year 2	Geocoding
121219705002118	0336	210336	WLBRFLRA	30.117383	-82.801375	Round 2	Year 2	Geocoding
121219703011094	0336	210336	LVOKFLP0	30.130052	-83.08022	Round 2	Year 2	Geocoding
121219703011094	0336	210336	LVOKFLP0	30.130052	-83.08022	Round 2	Year 2	Geocoding
121219703011096	0336	210336	LRVLFLU0	30.141439	-83.079746	Round 2	Year 2	Geocoding
121219705003045	0336	210336	WLBRFLP0	30.145383	-82.89976	Round 2	Year 2	Geocoding
120679601002071	0336	210336	MAYOFLP0	30.150898	-83.245732	Round 2	Year 2	Geocoding
121219705003049	0336	210336	WLBRFLU0	30.15465	-82.888015	Round 2	Year 2	Geocoding
121219705003048	0336	210336	WLBRFLP0	30.15503	-82.897774	Round 2	Year 2	Geocoding
121219705003025	0336	210336	LVOKFLU0	30.162021	-82.910653	Round 2	Year 2	Geocoding
121219705003025	0336	210336	LVOKFLU0	30.162051	-82.911056	Round 2	Year 2	Geocoding
121219705002051	0336	210336	WLBRFLP0	30.162628	-82.891297	Round 2	Year 2	Business
121219703024036	0336	210336	LVOKFLU0	30.180657	-83.19374	Round 2	Year 2	Geocoding
121219703024028	0336	210336	LRVLFLXA	30.183313	-83.139278	Round 2	Year 2	Geocoding
121219703024021	0336	210336	LRVLFLU0	30.189956	-83.209953	Round 2	Year 2	Geocoding
121219703024021	0336	210336	LRVLFLU0	30.189963	-83.208377	Round 2	Year 2	Geocoding
121219703024021	0336	210336	LRVLFLU0	30.190237	-83.20869	Round 2	Year 2	Geocoding
121219703024021	0336	210336	LRVLFLU0	30.190237	-83.206407	Round 2	Year 2	Geocoding
121219703024025	0336	210336	LRVLFLU0	30.191847	-83.15319	Round 2	Year 2	Geocoding
121219705002028	0336	210336	BRFRFLU0	30.192757	-82.84926	Round 2	Year 2	Geocoding
121219705002028	0336	210336	BRFRFLU0	30.192757	-82.84926	Round 2	Year 2	Geocoding
121219703023059	0336	210336	LRVLFLU0	30.198937	-83.139488	Round 2	Year 2	Geocoding
121219703023059	0336	210336	LRVLFLU0	30.199077	-83.131964	Round 2	Year 2	MDU
121219703023059	0336	210336	LRVLFLU0	30.199077	-83.131557	Round 2	Year 2	Business
121219703024024	0336	210336	LRVLFLU0	30.202282	-83.169773	Round 2	Year 2	Geocoding
121219703023054	0336	210336	LRVLFLXA	30.202599	-83.131116	Round 2	Year 2	Geocoding
121219703023054	0336	210336	LRVLFLXA	30.202677	-83.134921	Round 2	Year 2	Geocoding
121219703024000	0336	210336	LRVLFLU0	30.204892	-83.164671	Round 2	Year 2	Geocoding
121219705002028	0336	210336	WLBRFLP0	30.221042	-82.840447	Round 2	Year 2	Geocoding
121219703023056	0336	210336	LRVLFLU0	30.231262	-83.136751	Round 2	Year 2	Geocoding
121219703023056	0336	210336	LRVLFLU0	30.231615	-83.138181	Round 2	Year 2	Geocoding
121219703023056	0336	210336	LRVLFLU0	30.231804	-83.137122	Round 2	Year 2	Geocoding
121219703023033	0336	210336	LRVLFLU0	30.24167	-83.134943	Round 2	Year 2	Geocoding

**Instructions:** Please use this tab to report duplicated (if two or more locations have identical latitude and longitude coordinates) Geocoded information and provide an explanation for the duplication (e.g., two apartments that are vertically aligned).

Census block information (Federal Information Processing Standard (FIPS) code)	NECA assigned operating company code (OCN)	Study Area Code (SAC)	Common Language Location Identifier (CLI) code	Latitude (to six decimal places)	Longitude (to six decimal places)	CAF Phase 1 - Round 1 or Round 2	Indicating whether you are reporting Year 2 or Year 3 (please report each year separately)	Explanation
121219705002002	0336	210336	LVOKFLBE	30.244541	-82.872111	Round 2	Year 2	MDU
121219705002002	0336	210336	LVOKFLBE	30.24457	-82.872212	Round 2	Year 2	Geocoding
121219703024000	0336	210336	LRVLFLO	30.2461	-83.171326	Round 2	Year 2	MDU
121219703024000	0336	210336	LRVLFLO	30.2461	-83.171326	Round 2	Year 2	MDU
121219703023025	0336	210336	LRVLFLO	30.246484	-83.089966	Round 2	Year 2	Geocoding
121219703023025	0336	210336	LRVLFLO	30.246506	-83.085448	Round 2	Year 2	Geocoding
121219703023025	0336	210336	LRVLFLO	30.246597	-83.09098	Round 2	Year 2	Geocoding
121219703023025	0336	210336	LRVLFLO	30.250924	-83.097573	Round 2	Year 2	Geocoding
121219705001059	0336	210336	WLBFLPO	30.25952	-82.854047	Round 2	Year 2	Geocoding
121219703023022	0336	210336	LVOKFLUO	30.260703	-83.12955	Round 2	Year 2	Geocoding
121219705001016	0336	210336	WLBFLU1	30.292591	-82.819562	Round 2	Year 2	Business
121219705001013	0336	210336	WLBFLU1	30.295807	-82.799211	Round 2	Year 2	Geocoding
121219705001009	0336	210336	WLBFLU1	30.296514	-82.809111	Round 2	Year 2	MDU
121219705001014	0336	210336	WLBFLU1	30.305205	-82.80703	Round 2	Year 2	Business
121219705001009	0336	210336	WLBFLU1	30.305205	-82.80703	Round 2	Year 2	Business
121219705001014	0336	210336	WLBFLU1	30.306798	-82.807012	Round 2	Year 2	Geocoding
121219705001014	0336	210336	WLBFLU1	30.308885	-82.807044	Round 2	Year 2	Geocoding
120231102023008	0336	210336	WHSPFLUO	30.31446	-82.714371	Round 2	Year 2	Geocoding
121219701001019	0336	210336	WLBFLU1	30.318441	-82.81947	Round 2	Year 2	Geocoding
120479601003041	0336	210336	JSPFLXA	30.525286	-83.027555	Round 2	Year 2	Business
120479601003041	0336	210336	JSPFLXA	30.526602	-83.031023	Round 2	Year 2	Business
120479602003109	0336	210336	JNGSFLUO	30.544744	-83.217248	Round 2	Year 2	Geocoding
120479602003107	0336	210336	JNGSFLUO	30.54611	-83.207607	Round 2	Year 2	Geocoding
120479602003107	0336	210336	JNGSFLPO	30.54611	-83.207607	Round 2	Year 2	Geocoding
120479602003108	0336	210336	JNGSFLUO	30.5478	-83.216681	Round 2	Year 2	Geocoding
120479602003107	0336	210336	JNGSFLUO	30.5485	-83.218251	Round 2	Year 2	Geocoding
120479602003107	0336	210336	JNGSFLUO	30.54865	-83.216547	Round 2	Year 2	MDU
120479602003107	0336	210336	JNGSFLPO	30.550145	-83.221693	Round 2	Year 2	Geocoding
120479602001000	0336	210336	JNGSFLUO	30.551613	-83.089128	Round 2	Year 2	Geocoding
120479602003107	0336	210336	JNGSFLUO	30.552221	-83.20632	Round 2	Year 2	Geocoding
120479602003107	0336	210336	JNGSFLPO	30.55763	-83.224854	Round 2	Year 2	Geocoding
120479602003065	0336	210336	JNGSFLPO	30.5613	-83.228886	Round 2	Year 2	MDU
120479602003065	0336	210336	JNGSFLPO	30.5613	-83.228886	Round 2	Year 2	MDU
120479602003066	0336	210336	JNGSFLUO	30.570366	-83.212434	Round 2	Year 2	Geocoding
120479602003061	0336	210336	JNGSFLUO	30.572501	-83.206251	Round 2	Year 2	Geocoding
120479602003066	0336	210336	JNGSFLUO	30.573927	-83.207768	Round 2	Year 2	MDU
120479602002073	0336	210336	JNGSFLUO	30.574062	-83.079776	Round 2	Year 2	Business
120479602003065	0336	210336	JNGSFLUO	30.575878	-83.210594	Round 2	Year 2	Business
120479602002073	0336	210336	JNGSFLUO	30.575975	-83.077268	Round 2	Year 2	Business
120479602002073	0336	210336	JNGSFLXA	30.585364	-83.089848	Round 2	Year 2	Geocoding
120479601003012	0336	210336	JNGSFLXA	30.596129	-83.045248	Round 2	Year 2	Geocoding
120479601003003	0336	210336	JNGSFLUO	30.596507	-83.010807	Round 2	Year 2	Geocoding
120479601003009	0336	210336	JSPFLUO	30.60078	-83.014357	Round 2	Year 2	Geocoding
120479602003019	0336	210336	JNGSFLUO	30.608364	-83.199101	Round 2	Year 2	Geocoding

**Instructions:** Please use this tab to report duplicated (if two or more locations have identical latitude and longitude coordinates) Geocoded information and provide an explanation for the duplication (e.g., two apartments that are vertically aligned).

Census block information (Federal Information Processing Standard (FIPS) code)	NECA assigned operating company code (OCN)	Study Area Code (SAC)	Common Language Location Identifier (CLLI) code	Latitude (to six decimal places)	Longitude (to six decimal places)	CAF Phase 1 - Round 1 or Round 2	Indicating whether you are reporting Year 2 or Year 3 (please report each year separately)	Explanation
120890504002136	0336	210336	CLHNFLU0	30.619331	-81.984775	Round 2	Year 2	Business
120890504002136	0336	210336	CLHNFLU0	30.623407	-81.976797	Round 2	Year 2	Geocoding
120890504002068	0336	210336	HLRDFLRA	30.720264	-82.009313	Round 2	Year 2	Geocoding
120890504002047	0336	210336	HLRDFLRA	30.7333	-81.997451	Round 2	Year 2	Geocoding
120890504002047	0336	210336	HLRDFLRA	30.733775	-81.998858	Round 2	Year 2	Geocoding
120890504002008	0336	210336	HLRDFLU0	30.734308	-81.993048	Round 2	Year 2	Business
120890504002008	0336	210336	HLRDFLU0	30.738185	-81.989661	Round 2	Year 2	Geocoding
120890504002045	0336	210336	HLRDFLU0	30.740041	-81.986011	Round 2	Year 2	Business
120890504002008	0336	210336	HLRDFLU0	30.742619	-81.987835	Round 2	Year 2	Geocoding
120890504002008	0336	210336	HLRDFLU0	30.751953	-81.98783	Round 2	Year 2	Business
120890504002008	0336	210336	HLRDFLU0	30.756241	-81.983563	Round 2	Year 2	Geocoding
120890504001059	0336	210336	HLRDFLU1	30.764527	-81.923652	Round 2	Year 2	Business
120890504001045	0336	210336	HLRDFLU0	30.779928	-81.967532	Round 2	Year 2	Geocoding
120890504001045	0336	210336	HLRDFLU0	30.784328	-81.968637	Round 2	Year 2	MDU
120890504001060	0336	210336	HLRDFLU1	30.784482	-81.911837	Round 2	Year 2	Geocoding
120890504001043	0336	210336	HLRDFLU1	30.814768	-81.919945	Round 2	Year 2	Geocoding