#### CORRESPONDENCE 1/28/2021 DOCUMENT NO. 01653-2021

#### **Antonia Hover**

From: Angie Calhoun

Sent: Thursday, January 28, 2021 12:07 PM

**To:** Consumer Correspondence

Cc: Diane Hood

**Subject:** FW: To CLK Docket 20200226

Attachments: 1 A&B Environmental Utilities LLC.pdf; 2016 08-03 Septic needs.pdf; Septic Permit.pdf

#### Correspondence for docket 20200226

----Original Message-----

From: Consumer Contact < Contact@PSC.STATE.FL.US>

Sent: Thursday, January 28, 2021 11:55 AM To: Angie Calhoun < ACalhoun@PSC.STATE.FL.US>

Subject: To CLK Docket 20200226

----Original Message-----

From: Brian & Luz Matlin <a href="mailto:springs">brian & Luz Matlin <a href="mailto:springs">brian & Luz Matlin <a href="mailto:springs">brian & Luz Matlin <a href="mailto:springs">springs</a> PSC.STATE.FL.US>

Subject: Fw: Sewage objection

We just received this letter on Monday; January 25, 2021. (See attachment #A1&2). We are responding today and expect it to be counted.

We find it strangely convenient for your company that the date to respond was dated 30 days after December 17, 2020. In fact, after consulting a criminal attorney; we would most likely put it in our records as mail fraud. I am currently contacting the Manasota post office to see exactly when this was mailed using permit #765.

We are currently building a home on Little Gasparilla Island. We purchased the land in October 15th 2015 and have had 4 1/2 years of permitting and legal issues. Why in the world would the Charlotte County Health Department delay our building purchased in October 2015 and charge us outrageous fees for environmental. legal and septic issues See attachment #B1 & C1-30) and then tell us to accept a sewage system. This is truly unfair, whatever your costs and or cost savings may be.

We want to be on record as an objection and a copy of this letter will be going to the office of the Commission Clerk, Florida Public Service Commission and to Martin S Friedman Esq.

Brian and Luz Matlin

cc: Hugo R Harmatz, Esq.

Manasota Post Office, the office of the Commission Clerk, Florida Public Service Commission and to Martin S Friedman Esq.

Our NEW DIRECT MAILING ADDRESS: Your Automated Bookkeeper Inc.

PO Box #89

Placida, FL 33946

or please call us first before you mail, so we know to expect it.

(941) 662-7213 for texting Brian (941) 662-7227 for texting Luz

We are usually are residing in Florida, but we do give seminars on the road throughout the US after November. Email or fax your information to us. We do get it quicker.

Brian & Luz Matlin - Your Automated Bookkeeper, Inc.

Cloud-based, Digital Scanning & Archiving \* Payroll \* Accounting \* Bookkeeping \* Corporate & Personal Taxes \* Corporation & LLC Formation \* Trademarks

Our new 800 Fax is (800) 699-6441

## NOTICE OF APPLICATION FOR ORIGINAL CERTIFICATE OF AUTHORIZATION AND INITIAL RATES AND CHARGES FOR WASTEWATER SERVICE

Docket No. 20200226-SU - Application for certificate to provide wastewater service in Charlotte County by Environmental Utilities, LLC.

Notice is hereby given on the 17th day of December, 2020, pursuant to Section 367.045, Florida Statutes, and Section 25-30.030, Florida Administrative Code, of the Application for Original Wastewater Certificate in Charlotte County by Environmental Utilities, LLC. The Certificate will authorize Environmental Utilities, LLC. to provide wastewater service in Sections 28, 29, 32 and 33, Township 41 South, Range 20 East, in Sections 3, 4, 10, 15, 16, 21, 22 and 27 in Township 42 South, Range 20 East, which consists of the barrier islands of Little Gasparilla Island, Don Pedro Island, and Knight Island, and in Sections 2, 3, and 11 in Township 42 South, Range 20 East, and Section 34 in Township 41 South, Range 20 East, which consists of Cape Haze on the mainland, all in Charlotte County. This legal description has been simplified and to obtain a copy of the exact legal description please contact Martin Friedman at 407-310-2077 or mfriedman@deanmead.com.

Any objections to the Application must be made in writing and filed with the Commission Clerk, Office of Commission Clerk, Florida Public Service Commission, 2540 Shumard Oak Boulevard, Tallahassee, Florida 32399-0850, no later than 30 days from the date of this Notice, with a copy to Martin S. Friedman, Esquire, Dean Mead, 420 S. Orange Ave., Suite 700, Orlando, Florida 32801. The objection must state the grounds for the objection with particularity.

Environmental Utilities, LLC. Post Office Box 7 Placida, Florida 33946 lgwu777@yahoo.com Phone (941) 626-8294 Environmental Utilities, LLc PO Box 7 Placida, FL 33946

1B

PRST STD US POSTAGE PAID MANASOTA FL PERMIT #765

թականկություններություններ

\*\*\*\*\*\*\*\*\*\*AUTO\*\*SCH 5-DIGIT 33947

Matlin Brian G & Luz M PO Box 89 Placida, FL 33946-0089

#### Mission:

To protect, promote & improve the health of all people in Florida through integrated state, county & community efforts.



#2

Rick Scott Governor

Celeste Philip, MD, MPH Surgeon General and Secretary

Vision: To be the Healthiest State in the Nation

August 03, 2017

412-1293

(DMK Associates) 7025-A Placida Englewood, FL 34224

Request for Additional Information Application Document No: 1293579 9876 &9880 Little Gasparilla Is

Placida, FL 33946

Lot: P1/P1-1 Block: 16

Subdivision: Gasparilla Estates

#### Dear Applicant:

This will acknowledge receipt of an application and plans for an onsite sewage treatment and disposal system construction permit dated June 05, 2017 for a proposed system to be constructed on the above referenced property.

In response, we are requesting that you provide the following additional information, clarification or corrections:

- Redoxomporhic features are noted as being within 10YR 6/7 layer, no layer is indicated on soil profile. No such color in the Munsell Soil Charts.
- Total livable area is not indicated on floor plans.
- Need DEP coastal construction line permit
- Need Safe Uplands line water boundary check list completed.
- Shoulders and slopes can not be in a utility easement.
- Unobsructed area can not be in a utility easement, required unobstructed area not meet.
- Need Utility Restriction filed with the County Clerks Office to bind P-1 and P-1-1 together. Submit recorded copy to the Health department. If the 2 parcels have been combined into one parcel (p-3) please provide documentation.

.

.

18500 Murdock Ste Cir, Port Charlotte, FL 33948 PHONE: (941) 743-1266 . FAX:

YOUTUBE: fldoh

### COMMUNITY DEVELOPMENT



STATE OF FLORIDA DEPARTMENT OF HEALTH ONSITE SEWAGE TREATMENT AND DISPOSAL SYSTEM

			1-3	l
PERMIT	#:	08-SM-17	67820	_
		AD4000E		_

PERMIT #: 08-SM-1767820
APPLICATION #: AP1293579
DATE PAID:
FEE PAID:
RECEIPT #:
DOCUMENT #: PR1098197

CONSTRUCTION PERMIT FOR: OSTDS New	
APPLICANT: Brian & Luz Matlin	
PROPERTY ADDRESS: 9876 & 9880Little Gasparilla Is Placida, FL 33946	
LOT: P1/P1-1 BLOCK: 16 SUBDIVISION: Gasparilla Estates	
PROPERTY ID #: 422027201005/422027201007 [SECTION, TOWNSHIP, RANGE, PARC	EL NUMBER]
SYSTEM MUST BE CONSTRUCTED IN ACCORDANCE WITH SPECIFICATIONS AND STANDARS 381.0065, F.S., AND CHAPTER 64E-6, F.A.C. DEPARTMENT APPROVAL OF SYSTEM DOE SATISFACTORY PERFORMANCE FOR ANY SPECIFIC PERIOD OF TIME. ANY CHANGE IN WHICH SERVED AS A BASIS FOR ISSUANCE OF THIS PERMIT, REQUIRE THE APPLICANT PERMIT APPLICATION. SUCH MODIFICATIONS MAY RESULT IN THIS PERMIT BEING MADE ISSUANCE OF THIS PERMIT DOES NOT EXEMPT THE APPLICANT FROM COMPLIANCE WITH STATE, OR LOCAL PERMITTING REQUIRED FOR DEVELOPMENT OF THIS PROPERTY.	-
SYSTEM DESIGN AND SPECIFICATIONS  T [ 1,200 ] GALLONS / GPD Septic Tank CAPACITY  A [ ] GALLONS / GPD N/A CAPACITY  N [ ] GALLONS GREASE INTERCEPTOR CAPACITY [MAXIMUM CAPACITY SINGLE TANK:1250 GALL  K [ ] GALLONS DOSING TANK CAPACITY [ ]GALLONS @ [ ]DOSES PER 24 HRS	LONS] #Pumps [ ]
Primary Drainfield SYSTEM  R [ ] SQUARE FEET N/A SYSTEM  A TYPE SYSTEM: [ ] STANDARD [ ] FILLED [x] MOUND [ ]  I CONFIGURATION: [ ] TRENCH [x] BED [ ]  N  F LOCATION OF BENCHMARK: 4"x4" Concrete Monument on the North-East property line, El. = 1.27 N.A.V.D.	
ELEVATION OF PROPOSED SYSTEM SITE [ 0.03 ] [ INCHES FT ] [ ABOVE   BELOW ] BENCHMARK/RI	
E BOTTOM OF DRAINFIELD TO BE [ 0.53 ] [ INCHES   FT   [ ABOVE   BELOW] BENCHMARK/RE	EFERENCE POINT
L D FILL REQUIRED: [64.00] INCHES EXCAVATION REQUIRED: [ 0.00 ] INCHES	
The system is sized for 4 bedroorns with a maximum occupancy of 8 persons (2 per bedroom), for a total estimated 460gpd. The licensed contractor installing the system is responsible for installing the minimum category of tank in accordance with s. 64E-6.013(3)(f), FAC. *Aggregate Required. *PTI-9 Drainfield 1LF = 3SF Aggregate, 766.6SF, = 255.6LF of PTI-9. *PTI-9 Drainfield w/ (8)lines @ 35' = 280.0 L.F. (255.6 L.F. Required).	
SPECIFICATIONS BY: Kreg E Maheu (7) TITLE:	
APPROVED BY: TITLE: Envrionmental Specialist I	Charlotte CHD
DATE ISSUED: 03/15/2018 EXPIRATION DATE:	09/15/2019
OH 4016, 08/09 (Obsoletes all previous editions which may not be used) Incorporated: 64E-6.003, FAC	Page 1 of 3

AP1293570

PERMIT NO.	_
DATE PAID:	
FEE PAID:	
RECEIPT #:	

STATE OF FLORIDA DEPARTMENT OF HEALTH ONSITE SEWAGE TREATMENT AND DISPOSAL SYSTEM CONSTRUCTION PERMIT	PERMIT NO. DATE PAID: FEE PAID: RECEIPT #:
CONSTRUCTION PERMIT FOR:  [V] New System [ ] Existing System [ ] Holding Tank  [ ] Repair [ ] Abandonment [ ] Temporary	[ ] Innovative
APPLICANT: Brian & Luz Matlin	
PROPERTY ADDRESS: 9876 & 9880 Little Gasparilla Island	
LOT: P1/P1-1 BLOCK: 16 SUBDIVISION: Gasparilla Estates	
PROPERTY ID #: 422027201005 / 422027201007 27/42/20 [OR TAX ID NUMBE	IP, RANGE, PARCEL NUMBER]
SYSTEM MUST BE CONSTRUCTED IN ACCORDANCE WITH SPECIFICATIONS AND STAND F.S., AND CHAPTER 64E-6, F.A.C. DEPARTMENT APPROVAL OF SYSTEM DOES IN PERFORMANCE FOR ANY SPECIFIC PERIOD OF TIME. ANY CHANGE IN MATERIAL BASIS FOR ISSUANCE OF THIS PERMIT, REQUIRE THE APPLICANT TO MODIFY SUCH MODIFICATIONS MAY RESULT IN THIS PERMIT BEING MADE NULL AND VOID DOES NOT EXEMPT THE APPLICANT FROM COMPLIANCE WITH OTHER FEDERAL, STREQUIRED FOR DEVELOPMENT OF THIS PROPERTY.	NOT GUARANTEE SATISFACTORY FACTS, WHICH SERVED AS A THE PERMIT APPLICATION.
SYSTEM DESIGN AND SPECIFICATIONS  T [1200 ] GALLONS / GPD SEPTIC TANK/AEROBIC UNIT CAPACITY MULTI A [ ] GALLONS / GPD n/2 CAPACITY MULTI N [ ] GALLONS GREASE INTERCEPTOR CAPACITY [MAXIMUM CAPACITY S K [ ] GALLONS DOSING TANK CAPACITY [ ] GALLONS @ [ ] DOSES	TNGLE TANK. 1950 GATTONG
D [767 ] SQUARE FEET PRIMARY DRAINFIELD SYSTEM  R [ ] SQUARE FEET n/a SYSTEM  A TYPE SYSTEM: [ ] STANDARD [ ] FILLED	
F LOCATION OF BENCHMARK: 4"x4" Conc. Monument on the Northeast property line El.=1.27' N  I ELEVATION OF PROPOSED SYSTEM SITE [0.03 ] [INCHES/FT] [ABOVE/BELOW] I  E BOTTOM OF DRAINFIELD TO BE [0.53 ] [INCHES/FT] [ABOVE/BELOW] I  L  D FILL REQUIRED: [64" ] INCHES EXCAVATION REQUIRED: [n/a ] INCHE	BENCHMARK/REFERENCE POINT BENCHMARK/REFERENCE POINT
O       *PTI-9 Drainfield 1LF=3SF Aggregate       766.6SF/3SF/1LF= 255.6LF of PTI-9         *PTI-9 Drainfield w/ (8) lines @ 35' = 280.0 L.F. (255.6 L.F. Required)         E         R	CENS No. 45766
SPECIFICATIONS BY: 3-5-18 TITLE: PE	45576 CSTATE OF
APPROVED BY: TITLE: ESI	CHD CHD
DATE ISSUED: 31518 EXPIRATION	ON DATE: OVALENIA

DH 4016, 08/09 (Obsoletes all previous editions which may not be used) Incorporated: 64E-6.003, FAC

Page 1 of 3

#### **NOTICE OF RIGHTS**

A party whose substantial interest is affected by this order may petition for an administrative hearing pursuant to sections 120.569 and 120.57, Florida Statutes. Such proceedings are governed by Rule 28-106, Florida Administrative Code. A petition for administrative hearing must be in writing and must be received by the Agency Clerk for the Department, within twenty-one (21) days from the receipt of this order. The address of the Agency Clerk is 4052 Bald Cypress Way, BIN A-02, Tallahassee, Florida 32399. The Agency Clerk's facsimile number is 850-413-8743.

Mediation is not available as an alternative remedy.

Your failure to submit a petition for hearing within 21 days from receipt of this order will constitute a waiver of your right to an administrative hearing, and this order shall become a 'final order'.

Should this order become a final order, a party who is adversely affected by it is entitled to judicial review pursuant to Section 120.68, Florida Statutes. Review proceedings are governed by the Florida Rules of Appellate Procedure. Such proceedings may be commenced by filing one copy of a Notice of Appeal with the Agency Clerk of the Department of Health and a second copy, accompanied by the filing fees required by law, with the Court of Appeal in the appropriate District Court. The notice must be filed within 30 days of rendition of the final order.

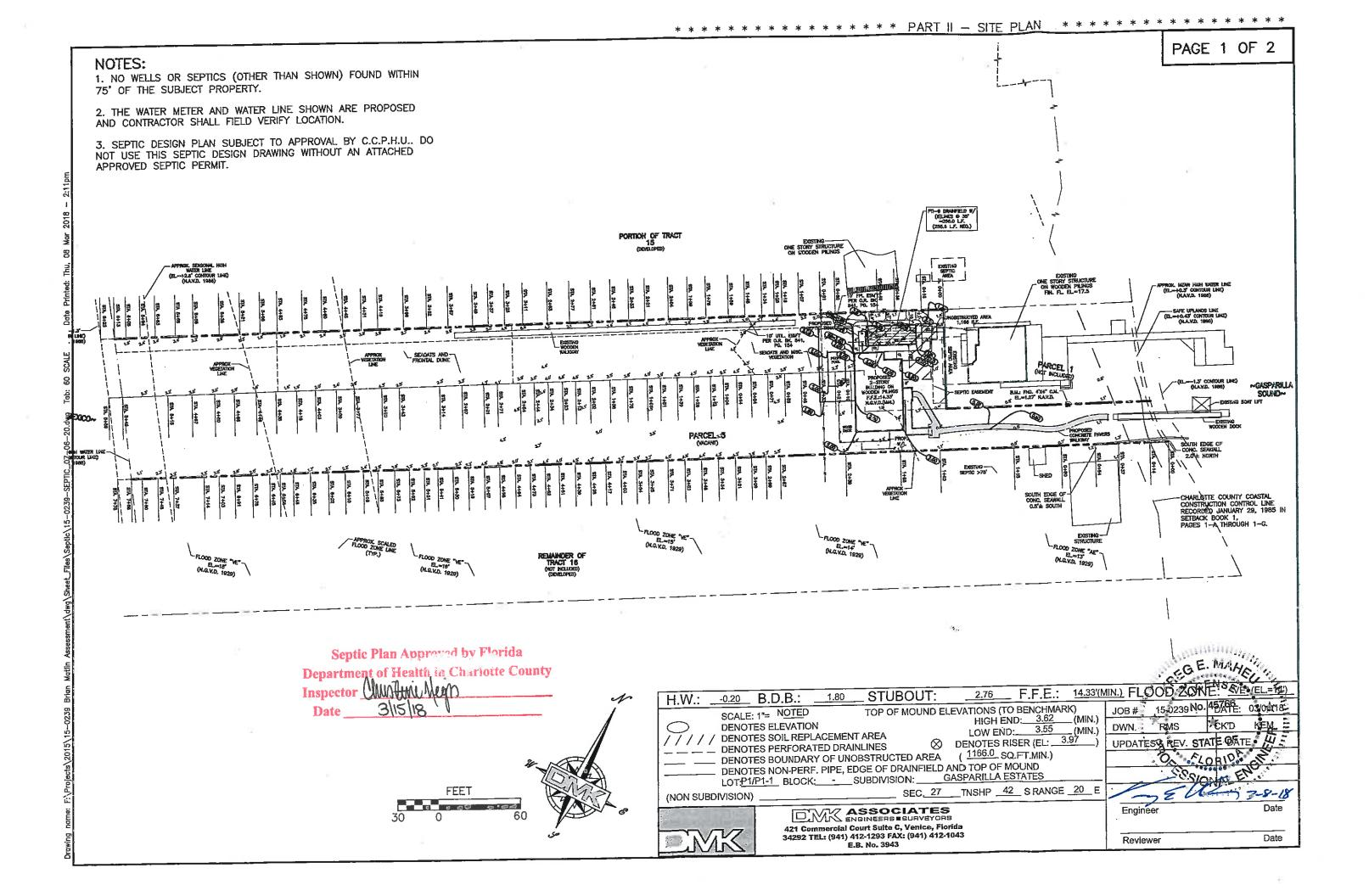


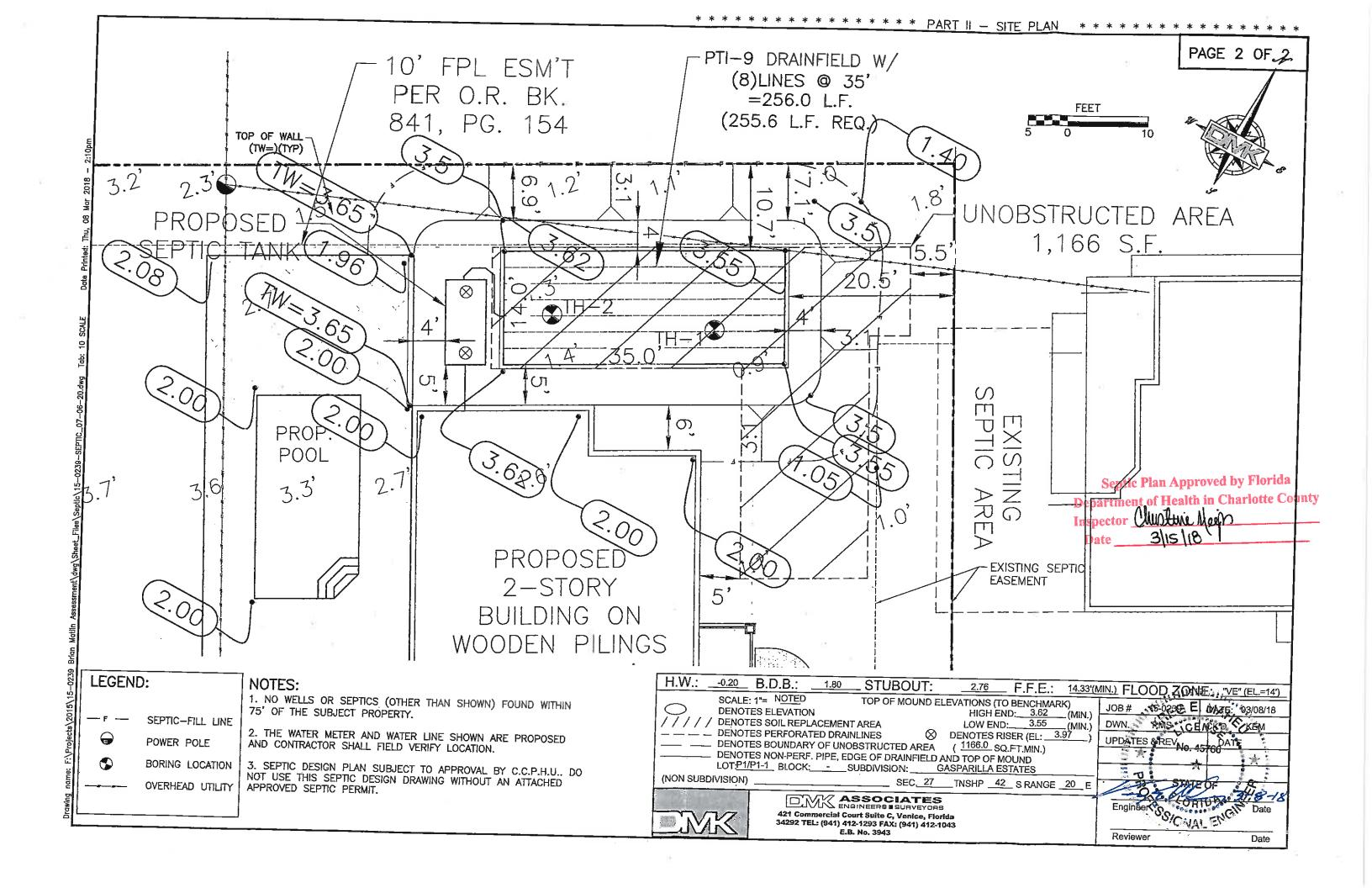
# STATE OF FLORIDA

PERMIT NO.	
DATE PAID:	
FEE PAID:	
RECEIPT #:	

A DD	DEPARTMENT OF HEALTH ONSITE SEWAGE TREATMENT AND DISPOSAL				DATE FEE	DATE PAID: FRE PAID: RECEIPT #:			
		tem [ ]	Existing S Abandonmen	ystem it	[ ]	Holding Tank Temporary	; [	]	Innovative
APP	LICANT: Br	ian & Luz Matlin							
AGE:	NT: DMK AS	SSOCIATES, INC	<del></del>			T	ELEPHO	ONE:_	941-412-1293
MAI	LING ADDRES	ss: 421 Commerc	cial Court, Suite	s C-D, Venice,	FL 3429	2			
APPI PLAT ==== PROF	LICANT'S RETTED (MM/DD	CENSED FORSUA ESPONSIBILITY D/YY) IF REQUE EMATION	ANT TO 489.1 TO PROVIDE STING CONS	105(3)(m) O DOCUMENTAT IDERATION O	R 489. ION OF F STAT	552, FLORIDA THE DATE THE TUTORY GRANDE	STAT E LOT ATHER	UTES WAS PRO	CREATED OR VISIONS.
LOT:	<u>P1/P1-1</u> B	LOCK: 16	SUBDIVISIO	ON: Gasparilla	Estates			PL	ATTED: 12/14/53
IS S	EWER AVAIL		81.0065, FS	? [ No ]		DISTA			PD [ ]>2000GPD WER: <u>N/A</u> FT
BUILD	ING INFORM	MOITA	[√] RES]	DENTIAL		] COMMERCIA		_	
Unit <u>No</u>	Type of Establish	ment	No. of Bedrooms	Building Area Sqft	Comm	ercial/Instit e 1, Chapter	ution 64E-6	nal S	System Design AC
1	Single Family	<u>/</u>	4	3,890	4 Bed	rooms = 400gpd			
2	<del></del> :				<u>590</u> E	xtra SF = 60gpd		-	
3					Total=	=400gpd+60gpd=46	80gpd		444
4							No. No.	, CG	E. MAHAMA
[· ]		ipment Drains	[ ] Oth	ner (Specify		±45766 p	ATTE:		OENSE NO. 45766
DH 401	.5. 08/09 (	Obsoletes pre	wione editi			-	72	****	STATE OF

Incorporated 64E-6.001, FAC





THE STATE OF
BEEN VI

## STATE OF FLORIDA DEPARTMENT OF HEALTH ONSITE SEWAGE TREATMENT AND DISPOSAL SYSTEM SITE EVALUATION AND SYSTEM SPECIFICATIONS

PERMIT	#.	
-		

APPLICANT: Brian & Luz Matlin	AGENT: DMK ASSOCIATES, INC
LOT: P1/P1-1 BLOCK: 16 SUBDIVIS	
PROPERTY ID #: 422027201005/422027201007	[ Section/Township/Parcel No. or Tax ID Number
TO BE COMPLETED BY ENGINEER, HEALTH DEPARTMUST PROVIDE REGISTRATION NUMBER AND SIGN	PMENT EMPLOYEE, OR OTHER QUALIFIED PERSON. ENGINEERS AND SEAL EACH PAGE OF SUBMITTAL. COMPLETE ALL ITEMS.
AUTHORIZED SEWAGE FLOW: 460  AUTHORIZED SEWAGE FLOW: 3,850  UNOBSTRUCTED AREA AVAILABLE: 1,110(2	CES [] NO NET USABLE AREA AVAILABLE: 1.54 ACRES  GALLONS PER DAY [RESIDENCES-TABLE 1 ]  GALLONS PER DAY [2500 GPD/ACRE ]  SQFT UNOBSTRUCTED AREA REQUIRED: 1,150 SQFT  166   167   1680VE   1680
WELLS: PUBLIC: N/A FT LIMITED USE: N/A BUILDING FOUNDATIONS: 5.0 FT PROP	D FROM THE PROPOSED SYSTEM TO THE FOLLOWING FEATURES SWALES: N/A FT NORMALLY WET? [   YES [] NO FT PRIVATE: N/A FT NON-POTABLE: N/A FT ERTY LINES: 10.7 FT POTABLE WATER LINES: 63.2 FT
10 YEAR FLOOD ELEVATION FOR SITE: N/A	S [√] NO 10 YEAR FLOODING? [ ] YES [√] NOFT MSL/NGVD SITE ELEVATION: N/AFT MSL/NGVD
MUNSELL #/COLOR   TEXTURE   DEPTH	10YR 2/1 Blk   Roots/Organics FS   0" TO 6"   10YR 5/2 GrBr   FS   6" TO 18"   10YR 6/2 Lt Br   FS   ++18" TO 24"
OBSERVED WATER TABLE: 24 INCHES [BELOW ESTIMATED WET SEASON WATER TABLE ELEVATION: HIGH WATER TABLE VEGETATION: [ ] YES [ ] NO	18 INCHES [BELOW ] FYISTING GRADE
SOIL TEXTURE/LOADING RATE FOR SYSTEM SIZING DRAINFIELD CONFIGURATION: [ ] TRENCH [ /] REMARKS/ADDITIONAL CRITERIA: *Both soil borings col ++ stripping 10YR 6/3 within 10YR 6/2 layer, noting water tabl Soil Profile Site 1 El.= 1.20'  Soil Profile Site 2 El.=1.30'  SITE EVALUATED BY:	BED [ ] OTHER (SPECIFY)  Clapsed at 4 feet below grade  le movement  No. 45766
DH 4015, 08/09 (Obsoletes previous aditions which may n	0.000

OSTDS	Permit#		
~~.~~	T 448 AESTA 11	 	

#### Tidally Influenced Surface Water Boundary Determination

I am requesting that the department use what may be a more restrictive boundary for determining setbacks on my property from a tidally influenced surface water. I understand that use of this more restrictive boundary may result in denial of my permit, and that I have the right to submit a Mean High Water Line (MHWL) determination from a professional surveyor or mapper. I have indicated my selection below:

#### http://data.labins.org/2003/SurveyData/WaterBoundary/waterboundary.cfm.

A professional surveyor and mapper has established the safe uplands line on my property in place of the MHVVL. I have submitted a copy of the survey indicating the safe uplands line as well as a copy of the deteils of the nearest LABINS tidal datum point utilized by the surveyor. The safe uplands line is an elevation determined by adding 0.5 feet to the nearest tidal datum point, which must be within a 1/2 mile radius of the established safe uplands line. I understand that a more restrictive eurface water setback will be measured to the safe uplands line and that a more restrictive authorized sewage flow will be calculated using the limit of the safe uplands line as the surface water boundary.

A professional surveyor and mapper has astablished the elevation of the top of the sea wall or canal wall on my property in place of the MHVVL. When the elevation of the top of the sea or canal walls is lower than the tidal datum point, a MHVVL must be determined by a surveyor. I have submitted a copy of the survey indicating this elevation. I understand that a more restrictive surface water setback to the onsite sewage system will be measured from the sea wall or canal wall and that a more restrictive authorized sewage flow will be calculated using the location of the sea wall or canal wall as the surface water boundary.

I have submitted a copy of the details of the nearest LABINS tidal datum point that is within a 1/2 mile radius of the well.

http://deta.labins.org/2003/SurveyData/WaterBoundary/waterboundary.cfm.

i am requesting the county health department obtain the nearest LABINS tidal datum point that is within a 1/2 mile radius of the wall.

Applicant of Property Owner Signature

Date

۵



STATE OF FLORIDA
DEPARTMENT OF ENVIRONMENTAL PROTECTION
Division of Water Resource Management
2600 Blair Stone Road - Mail Station 3522
Tallahassee, Florida 32399-2400
(850) 245-8336

PERMIT NUMBER: CH-625

#### PERMITTEE

Brian G. and Luz M. Matlin c/o Kreg Maheu DMK Associates, Inc 421 Commercial court, Suites C-D Venice, Florida 34292

## NOTICE TO PROCEED AND PERMIT FOR CONSTRUCTION OR OTHER ACTIVITIES PURSUANT TO SECTION 161.053, FLORIDA STATUTES

FINDINGS OF FACT: An application for authorization to conduct the activities seaward of the coastal construction control line that are indicated in the project description, was filed by the applicant/permittee named herein on December 6, 2016, and was determined to be complete pursuant to rule on March 7, 2017. The proposed project is to be located landward of the 30-year erosion projection. There is no reasonable and continuous existing line of construction established by major structures in the immediate area.

CONCLUSIONS OF LAW: After considering the merits of the proposal and any written objections from affected persons, the Department finds that upon compliance with the permit conditions, the activities indicated in the project description of this permit are of such a nature that they will result in no significant adverse impacts to the beach/dune areas or to adjacent properties; that the work is not expected to adversely impact nesting sea turtles, their hatchlings, or their habitat; that the work is expendable in nature and/or is appropriately designed in accordance with Section 62B-33.005, Florida Administrative Code. Based on the foregoing considerations, the Department approves the application; authorizes construction and/or activities at the location indicated below in strict accordance with the project description, the approved plans (if any) and the General Permit Conditions which are by this reference incorporated herein, and any additional conditions shown below, pursuant to Section 161.053(4), Florida Statutes.

EXPIRATION DATE: May 11, 2020

LOCATION: Between approximately 60 feet and 165 feet north of the Department of Environmental Protection's reference monument R-57 in Charlotte County. Project address: 9876 and 9880 Little Gasparilla Island, Placida.

#### PROJECT DESCRIPTION:

Two Story Single-Family Dwelling

- 1. Location relative to Control line: A maximum of 180.9 feet seaward at the southwest corner.
- 2. Exterior dimensions: 36 feet in the shore-normal direction by 58.2 feet in the shore-parallel direction.
- 3. Type of foundation: Pile.
- 4. Elevation of understructure slab: +2.4 feet (NAVD)

PERMIT NUMBER: CH-625

PAGE 2

#### **Swimming Pool**

- 1. Location relative to control line: A maximum of 183 feet seaward at the southwest corner.
- 2. Exterior dimensions: 13 feet in the shore-normal direction by 25 feet in the shore-parallel direction.
- 3. Type of foundation: Shell concrete over soil bearing foundation.
- 4. Deck elevation of swimming pool: +2.0 feet (NAVD).
- 5. Maximum depth of swimming pool: 6 feet.
- 6. Height of pool deck relative to existing grade: 1.5 feet below.

#### Excavation/Fill

- 1. Total volume of excavation: Approximately 109.5 cubic yards. Volume of net excavation: None; excavated material to be placed as fill on the project site.
- 2. Location of excavation: From approximately 100 feet to approximately 194 feet seaward of the control line.
- 3. Volume of fill to be placed: Approximately 208 cubic yards.
- 4. Location of fill to be placed: From approximately 100 feet to 194 feet seaward of the control line.

#### Other Structures and Activities/Minor Structures and Activities

- 1. An 8-foot wide, open, wooden deck is to be located seaward of the swimming pool a maximum distance of 194 feet seaward of the control line at the southwest corner.
- 2. A septic tank drain field is to be located approximately 160.6 feet seaward of the control line on the north side of the dwelling.
- 3. Landward 4-foot wide shell walkway is to be located a maximum of 100 feet seaward of the control line.
- Landscaping.
- 5. Exterior lighting.

#### SPECIAL PERMIT CONDITIONS:

1. Prior to commencement of construction activity authorized by this permit, a preconstruction conference shall be held at the site among the contractor, the owner or authorized agent, and a staff representative of the Department to establish an understanding among the parties as to the items specified in the special and general conditions of the permit. The proposed locations of the structures shall be staked out for the conference. Contact Jennifer Cowart at (239) 344-5627 to schedule a conference.

PERMIT NUMBER: CH-625

PAGE 3

2. Prior to commencement of construction activity authorized by this permit, a temporary construction fence shall be erected along the perimeter of the permitted activity. The fence shall remain in place until the construction authorized by this permit is complete. The optimum siting of the construction fence shall be determined during the preconstruction conference by the staff representative so as to provide maximum protection to the existing native vegetation and dune features located on the site.

- 3. All imported fill material shall be obtained from a source landward of the control line and shall consist of sand which is similar to that already on the site in both grain size and coloration. This fill material shall be free of construction debris, rocks, or other foreign matter. A sample of the sand shall be provided to the staff representative of the Department during the preconstruction conference.
- 4. Prior to completion of construction activities authorized by this permit, the permittee shall remove all invasive nuisance plants, such as listed in the Florida Exotic Pest Plant Council's List of Category I and II Invasive Species. The permittee shall plant a mix of a minimum of three native salt-tolerant species to restore any disturbed natural area seaward of the authorized structures. Dune restoration plantings shall consist of salt-tolerant species indigenous to the native plant communities existing on or near the site or with other native species approved by the Department. Sod composed of non-native grasses is not authorized seaward of a major structure or decks. Plantings in other areas of the project site shall not include invasive nuisance plant species such as listed in the Florida Exotic Pest Plant Council's List of Category I and II Invasive Species.
- All lighting shall be installed and maintained as depicted in the approved lighting schematic. No additional permanent exterior lighting is authorized.
- 6. Permittee shall submit compliance reports as specified in Special and General Permit Conditions of this permit. General Permit Conditions 1(q), 1(r), and 1(s) pertain to written reports which must be submitted to the Department of Environmental Protection at specified times. The forms for the reports: 1(q) Periodic Progress Report (DEP Form 73-111), 1(r) Foundation Location Certification (DEP Form 73-114B), and 1(s) Final Certification (DEP Form 73-115B) are available at the website: <a href="http://www.dep.state.fl.us/beaches/forms.htm#CCCL">http://www.dep.state.fl.us/beaches/forms.htm#CCCL</a>. Each form may be submitted electronically. The periodic reports are due in the office monthly. No progress reports are required until construction activities have started.

#### GENERAL PERMIT CONDITIONS

(1) The following general permit conditions shall apply, unless waived by the Department or modified by the permit:

(a) The permittee shall carry out the construction or activity for which the permit was granted in accordance with the plans and specifications that were approved by the Department as part of the permit. Deviations therefrom, without written approval from the Department, shall be grounds for suspension of the work and revocation of the permit pursuant to Section 120.60(7), F.S., and shall result in assessment of civil fines or issuance of an order to alter or remove the unauthorized work, or both. No other construction or activities shall be conducted. No modifications to project size, location, or structural design are authorized without prior written approval from the Department. A copy of the notice to proceed shall be conspicuously displayed at the project site. Approved plans shall be made available for inspection by a Department representative.

(b) The permittee shall conduct the construction or activity authorized under the permit using extreme care to prevent any adverse impacts to the beach and dune system, marine turtles, their nests and habitat, or adjacent

property and structures.

PERMIT NUMBER: CH-625

PAGE 4

(c) The permittee shall allow any duly identified and authorized member of the Department to enter upon the premises associated with the project authorized by the permit for the purpose of ascertaining compliance with the terms of the permit and with the rules of the Department until all construction or activities authorized or required in the permit have been completed and all project performance reports, certifications, or other documents are received by the Department and determined to be consistent with the permit and approved plans.

(d) The permittee shall hold and save the State of Florida, the Department, and its officers and employees harmless from any damage, no matter how occasioned and no matter what the amount, to persons or property that might result from the construction or activity authorized under the permit and from any and all claims and

judgments resulting from such damage.

(e) The permittee shall allow the Department to use all records, notes, monitoring data, and other information relating to construction or any activity under the permit, which are submitted, for any purpose necessary except where such use is otherwise specifically forbidden by law.

(f) Construction traffic shall not occur and building materials shall not be stored on vegetated areas seaward of the control line unless specifically authorized by the permit. If the Department determines that this requirement is not being met, positive control measures, such as temporary fencing, designated access roads, adjustment of construction sequence, or other requirements, shall be provided by the permittee at the direction of the Department. Temporary construction fencing shall not be sited within marine turtle nesting habitats.

(g) The permittee shall not disturb existing beach and dune topography and vegetation except as expressly authorized in the permit. Before the project is considered complete, any disturbed topography or vegetation shall be restored as prescribed in the permit with suitable fill material or revegetated with appropriate beach and dune

vegetation.

(h) All fill material placed seaward of the control line shall be sand which is similar to that already existing on the site in both coloration and grain size. All such fill material shall be free of construction debris, rocks, clay, or other foreign matter; shall be obtained from a source landward of the coastal construction control line; and shall be free of coarse gravel or cobbles.

(i) If surplus sand fill results from any approved excavation seaward of the control line, such material shall be distributed seaward of the control line on the site, as directed by the Department, unless otherwise specifically

authorized by the permit.

- (j) Any native salt-tolerant vegetation destroyed during construction shall be replaced with plants of the same species or, by authorization of the Department, with other native salt-tolerant vegetation suitable for beach and dune stabilization. Unless otherwise specifically authorized by the Department, all plants installed in beach and coastal areas whether to replace vegetation displaced, damaged, or destroyed during construction or otherwise shall be of species indigenous to Florida beaches and dunes, such as sea oats, sea grape, saw palmetto, panic grass, saltmeadow hay cordgrass, seashore saltgrass, and railroad vine, and grown from stock indigenous to the region in which the project is located.
- (k) All topographic restoration and revegetation work is subject to approval by the Department, and the status of restoration shall be reported as part of the final certification of the actual work performed.
- (1) If not specifically authorized elsewhere in the permit, no operation, transportation, or storage of equipment or materials is authorized seaward of the dune crest or rigid coastal structure during the marine turtle nesting season. The marine turtle nesting season is May 1 through October 31 in all counties except Brevard, Indian River, St. Lucie, Martin, Palm Beach, and Broward counties where leatherback turtle nesting occurs during the period of March 1 through October 31.
- (m) If not specifically authorized elsewhere in the permit, no temporary lighting of the construction area is authorized at any time during the marine turtle nesting season and no additional permanent exterior lighting is authorized.
- (n) All windows and glass doors visible from any point on the beach must be tinted to a transmittance value (light transmission from inside to outside) of 45% or less through the use of tinted glass or window film.
- (o) The permit has been issued to a specified property owner and is not valid for any other person unless formally transferred. An applicant requesting transfer of the permit shall sign two copies of the permit transfer

PERMIT NUMBER: CH-625

PAGE 5

agreement form, agreeing to comply with all terms and conditions of the permit, and return both copies to the Department. The transfer request shall be provided on the form entitled "Permit Transfer Agreement" – DEP Form 73-103 (Revised 1/04), which is hereby adopted and incorporated by reference. No work shall proceed under the permit until the new owner has received a copy of the transfer agreement approved by the Department. A copy of the transfer agreement shall be displayed on the construction site along with the permit. An expired permit shall not be transferred.

(p) The permittee shall immediately inform the Department of any change of mailing address of the permittee

and any authorized agent until all requirements of the permit are met.

(q) For permits involving major structures or activities, the permittee shall submit to the Department periodic progress reports on a monthly basis beginning at the start of construction and continuing until all work has been completed. If a permit involves either new armoring or major reconstruction of existing armoring, the reports shall be certified by an engineer licensed in the State of Florida. The permittee or engineer, as appropriate, shall certify that as of the date of each report all construction has been performed in compliance with the plans and project description approved as a part of the permit and with all conditions of the permit, or shall specify any deviation from the plans, project description, or conditions of the permit. The report shall also state the percent of completion of the project and each major individual component. The reports shall be provided to the Department using the form entitled "Periodic Progress Report" – DEP Form 73-111 (Revised 6/04), which is hereby adopted and incorporated by reference. Permits for minor structures or activities do not require submittal of periodic reports unless required by special permit condition.

(r) For permits involving habitable major structures, all construction on the permitted structure shall stop when the foundation pilings have been installed. At that time the foundation location form shall be submitted to and accepted by the Department prior to proceeding with further vertical construction above the foundation. The form shall be signed by a professional surveyor, licensed pursuant to Chapter 472, F.S., and shall be based upon such surveys performed in accordance with Chapter 472, F.S., as are necessary to determine the actual configuration and dimensioned relationship of the installed pilings to the control line. The information shall be provided to the Department using the form entitled "Foundation Location Certification" – DEP Form 73-114B (Revised 9/05), which is hereby adopted and incorporated by reference. Phasing of foundation certifications is acceptable. The Department shall notify the permittee of approval or rejection of the form within seven (7) working days after staff receipt of the form. All survey information upon which the form is based shall be made available to the Department upon request. Permits for repairs or additions to existing structures with

nonconforming foundations are exempt from this condition.

(s) For permits involving major structures, the permittee shall provide the Department with a report by an engineer or architect licensed in the State of Florida within thirty (30) days following completion of the work. The report shall state that all locations specified by the permit have been verified and that other construction and activities authorized by the permit have been performed in compliance with the plans and project description approved as a part of the permit and all conditions of the permit; or shall describe any deviations from the approved plans, project description, or permit conditions, and any work not performed. Such report shall not relieve the permittee of the provisions of paragraph 62B-33.0155(1)(a), F.A.C. If none of the permitted work is performed, the permittee shall inform the Department in writing no later than 30 days following expiration of the permit. The report shall be provided on the form entitled "Final Certification" DEP Form 73-115B (Revised 9/05), which is hereby adopted and incorporated by reference.

(2) The permittee shall not commence any excavation, construction, or other physical activity on or encroaching on the sovereignty land of Florida seaward of the mean high water line or, if established, the erosion control line until the permittee has received from the Board of Trustees of the Internal Improvement Trust Fund the required leave license, except or other forms of

the required lease, license, easement, or other form of consent authorizing the proposed use.

(3) The permittee shall obtain any applicable licenses or permits required by Federal, state, county, or municipal law.

(4) This permit does not authorize trespass onto other property.

(5) In the event of a conflict between a general permit condition and a special permit condition, the special

PERMIT NUMBER: CH-625

PAGE 6

permit condition shall prevail.

(6) Copies of any forms referenced above can be obtained by writing to the Department of Environmental Protection, 2600 Blair Stone Road, MS 3522, Tallahassee, Florida 32399-2400, or by telephoning (850)245-8336.

Approved plans are incorporated into this permit by reference.

Executed in Tallahassee, Florida.

STATE OF FLORIDA DEPARTMENT OF ENVIRONMENTAL PROTECTION

Tony D. McNeal, P.E., Administrator

my/NWX

Coastal Construction Control Line Program

#### CERTIFICATE OF SERVICE

The undersigned duly designated deputy clerk hereby certifies that this permit and all copies were sent on the filing date below to the following listed persons:

Owner: Brian and Lutz Matlin: brianandluz@yahoo.com

Agent: Kreg Maheu: kmaheu@dmkassoc.com

Charlotte County Planning and Zoning: William.byle@charlottecountyfl.gov

Field Inspector: Jennifer Cowart

#### FILING AND ACKNOWLEDGMENT

FILED, on this date, pursuant to Section 120.52, F. S., with the designated Department Clerk, receipt of which is hereby acknowledged.

Clari

<u>05/11/2017</u>

Date

#### NOTICE OF RIGHTS

This action is final and effective on the date filed with the Clerk of the Department unless a petition for an administrative hearing is timely filed under sections 120.569 and 120.57, Florida Statutes, before the deadline for filing a petition. On the filing of a timely and sufficient petition, this action will not be final and effective until further order of the Department. Because the administrative hearing process is designed to formulate final agency action, the hearing process may result in a modification of the agency action or even denial of the application.

PERMIT NUMBER: CH-625

PAGE 7

#### Petition for Administrative Hearing

A person whose substantial interests are affected by the Department's action may petition for an administrative proceeding (hearing) under sections 120.569 and 120.57, Florida Statutes. Pursuant to rule 28-106.201, Florida Administrative Code, a petition for an administrative hearing must contain the following information:

(a) The name and address of each agency affected and each agency's file or identification number, if known;

- (b) The name, address, any e-mail address, any facsimile number, and telephone number of the petitioner, if the petitioner is not represented by an attorney or a qualified representative; the name, address, and telephone number of the petitioner's representative, if any, which shall be the address for service purposes during the course of the proceeding; and an explanation of how the petitioner's substantial interests will be affected by the agency determination;
  - (c) A statement of when and how the petitioner received notice of the agency decision;
  - (d) A statement of all disputed issues of material fact. If there are none, the petition must so indicate;
- (e) A concise statement of the ultimate facts alleged, including the specific facts that the petitioner contends warrant reversal or modification of the agency's proposed action;
- (f) A statement of the specific rules or statutes the petitioner contends require reversal or modification of the agency's proposed action, including an explanation of how the alleged facts relate to the specific rules or statutes; and
- (g) A statement of the relief sought by the petitioner, stating precisely the action petitioner wishes the agency to take with respect to the agency's proposed action.

The petition must be filed (received by the Clerk) in the Office of General Counsel of the Department at 3900 Commonwealth Boulevard, Mail Station 35, Tallahassee, Florida 32399-3000. Also, a copy of the petition shall be mailed to the applicant at the address indicated above at the time of filing.

#### Time Period for Filing a Petition

In accordance with rule 62-110.106(3), Florida Administrative Code, petitions for an administrative hearing by the applicant must be filed within 21 days of receipt of this written notice. Petitions filed by any persons other than the applicant, and other than those entitled to written notice under section 120.60(3), Florida Statutes, must be filed within 21 days of publication of the notice or within 21 days of receipt of the written notice, whichever occurs first. Under section 120.60(3), Florida Statutes, however, any person who has asked the Department for notice of agency action may file a petition within 21 days of receipt of such notice, regardless of the date of publication. The failure to file a petition within the appropriate time period shall constitute a waiver of that person's right to request an administrative determination (hearing) under sections 120.569 and 120.57, Florida Statutes, or to intervene in this proceeding and participate as a party to it. Any subsequent intervention (in a proceeding initiated by another party) will be only at the discretion of the presiding officer upon the filing of a motion in compliance with rule 28-106.205, Florida Administrative Code.

#### Extension of Time

Under rule 62-110.106(4), Florida Administrative Code, a person whose substantial interests are affected by the Department's action may also request an extension of time to file a petition for an administrative hearing. The Department may, for good cause shown, grant the request for an extension of time. Requests for extension of time must be filed with the Office of General Counsel of the Department at 3900 Commonwealth Boulevard, Mail Station 35, Tallahassee, Florida 32399-3000, before the applicable deadline for filing a petition for an administrative hearing. A timely request for extension of time shall toll the running of the time period for filing a petition until the request is acted upon.

#### Mediation

Mediation is not available in this proceeding.

PERMIT NUMBER: CH-625

PAGE 8

#### Judicial Review

Once this decision becomes final, any party to this action has the right to seek judicial review pursuant to section 120.68, Florida Statutes, by filing a Notice of Appeal pursuant to rules 9.110 and 9.190, Florida Rules of Appellate Procedure, with the Clerk of the Department in the Office of General Counsel, 3900 Commonwealth Boulevard, M.S. 35, Tallahassee, Florida 32399-3000; and by filing a copy of the Notice of Appeal accompanied by the applicable filing fees with the appropriate District Court of Appeal. The Notice of Appeal must be filed within 30 days from the date this action is filed with the Clerk of the Department.

#### Newspaper Publication

The Agency will not publish or require the person requesting a permit to publish in a newspaper a notice of receipt of the permit application or notice of Agency action granting or denying the permit.

Persons receiving a permit are advised that interested parties who become aware of Agency action approving or denying the permit, or who observe work on the project within certain time frames without any prior notice, may have rights to petition for an administrative hearing under Chapter 120, F.S. For this reason, it may be in the best interest of the person proposing the activity to publish, at its expense, a one-time "Notice of Permit Issuance" in a newspaper of general circulation in the county where the activity is located meeting the requirements of Chapter 50, F.S. Agency staff can provide persons with the information for such a notice upon request. Persons who are substantially affected by the proposed action may petition for an administrative hearing within the time frames specified in the notice and Chapter 120, F.S.

#### SKETCH AND DESCRIPTION:

#### DESCRIPTION:

A SEPTIC DRAIN FIELD EASEMENT BEING OVER UNDER AND ACROSS A PORTION OF PARCEL 2, AS DESCRIBED IN OFFICIAL RECORDS BOOK 3574, PAGES 1174 THROUGH 1176, OF THE PUBLIC RECORDS OF CHARLOTTE COUNTY FLORIDA. SAID EASEMENT BEING MORE PARTICULARLY DESCRIBED AS FOLLOWS:

COMMENCE AT THE NORTHEAST CORNER OF SAID PARCEL 2, THENCE SOUTH 28 DEGREES 10 MINUTES 11 SECONDS EAST ALONG THE EAST LINE OF SAID PARCEL 2, A DISTANCE OF 22.51 FEET TO THE POINT OF BEGINNING OF THIS DESCRIPTION; THENCE CONTINUE SOUTH 28 DEGREES 10 MINUTES 11 SECONDS EAST ALONG SAID EAST LINE A DISTANCE OF 46.41 FEET; THENCE SOUTH 61 DEGREES 45 MINUTES 46 SECONDS WEST A DISTANCE OF 9.31 FEET; THENCE NORTH 26 DEGREES 54 MINUTES 02 SECONDS WEST A DISTANCE OF 46.42 FEET; THENCE NORTH 61 DEGREES 45 MINUTES 46 SECONDS EAST A DISTANCE OF 8.29 FEET TO THE POINT OF BEGINNING. SAID EASEMENT CONTAINING 408.2 SQUARE FEET MORE OR LESS.

#### SURVEYOR'S NOTATIONS:

- 1. THIS SKETCH DOES NOT REPRESENT A BOUNDARY SURVEY AND IS ONLY INTENDED TO DEPICT THE DESCRIPTION HEREON.
- 2. BEARINGS ARE BASED ON DEED DATA BEARING REFERENCED TO THE EAST LINE OF PARCEL 2, BEING SOUTH 28 DEGREES 10 MINUTES 11 SECONDS WEST.
- 3. ALL DISTANCES ARE EXPRESSED IN U.S. STANDARD FEET AND DECIMALS THEREOF.
- 4. THIS SKETCH AND DESCRIPTION CONTAINS TWO (2) SHEETS AND IS INTENDED TO BE USED IN ITS ENTIRETY.
- 5. NOT VALID WITHOUT THE SIGNATURE AND THE ORIGINAL RAISED SEAL OF A FLORIDA SURVEYOR AND MAPPER.

#### PREPARED FOR THE EXCLUSIVE USE OF:

ROBERT AND CATHERINE HARVIE: MORGAN STANLEY: MILLER, CROSBY & MILLER, P.A.: OLD REPUBLIC NATIONAL TITLE INSURANCE COMPANY.

#### LEGEND:

Approx.=Approximate
(C)=Calculated data
C.=Chord Length
C.B.=Chord Bearing
D.O.T.=Department of Transportation
Drain.=Drainage
Es'mt=Easement
L.B.=Land Surveying Business
O.R.=Official Records
(P)=Plat data
(F)=Field data
P.T.=Point of Tangency
P.C.=Point of Curve

P.B.=Plat Book
PG=Page
P.I.D.=Parcel Identification
P.O.B.=Point of Beginning
P.O.C.=Point of Commencement
P.O.T.=Point of Terminus
R/W=Right-of-Way
S.F.=Square Feet
Util.=Utility
Q=Centerline
P=Property Line
P.R.C.=Point of Reverse Curve
P.C.C.=Point of Compound Curve

DATE:	10/30/13

WARREN (BARRY) McLEOD

BY:

NOTE: "Not valid without the signature and the original raised seal of a Florida licensed surveyor and mapper".

Additions, Deletions, or Reproductions of this survey is prohibited without the written consent of DMK Associates, Inc. SHEET 1 OF 2

ASSC CIATE
ASSC CIATE
AND ASSC CIATE
ASSC

FAM: (941) 475-1881

DATE: 10/30/13 JOB No. 13-0183

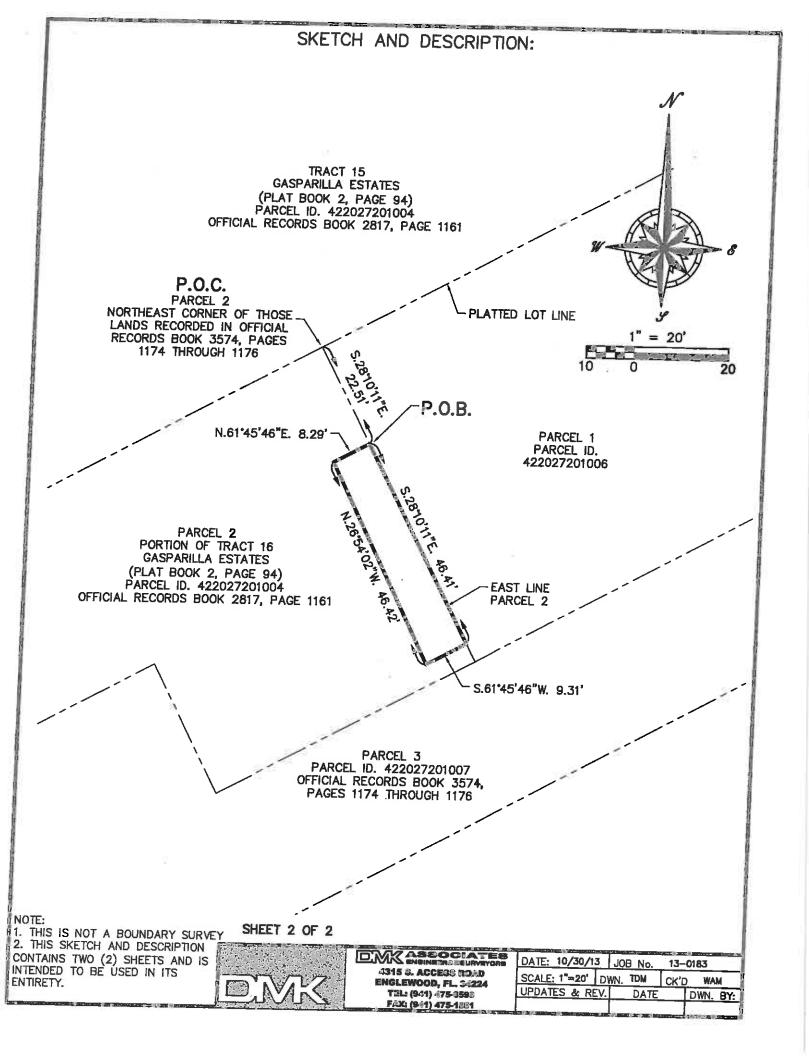
SCALE: N/A DWN, TDM CK'D WAM

UPDATES & REV. DATE DWN. BY:

Professional Surveyor and Mapper

Florida Licensed Surveyor No. 4855

Land Surveying Business No. 3943





February 23, 2018

Brian Matlin P.O. Box 89 Placida, F:, 33946

Re:

Easement Encroachment 9876 Little Gasparilla Island

Mr. Matlin:

Thank you for contacting FPL about the encroachment of 10' FPL easement on 9876 & 9880 Little Gasparilla Island in the platted utility easement at the referenced location. FPL has no objection to this trenching through the easement, however FPL does not agree to the future encroachment of any other structures into the easement.

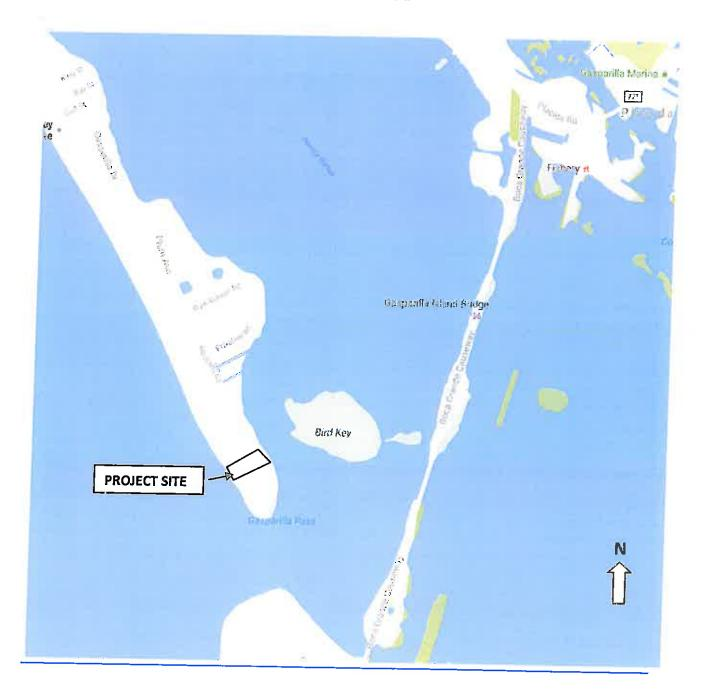
If I can be of any further assistance, please contact me at 941-423-4838.

Sincerely,

Jane Wolford Technical Specialist I

Prepared by: W. E. Hankins				
	SEMENT Stocked) Rev. 6/80			
Pole No. 2467-7-570 THIS INSTRUMENT	WAS PREPARED ! LIGHT COMPANY X 1730	r, Sec. <u>27</u>	9/3 Twp. <u>42</u> 841 PG	19 <u>85</u> Rge. 20
The undersigned, owner (s) of the premises desc good and valuable consideration, the adequacy and receipt & Light Company, its licensees, agents, successors, and assi maintenance of overhead and underground electric utility is tenant equipment) to be installed from time to time; with	ribed below, in considers of which is hereby ackno- gns, an easement forever acilities (including wires, the right to reconstruct, it tem, on the property des	ation of the powledged, gra for the const poles, guys, improve, add scribed as foll	ayment of \$1 nt and give to ruction, open cables, conduto, enlarge, cows:	.00 and other Florida Power ation and its and appur- hange the voltage,
An easement of the Northerly ten (10) feet Subdivision, as recorded in Plat Book 2, Pa Florida being more particularly described a Parcel No.2	DE VA. Public Da	et 16, Ga cords of	sparilla Charlotte	Estates County,
Commencing at a point where the Northernmos on the shore line of Little Gasparilla Soun North line Tract 16. 107 feet more or less Foint of Beginning. Thence S 28° 10' 11" E point on a line being the South line of the 49" W and parallel with the North line Tract 30.0 feet, thence S 61° 49" 49" W to a point Gulf of Mexico, 175 feet +/-, thence in a No said M.H.W.L. 45 feet +/- to a point of inte passing through the Roint of Beginning and thence N 61° 49° 49" E from said point 244.4 Beginning.	Thence S 01° to a standard ma from the Point of North 73 feet of 16, 60.00 feet, on the M.W.L. withwesterly direction with the eving a bearing feet more or le	49' 49"   Irker now If Beginn: Tract 1   thence   on the ; ection mes e North 1 of S 61° ss to the	set and set an	eid the the s 61° 49° 11" W, e of the along sact 16,
together with the right to permit any other person, firm or of cable and conduit within the easement and to operate the saland egress to said premises at all times, to clear the land and within the easement area; to trim and cut and keep trimmed outside of the easement area which might interfere with or it mission or distribution, and further grants, to the fullest extended the easement area which might interfere with or it mission or distribution, and further grants, to the fullest extended the easement area which might interfere with or it mission or distribution, and further grants, to the fullest extended the easement area which might interfere with or it mission or distribution, and further grants, to the fullest extended the easement area which might interfere with or it mission or distribution, and further grants.	me for communications parties of all tree and cut all dead, weak, ill upon the lines or system of the undersioned by	purposes with s, undergrow eaning or dai rms of comm	the right of it theor other of sperous trees unications or	ingress TT Structure or limbs TT STRUCTURE OF LIMBS TRUCTURE OF LI
IN WITNESS WHEREOF, the undersigned has agreement on School be 19 15.  Signed, sealed and delivered	signed and scaled this		15 (1) (1)	3 <u>A</u>
in the presence of:  Zame Agen  DMANG	Jan H	eyh		(SEAL)
Opnie Lockenburger	UDTE 4	10 mg		(SEAL)
				(SEAL)
STATE OF FLORIDA AND COUNTY OF The foregoing instrument was acknowledged before me this	day of _	Control of the F	d. \$	County 1 9
by So the Field and _ and _	Secrets	., <i>J. I</i> A	Sille-	A.C
NOV 19.		-	behalf of the	corporation.
GHAN	NOTARY PUBLIC, ST MY COMMISSION EXI	ATE OF FLO PIRES:	RIDA AT LAR	GE
The foregoing instrument was acknowledged before me this	6 54 day or	». • • • • • • • • • • • • • • • • • • •	eft.	1983_
by	NOTARI PROJECT	\$ //	Jewone	Concer
	MY COMMERCIAL	RES SIZ	ly 25,	1788

# BRIAN MATLIN 9876 LITTLE GASPARILLA ISLAND LOCATION MAP



DMK ASSOCIATES, INC. USE ONLY					
Date Received					
Job No.	15-0239				
Ī					

## ON-SITE WASTEWATER DISPOSAL SYSTEM APPLICATION/SUBMITTAL AUTHORIZATION FORM

CLIENT INFORMATION						
ORDERED BY: Krcg Maheu		☐ Builder	Owner # Auth, Rep.	PHONE: 94	1-412-1293	
GENERAL CONTRACTORS NAMI						
PROPERTY OWNER'S FULL NAMI					36-649-1805	
OWNER'S ADDRESS: 9876	and 9880 Little Gasparilla Island, I	Placida 33946				
LEGAL DESCRIPTION						
LOT: 16B and 16D	BLOCK:	SUBDIVISION: Gasparill	la Estates			
STREET ADDRESS: 9876 and 9880 I	ittle Gasparilla Island					
SECTION: 27	TOWNSHIP: 42	S RANGE <u>20</u>	E COUNTY:	CHARLOTTE		
SITTE DI ANI SDIZCTUICO						
SITE PLAN SPECIFICS	D. Cr. Com					
	BACK <u>525'</u>					
<u></u>	L FRONT R	R. SIDE L. SIDE	BACK	<del></del>	BACK	l
SIDEWALK: ☐ YES ♣ NO				LEFT		RIGHT
				,	'	
SUBMITTAL CHECKLIST				<u>L</u>	FRONT	
A. BUILDING PLANS:	<b>№</b> SUBMITTED	☐ TO BE DELIVERED BY		RO	DADWAY	<del></del>
B. SURVEY:	<b>▼</b> SUBMITTED	ORDERED	(DATE)	<del></del>		
C. AUTHORIZED AGENT: OW	NER CONTRACTO		ATES, INC. (Complete "Own	و من المناسبة		·
		ibmit to Health Dept. only if author	nized as Agent,	ers Aumonzauon i	o Act as Agent	." Ixelow)
D. PROOF OF OWNERSHIP	# DEED	□ SUBMITTED				
	☐ TAX CERTIFICATION	☐ TO BE DELIV	ERED BY	(DATE)		_
NOTES:						
OWNER'S AUTHORIZATION	TO ACT AS AGENT					
Pursuant to Section 64E 6 004	1/9\ I hanshy contify that I	Communication to the state of	41 11 11 11 11 11			
Pursuant to Section64E-6.004 therefore authorize DMK Associa	ates, Inc., Engineers and Si	urveyors, to act in my beha	scribed in the attached all in all aspects of the	deed and/or ta preparation an	x certificate, id submittal	and I of an
application for an on-site sewage tr	eatment and disposal systen	n.		-		
PRINTED/TYPED NAME Bri	an and Luz Matlin	· · · · · · · · · · · · · · · · · · ·				
nt	Le be	y Yacher		1	, -	
SIGNATURE //	-500	7 / 100	DATE	6-16-	/	
/						
<i>₽</i>						

#### DECLARATION OF RESTRICTIONS/UTILITY EASEMENT

#### ONSITE SEWAGE TREATMENT AND DISPOSAL SYSTEM

The undersigned <u>Brian G. and Luz M. Matlin</u> as owner(s) of the following described real property located in Charlotte County, Florida, for the sum of \$10.00 and other good and valuable consideration, receipt of which is hereby acknowledged, and to qualify for issuance by the Florida Department of Health(FDOH/CCHD) of an Onsite Sewage Treatment and Disposal System (OSTDS) construction permit, hereby agrees to the following restrictions against the property described as:

GASPARILLA ESTATES BEG NE COR TRACT 16 TH SW 107.14 FT POB CONT SW 233 FT SE 45 FT NE 170 FT SE 30 FT NE 48.3 FT NW 73 FT TO POB AKA P-1 301/479 349/274 798/1825 916/910 1138/2038 3574/1174 E3824/799 4020/979

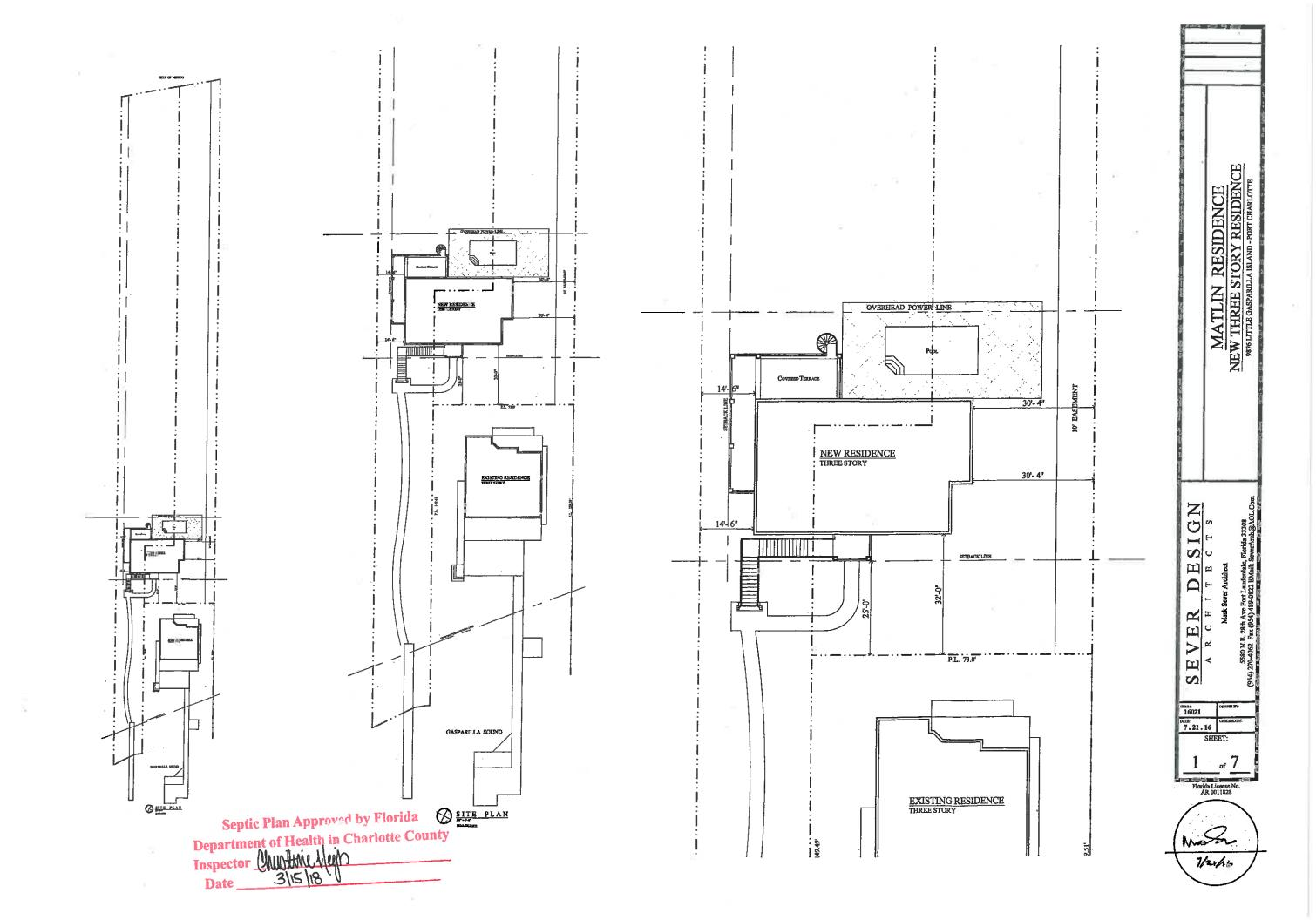
GASPARILLA ESTATES S 60 FT OF W 173 FT OF N 103 FT TRACT 16 & S 30 FT OF E 162 FT OF N 103 FT TRACT 16 BEING MORE PARTICULARLY DESC IN 349/274 AKA P1-1 360/297 468/782 1039-1580 1138/2040 3574/1174 E3824/799 4020/979

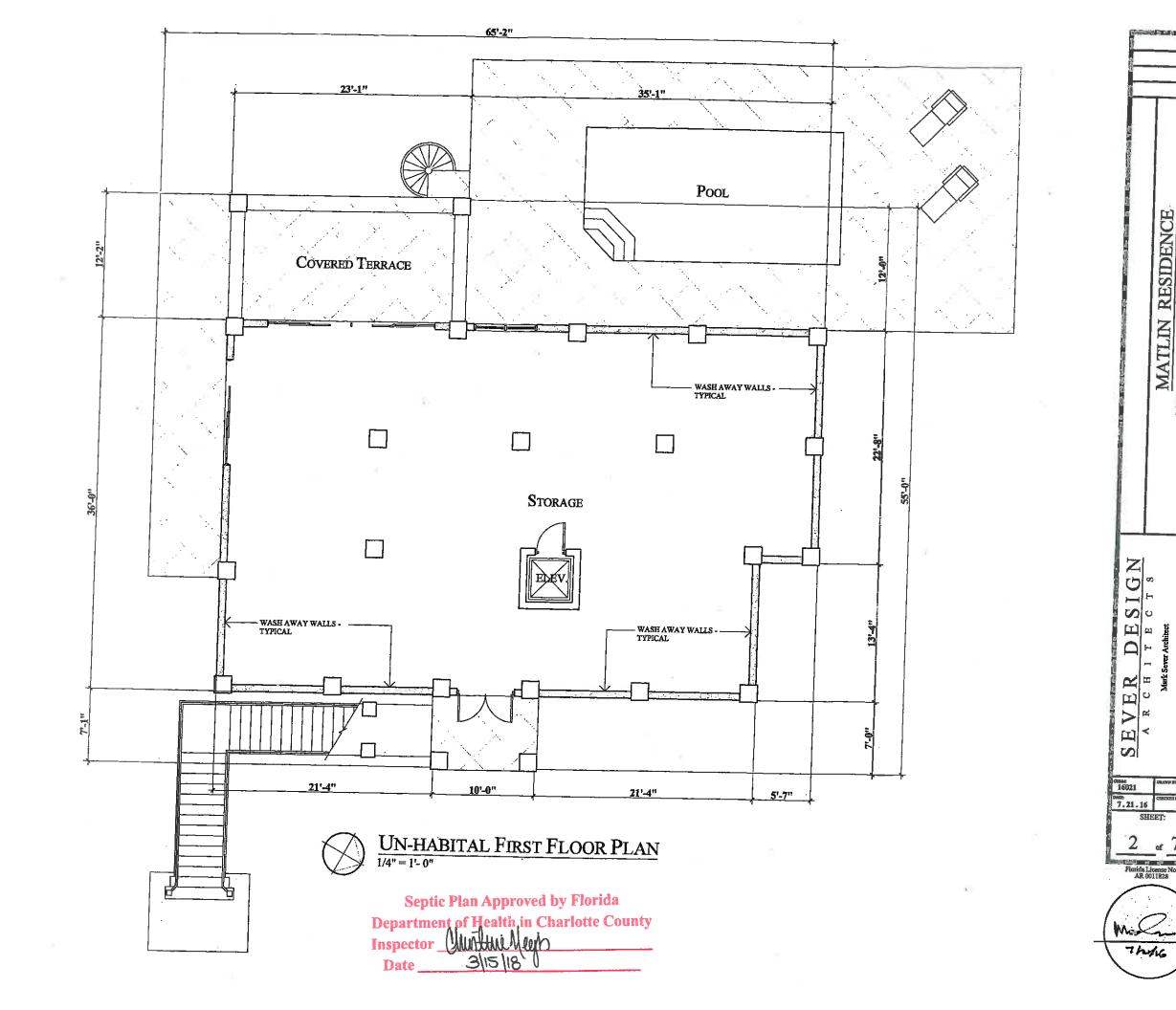
- A. The above-described property chall contain the following restrictions, which are referred to as "Utility Easement" pursuant to Florida Administrative Code ("F.A.C.") Section 64E-6.004(7)(a):
  - 1. <u>Tract 16 Parcels P-1 and P-1-1</u>, House constructed on multiple lots with one septic system. All lots must be sold as a single unit and cannot be subdivided for any real estate transaction.
  - This Declaration of Restrictions/Utility Easement shall be deemed a covenant running with the land and shall be binding upon the undersigned, their lessees, successors and assigns, until sanitary sewers are made available to and accessed by the property, at which time the restriction shall be terminated and released.
  - The OSTDS shall be maintained and operated pursuant to the more stringent of the laws, rules and regulations of Section 381.0065, Florida Statutes ("F.S."); Chapter 64E-6, F.A.C.; Code Chapter 3-8-250 – 3-8-263 as amended.

B.	This Declaration of Restrictions/Utility Easement shall be recorded in the public property records of
	Charlotte County, Florida and a certified copy provided to the FDOH/CCHD.

day of\_\_\_ BY: Owner's Signature CHARLOTTE COUNTY CLERK OF CIRCUIT COURT OR BOOK: 4250 PAGE 1384 PAGE: 1 OF 1 Print Owner's Name INSTR # 2562224 Doc Type: RES Recorded: 11/1/2017 at 10:53 AM STATE OF FLORIDA Rec. Fee: RECORDING \$10.00 Cashier By. SARAHR COUNTY OF CHARLOTTE) Michi. The foregoing instrument was acknowledged before me this \_\_\_\_\_ day of \_\_\_\_\_\_ 2017, by Brian Malia, who is personally known to me/ produced FLDL \_as identification. M 345-533-56-828-0 M 345-067-56-259-0 Commission No. My commission expires: \_03,31

> AMY DIAZ Commission # FF 215941 Expires March 31, 2019 Gended Trey Trey Fain Internance 800-965-7919





58'-2" 7'-0" 23'-1" Pool Covered Terrace KITCHEN **6** FAMILY RM DINING STOR. DEN LIVING RM. Foyer 7'-0 21'-4" 21'-4" <u>5'-7"</u> SECOND FLOOR LIVING PLAN
1/4" = 1'-0" Septic Plan Approved by Florida Department of Health in Charlotte County
Inspector (18) Health in Charlotte County
Date 3 15 18

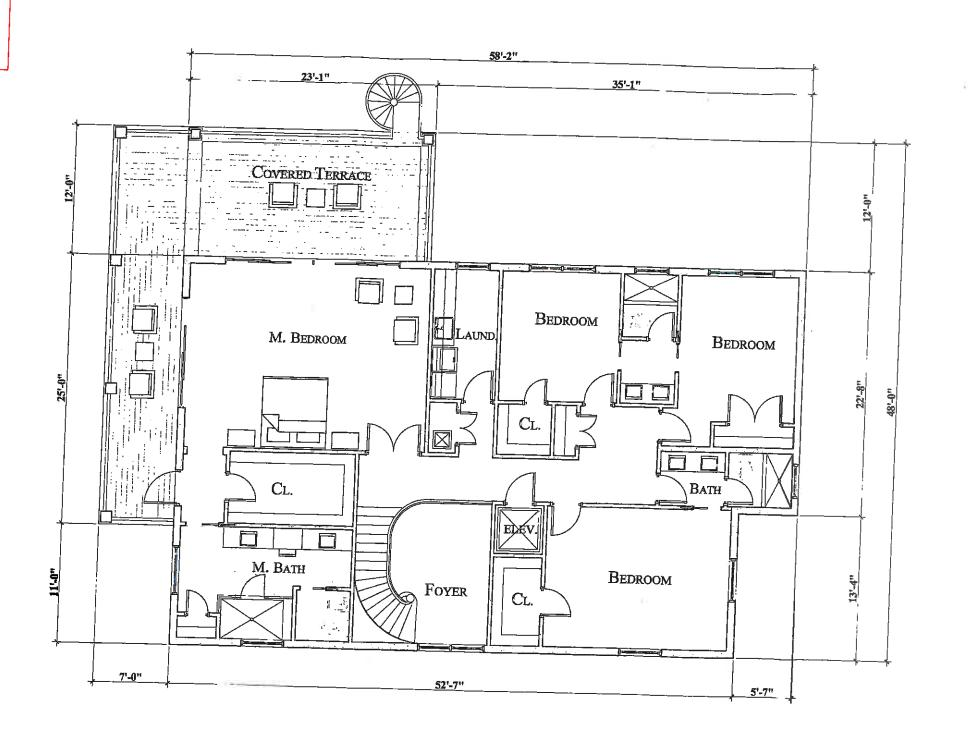
2ND FLOOR LIVABLE AREA: 2,020 SF

MATLIN RESIDENCE
NEW THREE STORY RESIDENCE
9878 LITTLE GASPARILLA ISLAND- PORT CHARLOTTE DESIGN SEVER 16021



3RD FLOOR LIVABLE AREA: 1,870 SF

TOTAL LIVABLE AREA: 3,890SF





## THIRD FLOOR LIVING PLAN

4'' = 1' - 0''

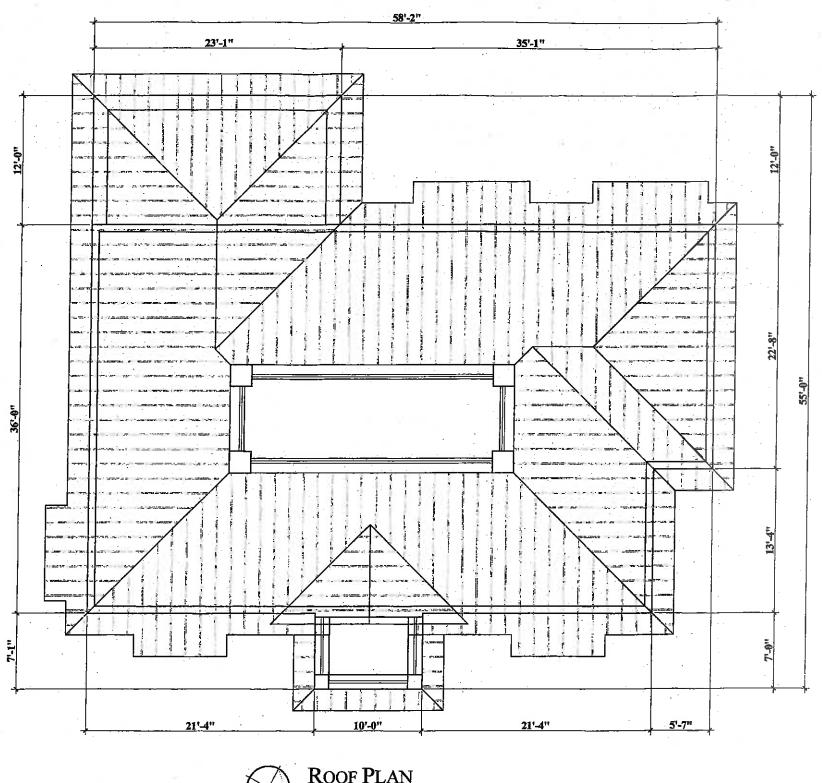
Septic Plan Approved by Florida

Department of Health in Charlotte County

Inspector 18 18

			MATLIN RESIDENCE	NEW THREE STORY RESIDENCE	50.0 LATTLE GASPARILLA ISLAND - PORT CHARLOTTE
	6021	ARCHITECTS	Mark Sever Architect	5580 N.E. 28th Ave Fort Landerdale, Florida 33308 (954) 270-4062 Fax (954) 489-0822 EMail: SeverAmina An Front	מונים ו
DAT	.21.1	HE	ericesos et: of	ne	
L	Florida AR		nse No.	۲	

7/24/6

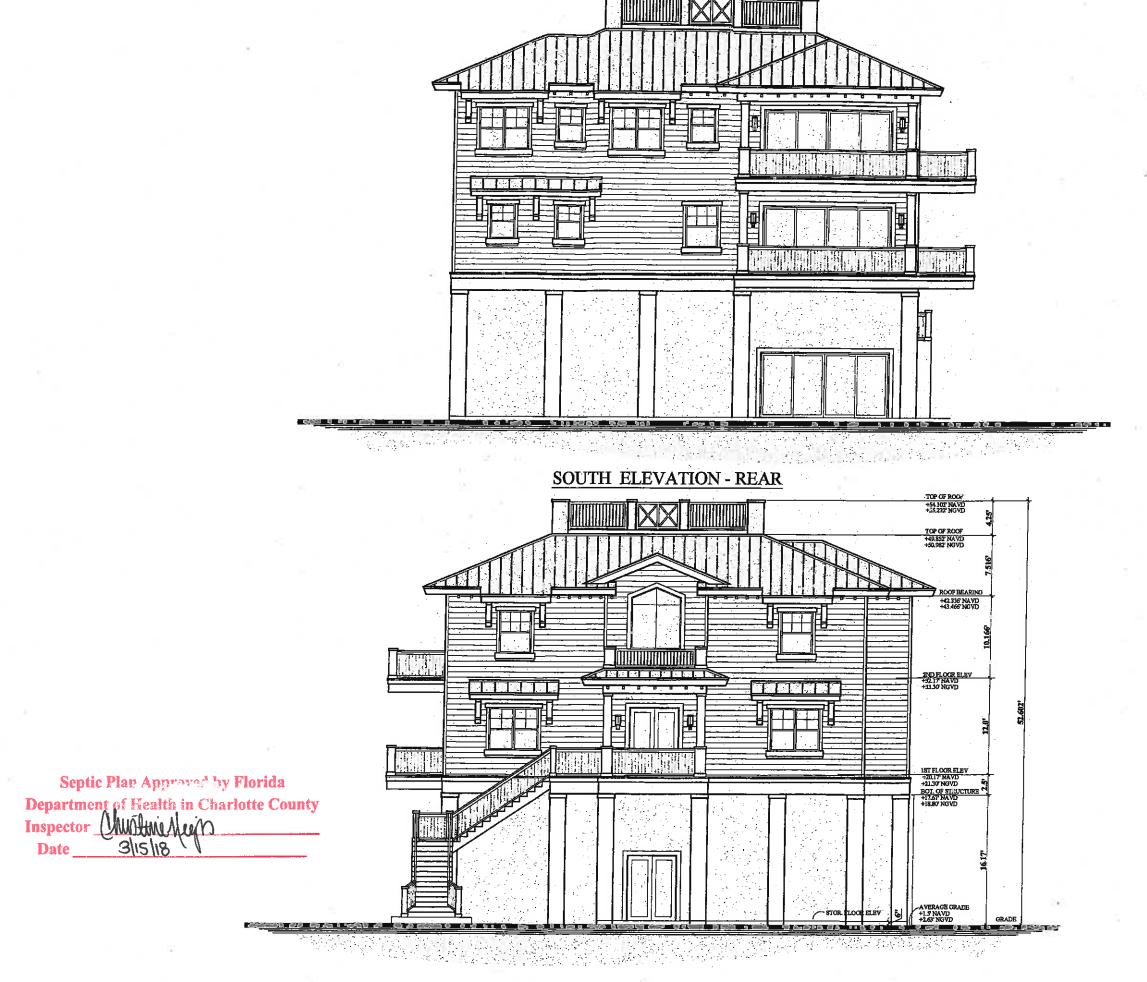


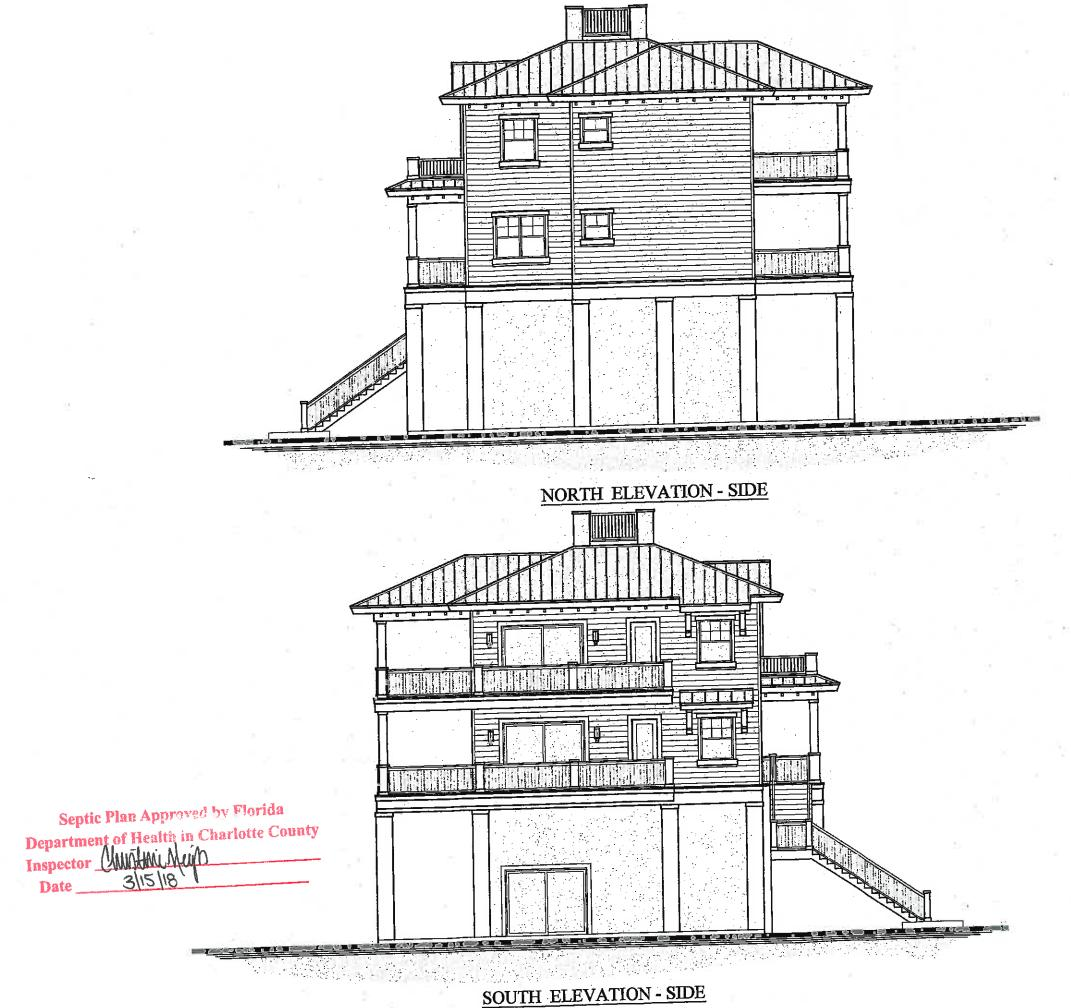
 $\frac{Roof\ PLAN}{1/4"=1'-0"}$ 

Septic Plan Approved by Florida Department of Health in Charlotte County
Inspector William May
Date 3/15/18

MATLIN RESIDENCE
NEW THREE STORY RESIDENCE
8976 LITLE GASPARLLA ISLAND - FORT CHARLOUTE DESIGN SEVER I 16021 DATE: 7.21.16

www





NEW THREE STORY RESIDENCE OFFICIAL STAND-PORT CHARLOTTE

DESI SEVER ARCH

16021 7,21.16

SHEET:

Wash 7/24/6