

BellSouth Telecommunications, Inc. 150 South Monroe Street Suite 400 Tallahassee, Florida 32301

marshall.criser@bellsouth.com

Marshall M. Criser III Vice-President Regulatory & External Affairs

(850) 224-7798 Fax (850) 224-5073

April 15, 2005

Ms. Beth Salak, Director Division of Competitive Markets & Enforcement Florida Public Service Commission 2540 Shumard Oak Boulevard Tallahassee, Florida 32399-0850

Dear Ms. Salak:

Pursuant to Florida Statue 364.051, we are filing herewith revisions to our General Subscriber Services Tariff, Exchange Service Area Maps. Following are the affected pages:

St. Augustine Exchange – Base Rate Area Map	-	Eighth Revised Page
St. Augustine Exchange – Service Area	- - -	Thirteenth Revised Page 1 Ninth Revised Page 2 Eighth Revised Page 3
St. Johns County - Interim Foreign Exchange	-	First Revised Page 1
St. Johns Exchange – Service Area	-	Third Revised Page 1

The purpose of this filing is to correct Exchange Boundary Areas. The exchanges, St. Johns and St. Augustine, for this filing are in BellSouth's certificated territory.

Acknowledgement, date of receipt and authority number of this filing are requested.

Your consideration and approval will be appreciated.

Yours truly,

Marshall M. Marshall M. Criser III (slg)

Marshall M. Criser III Vice President-Regulatory/Bellsouth

Attachments

EXECUTIVE SUMMARY

Introduction:

Prior to the establishment of the St. Johns Exchange, BellSouth established service to several customers from the St. Augustine exchange. When the St. Johns Exchange Map was originally drawn, the map included the two areas being moved that should have been shown on the St. Augustine maps. This filing is to correct the exchange boundary areas to reflect how service is being provided to the two areas. Telephone service to the customers, forty-one customers in West section and twenty-five customers in the East section, in these areas will not be impacted by this tariff filing. BellSouth is merely correcting its maps to reflect how service is being provided.

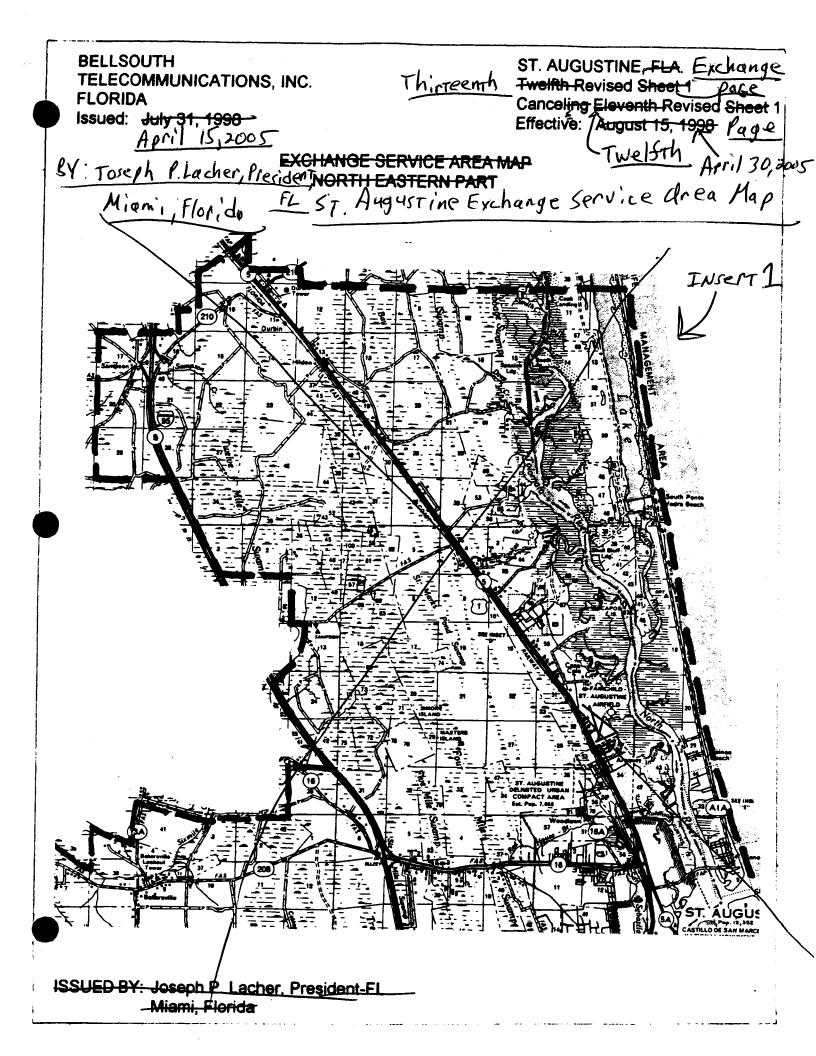
Cost Information:

There is no cost associated with this boundary change.

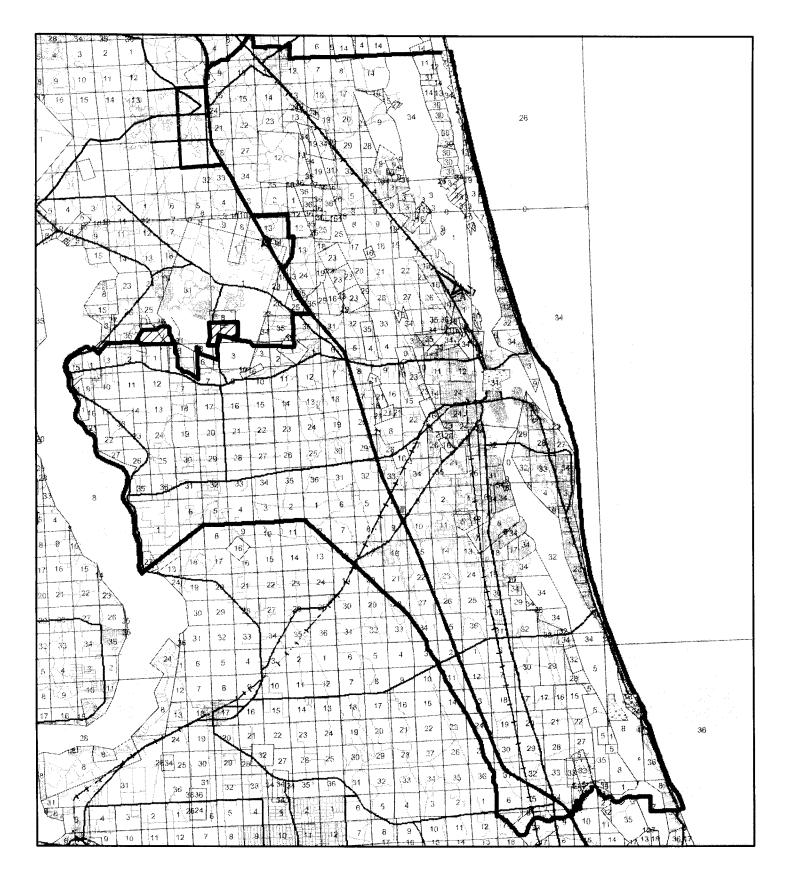
Bell South I Elecommunications, INC. Florida ber, President-FL APC ST. AUGUSTINE, FLExchange Miami, Floridu BOUTHERN BELL TELEPHONE Fighth seventh Revised Sheet Page Cancelling Sixth Revised Sheet Page AND TELEGRAPH COMPANY PLORIDA seventh BASE RATE AREA MAP SFFECTIVE: August 20, 1985 June 21, 1985 ť INCURD: April 30,2005 B & B School Road (AKA Game Club Road) eren F.S.C. B.R A Sesame St. Ext. Boundary Sect 52 5 RAQEITES Carcaba Road Ext. 314 Street Ext. Atlantic Coman* and House Aranci Glimpse of Glory M. -16 1st St. Ext. -N. Bank St. Augustine Inlet⁶ Alice Street E Josiah Street West Bank Orange Street Salt Bun* Bolmes Blvd. San Juan St. Ext. C res Drive Morth Ext. Atlantic Ócean* 4 F.E.C. R.R. -Atlantic Ocean* S.R. 206 -*5 foot contour line above mean. high tide per U.S. Geological Survey W. Bank Matanzas Inlet*

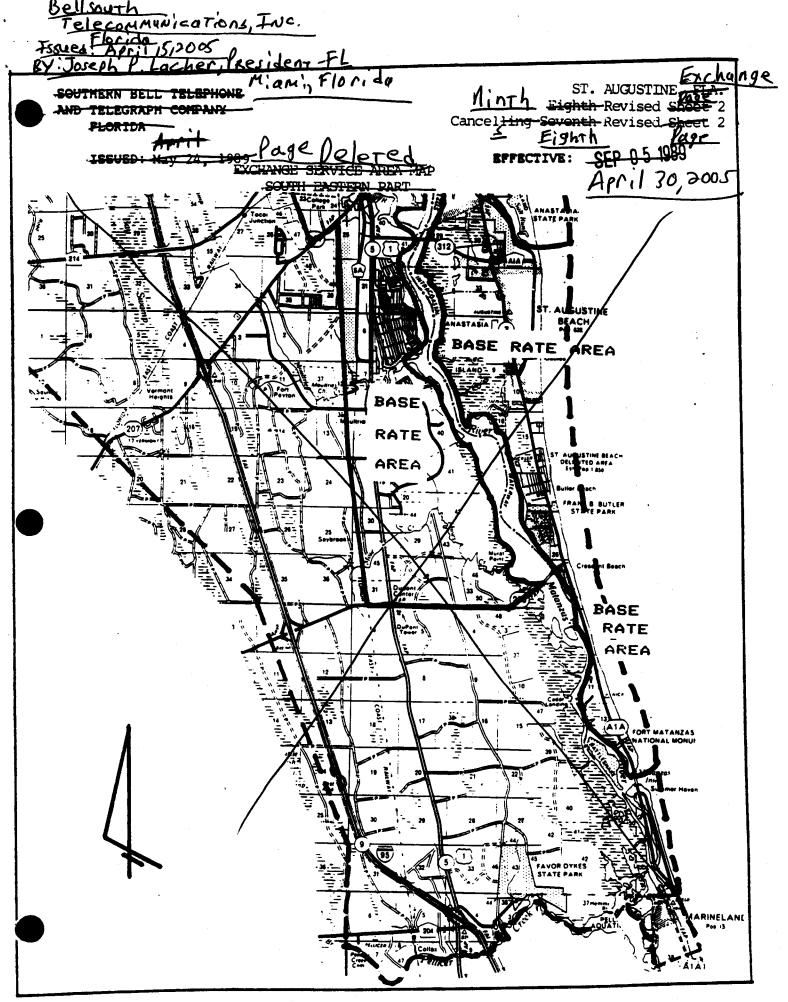
-BY: - Valter H. Alford, Vice President, Hiemi, Florida

-01445

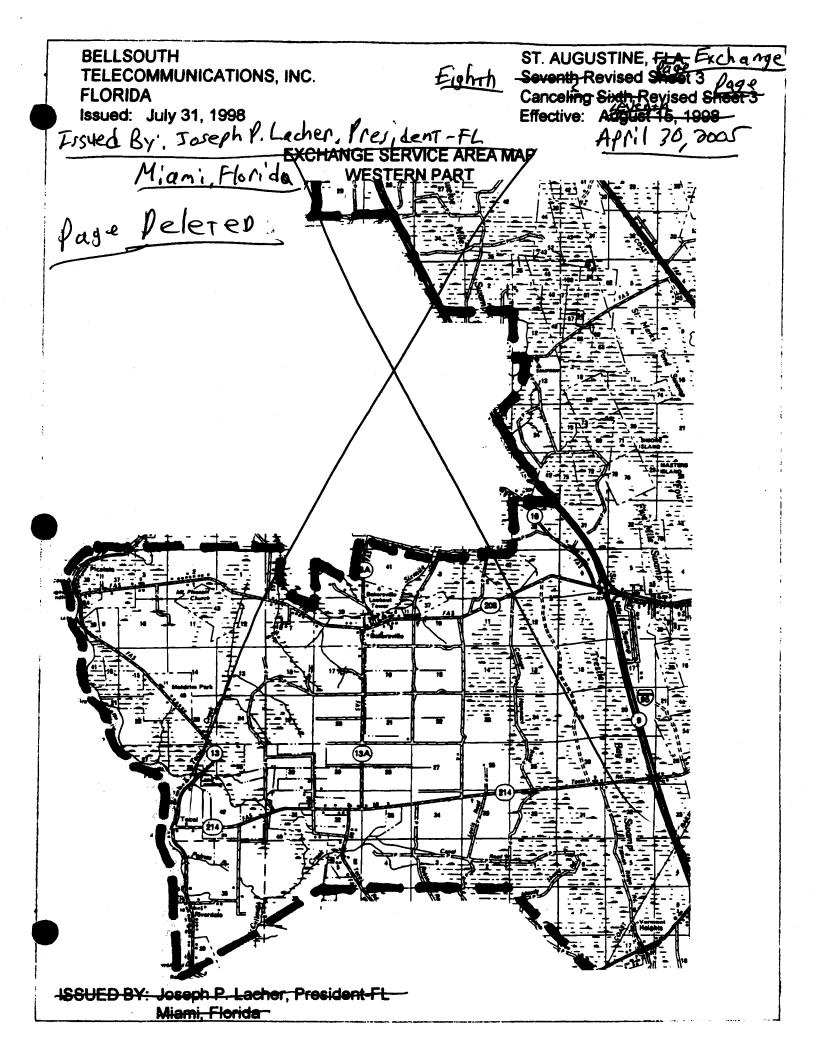


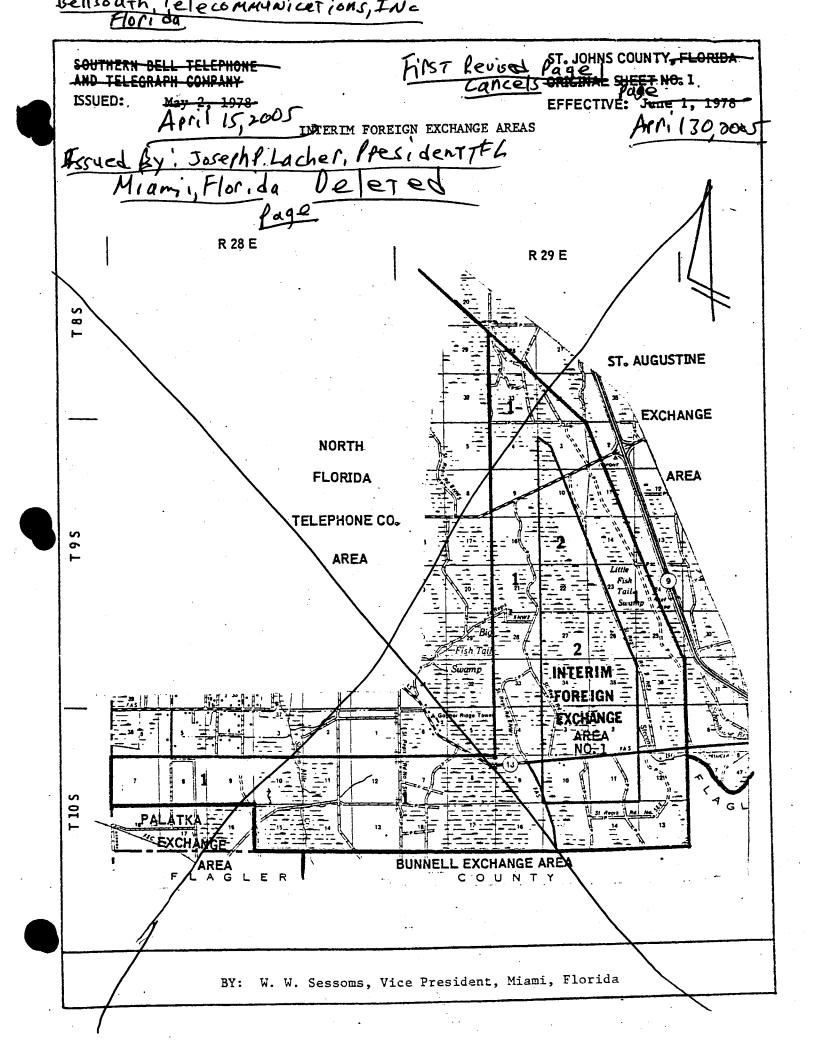
Inser 1





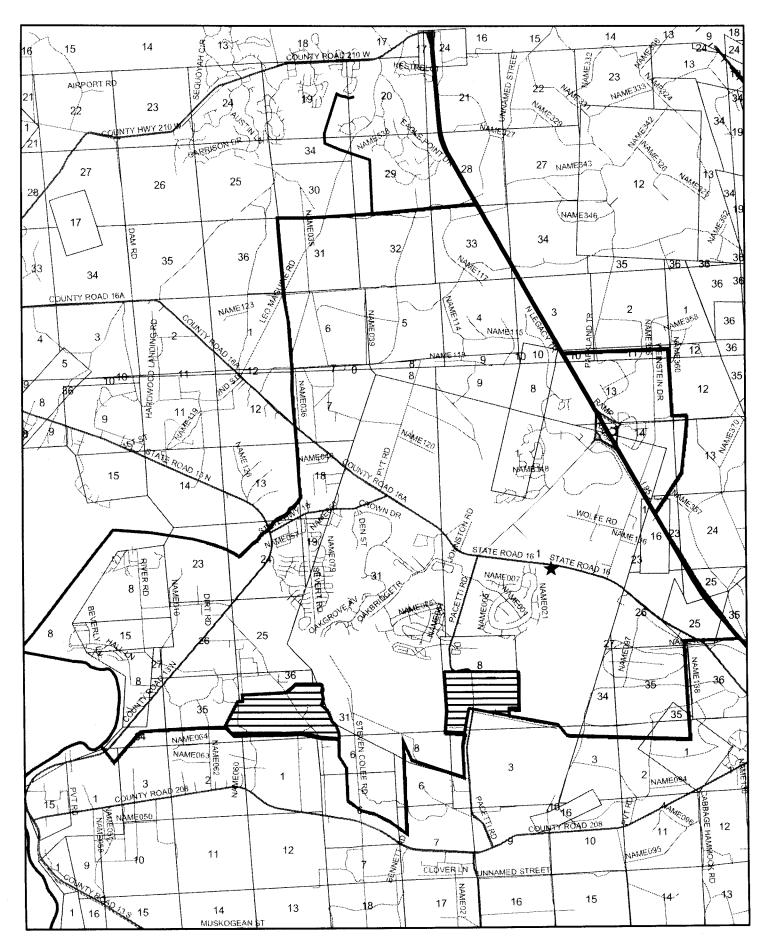
BY: H. C. Henry, Vice President - Florida





Third Second Revised Street T Dans BELLSOUTH Page TELECOMMUNICATIONS, INC. Canceling First Revised Shee Effective: / August 15, 1998-FLORIDA Issued: July 31, 1998 - April 15, 20.05 April 30,2005 Joseph P. Lacher, President-FL Miami Florida Second INSENT 2 ISSUED BY: Joseph P. Lacher, President-FL-Miami, Florida

Insen 2



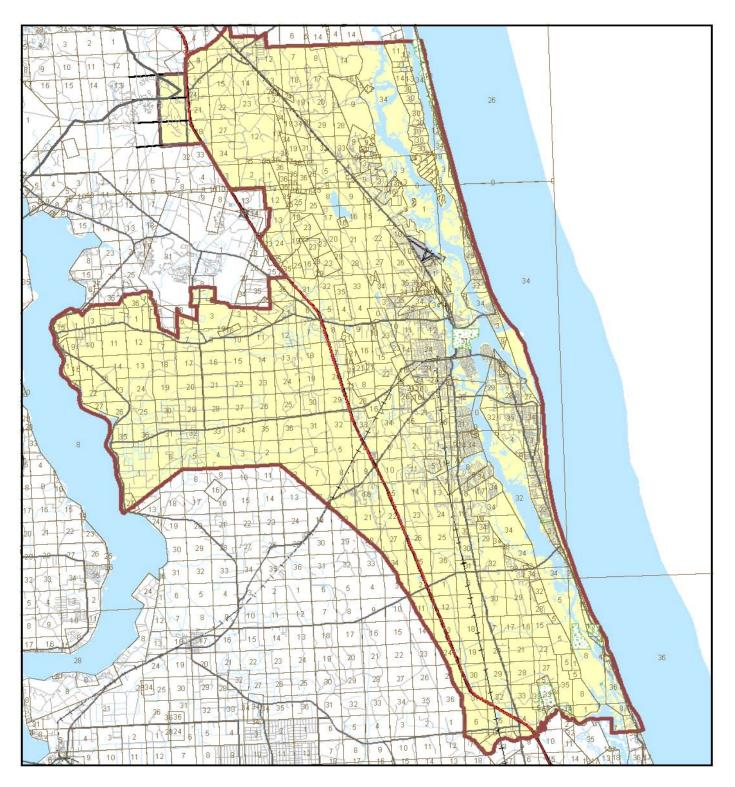
EFFECTIVE: April 30, 2005

Base Rate Area Map

Page Deleted

EFFECTIVE: April 30, 2005





EFFECTIVE: April 30, 2005

Page Deleted

EFFECTIVE: April 30, 2005

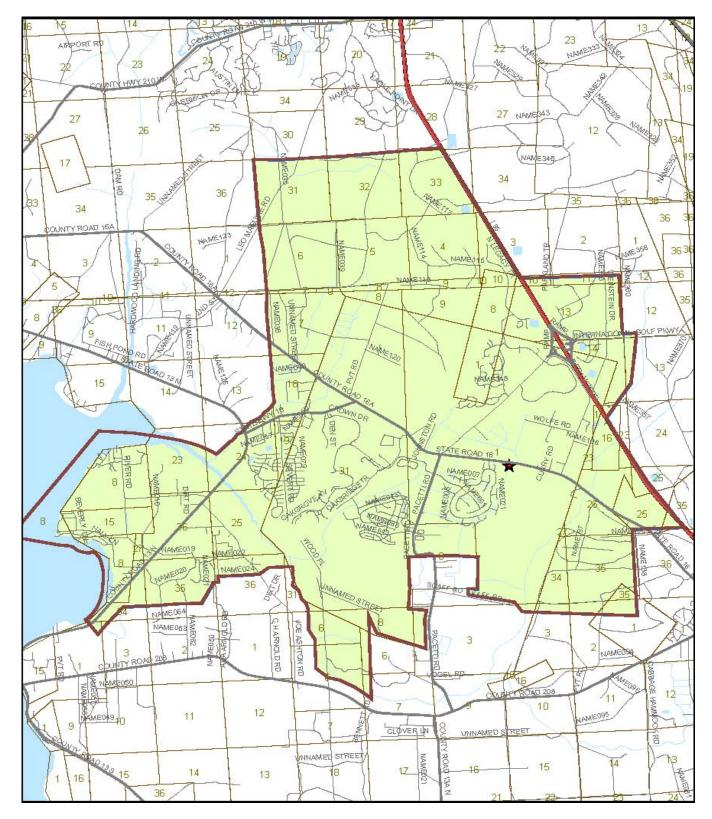
Page Deleted

EFFECTIVE: April 30, 2005

INTERIM FOREIGN EXCHANGE AREAS

Page Deleted

EFFECTIVE: April 30, 2005



St. Johns Exchange Service Area Map

All BellSouth marks contained herein and as set forth in the trademarks and servicemarks section of this Tariff are owned by BellSouth Intellectual Property Corporation.