

CIPAL OFFICES: IIMBEPLANE ROAD . HASSEE, FLORIDA 32312 904-893-8600 FAX 904-668-2731

> ECONOMIC RESEARCH AND ANALYSIS

Ben Johnson Associates, Inc

November 17, 1993

931111- SUL

Director Division of Records and Reporting Florida Public Service Commission 101 East Gaines Street Tallahassee, Florida 32399-0870

Dear Sir or Madam:

Enclosed please find an application and supporting documentation for the purpose of obtaining an original wastewater certificate for Resort Village Utility, Inc.

We have generally followed the model tariff, with a few minor exceptions. Notably, we have modified Rule 16 on Sheet 11.0 to include a provision for interest on delinquent bills. Similarly, we have modified Sheet 31.0 to conform to the anticipated uses within the proposed Resort Village service territory.

The proposed rates reflect the fact that St. George Island is an environmentally sensitive area, requiring an advanced level of wastewater treatment, and the fact that land costs are high.

If you have any questions or comments, please feel free to call me.

Sincerely,

Ben Johnson, Ph.D.

BJ/bv

DOCUMENT HUMBER-DATE 12399 NOV 18 % FEGG-RECORDS/REPORTING

ACK AFA APP CAF CAN CT F. LE 11 R W 1311 NORTH 18TH STREET BOISE, IDAHO 83702 208-342-1700

FAX 208-384-1511

FLORIDA PUBLIC SERVICE COMMISSION

INSTRUCTIONS FOR COMPLETING APPLICATION FORM FOR ORIGINAL CERTIFICATE

(Section 367.045, Florida Statutes)

(For a Proposed or Existing System Requesting Initial Rates and Charges 93/111-5K

General Information

The attached form has been prepared by the Florida Public Service Commission to aid utilities under its jurisdiction to file information required by Chapter 367, Florida Statutes, and Chapter 25-30, Florida Administrative Code. Any questions regarding this form should be directed to the Division of Water and Sewer, Bureau of Certification (904-488-8482).

Instructions

1. Fill out the attached application form completely and accurately.

2. Submit the proper filing fee pursuant to Rule 25-30.020, Florida Administrative Code.

3. Complete all the items that apply to your utility. If an item is not applicable, mark it "not applicable" (NA). Do not leave the space blank.

4. Notarize the completed application form.

5. The original and fifteen copies of the completed application, one copy each of the territory and system maps, the original and two copies of the proposed tariff(s), and the proper filing fee should be mailed to:

> Director, Division of Records and Reporting Florida Public Service Commission 101 East Gaines Street Tallahassee, Florida 32399-0850

> > DOCUMENT NUMBER-DATE

PPSC-RECORDS/REPORTING

93 111 - Su

APPLICATION FOR ORIGINAL CERTIFICATE PURSUANT TO SECTION 367.045, FLORIDA STATUTES

(For a Proposed or Existing System Requesting Initial Rates and Charges)

To: Director, Division of Records and Reporting Florida Public Service Commission 101 East Gaines Street Tallahassee, Florida 32399-0850

The undersigned hereby makes application for original certificate(s) to operate a <u>(water) and/or (wastewater)</u> utility in <u>Franklin</u> County, Florida, and submits the following information:

PART I APPLICANT INFORMATION

A) The full name (as it will appear on the certificate), mailing address and telephone number of the applicant:

Tallahassee	Florida	32312	
÷			
Office street ad	ldress	99999999999999999999999999999999999999	
1234 Timberlane	Road		
Name of utility		Phone No.	
Resort Village U		(904) 893-3000	

same

Mailing address if different from street address

B) The name, address and telephone number of the person to contact concerning this application:

Ben Johnson			(904) 893-3000
Name		Phone No.		·
1234 Timberlane Road				
Street address	· ·			
Tallahassee	Florida		32312	
City	State		Z	ip Code

C) Indicate the organizational character of the applicant: (circle one)

(Corporation) Partnership Sole Proprietorship

Other_____ (Specify)

- D) If the applicant is a corporation, indicate whether it has made an election under Internal Revenue Code Section 1362 to be an S Corporation: Yes ______ No _____
- E) If the applicant is a corporation, list names, titles and addresses of corporate officers and directors. (Use additional sheet if necessary).

Ben Johnson, Director, President

F) If the applicant <u>is not</u> a corporation, list names and addresses of all persons owning an interest in the organization. (Use additional sheet if necessary.) N/A

PART II <u>NEED FOR SERVICE</u>

A) Exhibit <u>A</u> - A statement regarding the need for service in the proposed territory, such as anticipated (or actual) development in the area. Identify any other utilities within a four-mile radius which could potentially provide such service in the area and the steps the applicant took to ascertain whether such other service is available. B) Exhibit <u>B</u> - A statement that the provision of service will be consistent with the water and wastewater sections of the local comprehensive plan, as approved by the Department of Community Affairs. If the provision of service is inconsistent with such plan, provide a statement demonstrating why granting the certificate would be in the public interest.

PART III SYSTEM INFORMATION

A) <u>WATER</u>

- Exhibit _______ The number of equivalent residential connections (ERCs) proposed to be served, by meter size and customer class. If development will be in phases, separate this information by phase. In addition, if the utility is in operation, provide the current number of ERCs by meter size and customer class.
- 2) Description of the types of customers anticipated (i.e., single family, mobile homes, clubhouse, commercial, etc.):

N/A

3) In the case of an existing utility, provide the permit number and the date of approval of facilities by the Department of Environmental Regulation (DER) or the agency designated by DER to issue permits:

N/A

4) Indicate the design capacity of the treatment plant in terms of equivalent residential connections (ERCs) and gallons per day (gpd). If development will be in phases, separate this information by phase.

N/A		N/A	
-	(ERCs)	-	(gpd)

5) Indicate the type of treatment: _

N/A

6) Indicate the design capacity of the transmission and distribution lines in terms of ERCs and gpd. If development will be in phases, separate this information by phase. N/A

- 7) Provide the date the applicant began or plans to begin serving customers: <u>N/A</u>
- 8) Exhibit <u>N/A</u> Evidence, in the form of a warranty deed, that the utility owns the land where the utility treatment facilities are or will be located. If the utility does not own the land, a copy of the agreement which provides for the long term continuous use of the land, such as a 99-year lease. The applicant may submit a contract for the purchase and sale of land with an unexecuted copy of the warranty deed, provided the applicant files an executed and recorded copy of the deed, or executed copy of the lease, within thirty days after the order granting the certificate.

B) WASTEWATER

1) Exhibit <u>C</u> - The number of equivalent residential connections (ERCs) proposed to be served, by meter size and customer class. If development will be in phases, separate this information by phase. In addition, if the utility is in operation, provide the current number of ERCs by meter size and customer class.

4

2) Description of the types of customers anticipated (i.e., single family, mobile homes, clubhouse, commercial, etc.):

Multi-family, Hotel, Restaurant, Health Club. Retail Shops

(Commercial)

N/A

- 3) In the case of an existing utility, provide the permit number and the date of approval of facilities by the Department of Environmental Regulation (DER) or the agency designated by DER to issue permits:
- 4) Indicate separately the design capacity of the treatment plant and effluent disposal system in terms of equivalent residential connections (ERCs) and gallons per day (gpd). If development will be in phases, separate this information by phase.

1994	Phase I 133 ERC's 30,000 gpd	
1997	Phase II 133 ERC's 30,000 gpd	_
2003	Phase III 133 ERC's 30,000 gpd	

5) Indicate the method of treatment and disposal (percolation pond, spray field, etc.):

Advanced Wastewater Treatment

Subsurface Absorption Beds

6) Exhibit ____D - If the applicant does not propose to use spray irrigation as a means of effluent disposal, provide a statement that describes, with particularity, the reasons for not using spray irrigation.

5

- 7)
- Indicate the design capacity of the collection lines in terms of ERCs and gpd. If development will be in phases, separate this information by phase.

1994	Phase I	133 ERC's	30,000 gpd
1997	Phase II	133 ERC's	30,000 gpd
2003	Phase III	133 ERC's	30,000 gpd

- 8) Provide the date the applicant began or plans to begin serving customers: <u>1994-1995</u>
- 9) Exhibit <u>E</u> Evidence, in the form of a warranty deed, that the utility owns the land where the utility treatment facilities are or will be located. If the utility does not own the land, a copy of the agreement which provides for the long term continuous use of the land, such as a 99-year lease. The applicant may submit a contract for the purchase and sale of land with an unexecuted copy of the warranty deed, provided the applicant files an executed and recorded copy of the deed, or executed copy of the lease, within thirty days after the order granting the certificate.

PART IV FINANCIAL AND TECHNICAL INFORMATION

- A) Exhibit ____F A statement regarding the financial and technical ability of the applicant to provide reasonably sufficient and efficient service.
- B) Exhibit _____G A detailed statement (balance sheet), certified if available, of the financial condition of the applicant, showing all assets and liabilities of every kind and character, which statement shall be prepared in accordance with Rule 25-30.115, Florida Administrative Code.
- C) Exhibit ______ A statement of profit and loss (operating statement), certified if available, of the applicant for the preceding calendar or fiscal year. If the applicant has not operated for a full year, then for the lesser period.
- D) Exhibit <u>I</u> A list of all entities which have provided or will provide financial backing for the

utility and copies of their financial statements or any financial agreements to provide backing for the utility.

- E) Exhibit <u>J</u> A schedule showing the projected cost of the proposed system (or actual cost of the existing system) by NARUC account numbers. Also provide the capacity of each component of the system in ERCs and gallons per day. If the utility will be built in phases, this schedule shall apply to the design capacity of the first phase only. Provide a separate exhibit for the water and sewer systems.
- F) Exhibit K A schedule showing the projected operating expenses of the proposed system by NARUC account numbers when 80 percent of the designed capacity of the system is being utilized. If the utility will be built in phases, this schedule shall apply to the design capacity of the first phase only. In addition, if the utility has been in existence for at least one year, provide actual operating expenses for the most recent twelve months. Provide a separate exhibit for the water and sewer systems.
- G) Exhibit ______ A schedule showing the projected capital structure, including the methods of financing the construction and operation of the utility until the utility reaches 80 percent of the designed capacity of the system(s).
- H) Exhibit <u>M</u> A cost study, including customer growth projections, which supports the proposed rates, miscellaneous service charges, customer deposits and service availability charges. A sample cost study is enclosed with the application package. Provide a separate cost study for the water and sewer systems.

PART V TERRITORY DESCRIPTION AND MAPS

A) <u>TERRITORY DESCRIPTION</u>

Exhibit \underline{N} - An accurate description of the proposed territory. If the water and wastewater service territories are different, provide separate descriptions.

<u>Note</u>: Use the Survey of Public Lands method (township, range, section, and quarter section) if possible, or a metes and bounds description, and also the subdivision

or project name. The description should <u>NOT</u> refer to land grants or plat books, but may use geographic boundaries (i.e., road right-of-ways, railroads, rivers, creeks, etc.). The object is to make the description as brief, but as accurate as possible.

B) **TERRITORY MAPS**

Exhibit ______ - One copy of an official county tax assessment map or other map showing township, range and section with a scale such as 1"=200' or 1"=400', along with the proposed territory plotted thereon by use of metes and bounds or quarter sections, and with a defined reference point of beginning. If the water and wastewater service territories are different, provide separate maps.

C) <u>SYSTEM MAPS</u>

Exhibit <u>P</u> - One copy of a detailed map showing proposed lines, facilities and the territory proposed to be served. Additionally identify any existing lines and facilities. Said map shall be of sufficient scale and detail to enable correlation with a description of the territory to be served. Provide separate maps for the water and wastewater systems.

PART VI NOTICE OF ACTUAL APPLICATION

- A) Exhibit <u>Q</u> An affidavit that the notice of actual application was given in accordance with Section 367.045(1)(a), Florida Statutes, and Rule 25-30.030, Florida Administrative Code, by certified mail or personal delivery to the governing body of the county in which the system is located, the governing body of any municipality within a four (4) mile radius of the territory, any water or wastewater utility within a four (4) mile radius of the territory, regional planning agency, the Public Counsel and the Public Service Commission. A copy of the Notice and a list of the entities noticed shall accompany the affidavit. THIS MAY BE A LATE-FILED EXHIBIT.
- B) Exhibit _____R An affidavit that the notice of actual application was given in accordance with Rule 25-30.030, Florida Administrative Code, by regular mail or personal delivery to each customer of the system. A copy of the notice shall accompany the affidavit. THIS MAY BE A LATE-FILED EXHIBIT.

8

C) Exhibit <u>S</u> - Immediately upon completion of publication, an affidavit that the notice of actual application was published once each week for three(3) consecutive weeks in a newspaper of general circulation in the territory in accordance with Rule 25-30.030, Florida Administrative Code. A copy of the proof of publication shall accompany the affidavit. <u>THIS WILL</u> BE A LATE-FILED EXHIBIT.

PART VII FILING FEE

· · · · · · · · · ·

A) Indicate the filing fee enclosed with the application: $\frac{150.00}{100}$ (one fee for water and one for wastewater)

Note: Pursuant to Rule 25-30.020, Florida Administrative Code, the amount of the filing fee is determined by the capacity of the proposed system. To determine the fee, equate the design capacity of the system and/or plant to persons. One equivalent residential connection equates to 3.5 persons. One hundred gallons per day, per person (100 gpd/p) is accepted design criteria in representing water consumed per day per person and/or representing wastewater flow per day per person. If the design capacity of the system or plant is known in <u>gallons</u> then divide this figure by 100 to find the number of persons that can be served.

1)	1 to 999 persons	\$	150.00
2)	1,000 to 4,999 persons	\$	900.00
3)	5,000 to 9,999 persons	\$ 1	,500.00
4)	10,000 or more persons	\$ 2	2,250.00


PART VIII TARIFF

A) Exhibit <u>T</u> - The original and two copies of sample water and/or wastewater tariff(s) containing all rates, classifications, charges, rules and regulations, which shall be consistent with Chapter 25-9, Florida Administrative Code. Model tariffs are enclosed with the application package.

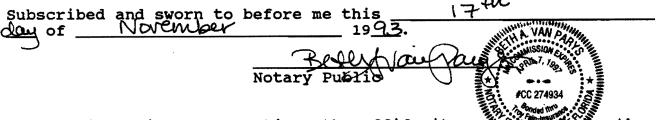
9

PART IX AFFIDAVIT

I Ban Johrson (applicant) do solemnly swear or affirm that the facts stated in the foregoing application and all exhibits attached thereto are true and correct and that said statements of fact thereto constitutes a complete statement of the matter to which it relates.







*If applicant is a corporation, the affidavit must be made by the president or other officer authorized by the by-laws of the corporation to act for it. If applicant is a partnership or association, a member of the organization authorized to make such affidavit shall execute same.

Because of the Department of Environmental Protection's concerns about adjacent Outstanding Florida Waters, it is necessary to provide advanced wastewater treatment facilities to serve the St. George Island Resort Village. There are no other advanced waste water facilities on St. George Island, nor are there any waste water utilities operating on the Island. The nearest wastewater utilities are located in Apalachicola and Eastpoint Florida, several miles from the proposed service area. In order for either of these utilities to serve the Resort Village, collection lines would be required that would cross Apalachicola Bay. This would not be a cost effective, nor environmentally attractive, alternative to the proposed facilities.

ŧ.

κ.

The Franklin County Comprehensive Plan includes two applicable policies concerning wastewater. First, it states that the restrictions on installation of onsite wastewater treatment systems must be at least as stringent as those applied by the State of Florida. Second, the County allows for onsite wastewater treatment systems to exist until a central system is put into place. The proposed central collection and treatment facility is consistent with the intent of the Franklin County Comprehensive Plan, which is to protect the natural environment while allowing onsite systems until a central system is in place.

The number of ERCs cannot be determined with certainty at this time. The following table provides the maximum likely number of ERCs to be served. An Equivalent Residential Connection (ERC) is assumed to be 225 gallons of calculated effluent flow.

Customer Class	Meter size	ERC's
Residential	NA	60
Commercial	NA	340

· .

,

Land is very expensive on St. George Island, and state regulators have expressed a preference for preservation of existing native vegetation where feasible. Subsurface absorption beds use less land area, and involve less disturbance of the existing native vegetation, in comparison with spray irrigation. To the extent regulators permit, treated effluent will be used to meet any irrigation requirements within the Resort Village.

1

ARTIES:	Johnson			("Seller").
			2312 (F	hone (904) 893-3000)
	ort Village Utili			("Buyer).
by agree that the	4 Timberlane Rd. Seller shall sell and Buyer shal	Tallahassee, FL 3	(P All Property) and personal property ("Personality") (colle and any Rid and any Rid	hone (904) 893-3000),
DESCRIPTION:	which INCLUDE the Standards	for Real Estate Transactions (" <u>Standa</u>	rd(s) printed on the reverse or attached and any Rid	ers and Addenda to this instrument.
	ion of Real Property located in	Franklin	County, Florida: See Attac	hed Exibit A
		N/A		
), city, zip, of the Property is; N/A	MA		
(c) Personalty:				
				- 1/0 000 00
PURCHASE PRIC	æ			s160,000.00
PAYMENT:				0
	e held in eacrow by	terre altre fillestics Pate is the second	in the amount of	\$0
	row deposit within c D assumption of mortgage in goo		of	\$
	o assomption of monigage in goo	-	having an approximate present principal balance of	s0
(d) Purchase mon	ey mortgage and note bearing an		% (see Addandum) in amount of	
(e) Other:				\$
			adjustments and prorations	
			cuted by and delivered to all parties OR FACT OF E Buyer's option, be returned to Buyer and this offer	
			Buyer's option, be returned to Buyer and this offer for all purposes as originals. The date of Contract ("E	
	and Seller has signed has signed		Tor an pulposes as originars, the date of constant (C	HELITE DELE HIN DE LITE DELE HINET
FINANCING:				
(a) If the purcha	use price or any part of it is t	o be financed by a third-party loan,	this Contract is conditioned on the Buyer obtaining a	written commitment for (CHECK (1
or (2) or (3)): (1) [🗆 s fixed, (2) 🔲 an adjustable o	or (3) 🔲 a fixed or adjustable rate toan	within days after Effective Date at an initial inter-	est rate not to exceed
term of	years and for the principal		, Buyer will make application within days a nditions of the commitmant and close the loan, Buyer	
(b) The existing r At time of title tra	mortgage described in Peragrap Inster some fixed interest rates a umian statements from all mort requires approval of Buyer by	h II(c) above has (CHECK (1) or (2)): are subject to increase. If increased, th gagees stating principal balances, me the mortgages for assumption, then	ten notice to the other may cancel the Contract and B ; (1) □ a variable interest rate or (2) □ a fixed interest te rate shall not exceed % per annum. Self ethod of payment, interest rate and status of mortgage Buyer shall promptly obtain all required applications a shall be paid by (# not fit in the terms of this Contract or mortgage makes a cf	t rate of % per annum er shall, within days afte rs. If Buyer has agreed to assume a d will diligently complete and return
mortgage which i them to the mort accepted by mort	gages. Any mortgages charge(s) toaces or the requirements for	assumption are not in accordance will prompt written notice to the other pa	th the terms of this Contract or mortgagee makes a cr sity unless either elects to pay the increase in interes	erge in axcess of the stated amount it rate or excess mortgagee charges
mortgage which a them to the mort accepted by mort Seller or Buyer (gages. Any mortgages charge(s) tgages or the requirements for may rescind this Contrect by p E: At least	prompt written notice to the other pa days before closing date, Seller sh surance commitment and, after closing,	arty unless either elects to pay the increase in interes hell, at Seller's expense, deliver to Buyer or Buyer's att , owner's policy of title insurance.	it rate or excess mortgegee charges writey, in accordance with Standard A
mortgage which in the mort is the mort scepted by mort Seller or Buyer of TITLE EVIDENCE MECK (1) or (2)): (1) . CLOSING DATE: . RESTRICTIONS; in more scenarios appearing at more them 10 feet ers; assumed mortgage is assumed mortgage in the scenarios and the scenarios and the scenarios assumed mortgage is assumed mortgage in the scenarios assumed mortgage is assumed mortgage in the scenarios assumed mortgage assumed mortgage assumed mortgage assumed mortgage assumed mortgage is assumed mortgage as assumed mortgage assumed mortgage as assumed mortgage assumed mortgage as assumed m	gages. Any mortgages charged; gages or the requirements for may rescind this Contract by [E: At least <u>5</u>] This transaction shall be close EASEMENTS; LIMITATIONS: B on the plat or otherwise com in width as to the rear or from the and purchase money mortgages	compt written notice to the other pa days before classing date, Selfer sh surrance commitment and, after classing, and the deed and other clossing pa uyer shaft take title subject to: zoning, men to the subdivision? unbits within	arty unleas either elects to pay the increase in interes hail, st Seller's expense, deliver to Buyer or Buyer's att	t rate or excess mortgegee charges xney, in accordance with Standard A inded by other provisions of Contract by governmental authority; restriction ontiguous to Real Property lines and for year of closing and subsequent; VIIIacce
mortgage which in the mort scepted by mort seller or Buyer of Seller or Buyer of TTLE EVIDENCE (HECK (1) or (2)): (1) . CLOSING DATE: . RESTRICTIONS; in matters appearing the more them 10 feet lers; assumed mortgage	gages. Any mortgages charges; tigges or the requirements for may rescind this Contract by (E: At least <u>5</u> abstract of title or (2) XI title in This transaction shall be close EASEMENTS; LIMITATIONS: B on the plat or otherwise com in width as to the rear or the as and purchase money mortgag LION , IDC .	compt written notice to the other pa days before classing date, Selfer sh surrance commitment and, after classing, and the deed and other clossing pa uyer shaft take title subject to: zoning, men to the subdivision? unbits within	any unleas either elects to pay the increase in inferes hall, at Seller's expense, deliver to Buyer or Buyer's att , owner's policy of title insurance. apers delivered on <u>12/30/93</u> , unless exter restrictions, prohibitions and other requirements imposed examples of accord examplest are to be located of	t rate or excess mortgegee charges xney, in accordance with Standard A inded by other provisions of Contract by governmental authority; restriction optimuma to Real Proventy lines any optimuma to Real Proventy lines any
mortgage which in the mort is the mort second by mort second by mort Seller or Buyer (International Content of Seller or Buyer (International Content or Buyer (International Contento or Buyer (Internatior	pages. Any mortgages charges; gages or the requirements for may rescind this Contract by (E: At least <u>5</u> abstract of title or (2) SD title in This transaction shall be close E-ASEMENTS; LINITATIONS: B on the plat or otherwise com in width as to the rear or fix as and purchase money mortgag <u>1001</u> , <u>TDC</u> . ng no violation of the foregoing at abler warrents that there are no herein and the lensant(a) or o work is to be delivered before	acompt written notice to the other pa days before closing date, Selfer sh surance commitment and, after closing, ad and the deed and other closing pa uper shaft take title subject to: zoning, mon to the subdivision: public utility minors and 7% feet in wricht as to tes, it any: other: <u>COVENANLS</u> 	any unleas either elects to pay the increase in inferes hall, at Seller's expense, deliver to Buyer or Buyer's atte , owner's policy of title insurance. apers delivered on <u>12/30/93</u> , unless exte restrictions, prohibitions and other requirements imposed easements of record (easements are to be located c to the side lines, unless otherwise stated herein); taxe; and Restrictions of the Resort	t rate or excess montgegee charges priney, in accordence with Standard A inded by other provisions of Contract by governmental authority; restriction ontiguous to Real Property lines and to reser of closing and subsequen
mortgage which i them to the mort scepted by mor Seller or Buyer (TITLE EVIDENCE HECK (1) or (2)): (1) CLOSING DATE: RESTRICTIONS; I more then 10 feet ars; assumed mortgag <u>ASSOCIA</u> to there exists at closin it, OCCUPANCY; Sereof shall be stated ted herein. If occupant	pages. Any mortgages charged; trage or the requirements for may rescind this Contract by (E: At least <u>5</u> This transaction shall be close E-ASEMENTS; LINITATIONS; B on the plat or otherwise com in width as to the rear or fix as and purchase money mortgag <u>1001</u> , <u>TDC</u> . ng no violation of the foregoing at abler warrents that there are no herein and the lenant(s) or o herein and the lenant(s) or o	acompt written notice to the other pa days before closing date, Seller sh surance commitment and, after closing, attrance commitment and, after closing pa uyer shaft take title subject to: zoning, mon to the subdivision: public utility mit lines and 7½ (set in wricht as to tes, it any: other: <u>COVENANLS</u> 	any unleas either elects to pay the increase in inferes hall, at Seller's expense, deliver to Buyer or Buyer's attr , owner's policy of title insurance. appers delivered on <u>12/30/93</u> , unless exter restrictions, prohibitions and other requirements imposed essements of record (essements are to be located to o the side lines, unless otherwise stated herein); taxet and Restrictions of the Resort Property for <u>Wastewater Utility</u> ler; but, if Property is intended to be rented or occupie derd F. Seller agrees to deliver occupancy of Property is to Property from date of occupancy, shell be respon	t rate or excess montgegee charges priney, in accordence with Standard A inded by other provisions of Contract by governmental authority; restriction ontiguous to Real Property lines and to year of closing and subsequen : V1]]age : provided purpose(a) ind beyond closing, the fact and terms / at tims of closing unless otherwise stole and liable for meintenance from parate writing.
mortgage which it the mort scoopied by mori Seller or Buyer of TITLE EVIDENCE IECK (1) or (2): (1) C CLOSING DATE: RESTRICTIONS; is matters appearing more than 10 feet ins; assumed mortgag <u>ASSOCIAL</u> I there exists at closin (1) OCCUPANCY: So reof shall be stated to herein. It occupa t date, and shall be d TYPEWRITTEN O	pages. Any mortgages charges; gages or the requirements for may rescind this Contract by (E: At least <u>5</u> This transaction shall be close E-ASEMENTS; LINITATIONS: B on the plat or otherwise com in width as to the raar or fix as and purchase money mortgag <u>1001</u> , <u>TDC</u> . ng no violation of the foregoing at abler warrents that there are no herein and the lenant(s) or o herein ant the lenant(s) or o herein ant the lenan	acompt written notice to the other pa days before closing date, Seller sh surance commitment and, after closing, attrance commitment and, after closing pa uyer shaft take title subject to: zoning, mon to the subdivision: public utility mit lines and 7½ (set in wricht as to tes, it any: other: <u>COVENANLS</u> 	any unleas either elects to pay the increase in inferes hall, at Seller's expense, deliver to Buyer or Buyer's atto , owner's policy of title insurance. appers delivered on <u>12/30/93</u> , unless exter restrictions, prohibitions and other requirements imposed essements of record (essements are to be located to o the side lines, unless otherwise stated herein); taxet <u>and Restrictions of the Resort</u> property for <u>Wastewater Utility</u> ler; but, if Property is intended to be rented or occupie dard F. Seller agrees to deliver occupancy of Property is to Property from date of occupancy, shell be respon aking occupancy unless otherwise stated herein or in a set a shall control att printed provisions of Contract in conflict v	t rate or excess montgegee charges priney, in accordence with Standard A inded by other provisions of Contract by governmental authority; restriction ontiguous to Real Property lines and to year of closing and subsequen : V1]]age : provided purpose(a) ind beyond closing, the fact and terms / at tims of closing unless otherwise stole and liable for meintenance from parate writing.
mortgage which it the mort scoopied by mort Seller or Buyer (TITLE EVIDENCE 4ECK (1) or (2)): (1) CLOSING DATE: RESTRICTIONS; d matters appearing more than 10 leat ins; assumed mortgag <u>ASSOCIAL</u> It there exists at closin (1, OCCUPANCY: Se reof shall be stated be herein. It occupa t date, and shall be d TYPEWRITTEN O RIDERS; (CHECK	pages. Any mortgages charges; gages or the requirements for may rescind this Contract by [E: At least <u>5</u>] abstract of title or (2) SI title in This transaction shall be close EASEMENTS; LINITATIONS: B on the plat or otherwise com in width as to the rare or fre- tes and purchase money mortgag <u>LOD1. TDC.</u> ng no violation of the foregoing at seler warrents that there are no herein and the tenant(s) or o herein and t	A system office to the other pa days before closing date, Seller sh surance commitment and, after closing, and and the deed and other closing pa uyer shaft take thile subject to: zoning, mon to the subdivision: public utility mit lines and 7½ feet in wicht as to es, it any: other; <u>COVENANLS</u> 	any unleas either elects to pay the increase in inferes hall, at Seller's expense, deliver to Buyer or Buyer's atto , owner's policy of title insurance. appers delivered on <u>12/30/93</u> , unless exter restrictions, prohibitions and other requirements imposed essements of record (essements are to be located to o the side lines, unless otherwise stated herein); taxet <u>and Restrictions of the Resort</u> property for <u>Wastewater Utility</u> ler; but, if Property is intended to be rented or occupie dard F. Seller agrees to deliver occupancy of Property is to Property from date of occupancy, shell be respon aking occupancy unless otherwise stated herein or in a set a shall control att printed provisions of Contract in conflict v	t rate or excess montgegee charges priney, in accordence with Standard A inded by other provisions of Contract by governmental authority; restriction ontiguous to Real Property lines and to year of closing and subsequen : V1]]age : provided purpose(a) ind beyond closing, the fact and terms / at tims of closing unless otherwise stole and liable for meintenance from parate writing.
mortgage which it the mort scopied by mort Seller or Buyer of TITLE EVIDENCE CLOSING DATE: CLOSING DATE: RESTRICTIONS; d matters appearing more than 10 feet ins; assumed mortgag <u>ASSOCIAL</u> t there exists at closin t, OCCUPANCY: Sc reof shall be stated de herein. It occupa t dels, and shall be d TYPEWRITTEN O RIDERS; (CHECK (a) COADSTAL C (b) CONDMIN	pages. Any mortgages charges ragge or the requirements for may rescind this Contract by (Sector 2015) abstract of title or (2) SC title in This transaction shall be close EASEMENTS, LINITATIONS: B on the plat or otherwise com in width as to the raar or fix as and purchase money mortgag SCOT, TDC. Ing no violation of the foregoing at abler warrents that there are no herein and the tenant(a) or or tory is to be delivered before esemed to have accepted Propert DR HANDWRITTEN PROVISIONS (If any of the following Riders are CONSTRUCTION CONTROL LINE F BUM RIDER	prompt written notice to the other page days before closing date. Seller sh	and unleas either elects to pay the increase in inferes hall, at Seller's expense, deliver to Buyer or Buyer's atto , owner's policy of title insurance. appers delivered on <u>12/30/93</u> , unless exter restrictions, prohibitions and other requirements imposed essements of record (essements are to be located to o the side lines, unless otherwise stated herein); taxet and Restrictions of the Resort Property for <u>data</u> otherwise stated herein); taxet fer; but, if Property is intended to be rented or occupie der of . Seller agrees to deliver occupancy of Property aking occupancy unless otherwise stated herein or in a sep a shall control all printed provisions of Contract in conflict v property Trom data provisions of Contract in conflict v printect): I REAL PROPERTY TAX ACT RIDER (e) FHAVA RIDER (1) OTHER:	t rate or excess montgegee charges priney, in accordence with Standard A inded by other provisions of Contract by governmental authority; restriction ontiguous to Real Property lines and to year of closing and subsequen : V1]]age : provided purpose(a) ind beyond closing, the fact and terms / at tims of closing unless otherwise stole and liable for meintenance from parate writing.
mortgage which is mort scooled by mort Seller or Buyer of TITLE EVIDENCE ECK (1) or (2)): (1) CLOSING DATE: RESTRICTIONS; matters appearing more than 10 feet rs; assumed mortgag <u>ASSOCIA</u> : there exists at closin , OCCUPANCY: Scool scool herein, it occupa date, and shall be stated of herein, it occupa date, and shall be dated TYPEWRITTEN O RIDERS: (CHECK (a) CONDMIN ASSIGNAEPILITY:	pages. Any mortgages charges ragge or the requirements for may rescind this Contract by (E: At least <u>5</u> abstract of title or (2)\$21 title in This transaction shall be close EASEMENTS; LINITATIONS: B on the plat or otherwise common in width as to the rear or hor- in width as to the rear or hor- herein and the tenant(s) or o- herein and the tenant(s) or o- construction contract lune p stude RIDER : (CHECK (1) or (2)): Buyer (1)	prompt written notice to the other pa days belove closing date, Seller sh surance commitment and, after closing, ad and the deed and other closing pa uper shaft take thile subject to: zoning, mon to the subjectivity. public utility mit lines and 7% feet in wricht as to es, it any: other:	and unleas either elects to pay the increase in inferes hall, at Seller's expense, deliver to Buyer or Buyer's atter , owner's policy of title insurance.	t rate or excess montgegee charges priney, in accordence with Standard A inded by other provisions of Contract by governmental authority; restriction ontiguous to Real Property lines and to year of closing and subsequen : V1]]age : provided purpose(a) ind beyond closing, the fact and terms / at tims of closing unless otherwise stole and liable for meintenance from parate writing.
mortgage which is mort accepted by mort Seller or Buyer of TITLE EVIDENCE ECK (1) or (2)): (1) CLOSING DATE: RESTRICTIONS; matters appearing more than 10 feet rs: assumed mortgag <u>ASSOCIA</u> : there exists at closin , OCCUPANCY: Se reof shall be stated of herein, It occupa del re: and shall be d TYPEWRITTEN O RIDERS; (CHECK (a) CONDMIN ASSIGNAENLITY: SPECIAL CLAUSE	pages. Any mortgages charges range or the requirements for may rescind this Contract by (E: At least	prompt written notice to the other page of the other	and unleas either elects to pay the increase in inferes hall, at Seller's expense, deliver to Buyer or Buyer's atter , owner's policy of title insurance.	t rate or excess montgegee charges srney, in accordence with Standard A inded by other provisions of Contract by governmental suthority; restriction ontiguous to Real Property lines are to year of closing and subsequen
mortgage which in the mort is the mort is the mort is the mort is the mort seller or Buyer is seller appearing the more then 10 feet ers; assumed mortgag ASSOCIAt at there exists at closier is seller there is seller the seller is seller the seller is seller the seller is seller to the seller is seller is seller to the sel	pages Any mortgages charges ragge or the requirements for may rescind this Contract by (E: At least <u>5</u> abstract of title or (2)\$2] title in This transaction shall be close EASEMENTS; LIMITATIONS; B on the plat or otherwise comi- in width as to the rase or the as and purchase money mortgag 1011 <u>.</u> 100 . Ing no violation of the foregoing as eiter warrents that there are no herein and the lensant(a) or o herein and therein and the lensant(a) or o herein an	prompt written notice to the other pa days before closing date, Selfer sh surrance commitment and, after closing, ad and the deed and other closing pa uper shaft rate thile subject to: zoning, mon to the subdivision: public utility withines and 2% feet in wricht has to es, if any: other:	and unleas either elects to pay the increase in inferes hall, at Seller's expense, deliver to Buyer or Buyer's atter , owner's policy of title insurance.	t rate or excess montgegee charges srney, in accordence with Standard A inded by other provisions of Contract by governmental authority; restriction ontiguous to Real Property lines and to year of closing and subsequen . V1112cp . provided . purpose(a) d beyond closing, the fact and term r at tims of closing unless otherwise sole and liable for maintenance from parate writing.
mortgage which i them to the mort scepted by mor Seller or Buyer i TITLE EVIDENCE HECK (1) or (2)): (1) CLOBING DATE: RESTRICTIONS; d matters appearing tomore them 10 feet ars; assumed mortgag <u>ASSOCIAL</u> at there exists at closin there exists at closin there exists at closin there exists at closin to OCCUPANCY: Service at date, and shall be d TYPEWRITTEN O RIDERS: (CHECK (a) COABTAL C (b) CONOMIN ASSIGNABULITY: SPECIAL, CLAUSI I, TIME IS OF THE V. DISCLOSURES: E THIS IS INTENDE	pages Any mortgages charges gages or the requirements for may rescind this Contract by [E: At least	compt written notice to the other pa days before closing date, Selfer sh surance commitment and, after closing, ad and the deed and other closing pa uper shaft take itile subject to: zoning, mon to the subdivision: public utility mit lines and 7½ leet in width as to est, if any; other: <u>COVENANCS</u> 	any unleas either elects to pay the increase in inferes hall, at Seller's expense, deliver to Buyer or Buyer's ath , owner's policy of title insurance. appers delivered on <u>12/30/93</u> , unless exter requirements imposed essements of record (essements are to be located co to the side lines, unless otherwise stated herein); taxes and Restrictions of thermise stated herein; taxes and Restrictions of the side lines. Unless the deliver occupancy of Property for <u>Wastewater Utility</u> fer; but, if Property is intended to be rented or occupied dard F. Seller agrees to deliver occupancy of Property for <u>Wastewater Utility</u> fer; but, if Property is intended to be rented or occupied dard F. Seller agrees to deliver occupancy of Property for date of occupancy, shell be responding occupancy unless otherwise stated herein or in a set as shall control att printed provisions of Contract in conflict v printact): IREAL PROPERTY TAX ACT RIDER (e) FHAVA RIDER (1) OTHER:	t rate or excess morigegee charges where, in accordance with Standard A inded by other provisions of Contract by governmental authority; restriction ontiguous to Real Property lines are to vear of closing and subsequen
mortgage which in the mortgage which in the mortgage which is the mortgage compared by more Seller or Buyer it. TITLE EVIDENCE INTERCE (1) or (2)): (1) CLOSING DATE: A seller of the	pages Any mortgages charges gages or the requirements for may rescind this Contract by [E: At least	prompt written notice to the other pa days before closing date, Selfer sh surance commitment and, after closing, ad and the deed and other closing pa uper shaft rate thile subject to: zoning, mon to the subdivision: public utility mit lines and 7% feet in writth as the coupants disclosed pursuant to Stan chosing. Buyer assumes all rate of Real P parties in occupancy other than Salit coupants disclosed pursuant to Stan chosing. Buyer assumes all rate of los in it a existing condition so time of it is to existing conditions of the of to papicable and are stlached to this Co inDER (c) ☐ FOREIGN INVESTMENT IN (c) ☐ INSULATION RIDER may assign or (2) 월 may not assign it m (1) ☐ is attached or (2) ☐ there is n . es not acknowledge receipt of the sgen DING CONTRACT. IF NOT FULLY XS BEEN APPROVED BY THE FLORIDA BAR ANC WIGHT uppt BY THE FLORIDA BAR ANC	and unleas either elects to pay the increase in inferes hall, at Seller's expense, deliver to Buyer or Buyer's atto , owner's policy of title insurance. appers delivered on <u>12/30/93</u> , unless extent restrictions, prohibitions and other requirements imposed easements of record (easements are to be located to one side lines, unless otherwise stated herein); taxet and Restrictions of the requirements imposed easements of record (easements are to be located to one side lines, unless otherwise stated herein); taxet and Restrictions of the requirements imposed easements of record (easements are to be located to one side lines, unless otherwise stated herein); taxet and Restrictions of the Resort Utility for date of occupancy of Property for the side of occupancy, shell be respon aking occupancy unless otherwise stated herein or in a set a shall control at printed provisions of Contract in conflict wontract); in REAL PROPERTY TAX ACT RIDER (a) CHIER:	t rate or excess montgegee charges striney, in accordence with Standard A inded by other provisions of Contract by governmental authority; restriction ontiguous to Real Property lines are to year of closing and subsequen
mortgage which in the mortgage which in the mort second by more Serier or Buyer in TITLE EVIDENCE HECK (1) or (2)): (1) . CLOBING DATE:	pages Any mortgages charges gages or the requirements for may rescind this Contract by [E: At least	compt written notice to the other pa days before closing date, Selfer sh surance commitment and, after closing, ad and the deed and other closing pa uper shaft take itile subject to: zoning, mon to the subdivision: public utility mit lines and 7½ leet in width as to est, if any; other: <u>COVENANCS</u> 	any unleas either elects to pay the increase in inferes hall, at Seller's expense, deliver to Buyer or Buyer's ath , owner's policy of title insurance. appers delivered on <u>12/30/93</u> , unless exter requirements imposed essements of record (essements are to be located co to the side lines, unless otherwise stated herein); taxes and Restrictions of thermise stated herein; taxes and Restrictions of the side lines. Unless the deliver occupancy of Property for <u>Wastewater Utility</u> fer; but, if Property is intended to be rented or occupied dard F. Seller agrees to deliver occupancy of Property for <u>Wastewater Utility</u> fer; but, if Property is intended to be rented or occupied dard F. Seller agrees to deliver occupancy of Property for date of occupancy, shell be responding occupancy unless otherwise stated herein or in a set as shall control att printed provisions of Contract in conflict v printact): IREAL PROPERTY TAX ACT RIDER (e) FHAVA RIDER (1) OTHER:	t rate or excess morigegee charges where, in accordance with Standard A inded by other provisions of Contract by governmental authority; restriction ontiguous to Real Property lines are to vear of closing and subsequen
mortgage which it the mort accepted by mort Selfer or Buyer / TITLE EVIDENCE 4ECK (1) or (2)): (1) CLOSING DATE: DESTRICTIONS: I matters appearing more than 10 feet ASSOCIAL there exists at closin 1. OCCUPANCY: SA TOPEWRITTEN 0 RIDERS: (CHECK (a) CONSTAL C (b) CONSTAL C (b) CONSTAL SECIAL CLAUSE I THIS IS OF THE A DISCLOSURES: E THIS IS INTENDE A (Buyer)	pages Any mortgages charges rgages or the requirements for may rescind this Contract by [State of the requirements for may rescind this Contract by [State of the requirements for may rescind this Contract by [State of the rescind the state of the EASEMENTS; LIMITATIONS; B on the plat or otherwise comi- in width as to the rear or the sea and purchase money mortgag Ston. Inc. Inc	prompt written notice to the other pa days before closing date, Selfer sh surance commitment and, after closing, ad and the deed and other closing pa uper shaft rate thile subject to: zoning, mon to the subdivision: public utility mit lines and 7% feet in writth as the coupants disclosed pursuant to Stan chosing. Buyer assumes all rate of Real P parties in occupancy other than Salit coupants disclosed pursuant to Stan chosing. Buyer assumes all rate of los in it a existing condition so time of it is to existing conditions of the of to papicable and are stlached to this Co inDER (c) ☐ FOREIGN INVESTMENT IN (c) ☐ INSULATION RIDER may assign or (2) 월 may not assign it m (1) ☐ is attached or (2) ☐ there is n . es not acknowledge receipt of the sgen DING CONTRACT. IF NOT FULLY XS BEEN APPROVED BY THE FLORIDA BAR ANC WIGHT uppt BY THE FLORIDA BAR ANC	and unleas either elects to pay the increase in inferes hall, at Seller's expense, deliver to Buyer or Buyer's atto , owner's policy of title insurance. apport delivered on <u>12/30/93</u> , unless extent restrictions, prohibitions and other requirements imposed easements of record (easements are to be located to on the side lines, unless otherwise stated herein); taxet and Restrictions of the could be stated to be rented or occupied of the lines, unless otherwise stated therein); taxet and Restrictions of the could be stated to be rented or occupied of the side inset. Integration of the could be stated to be rented or occupied of the side of occupancy of Property for the of occupancy, shell be responsible to provisions of Contract in conflict wontract): I REAL PROPERTY TAX ACT RIDER (e) FHAVA RIDER (1) OTHER:	t rate or excess montgegee charges striney, in accordence with Standard A inded by other provisions of Contract by governmental authority; restriction ontiguous to Real Property lines are to year of closing and subsequen
mortgage which is them to the mort accepted by mort Setter or Buyer TITLE EVIDENCE ECK (1) or (2)): (1) CLOSING DATE: RESTRICTIONS: matters appearing more than 10 feet s: assumed mortgag ASSOCIAL there exists at closin OCCUPANCY: SA of shall be stated bid herein. If occupa date, and shall be di TYPEWRITTEN O RIDERS: (CHECK (a) COASTAL C (b) CONSOMIN ASSIGNABILITY: SPECIAL CLAUSE THE IS OF THE I DISCLOSURES: E THIS IS INTENDE (Byrein)	pages Any mortgages charges rgages or the requirements for may rescind this Contract by [State of the requirements for may rescind this Contract by [State of the requirements for may rescind this Contract by [State of the rescind the state of the EASEMENTS; LIMITATIONS; B on the plat or otherwise comi- in width as to the rear or the sea and purchase money mortgag Ston. Inc. Inc	prompt written notice to the other pa days before closing date, Selfer sh surance commitment and, after closing, ad and the deed and other closing pa uper shaft rate thile subject to: zoning, mon to the subdivision: public utility mit lines and 7% feet in writth as the coupants disclosed pursuant to Stan chosing. Buyer assumes all rate of Real P parties in occupancy other than Salit coupants disclosed pursuant to Stan chosing. Buyer assumes all rate of los in it a existing condition so time of it is to existing conditions of the of to papicable and are stlached to this Co inDER (c) ☐ FOREIGN INVESTMENT IN (c) ☐ INSULATION RIDER may assign or (2) 월 may not assign it m (1) ☐ is attached or (2) ☐ there is n . es not acknowledge receipt of the sgen DING CONTRACT. IF NOT FULLY XS BEEN APPROVED BY THE FLORIDA BAR ANC WIGHT uppt BY THE FLORIDA BAR ANC	any unleas either elects to pay the increase in inferes hall, at Seller's expense, deliver to Buyer or Buyer's ath , owner's policy of title insurance. appers delivered on <u>12/30/93</u> , unless exter requirements imposed essements of record (essements are to be located co to the side lines, unless otherwise stated herein); taxes and Restrictions of thermise stated herein; taxes and Restrictions of the side lines. Unless the deliver occupancy of Property for <u>Wastewater Utility</u> fer; but, if Property is intended to be rented or occupied dard F. Seller agrees to deliver occupancy of Property for <u>Wastewater Utility</u> fer; but, if Property is intended to be rented or occupied dard F. Seller agrees to deliver occupancy of Property for date of occupancy, shell be responding occupancy unless otherwise stated herein or in a set as shall control att printed provisions of Contract in conflict v printact): IREAL PROPERTY TAX ACT RIDER (e) FHAVA RIDER (1) OTHER:	t rate or excess montgegee charges striney, in accordence with Standard A inded by other provisions of Contract by governmental authority; restriction ontiguous to Real Property lines are to year of closing and subsequen
mortgage which is them to the mort scopied by mort Seller or Buyer TITLE EVIDENCE ECK (1) or (2)): (1) CLOSING DATE: RESTRICTIONS: RESTRICTIONS: assumed mortgag ASSOCIAL there exists at closin OCCUPANCY: SA of shall be atside do the stated bit herein. If occupa date, and shall be di TYPEWRITTEN O RIDERS: (CHECK (a) COASTAL C (b) CONSOMIN ASSIGNABILITY: SPECIAL CLAUSI THE IS OF THE I DISCLOSURES: E THIS IS INTENDE (Byer)	pages Any mortgages charges rgages or the requirements for may rescind this Contract by [State of the requirements for may rescind this Contract by [State of the requirements for may rescind this Contract by [State of the rescind the state of the EASEMENTS; LIMITATIONS; B on the plat or otherwise comi- in width as to the rear or the sea and purchase money mortgag Ston. Inc. Inc	prompt written notice to the other pa days before closing date, Selfer sh surance commitment and, after closing, ad and the deed and other closing pa uper shaft rate thile subject to: zoning, mon to the subdivision: public utility mit lines and 7% feet in writth as the coupants disclosed pursuant to Stan chosing. Buyer assumes all rate of Real P parties in occupancy other than Salit coupants disclosed pursuant to Stan chosing. Buyer assumes all rate of los in it a existing condition so time of it is to existing conditions of the of to papicable and are stlached to this Co inDER (c) ☐ FOREIGN INVESTMENT IN (c) ☐ INSULATION RIDER may assign or (2) 월 may not assign it m (1) ☐ is attached or (2) ☐ there is n . es not acknowledge receipt of the sgen DING CONTRACT. IF NOT FULLY XS BEEN APPROVED BY THE FLORIDA BAR ANC WIGHT uppt BY THE FLORIDA BAR ANC	and unleas either elects to pay the increase in inferes hall, at Seller's expense, deliver to Buyer or Buyer's atto , owner's policy of title insurance. apport delivered on <u>12/30/93</u> , unless extent restrictions, prohibitions and other requirements imposed easements of record (easements are to be located to on the side lines, unless otherwise stated herein); taxet and Restrictions of the could be stated to be rented or occupied of the lines, unless otherwise stated therein); taxet and Restrictions of the could be stated to be rented or occupied of the side inset. Integration of the could be stated to be rented or occupied of the side of occupancy of Property for the of occupancy, shell be responsible to provisions of Contract in conflict wontract): I REAL PROPERTY TAX ACT RIDER (e) FHAVA RIDER (1) OTHER:	t rate or excess montgegee charges striney, in accordence with Standard A inded by other provisions of Contract by governmental authority; restriction ontiguous to Real Property lines are to year of closing and subsequen
mortgage which is the mort second which is the mort second by mort Seller or Buyer it TITLE EVIDENCE ECK (1) or (2): (1) CLOSING DATE: PESTRICTIONS: In matters appearing more then 10 feet rs: assumed mortgag ASSOCiat there exists at closin it development is and there in the exist at closin it of the exi	pages Any mortgages charges gages or the requirements for may rescind this Contract by [States in the requirements for may rescind this Contract by [States in the requirements for This transaction shall be close EASEMENTS; LIMITATIONS: By on the plat or otherwise comp in width as to the rear or the sea and purchase money mortgages ion; IDC	prompt written notice to the other pa days before closing date, Selier sh surrance commitment and, after closing, was a commitment and, after closing pa uyer shaft take title subject to: zoning, mon to the subdivision: public utility minors and 7½ feet in wricht as to tes, it any: other:	and unleas either elects to pay the increase in inferes hall, at Seller's expense, deliver to Buyer or Buyer's atternant, owner's policy of title insurance. appers delivered on <u>12/30/93</u> , unlease extend esamements of record (esamements are to be located to be inters, unlease otherwise stated herein); taxes, and Restrictions of the wide therein); taxes, and Restrictions of the wide therein (taxes), and Restrictions of the wide therein or occupancy of Property for <u>Wastewater Utility</u> for; but, if Property is intended to be rented or occupancy and property from data of occupancy, shell be respondening occupancy unlease otherwise stated herein or in a set as shall control at printed provisions of Contract in conflict v printed); is to Property tax ACT RIDER (e) PHAVA RIDER (f) OTHER:	t rate or excess montgegee charges striney, in accordence with Standard A inded by other provisions of Contract by governmental authority; restriction ontiguous to Real Property lines are to vear of closing and subsequen

Deposit under Paragraph II(a) received; IF OTHER THAN CASH, THEN SUBJECT TO CLEARANCE. BROKER'S FEE: (CHECK AND COMPLETE THE ONE APPLICABLE) By: .

IF A LISTING AGREEMENT IS CURRENTLY IN EFFECT: Seller agrees to pay the Broker nemed below, including cooperating sub-agents named, according to the terms of an existing, separate listing agree OFI

IF NO LISTING AGREEMENT IS CURRENTLY IN EFFECT:
 Seller agrees to pay the Broker named below, al time of closing, from the disbursements of the proceeds of the sale, compensation in the smount of (COMPLETE ONLY ONE)
 of gross purchase price or s __________ for Broker's services in effecting the sale by (inding the Buyer ready, willing and able to purchase pursuant to the foregoing
 Contract. If Buyer fails to perform and deposit(a) is retained. 50% thereof, but not exceeding the Broker's fee above provided, shall be paid Broker as full consideration for Broker's
 services, including costs expended by Broker, and the balance shall be peid to Seller. If the transaction shall not close because or fetuate or Seller to Seller to perform, Seller shall
 pay the full fee to Broker on demand. In any Higgstion arising out of the Contract concerning the Broker's fee, the prevailing party shall recover reasonable attorney's fees and costs.

(Escrow Agent)

(Tim name of Kering Broker)	(firm name of selling Broker)	(Seter)
By: (sutharized signatory)	By:	(Setter)

FAR/BAR-2 Revised 1/91

1

:

,

Ъс., · . .

> ×, - 5

> > RIDERS CAN BE OBTAINED FROM THE FLORIDA ASSOCIATION OF REALTORS OR THE FLORIDA BAR.

WASTE WATER SITE LEGAL DESCRIPTION

Commence at the POINT OF REFERENCE which is a concrete marker number 2658 marking the Northwest corner of Sea Palm Village, a subdivision recorded in the public records of Franklin County, Florida, plat book 4, page 27; thence from the POINT OF REFERENCE proceed Southwesterly along the arc of a curve (radius of 379.37, chord of 82.14 feet, chord bearing of South 71 degrees 31 minutes 14 seconds West) to the POINT OF BEGINNING; thence from the POINT OF BEGINNING proceed South 31 degrees 34 minutes 12 seconds East 262.33 feet; thence South 85 degrees 43 minutes 25 seconds West 218.30 feet; thence North 35 degrees 45 minutes 06 seconds West 51.80 feet; thence North 14 degrees 29 minutes 49 seconds West 160.77 feet; thence Northeasterly along the arc of a curve (radius of 379.37, chord of 82.06 feet, chord bearing of North 59 degrees 06 minutes 42 seconds East) to the POINT OF BEGINNING, containing .81 acres, more or less.

Less and except any and all lands situated within the boundaries of a line 50 feet on each side of a private access road known as "Leisure Lane". WARRANTY DEED STATUTORY F. S. 689.02

Ihis Indenture,

RANCO FORM 4%

(Wherever used herein the terms "first party" and "second party" shall include vingular and p. ..., here, leval representatives, and assigns of individuals, and the successors and assigns of corporations, wherever the context to admits or requires.)

Made this day of . A. D. 1993 BETWEEN Ben Johnson

of the County of Leon . in the State of Florida . part y of the first part, and Resort Village Utility, Inc.

of the County of Leon . in the State of Florida , whose post office address is 1234 Timberlane Road, Tallahassee, Florida 32312

party of the second part.

Witnesseth, That the said party of the first part, for and in consideration of the sum of Ten (10.00) dollars, and other good and valuable consideration — Dellars, in hand paid by the said party of the second part, the receipt whereof is hereby acknowledged, has granted, bargained, and sold to the said party of the second part, its heirs and assigns forever, the following described land, situate, and being in the County of Franklin . State of Florida to witt: See attached Exhibit "A"

And the said part y of the first part do CS hereby fully warrant the title to said land, and will defend the same against the lawful claims of all persons whomsoever.

In Witness Whereof, The said part y of the first part has hereunto set his hand and seal the day and year first above written.

Signed, sealed and delivered in the presence of: \

	L.S
()[1.8
,	1.5
······································	

STATE OF FLORIDA, COUNTY OF

I HEREBY CERTIFY that on this day, before me, an

officer duly authorized in the State aforesaid and in the County aforesaid to take acknowledgments, personally appeared

to me known to be the person described in and who executed the foregoing instrument and acknowledged before me that executed the same. WITNESS my hand and official seal in the County and State last aforesaid this day of A. D. 19

This Instrument prepared by: Address

and the second sec

WASTE WATER SITE LEGAL DESCRIPTION

Commence at the POINT OF REFERENCE which is a concrete marker number 2658 marking the Northwest corner of Sea Palm Village, a subdivision recorded in the public records of Franklin County, Florida, plat book 4, page 27; thence from the POINT OF REFERENCE proceed Southwesterly along the arc of a curve (radius of 379.37, chord of 82.14 feet, chord bearing of South 71 degrees 31 minutes 14 seconds West) to the POINT OF BEGINNING; thence from the POINT OF BEGINNING proceed South 31 degrees 34 minutes 12 seconds East 262.33 feet; thence South 85 degrees 43 minutes 25 seconds West 218.30 feet; thence North 35 degrees 45 minutes 06 seconds West 51.80 feet; thence North 14 degrees 29 minutes 49 seconds West 160.77 feet; thence Northeasterly along the arc of a curve (radius of 379.37, chord of 82.06 feet, chord bearing of North 59 degrees 06 minutes 42 seconds East) to the POINT OF BEGINNING, containing .81 acres, more or less.

Less and except any and all lands situated within the boundaries of a line 50 feet on each side of a private access road known as "Leisure Lane". The Applicant is a corporation which will be adequately capitalized to meet its needs. As land is acquired, the facility is constructed, and other capital requirements arise, adequate debt and equity capital will be available.

The Applicant currently has no technical staff, and is relying on professional service firms.

The treatment system has been designed by Gary J. Volenec, P.E. Mr. Volenec has over 14 years experience in the design and management of water/wastewater treatment improvements, planning and engineering studies, and construction related activities. Mr. Volenec will also be assisting in the management of the facility. Once the system is on line, daily maintenance will be accomplished by a part time operator, outside personnel, or some combination of both.

The collection system is being designed by Capital Engineering Consultants, Inc. an experienced civil engineering firm located in Tallahassee, Florida, working in consultation with Mr. Volenac.

Management and regulatory services are being provided by an affiliated company, Ben Johnson Associates, Inc.® This firm's clients include regulatory commissions, regulated utilities, and other corporations and government agencies throughout the United States. The firm includes a staff of professionals with expertise in finance and management, and they have extensive experience with regulated utilities. The Applicant is receiving professional services from this affiliate at the standard hourly rates which are charged to regulatory commissions and other clients around the country.

Resort Village Utility, Inc.
Pro Forma Balance Sheet
As of December 31, 1993

•

Assets Cash Organizational Expense Land Facilities Total Assets Liabilities and Equity	5,000 15,000 160,000 63,100 243,100
Liabilities Accounts Payable Long Term Debt	18,100 125,000
Equity Common Equity	100,000
Total Liabilities and Equity	243,100

The applicant has not begun operations.

Exhibit I

Dr. Johnson, president of Resort Village Utility, Inc. and Coastal Development Consultants, Inc. (a firm which he owns) own the property within the proposed certificated service area. They will arrange for the necessary capital funding to ensure that wastewater service is provided in a safe, reliable and timely manner, thereby ensuring that the property within the proposed certificated service area can be developed in accordance with the 1977 Development Order. The initial equity and debt financing will be provided by Ben Johnson. Additional equity and debt financing will be arranged as needed, on the best available terms.

•

Exhibit J

Resort Village Utility, Inc. Pro Forma Sewer Utility Plant FYE December 31, 1997 100% of Design Capacity -- Phase I

.

.

Acct. <u>No.</u>		
351	Organization	15,000
353	Land and Land Rights	160,000
360	Collection Force	51,000
380	Treatment and Disposal Equipment	301,963
Total		527,963
Treatment Capacit	y 30,000 GPD	133 ERC's
Line Capacity		133 ERC's
		ERC = 225 GPD

Exhibit K

Resort Village Utility, Inc. Pro Forma Schedule of Expenses FYE December 31, 1997 80% of Design Capacity -- Phase I

Acct. No. Salaries and Wages - Employees 701 14,433 Sludge Removal Expense 711 3,912 Purchased Power 715 6,078 718 Chemicals 8,509 729 720 Materials and Supplies 730 **Contractural Services** 8,950 755 1,216 Insurance Expense 775 Miscellaneous Expense 11,350 **Depreciation Expense** 403 13,617 Taxes Other Than Income 408 6,101 **Total Expenses** 74,895 Assumed ERU's 106 Annual Operating Expense per ERU 707 Monthly Operating Expense Per ERU 59

.

Exhibit L

Resort Village Utility, Inc. Pro Forma Capital Structure As of Dec. 31, 1997

•

Long Term Debt	312,636 62%
Common Equity Retained Earnings Total Equity	220,000 -30,192 189,808 38%
Total Debt and Equity	502,444 100%

				Exhibit M		
Resort Village Utility, Inc. Cost Study						
		j				
Estimated Rate Base @ December 31, 1997				456,731		
Rate of Return:						
	Ratio	Rate				
Long Term Debt	62%	9.00%	5.58%			
Common Equity	38%	12.00%	4.56%			
Rate of Return			10.14%			
Annual Return on Rate Base			46,313			
Monthly Return on Rate Base	3,859					
Number of ERUs @ 80% of D	106					
Monthly Cost of Capital per ERU				36		
Monthly Expenses per ERU				59		
Total Monthly Cost per ERU			95			

,

RESORT VILLAGE UTILITY , INC. TERRITORY DESCRIPTION

A portion of Section 35, Township 9 South, Range 7 West, and Section 2, Township 10 South, Range 7 West, Franklin County Florida; being more particularly described as follows: Commence at the POINT OF REFERENCE which is the Northeast corner of Section 29, Township 9 South, Range 6 West, Franklin County Florida. Thence from the POINT OF REFERENCE proceed South 8,366.47 feet, more or less; thence West 14,980.22 feet more or less, to the POINT OF BEGINNING which is a concrete marker number 2658 marking the Northwest corner of Sea Palm Village, a subdivision recorded in the public records of Franklin County, Florida, plat book 4, page 27. Thence from the POINT OF BEGINNING proceed South 31 degrees 34 minutes 12 seconds East 475.07 feet; thence South 07 degrees 39 minutes 32 seconds West 334.40 feet; thence South 31 degrees 34 minutes 07 seconds East 891.06 feet to a point of intersection with the mean high water line of the Gulf of Mexico; thence proceed along said mean high water line South 54 degrees 47 minutes 20 seconds West 512.99 feet; thence south 61 degrees 06 minutes 08 seconds West 452.25 feet to the Southeast corner of the Bluffs, Phase 2, a subdivision recorded in the public records of Franklin County, Florida, plat book 5, page 46; thence leaving said mean high water line, proceed North 31 degrees 16 minutes 36 seconds West along the Easterly boundary of said subdivision 414.45 feet; thence proceed North 31 degrees 15 minutes 49 seconds West 100.42 feet thence proceed northeasterly along the arc of a curve (radius of 732.00 feet, chord of 130.12 feet, chord bearing of North 48 degrees 30 minutes 29 seconds East) 128.26 feet; thence proceed North 44 degrees 16 minutes 54 seconds west 4360.46 feet to the mean highwater line of Apalachicola Bay; thence proceed along said mean highwater line, North 74 degrees 49 minutes 04 seconds East 96.58 feet; thence North 51 degrees 35 minutes 31 seconds East 182.48 feet; thence North 32 degrees 50 minutes 33 seconds East 78.72 feet; thence North 67 degrees 07 minutes 24 seconds East 72.63 feet; thence North 77 degrees 15 minutes 17 seconds East 28.75 feet; thence South 87 degrees 35 minutes 46 seconds East 67.75 feet; thence South 68 degrees 53 minutes 34 seconds East 93.67 feet; thence South 89 degrees 05 minutes 16 seconds East 60.81 feet; thence North 75 degrees 48 minutes 57 seconds East 74.89 feet; thence North 59 degrees 44 minutes 47 seconds East 40.94 feet; thence North 70 degrees 10 minutes 07 seconds East 72.80 feet; thence North 55 degrees 37 minutes 06 seconds East 55.54 feet; thence South 89 degrees 26 minutes 42 seconds East 33.99 feet; thence South 82 degrees 58 minutes 35 seconds East 39.61 feet; thence South 80 degrees 59 minutes 22 seconds East 61.13 feet; thence South 08 degrees 08 minutes 24 seconds East 11.29 feet; thence South 84 degrees 12 minutes 49 seconds East 34.11 feet; thence North 76 degrees 59 minutes 54 seconds East 50.29 feet; thence South 41 degrees 05 minutes 38 seconds East 23.20 feet; thence South 51 degrees 30 minutes 26 seconds East 39.51 feet; thence South 16 degrees 20 minutes 48 seconds East 21.44 feet; thence North 60 degrees 20 minutes 15 seconds West 12.32 feet; thence North 53 degrees 20 minutes 29 seconds West

13.28 feet; thence South 67 degrees 27 minutes 17 seconds West 9.23 feet; thence North 20 degrees 03 minutes 19 seconds West 7.98 feet; thence North 56 degrees 48 minutes 04 seconds West 12.87 feet; thence North 18 degrees 19 minutes 30 seconds West 19.42 feet; thence South 75 degrees 29 minutes 36 seconds West 26.46 feet; thence North 89 degrees 58 minutes 09 seconds West 46.32 feet; thence North 68 degrees 44 minutes 25 seconds West 21.36 feet; thence North 72 degrees 53 minutes 24 seconds West 47.70 feet; thence North 88 degrees 45 minutes 57 seconds West 18.71 feet; thence North 69 degrees 33 minutes 38 seconds West 38.07 feet; thence South 74 degrees 53 minutes 18 seconds West 31.11 feet; thence South 52 degrees 35 minutes 45 seconds West 56.67 feet; thence South 22 degrees 15 minutes 03 seconds West 14.20 feet; thence North 86 degrees 33 minutes 18 seconds West 8.90 feet; thence South 70 degrees 43 minutes 44 seconds West 11.86 feet; thence North 88 degrees 20 minutes 28 seconds West 22.70 feet; thence South 43 degrees 21 minutes 15 seconds West 10.72 feet; thence South 18 degrees 02 minutes 20 seconds West 10.73 feet; thence South 34 degrees 23 minutes 19 seconds West 8.82 feet; thence South 49 degrees 10 minutes 19 seconds East 19.97 feet; thence North 89 degrees 01 minutes 31 seconds West 33.89 feet; thence North 55 degrees 23 minutes 18 seconds West 18.62 feet; thence South 71 degrees 17 minutes 20 seconds West 49.24 feet; thence South 83 degrees 19 minutes 41 seconds West 19.47 feet; thence North 81 degrees 29 minutes 01 seconds West 18.14 feet; thence South 86 degrees 13 minutes 37 seconds West 37.92 feet; thence North 84 degrees 43 minutes 26 seconds West 41.86 feet; thence North 46 degrees 16 minutes 06 seconds West 20.07 feet; thence North 67 degrees 41 minutes 14 seconds West 24.46 feet; thence North 85 degrees 18 minutes 41 seconds West 28.33 feet; thence North 78 degrees 39 minutes 11 seconds West 19.92 feet; thence North 63 degrees 03 minutes 43 seconds West 14.57 feet; thence South 63 degrees 20 minutes 25 seconds West 14.60 feet; thence North 88 degrees 17 minutes 24 seconds West 19.53 feet; thence North 87 degrees 57 minutes 22 seconds West 24.54 feet; thence South 70 degrees 38 minutes 18 seconds West 25.15 feet; thence South 55 degrees 30 minutes 42 seconds West 39.06 feet; thence South 83 degrees 43 minutes 24 seconds West 8.57 feet; thence South 34 degrees 59 minutes 06 seconds West 13.52 feet; thence South 12 degrees 14 minutes 41 seconds West 8.03 feet; thence South 04 degrees 10 minutes 33 seconds West 12.05 feet; thence South 33 degrees 45 minutes 38 seconds West 16.25 feet; thence South 63 degrees 20 minutes 30 seconds West 14.89 feet; thence South 30 degrees 14 minutes 38 seconds East 501.80 feet; thence South 53 degrees 20 minutes 17 seconds East 282.63 feet; thence South 35 degrees 39 minutes 11 seconds East 242.45 feet; thence South 49 degrees 45 minutes 47 seconds East 148.83 feet; thence South 19 degrees 21 minutes 49 seconds West 115.07 feet; thence South 40 degrees 06 minutes 51 seconds East 707.81 feet; thence South 35 degrees 26 minutes 02 seconds East 67.25 feet; thence South 44 degrees 19 minutes 59 seconds East 179.81 feet; thence South 63 degrees 32 minutes 34 seconds East 51.74 feet; thence South 32 degrees 11 minutes 59 seconds East 80.00 feet; thence South 44 degrees 19 minutes 59 seconds East 54.51 feet; thence North 84 degrees 39 minutes 15 seconds East 151.38 feet; thence North 41 degrees 43 minutes 02 seconds West 193.26 feet; thence North 20 degrees 34 minutes 44 seconds West 270.50 feet; thence North 15 degrees 43 minutes 04 seconds West 167.08 feet; thence North 51 degrees 35 minutes 49 seconds East 89.49 feet;

thence South 41 degrees 10 minutes 08 seconds East 227.54 feet; thence South 52 degrees 05 minutes 25 seconds East 123.65 feet; thence South 10 degrees 27 minutes 31 seconds East 57.08 feet; thence South 61 degrees 55 minutes 09 seconds East 122.94 feet; thence South 42 degrees 03 minutes 19 seconds East 104.71 feet; thence South 21 degrees 07 minutes 10 seconds East 233.80 feet: thence South 02 degrees 59 minutes 41 seconds West 79.58 feet; thence South 29 degrees 36 minutes 39 seconds West 66.57 feet; thence North 64 degrees 29 minutes 11 seconds West 96.76 feet; thence South 64 degrees 50 minutes 40 seconds West 53.82 feet; thence South 31 degrees 13 minutes 49 seconds East 231.69 feet; thence North 21 degrees 34 minutes 54 seconds East 46.94 feet; thence North 20 degrees 36 minutes 37 seconds East 39.24 feet; thence North 14 degrees 20 minutes 13 seconds East 78.45 feet; thence South 17 degrees 06 minutes 20 seconds East 80.09 feet; thence North 58 degrees 03 minutes 38 seconds East 28.16 feet; thence South 06 degrees 14 minutes 21 seconds East 54.85 feet: thence South 59 degrees 37 minutes 51 seconds East 75.39 feet; thence North 11 degrees 04 minutes 29 seconds West 225.64 feet; thence North 07 degrees 09 minutes 31 seconds East 59.45 feet; thence North 23 degrees 09 minutes 19 seconds East 45.95 feet; thence North 18 degrees 42 minutes 44 seconds East 40.54 feet; thence North 65 degrees 37 minutes 42 seconds East 110.74 feet; thence North 54 degrees 25 minutes 40 seconds East 50.41 feet; thence South 74 degrees 03 minutes 16 seconds East 45.84 feet; thence South 80 degrees 13 minutes 07 seconds East 42.31 feet; thence South 49 degrees 50 minutes 58 seconds East 96.47 feet; thence South 67 degrees 04 minutes 01 seconds East 32.93 feet; thence North 34 degrees 06 minutes 31 seconds East 59.73 feet; thence North 62 degrees 33 minutes 23 seconds East 42.71 feet; thence South 76 degrees 53 minutes 52 seconds East 59.26 feet; thence North 52 degrees 08 minutes 40 seconds East 96.34 feet to a re-rod on the Southerly boundary of Pelican Point, a subdivision as per map or plat thereof recorded in Public Records of Franklin County, Florida; thence leaving said mean highwater line run North 87 degrees 41 minutes 17 seconds East along the Southerly boundary of said subdivision 289.91 feet to a concrete monument; thence proceed southerly along the arc of a curve (radius of 258.71 feet, chord of 123.00 feet, chord bearing North 22 degrees 50 minutes 43 seconds East); thence proceed South 09 degrees 05 minutes 36 seconds West 83.75 feet; thence proceed northeasterly along the arc of a curve (radius of 379.37 feet, chord of 327.02 feet, chord bearing North 52 degrees 12 minutes 54 seconds East) to the POINT OF BEGINNING, containing 58 acres, more or less.

AFFIDAVIT

I, Ben Johnson, do solemnly swear or affirm that the Notice of Application for Initial Wastewater Certificate was given in accordance with Section 367.045(1)(a) Florida Statutes, and Rule 25-30.030 Florida Administrative Code, by certified mail to the governing body of all municipalities, water, and wastewater utilities within a four (4) mile radius of the territory, the regional planning agency, the Public Counsel, and the Public Service Commission.

Resort Village Utility, Inc.

Ben Johnson, President

By:

State of Florida County of Franklin

Before me, the undersigned Notary Public, personally appeared Ben Johnson, who was duly sworn and says that he has read and understands the contents of the above affidavit, and that the same is true, to the best of his knowledge, information and belief.

I have relied upon personal knowledge to identify the Affiant.

Sworn to and subscribed before me this <u>17th</u> day of <u>NOVCINDEL</u> A.D. 1993.

MININ

AFFIDAVIT

I, Ben Johnson, do solemnly swear or affirm that the Applicant currently has no customers and therefore notice pursuant to Rule 25-30.030, Florida Administrative Code, is not required.

Resort Village Utility, Inc.


By: Ben Johnson, President

State of Florida County of Franklin

Before me, the undersigned Notary Public, personally appeared Ben Johnson, who was duly sworn and says that he has read and understands the contents of the above affidavit, and that the same is true, to the best of his knowledge, information and belief.

I have relied upon personal knowledge to identify the Affiant.

Sworn to and subscribed before me this <u>17th</u> day of <u>November</u> A.D. 1993.



WASTEWATER TARIFF

.

Resort Village Utility, Inc. NAME OF COMPANY

FILED WITH

FLORIDA PUBLIC SERVICE COMMISSION

•

ORIGINAL SHEET NO. 1.0

WASTEWATER TARIFF

Resort Village Utility, Inc. NAME OF COMPANY

1234 Timberlane Road

Tallahassee, FL 32312

(ADDRESS OF COMPANY)

(904) 893-3000

(Business & Emergency Telephone Numbers)

FILED WITH

FLORIDA PUBLIC SERVICE COMMISSION

- 04

Ben Johnson, Ph.D. ISSUING OFFICER

President_ TITLE

ORIGINAL SHEET NO. 2.0

NAME OF COMPANY Resort Village Utility, Inc.

WASTEWATER TARIFF

TABLE OF CONTENTS

Sheet Number

Territory Served	
Technical Terms and Abbreviations	
Index of Rules and Regulations	
Rules and Regulations	
Index of Rates and Charges Schedules	
Rates and Charges Schedules	
Index of Standard Forms	
Standard Forms	
Index of Service Availability Policy	
Service Availability Policy	30.0
Table of Daily Flows	31.0

Ben Johnson, Ph.D. ISSUING OFFICER

President TITLE

ORIGINAL SHEET NO. 3.0

NAME OF COMPANY Resort Village Utility, Inc.

WASTEWATER TARIFF

TERRITORY SERVED

CERTIFICATE NUMBER -

COUNTY - Franklin

COMMISSION ORDER(s) APPROVING TERRITORY SERVED -

Order Number Date Issued Docket Number

Filing Type

(Continued to Sheet No. 3.1)

Ben Johnson, Ph.D. ISSUING OFFICER

· • · · ·

President

TITLE

WASTEWATER TARIFF

{ ...;

(Continued from Sheet No. 3.0)

DESCRIPTION OF TERRITORY SERVED

St. George Island Resort Village

ŗ

Ben Johnson, Ph.D. ISSUING OFFICER

<u>President</u>

ORIGINAL SHEET NO. 4.0

NAME OF COMPANY Resort Village Utility, Inc.

WASTEWATER TARIFF

٠

,

"HELD FOR FUTURE USE"

Ben Johnson, Ph.D. ISSUING OFFICER

WASTEWATER TARIFF

(....

TECHNICAL TERMS AND ABBREVIATIONS

- 1.0 <u>"BFC"</u> "BFC" is the abbreviation for "Base Facility Charge" which is the minimum charge to the Company's customers and is separate from the amount billed for wastewater consumption on the utility's bills to its customers.
- 2.0 <u>"CERTIFICATE"</u> A document issued by the Commission authorizing the Company to provide service in a specific territory.
- 3.0 <u>"COMMISSION"</u> "Commission" refers to the Florida Public Service Commission.
- 4.0 <u>"COMMUNITIES SERVED"</u> The term "Communities Served", as mentioned in this tariff, shall be construed as the group of consumers or customers who receive wastewater service from the Company and who's service location is within a specific area or locality that is uniquely separate from another.
- 5.0 "COMPANY" -
- 6.0 <u>"CONSUMER"</u> Any person, firm, association, corporation, governmental agency or similar organization supplied with wastewater service by the Company.
- 7.0 <u>"CUSTOMER"</u> Any person, firm or corporation who has entered into an agreement to receive wastewater service from the Company and who is liable for the payment of such wastewater service.
- 8.0 <u>"CUSTOMER'S INSTALLATION"</u> All pipes, shut-offs, valves, fixtures and appliances or apparatus of every kind and nature which are located on the customer's side of the "Point of Collection" and used in connection with or forming a part of the installation necessary for disposing of sewage collected from the customer's premises regardless of whether such installation is owned by the customer or used by the consumer under lease or other agreement.
- 9.0 <u>"MAIN"</u> A pipe, conduit, or facility used for conveying wastewater service through individual services or through other mains.

(Continued to Sheet No. 5.1)

Ben Johnson, Ph.D. ISSUING OFFICER

WASTEWATER TARIFF

(Continued from Sheet No. 5.0)

- 10.0 <u>"POINT OF COLLECTION"</u> For wastewater systems, "Point of Collection" shall mean the point at which the Company's piping, fittings, and valves connect with the customer's piping, fittings, and valves.
- 11.0 "RATE SCHEDULE" The rate(s) or charge(s) for a particular classification of service plus the several provisions necessary for billing, including all special terms and conditions under which service shall be furnished at such rate or charge.
- 12.0 <u>"SERVICE"</u> Service, as mentioned in this tariff and in agreement with customers, shall be construed to include, in addition to all wastewater service required by the customer the readiness and ability on the part of the Company to furnish wastewater service to the customer. Service shall conform to the standards set forth in Section 367.111 of the Florida Statutes.
- 13.0 <u>"SERVICE LINES"</u> The pipe between the Company's mains and the point of collection which includes all of the pipe, fittings and valves necessary to make the connection to the customer's premises.
- 14.0 <u>"TERRITORY"</u> The geographical area described by metes and bounds with township, range and section in a certificate, which may be within or without the boundaries of an incorporated municipality and, may include areas in more than one county.

Ben Johnson, Ph.D. ISSUING OFFICER

ORIGINAL SHEET NO. 6.0

NAME OF COMPANY _____ Resort Village, Utility, Inc.

WASTEWATER TARIFF

INDEX OF RULES AND REGULATIONS

· · · ·	Sheet Number:	Rule <u>Number</u> :
Access to Premises	10.0	13.0
Adjustment of Bills	12.0	21.0
Applications by Agents	7.0	4.0
Billing Periods	10.0	15.0
Change of Customer's Installation	9.0	10.0
Change of Occupancy	11.0	19.0
Continuity of Service	9.0	8.0
Delinquent Bills	11.0	16.0
Evidence of Consumption	13.0	23.0
Extensions	8.0	6.0
Filing of Contracts	13.0	22.0
General Information	7.0	2.0
Held For Future Use	14.0 -15.0	N/A
Inspection of Customer's Installation	9.0	11.0
Limitation of Use	8.0	7.0
Payment of Water and Wastewater Service Bills Concurrently	11.0	17.0
Policy Dispute	7.0	1.0

(Continued to Sheet No. 6.1)

Ben Johnson, Ph.D. ISSUING OFFICER

President

TITLE

ORIGINAL SHEET NO. 6.1

NAME OF COMPANY Resort Village Utilit	y, Inc.		2 . 1
WASTEWATER TARIFF		•	a t P
(Continued from Sheet No. 6.0)			
	Sheet	Rule	

ĩ

(

	Number:	<u>Number</u> :
Protection of Company's Property	10.0	12.0
Right of Way or Easements	10.0	14.0
Signed Application Required	7.0	3.0
Tax Clause	11.0	18.0
Type and Maintenance	9.0	9.0
Unauthorized Connections - Wastewater	12.0	20.0
Withholding Service	8.0	5.0

Ben	Johnson,	Ph.D.
ISSUING	OFFICER	

President

TITLE

WASTEWATER TARIFF

RULES AND REGULATIONS

- 1.0 <u>POLICY DISPUTE</u> Any dispute between the Company and the customer or prospective customer regarding the meaning or application of any provision of this tariff shall upon written request by either party be resolved by the Florida Public Service Commission.
- 2.0 <u>GENERAL INFORMATION</u> The Company's Rules and Regulations, insofar as they are inconsistent with any Statute, Law, Rule or Commission Order shall be null and void. These Rules and Regulations are a part of the rate schedules and applications and contracts of the Company and, in the absence of specific written agreement to the contrary, apply without modifications or change to each and every customer to whom the Company renders wastewater service.

In the event that a portion of these Rules and Regulations are declared unconstitutional or void for any reason by any court of competent jurisdiction, such decision shall in no way affect the validity of the remaining portions of the Rules and Regulations for wastewater service unless such court order or decision shall so direct.

The Company shall provide to all customers requiring such service within the territory described in its certificate upon such terms as are set forth in this tariff pursuant to Chapter 25–9 and 25–30, Florida Administrative Code, and Chapter 367, Florida Statutes.

3.0 <u>SIGNED APPLICATION REQUIRED</u> - Wastewater service is furnished only after a signed application or agreement and payment of the initial connection fee is accepted by the Company. The conditions of such application or agreement are binding upon the customer as well as upon the Company. A copy of the application or agreement for wastewater service accepted by the Company will be furnished to the applicant on request.

The applicant shall furnish to the Company the correct name and street address or lot and block number at which wastewater service is to be rendered.

4.0 <u>APPLICATIONS BY AGENTS</u> - Applications for wastewater service requested by firms, partnerships, associations, corporations, and others shall be rendered only by duly authorized parties. When wastewater service is

(Continued to Sheet No. 8.0)

Ben Johnson, Ph.D. ISSUING OFFICER

WASTEWATER TARIFF

(Continued from Sheet No. 7.0)

rendered under agreement or agreements entered into between the Company and an agent of the principal, the use of such wastewater service by the principal shall constitute full and complete ratification by the principal of the agreement or agreements entered into between the agent and the Company and under which such wastewater service is rendered.

5.0 <u>WITHHOLDING SERVICE</u> - The Company may withhold or discontinue wastewater service rendered under application made by any member or agent of a household, organization, or business unless all prior indebtedness to the Company of such household, organization, or business for wastewater service has been settled in full in accordance with Rule 25-30.320, Florida Administrative Code.

Service may also be discontinued for any violation made by the Customer or Consumer of any rule or regulation set forth in this tariff.

- 6.0 <u>EXTENSIONS</u> Extensions will be made to the Company's facilities in compliance with Commission Rules and Orders and the Company's tariff.
- 7.0 <u>LIMITATION OF USE</u> Wastewater service purchased from the Company shall be used by the customer only for the purposes specified in the application for wastewater service. Wastewater service shall be rendered to the customer for the customer's own use and shall be collected directly into the Company's main wastewater lines.

In no case shall a customer, except with the written consent of the Company, extend his lines across a street, alley, lane, court, property line, avenue, or other way in order to furnish wastewater service to the adjacent property even though such adjacent property may be owned by him. In case of such unauthorized extension, remetering, sale, or disposition of service, the customer's wastewater service will be subject to discontinuance until such unauthorized extension, remetering, sale, or disposition of service is discontinued and full payment is made to the Company for wastewater service rendered by the Company (calculated on proper classification and rate schedules) and until reimbursement is made in full to the Company for all extra expenses incurred for clerical work, testing, and inspections.

(Continued to Sheet No. (9.0)

Ben Johnson, Ph.D. ISSUING OFFICER

WASTEWATER TARIFF

(Continued from Sheet No. 8.0)

8.0 <u>CONTINUITY OF SERVICE</u> - The company will at all times use reasonable diligence to provide continuous wastewater service and, having used reasonable diligence, shall not be liable to the customer for failure or interruption of continuous wastewater service. The Company shall not be liable for any act or omission caused directly or indirectly by strikes, labor troubles, accidents, litigations, breakdowns, shutdowns for emergency repairs or adjustments, acts of sabotage, enemies of the United States, Wars, United States, State, Municipal or other governmental interference, acts of God or other causes beyond its control.

If at any time the Company shall interrupt or discontinue its service, all customers affected by said interruption or discontinuance shall be given not less than 24 hours written notice.

- 9.0 <u>TYPE AND MAINTENANCE</u> The customer's pipes, apparatus and equipment shall be selected, installed, used and maintained in accordance with standard practice and shall conform with the Rules and Regulations of the Company and shall comply with all Laws and Governmental Regulations applicable to same. The Company shall not be responsible for the maintenance and operation of the customer's pipes and facilities. The customer expressly agrees not to utilize any appliance or device which is not properly constructed, controlled and protected, or which may adversely affect the wastewater service; the Company reserves the right to discontinue or withhold wastewater service to such apparatus or device.
- 10.0 <u>CHANGE OF CUSTOMER'S INSTALLATION</u> No changes or increases in the customer's installation, which will materially affect the proper operation of the pipes, mains, or stations of the Company, shall be made without written consent of the Company. The customer shall be liable for any change resulting from a violation of this Rule.
- 11.0 INSPECTION OF CUSTOMER'S INSTALLATION All customer's wastewater service installations or changes shall be inspected upon completion by a competent authority to ensure that the customer's piping, equipment, and devices have been installed in accordance with accepted standard practice and local Laws and Governmental Regulations. Where Municipal or other Governmental inspection is required by local Rules and

(Continued to Sheet No. 10.0)

Ben Johnson, Ph.D. ISSUING OFFICER

President

TITLE

.1

NAME OF COMPANY ____ Resort Village Utility, Inc.

WASTEWATER TARIFF

(Continued from Sheet No. 9.0)

Ordinances, the Company cannot render wastewater service until such inspection has been made and a formal notice of approval from the inspecting authority has been received by the Company.

Not withstanding the above, the Company reserves the right to inspect the customer's installation prior to rendering wastewater service, and from time to time thereafter, but assumes no responsibility whatsoever for any portion thereof.

12.0 <u>PROTECTION OF COMPANY'S PROPERTY</u> - The customer shall exercise reasonable diligence to protect the Company's property on the customer's premises and shall knowingly permit no one, but the Company's agents or persons authorized by law, to have access to the Company's pipes and apparatus.

In the event of any loss or damage to property of the Company caused by or arising out of carelessness, neglect, or misuse by the customer, the cost of making good such loss or repairing such damage shall be paid by the customer.

- 13.0 <u>ACCESS TO PREMISES</u> The duly authorized agents of the Company shall have access at all reasonable hours to the premises of the customer for the purpose of installing, maintaining, inspecting, or removing the Company's property or for performance under or termination of the Company's agreement with the customer and under such performance shall not be liable for trespass.
- 14.0 <u>RIGHT OF WAY OR EASEMENTS</u> The customer shall grant or cause to be granted to the Company, and without cost to the Company, all rights, easements, permits, and privileges which are necessary for the rendering of wastewater service.
- 15.0 <u>BILLING PERIODS</u> Bills for wastewater service will be rendered -Monthly, Bimonthly, or Quarterly - as stated in the rate schedule and shall become due when rendered and be considered as received by the customer when delivered or mailed to the service address or some other place mutually agreed upon. Non-receipt of bills by the customer shall not release or diminish the obligation of the customer with respect to payment thereof.

(Continued to Sheet No. 11.0)

Ben Johnson, Ph.D. ISSUING OFFICER

ORIGINAL SHEET NO. 11.0

NAME OF COMPANY Resort Village Utility, Inc.

WASTEWATER TARIFF

(Continued from Sheet No. 10.0)

16.0 <u>DELINQUENT BILLS</u> - Bills are due when rendered. However, the Company shall not consider the customer delinquent in paying any bill until the twenty-first (21) day after the Company has mailed or presented the bill to the customer for payment. Wastewater service may then be discontinued only after the Company has mailed or presented within five (5) working days a written notice to the customer in accordance with Rule 25-30.320, Florida Administrative Code. Wastewater service shall be restored only after the Company has received payment for all past-due bills and reconnect charges from the customer.

Interest, at the rate of one percent (1%) per month will be accrued on delinquent bills. Payment of delinquent amount, interest and reconnection or premises visit fee are required before the resumption of service occurs.

There shall be no liability of any kind against the Company for the discontinuance of wastewater service to a customer for that customer's failure to pay the bills on time.

Partial payment of a bill for wastewater service rendered will not be accepted by the Company, except by the Company's agreement thereof or by direct order from the Commission.

- 17.0 <u>PAYMENT OF WATER AND WASTEWATER SERVICE BILLS CONCURRENTLY -</u> When both water and wastewater service are provided by the Company, payment of any wastewater service bill rendered by the Company to a customer shall not be accepted by the Company without the simultaneous or concurrent payment of any water service bill rendered by the Company. The Company may discontinue both water service and wastewater service to the customer's premises for non-payment of the wastewater service bill or water service bill or if payment is not made concurrently. The Company shall not reestablish or reconnect wastewater service and/or water service until such time as all wastewater and water service bills and all charges are paid.
- 18.0 <u>TAX CLAUSE</u> A municipal or county franchise tax levied upon a wastewater or water public utility shall not be incorporated into the rate for wastewater or water service but shall be shown as a separate item on the utility's bills to its customers in such Municipality or County.
- 19.0 <u>CHANGE OF OCCUPANCY</u> When a change of occupancy takes place on any premises supplied by the Company with wastewater service, <u>written notice</u> thereof shall be given at the office of the Company not less than three (3) days prior to the date of change by the outgoing customer. The

(Continued to Sheet No. 12.0)

Ben Johnson, Ph.D. ISSUING OFFICER

1. 1.1

NAME OF COMPANY Resort Village Utility. Inc.

WASTEWATER TARIFF

(Continued from Sheet No. 11.0)

outgoing customer shall be held responsible for all wastewater service rendered on such premises until such written notice is so received by the Company and the Company has had reasonable time to discontinue the wastewater service. However, if such written notice has not been received, the application of a succeeding occupant for wastewater service will automatically terminate the prior account. The customer's deposit may be transferred from one service location to another, if both locations are supplied wastewater service by the Company; the customer's deposit may <u>not</u> be transferred from one name to another.

Notwithstanding the above, the Company will accept telephone orders, for the convenience of its customers, to discontinue or transfer wastewater service from one service address to another and will use all reasonable diligence in the execution thereof. However, oral orders or advice shall not be deemed binding or be considered formal notification to the Company.

- 20.0 <u>UNAUTHORIZED CONNECTIONS</u> <u>WASTEWATER</u> Connections to the Company's wastewater system for any purpose whatsoever are to be made only by employees of the Company. Any unauthorized connections to the customer's wastewater service shall be subject to immediate discontinuance without notice. Wastewater service shall not be restored until such unauthorized connections have been removed and until settlement is made in full to the Company for all wastewater service estimated by the Company to have been used by reason of such unauthorized connection.
- 21.0 <u>ADJUSTMENT OF BILLS</u> When a customer has been overcharged or undercharged as a result of incorrect application of the rate schedule, incorrect reading of a water meter, or other similar reasons, the amount may be credited or billed to the customer in accordance with Rule 25-30.350 and 25-30.340, Florida Administrative Code.

(Continued to Sheet No. 13.0)

Ben Johnson, Ph.D. ISSUING OFFICER

President

WASTEWATER TARIFF

(

(Continued from Sheet No. 12.0)

- 22.0 <u>FILING OF CONTRACTS</u> Whenever a Developer Agreement or Contract, Guaranteed Revenue Contract, or Special Contract or Agreement is entered into by the Company for the sale of its product or services in a manner not specifically covered by its Rules and Regulations or approved Rate Schedules, a copy of such contracts or agreements shall be filed with the Commission prior to its execution in accordance with Rule 25-9.034 and Rule 25-30.550, Florida Administrative Code. If such contracts or agreements are approved by the Commission, a conformed copy shall be placed on file with the Commission prior to its effective date.
- 23.0 <u>EVIDENCE OF CONSUMPTION</u> The initiation or continuation or resumption of water service to the customer's premises shall constitute the initiation or continuation or resumption of wastewater service to the customer's premises regardless of occupancy.

(Continued to Sheet No. 14.0)

Ben Johnson, Ph.D. ISSUING OFFICER

President

TITLE

.1

NAME OF COMPANY ____ Resort Village Utility, Inc.

WASTEWATER TARIFF

٠.,

(Continued from Sheet No. 13.0)

HELD FOR FUTURE USE

(Continued to Sheet No. 15.0)

Ben Johnson, Ph.D. ISSUING OFFICER

WASTEWATER TARIFF

6.

÷.

20

(Continued from Sheet No. 14.0)

.

.

HELD FOR FUTURE USE

Ben Johnson, Ph.D.

<u>President</u>

. 1

ſ.

NAME OF COMPANY _____ Resort Village Utility, Inc.

WASTEWATER TARIFF

INDEX OF RATES AND CHARGES SCHEDULES

Sheet Number

Customer Deposits	20.0
General Service, GS	17.0
Miscellaneous Service Charges	21.0
Multi-Residential Service, MS	19.0
Residential Service, RS	18.0
Service Availability Fees and Charges	22.0

Ben Johnson, Ph.D. ISSUING OFFICER

ORIGINAL SHEET NO. 17.0

NAME OF COMPANY Resort Village Utility, Inc.

WASTEWATER TARIFF

.

GENERAL SERVICE RATE SCHEDULE GS

AVAILABILITY	Available throughout the area served by the Company.
APPLICABILITY	For wastewater service to all customers for which no other schedule applies.
LIMITATIONS	Subject to all of the Rules and Regulations of this Tariff and General Rules and Regulations of the Commission
<u>RATE</u>	\$95.00 per ERC per month. One ERC = 225 gallons per day, daily flows are determined by Sheet Number 31.0.

TERMS OF PAYMENT

Bills are due and payable when rendered and become delinquent if not paid within twenty (20) days. After five (5) working days' written notice is mailed to the customer separate and apart from any other bill, service may then be discontinued.

> Ben Johnson, Ph.D. ISSUING OFFICER

ORIGINAL SHEET NO. 18.0

NAME OF COMPANY Resort Village Utility, Inc.

WASTEWATER TARIFF

ŗ

RESIDENTIAL SERVICE RATE SCHEDULE RS

AVAILABILITY	Available throughout the area served by the Company.
APPLICABILITY	For wastewater service to all single family residential customers.
<u>LIMITATIONS</u>	Subject to all of the Rules and Regulations of this Tariff and General Rules and Regulations of the Commission
RATE	\$125.00 per month per dwelling unit.

TERMS OF PAYMENT

Bills are due and payable when rendered and become delinquent if not paid within twenty (20) days. After five (5) working days' written notice is mailed to the customer separate and apart from any other bill, service may then be discontinued.

> Ben Johnson, Ph.D. ISSUING OFFICER

ORIGINAL SHEET NO. 19.0

NAME OF COMPANY Resort Village Utility, Inc.

WASTEWATER TARIFF

MULTI-RESIDENTIAL SERVICE RATE SCHEDULE MS

AVAILABILITY	Available throughout the area served by the Company. Available only to multi-family residential homeowners associations.
APPLICABILITY	For wastewater service to all multi-family residential homeowners associations customers.
<u>LIMITATIONS</u>	Subject to all of the Rules and Regulations of this Tariff and General Rules and Regulations of the Commission
RATE	\$95.00 per month per each multi-family residential unit.

TERMS OF PAYMENT

Bills are due and payable when rendered and become delinquent if not paid within twenty (20) days. After five (5) working days' written notice is mailed to the customer separate and apart from any other bill, service may then be discontinued.

> Ben Johnson, Ph.D. ISSUING OFFICER

WASTEWATER TARIFF

SCHEDULE OF CUSTOMER DEPOSITS

ESTABLISHMENT OF CREDIT - Before rendering wastewater service, the Company may require an applicant for service to satisfactorily establish credit, but such establishment of credit shall not relieve the customer from complying with the Company's Rules for prompt payment. Credit will be deemed so established, in accordance with Rule 25-30.311, Florida Administrative Code, if:

- (A) The applicant for service furnishes a satisfactory guarantor to secure payment of bills for the service requested.
- (B) The applicant pays a cash deposit.
- (C) The applicant for service furnishes an irrevocable letter of credit from a bank or a surety bond.

AMOUNT OF DEPOSIT -- The amount of initial deposit shall be the following -- according to meter size:

	Residential	<u>General Service</u>
5/8" x 3/4#		
<u>_1"</u>		
1 1/2"	······	······································
Over 2"		·

ADDITIONAL DEPOSIT -- Under Rule 25-30.311(7), Florida Administrative Code, the Company may require a new deposit, where previously waived or returned, or an additional_deposit in order to secure payment of current bills provided. The company shall provide the customer with reasonable written notice of not less than 30 days where such request or notice is separate and apart from any bill for service. The total amount of the required deposit shall not exceed an amount equal to the average actual charge for wastewater service for two monthly billing periods for the 12-month period immediately prior to the date of notice. In the event the customer has had service less than 12 months, the Company shall base its new or additional deposit upon the average actual monthly billing available.

(Continued to Sheet No. 20.1)

Ben Johnson, Ph.D. ISSUING OFFICER

President_____

WASTEWATER TARIFF

(Continued from Sheet No. 20.0)

INTEREST ON DEPOSIT The Company shall pay interest on customer deposits pursuant to Rule 25-30.311(4) and (4a). The rate of interest is 8% per annum. The payment of interest shall be made once each year as a credit on regular bills or when service is discontinued as a credit on final bills. No customer depositor will receive interest on his or her deposit until a customer relationship and the deposit have been in existence for at least six (6) months. At such time, the customer depositor shall be entitled to receive interest from the day of the commencement of the customer relationship and placement of the deposit. The Company will pay or credit accrued interest to the customers account during the month of _______each year.

<u>REFUND OF DEPOSIT - After a residential customer has established a</u> satisfactory payment record and has had continuous service for a period of 23 months, the Company shall refund the customer's deposit provided the customer has not, in the preceeding 12 months:

(a) made more than one late payment of the bill (after the expiration of 20 days from the date of mailing or delivery by the Company).

(b) paid with a check refused by a bank,

(c) been disconnected for non-payment, or

(d) at any time tampered with the meter or used service in a fraudulent or unauthorized manner.

Notwithstanding the above, the Company may hold the deposit of a non-residential customer after a continuous service period of 23 menths and shall pay interest on the non-residential customer's deposit at the rate of 9% per annum upon retainment of such deposit.

Nothing in this rule shall prohibit the Company from refunding a customer's deposit in less than 23 months.

EFFECTIVE DATE ---

TYPE OF FILING -

Ben Johnson, Ph.D. ISSUING OFFICER

WASTEWATER TARIFF

MISCELLANEOUS SERVICE CHARGE

The Company may charge the following miscellaneous service charges in accordance with the terms state herein. If both water and wastewater services are provided, only a single charge is appropriate unless circumstances beyond the control of the Company requires multiple actions.

INITIAL CONNECTION - This charge would be levied for service initiation at a location where service did not exist previously.

NORMAL RECONNECTION - This charge would be levied for transfer of service to a new customer account at a previously served location, or reconnection of service subsequent to a customer requested disconnection.

VIOLATION RECONNECTION - This charge would be levied prior to reconnection of an existing customer after disconnection of service for cause according to Rule 25-30.320(2), Florida Administrative Code, including a delinquency in bill payment.

<u>PREMISES VISIT CHARGE (IN LIEU OF DISCONNECTION)</u> - This charge would be levied when a service representative visits a premises for the purpose of discontinuing service for nonpayment of a due and collectible bill and does not discontinue service because the customer pays the service representative or otherwise makes satisfactory arrrangements to pay the bill.

Schedule of Miscellaneous Service Charges

Initial Connection Fee	\$ 15.00
Normal Reconnection Fee	\$ 15.00
Violation Reconnection Fee	<pre>\$ Actual Cost [1]</pre>
Premises Visit (in lieu of disconnection)	\$00

[1] Actual Cost is equal to the total cost incurred for services.

EFFECTIVE DATE -

TYPE OF FILING -

Ben Johnson, Ph.D. ISSUING OFFICER

\mathbf{P}	re	si	de	ent	
TI	TL	Ε			

ORIGINAL SHEET NO. 22.0

NAME OF COMPANY Resort Village Utility, Inc.

WASTEWATER TARIFF

. . .

٠

SERVICE AVAILABILITY SCHEDULE OF FEES AND CHARGES

Description	<u>Amount</u>	Sheet Number
Service Availability Fee		
Multi-Family Residential - Per ERC (225 GPD)	\$225.00	30.0
Single-Family Residential (See Sheet 31.0)	\$300.00	30.0
All others - Per Gallon (See Sheet 31.0)	\$1.00	30.0

Ben Johnson, Ph.D. ISSUING OFFICER

ORIGINAL SHEET NO. 23.0

NAME OF COMPANY Resort Village Utility, Inc.

WASTEWATER TARIFF

INDEX OF STANDARD FORMS

Application for Wastewater Service	25.0
Copy of Customer's Bill	27.0
Held For Future Use	24.0, 26.0
	28.0

<u>Ben Johnson, Ph.D.</u> ISSUING OFFICER

ORIGINAL SHEET NO. 24.0

NAME OF COMPANY Resort Village Utility, Inc.

WASTEWATER TARIFF

r .

"HELD FOR FUTURE USE"

Ben Johnson, Ph.D. ISSUING OFFICER

ORIGINAL SHEET NO. 25.0

NAME OF COMPANY Resort Village Utility, Inc.

WASTEWATER TARIFF

APPLICATION FOR WASTEWATER SERVICE

Resort Village Utility, Inc. Wastewater Service Agreement

WHEREAS, the Customer desires to purchase wastewater collection, treatment and disposal service from the Utility and to enter into a wastewater service agreement as required by the Utility.

NOW THEREFORE, in consideration of the mutual covenants, promises and agreements herein contained, it is hereby understood and agreed:

The Utility shall furnish the means of collection, treatment and disposal of the wastewater created by the Customer on his/her premises described as:

The customer shall pay for such service at the following rates per month, effective as of the date of this Agreement:

Multifamily Residential:\$95.00 per month per multifamily residential unit.Residential:\$125.00 per month per single-family dwelling unit.General (All others):\$95.00 per ERC (225 GPD)

Bills are payable when rendered and become delinquent if not paid within twenty (20) days. Once delinquent, interest shall accrue on the unpaid balance at 1% per month. Service to customers with a delinquent bill may be discontinued after five (5) days written notice. If service is discontinued for reason of non-payment, a reconnect fee of \$15.00 will be paid for the reconnection in addition to payment of past due amounts plus interest before a reconnection of service is made.

Ben Johnson, Ph.D. ISSUING OFFICER

ORIGINAL SHEET NO. 25.1

NAME OF COMPANY Resort Village Utility, Inc.

WASTEWATER TARIFF

If a service representative visits the premises for the purpose of discontinuing service for nonpayment of a due and collectible bill and service is not discontinued because the Customer makes satisfactory arrangements to pay the bill, a premises visit fee of \$10.00 will be paid in lieu of a reconnection fee.

The Customer agrees to abide by the Rules and Regulations of the Utility.

IN WITNESS WHEREOF, I (or We where applicable) make application for Wastewater service and have unto executed this agreement on the _____ day of _____ 19_.

(Signed) Customer

Address

Telephone

ACCEPTED:

Resort Village Utility, Inc.

BY:

Received (date):

Main Extension Charge: ______ Initial Connection Fee: _____

> Ben Johnson, Ph.D. ISSUING OFFICER

.

.

· ·

"HELD FOR FUTURE USE"

Ben Johnson, Ph.D. ISSUING OFFICER

President

TITLE

WASTEWATER TARIFF

COPY OF CUSTOMER'S BILL

۰.

Ben Johnson, Ph.D. ISSUING OFFICER

<u>President</u>

WASTEWATER TARIFF

(

:

HELD FOR FUTURE USE

Ben Johnson, Ph.D. ISSUING OFFICER

ORIGINAL SHEET NO. 29.0

NAME OF COMPANY __ Resort Village Utility, Inc.

.

.

WASTEWATER TARIFF

.

.

INDEX OF SERVICE AVAILABILITY

.

.

Sheet Number

Schedule of Fees and Charges	Go to Sheet No. 22.0
Service Availability Policy	30.0
Table of Daily Flows	31.0

Ben Johnson, Ph.D. ISSUING OFFICER

ORIGINAL SHEET NO. 30.0

NAME OF COMPANY Resort Village Utility, Inc.

WASTEWATER TARIFF

SERVICE AVAILABILITY POLICY

Resort Village Utility, Inc. will provide all of the Plant, Collection Lines and Devices, Disposal Lines and Equipment required for the collection, treatment and disposal of wastewater within the service territory.

Service will be provided within 90 days of a bona fide request for service, if sufficient capacity to fulfill the request is available and not reserved for the use of another customer. When sufficient capacity is not available to immediately fulfill the request, sufficient capacity will be added as soon as practical, and service will be provided within 30 days after such capacity is added.

Once a request for service has been made and the capacity becomes available and reserved for the customer, payment for monthly service is required and begins. Such payment will be assessed at the full tariffed amount regardless of whether or not the customer's premises are occupied.

No contribution in aid of construction is required of customers. However, a service availability fee equal to \$1.00 per gallon of estimated daily flow is required to initiate service. The service availability fee must be paid at the time the customer submits a request for service.

Ben Johnson, Ph.D. ISSUING OFFICER

ORIGINAL SHEET NO. 31.0

NAME OF COMPANY Resort Village Utility, Inc.

WASTEWATER TARIFF

د ا

.

TABLE OF DAILY FLOWS

Types of Building Usages

Estimated Daily Flows

Bars and Cocktail Lounges (per seat)	5	gpd
Beach Club and Spa (per FTE member)	10	gpd [1]
Hotels, Guest Houses and Inns (per room/unit)	150	gpd
Laundromat (per washing machine)	225	gpd
Conference Center (per seat)		gpd
Theaters, Auditoriums, Churches (per seat)	3	gpd
Multi-family Residential (per unit)	225	gpd
Office Buildings (per 100 square feet)	10	gpd
Other (per gallon of daily potable water use)	1	gpd [2]
Restaurants (per seat)		gpd
Retail, without kitchen wastes (per 100 square feet)		gpd
Single Family Residential (per unit)	300	gpd

Notes:

gpd = gallons per day

FTE = Full Time Equivalent

[1] Number of FTE members shall be estimated based upon a rate of potable water usage of 12.5 gallons of potable water use per FTE member per day during June and July.
[2] Usage shall be estimated based upon the rate of potable water usage during June and July.

Ben Johnson, Ph.D. ISSUING OFFICER

WAW

₩RINC:PAL OFFICES: 1234 TIMBERLANE ROAD TALLAHASSEE, FLORIDA 32312 904-893-8600 FAX 904-668-2731

DEPOSIT TREAS. REC. DATE

C837 NOV

NOV 1 8 '931

931111-111

*\$150

ECONOMIC RESEARCH AND ANALYSIS

1234 TIMBERLANE ROAD

AHASSEE, FL ORIDA 32312 904-893-8800

TO THE ORDER

OF

November 17, 1993

Ben Johnson

Associates, inc

Director Division of Records and Reporting Florida Public Service Commission 101 East Gaines Street Tallahassee, Florida 32399-0870

Dear Sir or Madam:

Enclosed please find an application and supporting documentation for the purpose of obtaining an original wastewater certificate for Resort Village Utility, Inc.

We have generally followed the model tariff, with a few minor exceptions. Notably, we have modified Rule 16 on Sheet 11.0 to include a provision for interest on delinquent bills. Similarly, we have modified Sheet 31.0 to conform to the anticipated uses within the proposed Resort Village service territory.

The proposed rates reflect the fact that St. George Island is an environmentally sensitive area, requiring an advanced level of wastewater treatment, and the fact that land costs are high.

If you have any questions or comments, please feel free to call me.

TALLAHASSEE STATE BANK

DATE 11/16/93

****ONE HUNDRED FIFTY AND 00/100 DOLLARS****

odates.

ngoroly

onneon

FLORIDA PUBL 119.07(1)(z), Florida Statutes: Bank account numbers or debit, charge, or credit card numbers given to an agency for the purpose of payment of any fee or debt owing are confidential and exempt from subsection (1) and s.24(a), Art. 1 of the State Constitution